

OMNISPIATIAL: TOWARDS COMPREHENSIVE SPATIAL REASONING BENCHMARK FOR VISION LANGUAGE MODELS

Mengdi Jia^{1*} Zekun Qi^{14*} Shaochen Zhang² Wenyao Zhang³⁴
Xinqiang Yu⁴ Jiawei He⁴ He Wang⁴⁵ Li Yi^{16‡}

¹Tsinghua University ²Xian Jiaotong University ³Shanghai Jiao Tong University
⁴Galbot ⁵Peking University ⁶Shanghai Qi Zhi Institute

[Project Page](#)

[Evaluation Code](#)

[Dataset](#)




Figure 1: Overview of OmniSpatial Benchmark.

ABSTRACT

Spatial reasoning is a key aspect of cognitive psychology and remains a bottleneck for current vision-language models (VLMs). While extensive research has aimed to evaluate or improve VLMs' understanding of basic spatial relations, such as distinguishing left from right, near from far, and object counting, these tasks cover only the most elementary layer of spatial reasoning and are largely approaching saturation in the latest reasoning models. In this work, we introduce OmniSpatial, a comprehensive and challenging benchmark for spatial reasoning, grounded in cognitive psychology. OmniSpatial covers four major categories: dynamic reasoning, complex spatial logic, spatial interaction, and perspective-taking, with 50 fine-grained subcategories. Through careful manual annotation, we construct over 8.4K question-answer pairs. Extensive experiments show that both open- and closed-source VLMs exhibit significant limitations in comprehensive spatial reasoning. We also explore two strategies—PointGraph (explicit scene graph cues) and SpatialCoT (novel-view chain-of-thought)—to bolster spatial reasoning.

*Equal contribution. ‡Corresponding author.

1 INTRODUCTION

Spatial reasoning plays a crucial role in bridging visual observation to robotic action (Huang et al., 2024b; Qi et al., 2024; 2025), autonomous driving, and AR/VR. For models to execute tasks effectively, they must understand spatial relationships to determine appropriate actions. To enhance the spatial understanding of Vision-Language Models, prior works (Chen et al., 2024; Cheng et al., 2024; Cai et al., 2024; Ma et al., 2024; Song et al., 2024; Yuan et al., 2024; Yang et al., 2024; Qi et al., 2025) have integrated spatial information into datasets, enabling basic forms of spatial reasoning. Various benchmarks (Du et al., 2024; Szymanska et al., 2024; Shiri et al., 2024; Fu et al., 2024b; Song et al., 2024; Yang et al., 2024) have been introduced to systematically evaluate such capabilities, focusing on tasks like recognizing left and right, estimating depth, and constructing cognitive maps (Yang et al., 2024; Tolman, 1948; Momennejad et al., 2023). Additionally, spatial reasoning has been applied to manipulation tasks (Driess et al., 2023; Qi et al., 2025; Yuan et al., 2024), allowing systems to position objects according to specified spatial rules.

However, existing benchmarks still target basic spatial understanding, such as position relationship (left, right, front, back), proximity (near, far), and object counting. We use the latest reasoning models and agents to evaluate these benchmarks, such as o3 (OpenAI, 2025b) and Gemini-2.5-Pro (Reid et al., 2024). The results are shown in the lower left of Fig. 1. These models **have achieved over 90% accuracy on previous benchmarks** such as SpatialBot-Bench (Cai et al., 2024) and EmbSpatial (Du et al., 2024), suggesting that these basic tasks are approaching saturation.

We believe complex spatial reasoning remains a significant challenge (Gardner, 2011; Baddeley, 1998; Previc, 1998; Kosoy et al., 2025; Pothiraj et al., 2025; Chen et al., 2025). Human interaction with the physical world often involves interpreting ambiguous, dynamic, and context-dependent spatial relationships (Bar-Anan et al., 2006; Trope & Liberman, 2010; Ramalho et al., 2018). For example, in an emergency, knowing that an AED is “to the right of the door” is insufficient without understanding schematic diagrams, correlating maps with real-world environments, and planning an efficient route. Similarly, tasks like inserting a knife into a rack or flattening a box demand reasoning about object rotation, deformation, and spatial compatibility—far beyond static object placement.

From the perspective of cognitive psychology, complex spatial reasoning goes beyond simple relational judgments, encompassing dynamic world-knowledge reasoning, interactive spatial behavior with environments or agents, logical analysis of three-dimensional structures, and perspective-taking abilities. Motivated by these challenges, we introduce OmniSpatial, a comprehensive benchmark designed to capture the breadth and depth of spatial cognition. OmniSpatial systematically categorizes spatial reasoning into four core dimensions—dynamic reasoning, complex spatial logic, spatial interaction, and perspective-taking—thus providing a principled foundation for developing next-generation spatially- and physically-aware AI systems.

Table 1: **Comparison with other spatial reasoning benchmarks.** A comparison between OmniSpatial and other existing spatial reasoning benchmarks. OmniSpatial avoids template-based annotations, features highly diverse data, and includes a significantly larger number of tasks.

Dataset	Embodied	Task Categories	Data Domain	Data Annotation	Data Scale	Spatial QAs
EmbSpatial-Bench (Du et al., 2024)	✓	6	Indoor (ScanNet, etc.)	Template	2.2K	3.6K
Space3D-Bench (Szymanska et al., 2024)	✗	6	Indoor (Replica)	Manual	211	1K
Visual Spatial (Liu et al., 2023a)	✗	7	MSCOCO	Template	10K	10K
SpatialRGPT-Bench (Cheng et al., 2024)	✗	12	Urban, Indoor, Sim	Template	1.4K	1.4K
What’s up (Kamath et al., 2023)	✗	6	Household, GQA, COCO	Template	5K	5K
Spatial-MM (Shiri et al., 2024)	✗	4	Internet	Template	2.3K	2.3K
RoboSpatial (Song et al., 2024)	✓	4	Indoor, tabletop	Template	1M	3M
SpatialVLM (Chen et al., 2024)	✗	2	WebLi	Template	546	546
SpatialBot-Bench (Cai et al., 2024)	✓	5	COCO, VG, RTX	Manual	200	360
VSI-Bench (Yang et al., 2024)	✓	8	Indoor	Template	288	5K
OmniSpatial (Ours)	✓	50	Internet	Manual	6.5K	8.4K

The OmniSpatial benchmark includes images or video frames across diverse scenes, resolutions, lighting conditions, and weather patterns, collected from multiple countries across different continents. We evaluate state-of-the-art VLMs on our benchmark. Our findings indicate that, while current models perform well on conventional benchmarks, OmniSpatial presents a significantly greater challenge due to its comprehensive and complex task design.

Our key contributions are as follows:

- We categorize visual-spatial reasoning into four key dimensions—dynamic reasoning, complex spatial logic, spatial interaction, and perspective-taking—broadening the scope of evaluation and guiding future research on spatial cognition in embodied & physics intelligence.
- We develop the OmniSpatial dataset, which offers a diverse and challenging set of spatial tasks, serving as a comprehensive benchmark for assessing VLMs’ spatial reasoning capabilities.
- We explore the enhancement of spatial reasoning in VLMs by incorporating auxiliary models in a chain-of-thought manner, demonstrating improved reasoning performance through this approach.

2 PRELIMINARIES: VISUAL–SPATIAL REASONING

Spatial reasoning constitutes the cognitive bridge between visual perception and geometric understanding. We define *visual–spatial reasoning* as the capacity of an artificial system to **infer, predict, and reason spatial properties of the world from visual observations**. Formally, let an RGB observation stream be $\mathbf{I}_{1:T}$ and a task-specific query be q . A model possesses visual–spatial reasoning that learn a mapping:

$$f : (\mathbf{I}_{1:T}, q) \longrightarrow a, \quad (1)$$

where a belongs to a well-defined action or answer space whose correctness can be verified in the physical or simulated environment. This definition excludes non-visual priors so that improvements can be attributed to visual reasoning itself, yet it remains compatible with multi-modal extensions discussed in §1.

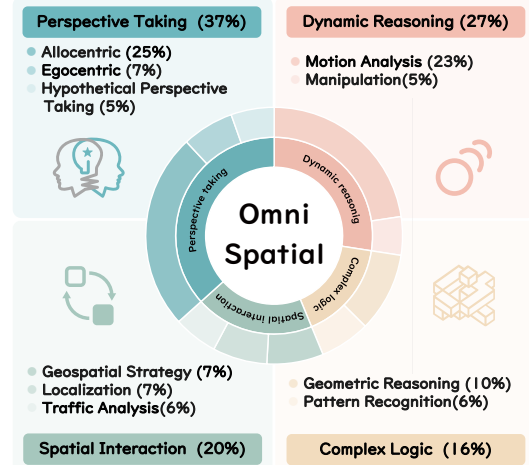


Figure 2: **Benchmark Statistics of OmniSpatial:** The distribution of tasks across 4 main categories.

2.1 TAXONOMY OF VISUAL–SPATIAL REASONING

Our taxonomy is motivated by two complementary perspectives. **(i) Cognitive psychology foundations.** Prior research on spatial cognition highlights partly independent faculties—such as visualization, mental rotation, perspective taking, and spatial updating—that can be systematically assessed in humans (Chabris et al., 2006; Meneghetti et al., 2022). These constructs provide a principled scaffold for analyzing how agents perceive, reason about, and act within space. **(ii) Moving beyond basic spatial relations.** Existing benchmarks are nearly saturated on simple tasks like left–right discrimination, front–back identification, and object counting (Chen et al., 2024; Cai et al., 2024; Du et al., 2024; Szymanska et al., 2024). Yet real-world embodied tasks demand richer reasoning (Kosoy et al., 2025; Pothiraj et al., 2025; Chen et al., 2025; Stogiannidis et al., 2025; Lee et al., 2025) about scene dynamics, multi-step logic, physical interaction, and viewpoint transformation.

Guided by these considerations, we partition visual–spatial reasoning into four complementary dimensions: *dynamic reasoning*, *complex spatial logic*, *spatial interaction*, and *perspective taking*. Each dimension corresponds to a specific cognitive faculty and targets under-explored challenges in prior work, enabling us to probe a broader spectrum of spatial cognition while remaining grounded in psychological theory.

Dynamic Reasoning concerns inferring motion and temporal change from visual evidence. While our benchmark primarily uses static or sparsely sampled frames, such inference is crucial for adaptive decision-making in domains like robotics and navigation.

Complex Spatial Logic involves higher-order reasoning about relations, transformations, and geometric structures. It underpins problem-solving in design, engineering, and manipulation, where anticipating structural or relational changes is essential.

Spatial Interaction emphasizes reasoning guided by environmental constraints and task goals, covering skills such as path planning, obstacle avoidance, and context-aware action selection.

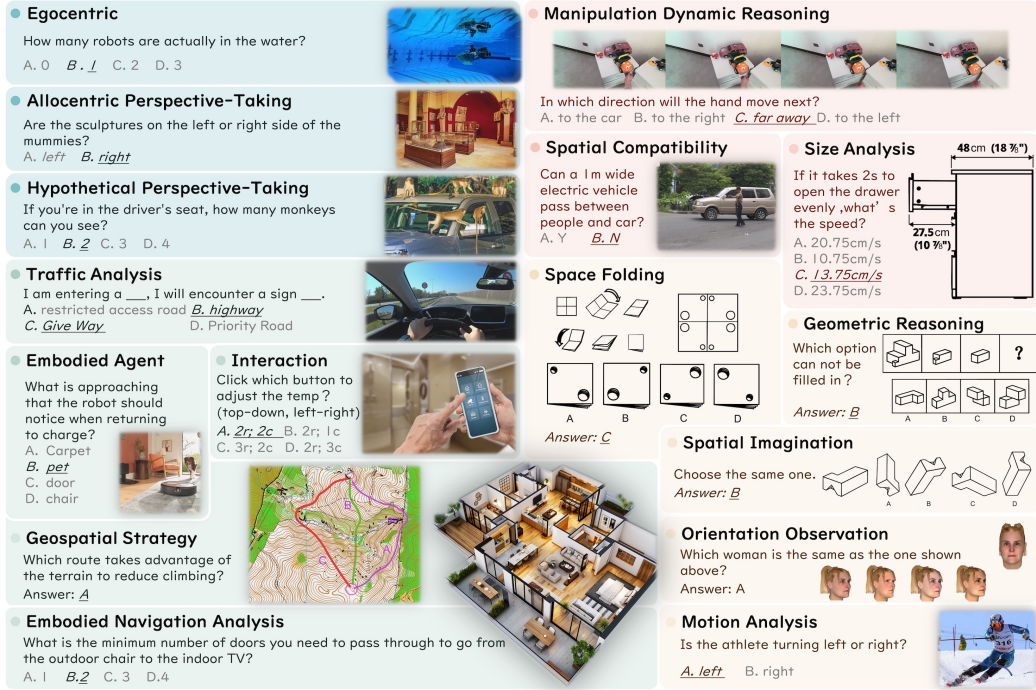


Figure 3: **Tasks Demonstration of OmniSpatial.** Several representative subtasks are selected for demonstration in each of the four task categories. Note: The questions above are slightly simplified for clarity and conciseness.

Perspective Taking captures the ability to adopt alternative viewpoints, supporting navigation, social cognition, and multi-agent coordination. It enables understanding relations from diverse perspectives and fosters flexible problem-solving.

2.2 RATIONALE FOR CLASSIFICATION

This taxonomy balances theoretical comprehensiveness with practical applicability. Dynamic reasoning highlights motion inference, complex logic captures abstract transformations, spatial interaction addresses real-time engagement, and perspective taking reflects cognitive flexibility. Together, these dimensions provide a framework for evaluating spatial reasoning in AI, robotics, and human cognition.

3 OMNISPIATIAL: COMPREHENSIVE SPATIAL REASONING BENCHMARK

3.1 OVERVIEW

We present **OmniSpatial**, a comprehensive benchmark designed to evaluate vision-language models on spatial reasoning. Rather than pursuing sheer data volume, OmniSpatial emphasizes *diversity, structure, and rigor*. It now consists of **8.4K carefully curated question-answer pairs**, substantially larger than earlier prototypes, and covers a broad spectrum of scenarios that demand reasoning beyond pattern recognition.

The dataset integrates heterogeneous sources—web imagery, standardized cognitive tests, driving-exam questions, and prior dataset images such as MME (Liang et al., 2024) and HOI4D (Liu et al., 2022). This mixture enriches both realism and complexity: natural images capture everyday environments and architectures; psychology-inspired tasks introduce scientifically grounded challenges; driving exams provide safety-critical dynamic reasoning; and embodied datasets contribute varied resolutions, viewpoints, and human-object interactions.

Tasks are organized into **4 major categories** and **50 fine-grained subtypes** as shown in Figs. 3 and 7, spanning from basic perspective-taking to dynamic motion prediction and spatial interaction in cluttered scenes. Each item is manually designed and reviewed through multi-round annotation,

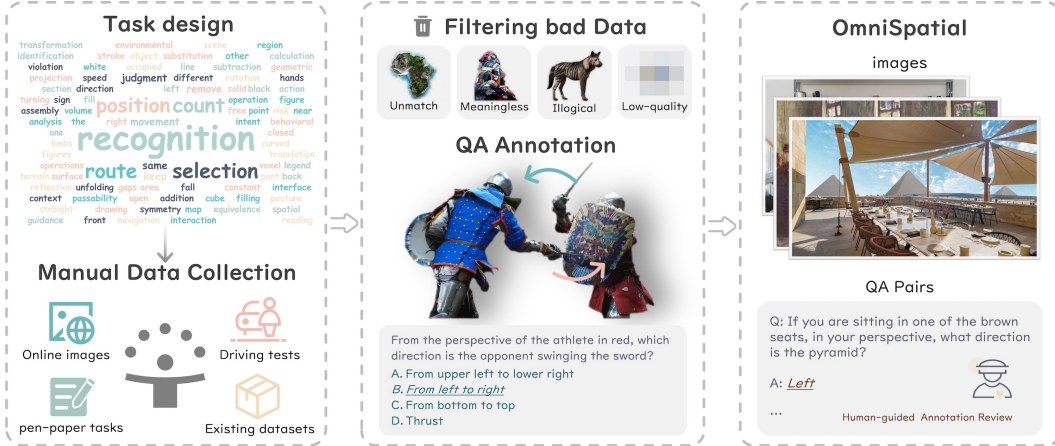


Figure 4: **Data Construction of OmniSpatial.** The pipeline collects images from multiple sources and ensures their quality and relevance through manual selection. Precise annotations are then applied, ensuring each question has a clear, unique answer while maintaining a natural, conversational expression. This process supports the effective training of VLMs in spatial reasoning tasks.

ensuring accuracy, consistency, and minimal ambiguity. This careful curation yields a benchmark that not only broadens the coverage of spatial reasoning but also establishes a reliable ground for evaluating and advancing future multimodal intelligence.

3.2 BENCHMARK CONSTRUCTION

3.2.1 DATA COLLECTION

As described in Section 2, we define four spatial categories and corresponding task types. To build a diverse and information-rich dataset, we design targeted search strategies for each type, optimizing for relevance, diversity, and complexity.

Web Images. Web images form a major part of our data, especially for perspective-taking, dynamic reasoning, and spatial interaction. We use task-specific search terms (e.g., “indoor layout,” “furniture arrangement”) and append filters (“-ai,” “-generated”) to reduce synthetic content. Images are retrieved via Google’s Custom Search JSON API, Web RPA, and manual search, followed by strict filtering to remove irrelevant, low-resolution, or spatially trivial cases (e.g., isolated static objects). The resulting set balances realism and complexity, ensuring broad task coverage. All images are under MIT or CC-BY 4.0 license.

Exam-Based Test Questions. To capture abstract spatial logic, such as 3D transformations, rotations, and perspective shifts, we collect public spatial cognition tests through web scraping and manual curation. We categorize questions by focus and difficulty to maintain balance, removing redundant or knowledge-heavy items in favor of those targeting pure spatial reasoning. This refinement increases challenge diversity and improves benchmark quality.

Driving Test Questions. To evaluate reasoning in dynamic environments, we source tasks from three channels: (i) image-based multiple-choice questions from driving exam websites across at least three countries, (ii) online banks of standardized tasks like turning, lane changing, and parking, and (iii) interactive U.S. driving test videos, from which we extract frames, annotate bounding boxes, and design contextual queries (e.g., “Which bounding box indicates a potential traffic hazard?”). This combination yields realistic and challenging traffic scenarios, enhancing VLM adaptability to safety-critical reasoning tasks.

Existing Dataset Images We integrate two key data sources: MME (Liang et al., 2024) and HOI4D (Liu et al., 2022). MME provides RGB-D data, allowing depth-based spatial inference. We leverage its depth information and **manually** propose physics-based questions such as “If a red car passes me in 5 seconds, what speed should I maintain?” This ensures realistic distance and motion-based reasoning. HOI4D contains extensive human-object interaction videos. We extract sequential frames to create motion prediction tasks, such as “Where will the hand holding the kettle move




Figure 5: **PointGraph**: Enhance Spatial Reasoning through Additional Scene Graphs.




Figure 6: **SpatialCoT**: Enhancing Spatial Imagination through Novel View Synthesis.

next?” By incorporating these datasets, we introduce real-world motion and interaction complexities, further strengthening VLMs’ dynamic reasoning capabilities. Furthermore, to extend our dataset to model training, we partition the dataset into a 1.5K test set and a 6.9K training set. The **test set is entirely human-annotated** and further integrates samples from several existing datasets, including SpatialViz (Wang et al., 2025), PhysBench (Chow et al., 2025), ViewSpatial (Li et al., 2025), and DrivingVQA (Corbière et al., 2025), which substantially enhance the diversity of our dataset.

3.2.2 QUESTION-ANSWER ANNOTATION

We design multiple-choice questions, including binary (true/false) and four-option formats, to enable standardized evaluation while minimizing annotation bias. To ensure naturalness, questions are phrased in conversational and context-rich styles (e.g., “If you are entering the classroom, on which side are the students?”) rather than rigid templates (e.g., “Is [A] on the right of [B]?”). This encourages models to rely on contextual and relational reasoning rather than memorized patterns.

To guarantee clarity and answer uniqueness, we perform multiple rounds of validation and resolve ambiguous references through cross-checking among annotators. Six trained annotators—initially the authors—were involved in labeling. Each annotator underwent task-specific training, and annotations were cross-validated to reduce subjectivity. The inter-annotator agreement reached Krippendorff’s $\alpha = 0.84$, indicating a high level of consistency.

3.3 IMPROVING VISUAL SPATIAL REASONING ABILITIES

3.3.1 POINTGRAPH: EXPLICIT MODELING OF OBJECT RELATIONSHIPS

To strengthen models’ understanding of spatial relations, we introduce **PointGraph**, which constructs structured representations of object relationships within an image. Concretely, we employ open-vocabulary grounding models such as Florence-2 to localize multiple objects and extract their centers and bounding boxes. These detections are then assembled into a JSON-style scene graph encoding object identities and relative positions. By concatenating this structured spatial description with the original query, VLMs are provided with explicit geometric cues that facilitate more accurate reasoning about distances, directions, and configurations (see Fig. 5).

3.3.2 SPATIALCOT: STIMULATING SPATIAL IMAGINATION VIA NOVEL VIEWS

Human spatial reasoning often relies on mental imagery—the ability to imagine how a scene looks from different viewpoints. Inspired by this, we design **SpatialCoT**, which augments visual inputs with 3D novel views to enrich spatial imagination (Shi et al., 2023; Qi et al., 2023b; Liu et al., 2024d). Specifically, we adopt InstantMesh (Xu et al., 2024a) to synthesize six additional perspectives for each input image and compose them into a multi-view collage. This collage is then fed, along with the question, into the VLM as part of a chain-of-thought prompting pipeline. The additional perspectives provide strong geometric priors, helping models disambiguate occlusions, perspective-taking, and other view-dependent reasoning tasks.

4 EXPERIMENTS

4.1 EVALUATION SETUP

To systematically assess spatial reasoning, we evaluate models on the OmniSpatial benchmark under a unified protocol. Our evaluation covers both proprietary and open-source systems, spanning general-

Table 2: **Evaluation on OmniSpatial-test.** All models were tested 5 times and averaged to reduce randomness. **Dark green** indicates the best result and **light green** indicates the second-best result within the group. Gemini-2.5-Pro (Reid et al., 2024), InternVL3-78B (Zhu et al., 2025), and SoFar (Qi et al., 2025) achieve the best performance within their respective groups.

Method	Avg. Rank	Dynamic Reasoning			Spatial Interaction		Complex Logic		Perspective Taking				
		Manipulate	Motion Analysis	Traffic Analysis	Locate	Geospatial Strategy	Pattern Recognition	Geometric Reasoning	Ego Centric	Allo Centric	Hypothetical		
Blind Evaluation													
Random Choice	24.98	-	24.86	26.30	25.88	23.43	27.27	21.44	24.77	22.55	24.84	25.78	
GPT-3.5-turbo (Roumeliotis & Tselikas, 2023)	30.67	-	38.38	29.19	38.35	28.76	36.91	0.82	24.00	42.16	33.67	35.90	
GPT-4-turbo (OpenAI, 2023)	34.06	-	42.97	37.40	41.18	28.95	40.00	22.27	26.32	31.37	33.99	35.42	
Proprietary Models													
GPT-4o-mini-2024-07-18 (Hurst et al., 2024)	42.64	8	55.95	50.29	54.59	43.43	44.91	22.47	29.42	61.57	36.76	34.22	
GPT-4o-2024-11-20 (Hurst et al., 2024)	47.81	5	65.54	57.23	56.47	52.38	54.09	26.29	25.48	75.98	39.49	39.76	
GPT-4.1-nano-2025-04-14 (OpenAI, 2025a)	42.62	9	50.90	53.85	54.90	40.95	42.42	24.40	30.11	53.59	37.23	33.73	
GPT-4.1-mini-2025-04-14 (OpenAI, 2025a)	48.87	4	64.32	56.53	59.06	60.19	56.36	29.28	30.19	72.55	39.57	39.28	
GPT-4.1-2025-04-14 (OpenAI, 2025a)	51.78	2	66.22	64.74	60.00	65.33	60.18	31.75	30.06	70.98	40.64	39.04	
Claude-3.5-sonnet-20241022 (Anthropic, 2024)	46.86	6	54.05	54.57	58.12	68.38	53.09	26.60	31.74	70.00	34.79	39.52	
Claude-3-7-sonnet-20250219 (Anthropic, 2024)	47.53	5	57.57	55.95	56.71	63.81	59.09	29.48	28.39	72.16	36.06	36.63	
Gemini-2.0-flash-lite-02-05 (Anil et al., 2023)	44.03	8	59.19	46.71	60.24	49.52	53.27	21.65	31.23	66.47	36.81	38.80	
Gemini-2.0-flash-exp (Anil et al., 2023)	48.40	2	61.89	56.01	51.76	63.43	59.09	20.82	33.81	72.75	39.20	39.28	
Gemini-2.5-flash-preview-05-20 (Anil et al., 2023)	52.12	1	67.57	62.72	68.24	73.33	60.91	38.14	34.19	75.49	35.90	33.73	
Reasoning Models													
o1-2024-12-17 (Jaech et al., 2024)	50.36	6	71.62	60.98	57.65	63.81	60.00	39.18	27.10	71.57	38.03	36.14	
o4-mini-2025-04-16 (OpenAI, 2025b)	52.77	3	72.97	59.83	60.00	73.33	61.82	34.02	36.77	73.53	40.69	40.96	
o3-2025-04-16 (OpenAI, 2025b)	56.33	1	71.89	66.18	61.18	68.57	65.45	40.21	29.68	77.06	48.40	48.19	
Claude-3-7-sonnet-20250219-thinking (Anthropic, 2024)	48.62	7	57.21	59.73	53.73	67.94	57.27	30.24	28.17	68.63	37.94	36.95	
Gemini-2.5-flash-05-20-thinking (Anil et al., 2023)	53.16	3	70.27	64.74	61.18	72.38	58.18	35.05	36.13	74.12	40.96	32.53	
Gemini-2.5-pro-preview-05-06 (Anil et al., 2023)	55.19	2	67.57	71.39	62.35	75.24	64.55	43.30	34.84	74.51	38.03	37.35	
Open-source Models													
LLaVA-1.5-vicuna-7B (Liu et al., 2024c)	34.97	15	54.46	31.23	35.29	36.19	33.94	29.01	24.18	55.60	34.66	36.14	
LLaVA-onevision-qwen2-7B (Li et al., 2024a)	35.68	14	43.24	38.15	32.94	29.52	41.82	28.87	22.58	47.06	36.17	37.35	
LLaVA-onevision-qwen2-72B (Li et al., 2024a)	45.66	6	62.16	50.29	54.12	60.95	56.36	22.68	25.81	76.47	37.23	33.73	
Gemma-3-4B (Kamath et al., 2025)	39.79	11	41.89	49.71	56.47	27.62	36.36	23.71	24.52	59.80	36.17	38.55	
Gemma-3-12B (Kamath et al., 2025)	43.71	8	54.05	54.91	54.12	47.62	45.45	16.49	30.32	63.73	36.70	33.73	
Gemma-3-27B (Kamath et al., 2025)	44.75	7	56.76	55.78	57.65	50.48	52.73	27.84	29.03	64.71	33.51	32.53	
InternVL3-2B (Zhu et al., 2025)	37.98	13	50.00	40.58	43.29	40.00	40.55	21.86	28.52	55.49	35.11	33.01	
InternVL3-8B (Zhu et al., 2025)	41.60	9	52.43	40.87	48.94	51.05	44.77	24.95	28.63	64.20	38.62	40.96	
InternVL3-14B (Zhu et al., 2025)	45.94	5	54.32	60.17	50.35	51.81	51.45	28.04	28.26	68.04	35.37	34.46	
InternVL3-38B (Zhu et al., 2025)	48.48	2	63.42	63.58	54.59	58.29	50.55	29.90	28.52	72.16	36.76	33.49	
InternVL3-78B (Zhu et al., 2025)	49.33	1	63.78	63.12	56.24	59.24	51.45	27.63	30.19	74.51	38.46	35.90	
Qwen-VL2.5-3B (Wang et al., 2024b)	40.30	10	55.41	47.51	46.12	42.29	44.73	32.16	23.87	59.41	33.30	30.84	
Qwen-VL2.5-7B (Wang et al., 2024b)	39.18	12	58.38	35.09	50.12	45.33	44.00	31.13	29.42	64.51	33.19	37.35	
Qwen-VL2.5-32B (Wang et al., 2024b)	47.36	4	63.06	55.09	51.76	66.29	56.91	26.39	27.48	68.04	37.50	40.24	
Qwen-VL2.5-72B (Wang et al., 2024b)	47.85	3	58.38	60.12	50.12	59.81	53.64	26.19	33.03	71.37	36.81	36.39	
Specialized Spatial Reasoning Models													
SpaceMantis-13B (Chen et al., 2024)	36.36	6	47.03	36.59	40.94	34.86	33.09	22.27	24.39	49.22	38.25	39.28	
SpaceQwen2.5-VL-3B (Chen et al., 2024)	40.25	3	58.11	39.88	41.18	40.95	40.91	29.90	25.81	63.73	38.83	39.76	
SpaceThinker-Qwen2.5VL-3B (Chen et al., 2024)	40.42	2	47.84	53.06	43.29	35.43	38.73	24.33	28.00	58.04	35.11	31.08	
SpatialBot-3B (Cai et al., 2024)	35.68	6	43.24	38.15	32.94	29.52	41.82	28.87	22.58	47.06	36.17	37.35	
RoboPoint-vicuna-v1.5-7B-lora (Yuan et al., 2024)	35.85	6	57.03	28.61	34.82	37.33	40.55	29.90	22.71	50.20	38.72	40.96	
RoboPoint-vicuna-v1.5-13B (Yuan et al., 2024)	34.60	5	55.68	28.15	42.82	32.19	32.55	24.12	27.74	49.02	37.66	33.49	
SoFar-Qwen2.5VL-3B (Qi et al., 2025)	45.14	1	56.49	51.16	54.12	53.14	52.73	31.75	22.88	71.60	36.56	41.69	
Human Evaluation													
Human	92.63	-	94.62	96.07	91.38	95.11	92.15	89.02	85.90	98.53	94.30	90.26	

purpose VLMs, reasoning-oriented LLMs, and spatially specialized models, thereby ensuring broad coverage and fair comparison. We consider four groups of state-of-the-art models:

- *Proprietary Models.* These include the GPT-4o and GPT-4.1 families (Hurst et al., 2024), the Claude series (Anthropic, 2024), and Gemini series (Anil et al., 2023). All are accessed through APIs under zero-shot settings with standardized system prompts (see Section D).
- *Reasoning Models.* We categorize models that explicitly employ long chain-of-thought reasoning, often enhanced through reinforcement learning, such as o1, o3, o4-mini (Jaech et al., 2024; OpenAI, 2025b), and Gemini-2.5 (Anil et al., 2023; Reid et al., 2024). Because their outputs are less amenable to strict parsing, we additionally rely on an automatic judge to compare answers against ground truth, following the LLM-as-a-Judge paradigm (Zheng et al., 2023).
- *Open-Source Models.* This set includes Qwen-VL (Bai et al., 2023), InternVL (Zhu et al., 2025), Gemma (Kamath et al., 2025), and LLaVA-OneVision (Liu et al., 2023b). These are locally deployed with standardized prompts to ensure reproducibility.
- *Specialized Spatial Models.* We further benchmark models designed specifically for spatial reasoning, including SpatialVLM (Chen et al., 2024), RoboPoint (Yuan et al., 2024), SpatialBot (Cai et al., 2024), and SoFar (Qi et al., 2025). These systems incorporate explicit spatial signals such as metric 3D information, point affordances, or semantic orientation to improve reasoning.

Table 3: Comparison of textual Chain-of-Thought and PointGraph on OmniSpatial-test.

Method	Avg. Improve	Dynamic Reasoning		Spatial Interaction		Complex Logic		Perspective Taking				
		Manipulate	Motion Analysis	Traffic Analysis	Locate	Geospatial Strategy	Pattern Recognition	Geometric Reasoning	Ego Centric	Allo Centric	Hypothetical	
GPT-4.1-mini	-	-	-	-	-	-	-	-	-	-	-	
(w/o CoT)	48.86	-	64.05	58.55	57.65	59.43	56.91	28.87	34.06	68.82	37.18	41.20
(w/ Zero-shot CoT)	49.81	+0.95	62.97	58.96	59.06	62.48	58.55	27.63	32.52	69.41	40.11	40.96
(w/ Manual CoT)	49.76	+0.90	65.68	58.90	58.59	64.38	56.91	28.45	32.13	69.61	39.31	41.20
(w/ PointGraph)	50.49	+1.63	67.57	62.14	57.65	64.76	58.18	28.87	30.32	70.59	38.83	42.17
Gemini-2.5-Flash	-	-	-	-	-	-	-	-	-	-	-	-
(w/o CoT)	51.47	-	66.22	65.90	63.53	71.43	66.36	32.99	34.84	70.59	31.91	38.55
(w/ Zero-shot CoT)	51.53	+0.06	63.51	61.27	58.82	67.62	65.45	42.27	34.84	79.41	35.90	32.53
(w/ Manual CoT)	52.12	+0.65	67.57	62.72	68.24	73.33	60.91	38.14	34.19	75.49	35.90	33.73
(w/ PointGraph)	53.23	+1.76	62.16	69.94	64.71	67.62	59.09	29.90	38.06	74.51	37.77	37.35
Qwen-VL2.5-3B	-	-	-	-	-	-	-	-	-	-	-	-
(w/o CoT)	41.45	-	58.65	43.06	39.53	50.67	48.73	32.78	22.58	61.96	37.66	37.35
(w/ Zero-shot CoT)	40.64	-0.81	59.73	43.87	46.12	48.38	43.27	25.36	22.84	59.61	36.54	37.59
(w/ Manual CoT)	40.07	-1.38	55.68	46.65	47.29	40.57	46.00	28.04	24.39	60.39	33.35	31.57
(w/ PointGraph)	44.36	+2.91	55.68	55.20	48.94	52.19	52.36	29.90	25.55	66.08	35.11	31.08

4.2 EVALUATION METRICS

We measure accuracy on multiple-choice questions. For standard proprietary and open-source models, we test four output protocols: direct answer, regular-expression parsing, JSON parsing, and LLM-as-a-Judge (Zheng et al., 2023). For reasoning-oriented models with unstructured CoT outputs, correctness is assessed by GPT-4.1-mini against ground truth. Ablations of these evaluation strategies are provided in Section C.1.

4.3 MAIN RESULTS

Overall Model Performance As illustrated in Table 2, we observe the following findings: (i) Proprietary reasoning models, such as ChatGPT o3 (OpenAI, 2025b) and Gemini-2.5-pro (Anil et al., 2023), achieve the highest performance, surpassing a 56% overall success rate; however, there remains a significant gap compared to human-level understanding, and they require a lot of inference time and tokens. (ii) Open-source models also demonstrate competitive results, with large-scale models like InternVL3-78B (Zhu et al., 2025) and Qwen-VL2.5-72B (Wang et al., 2024b) achieving comparable performance to GPT-4.1-mini and Gemini-2.0-flash-exp. (iii) Specialized Spatial Reasoning Models, due to limitations in dataset coverage and model capacity, struggle to achieve substantial improvements on comprehensive benchmarks.

Category-wise Analysis We observe notable performance differences across spatial reasoning categories: (i) Leveraging their extensive world knowledge and local understanding capabilities, proprietary models have demonstrated strong performance in Dynamic Reasoning and Spatial Interaction, indicating that reasoning models possess high proficiency in temporal understanding, spatial relationship analysis, and map-based **comprehension**. (ii) For Pattern Geometric Reasoning, which involves spatial imagination in planar geometry, even reasoning models designed for extended thinking can only achieve an accuracy of around 30% to 40%, slightly surpassing the random baseline. (iii) Current models exhibit limited perspective-taking abilities, predominantly analyzing scenarios from an ego-centric viewpoint while struggling to imagine perspectives from others’ viewpoints.

Impact of PointGraph & Spatial CoT To test whether structured segmentation improves performance, we apply PointGraph as a pre-processing step for GPT-4.1, Gemini-2.5-flash and Qwen-VL2.5-7B. Results in Table 3 show a clear accuracy boost, particularly in the Dynamic Reasoning and Perspective-Taking Track, validating the benefits of integrating structured object representation, while traditional textual CoT difficult to bring about significant improvement. Fig. 6 further demonstrates the effectiveness of our proposed Spatial CoT on the OmniSpatial Perspective-Taking track. Through novel

Table 4: Performance of Spatial CoT on OmniSpatial Perspective-Taking track.

Method	Avg. Improve	Ego Centric	Allo Centric	Hypothetical	
GPT-4.1-mini	–	–	–	–	
(w/ Zero-shot CoT)	45.56	–	69.41	40.11	40.96
(w/ Spatial CoT)	47.58	+2.02	69.43	42.37	44.34
Qwen-VL2.5-3B	–	–	–	–	–
(w/ Zero-shot CoT)	40.89	–	59.61	36.54	37.59
(w/ Spatial CoT)	42.90	+2.01	60.80	39.25	37.44

Table 5: Training Exploration on OmniSpatial-test.

Method	Avg. Improve	Manipulate	Motion Analysis	Traffic Analysis	Locate	Geospatial Strategy	Pattern Recognition	Geometric Reasoning	Ego Centric	Allo Centric	Hypothetical
Qwen-VL2.5-3B	-	-	-	-	-	-	-	-	-	-	-
Zero-shot	40.30	-	55.41	47.51	46.12	42.29	44.73	32.16	23.87	59.41	33.30
+ OmniSpatial-train (6.9K)	48.12	+7.82	59.19	51.16	50.12	51.81	45.45	34.02	31.74	68.63	36.76
+ Template corpus (200K)	41.59	+1.29	50.90	46.71	40.94	45.33	40.55	28.87	24.39	72.55	35.11

Table 6: Generalization on VSI-Bench. Training with OmniSpatial yields consistent gains.

Method	overall	Appearance Order	Obj Abs Distance	Obj Counting	Obj Rel Distance	Obj Size	Room Size	Route Planning	Obj Rel Direction
Qwen-VL2.5-3B	-	-	-	-	-	-	-	-	-
Zero-shot	34.06	34.63	11.39	40.18	36.20	46.11	38.58	31.96	36.92
+ SpaceR-7B	41.68	46.60	19.63	55.27	34.23	58.32	35.17	34.54	42.84
+ OmniSpatial	43.68	58.25	15.13	57.36	34.37	60.99	41.11	34.02	44.16

view synthesis facilitated by InstantMesh, both GPT-4.1 and Qwen-VL2.5-7B exhibit significant performance improvements, validating the effectiveness of explicit spatial imagination.

4.4 TRAINING EXPLORATION

Supervised Training on OmniSpatial-train. We further study whether OmniSpatial-train can effectively teach spatial skills instead of merely fitting templates. Starting from a strong open-source baseline, supervised fine-tuning on 6.9K samples yields a substantial +7.82 point average gain over zero-shot, with consistent improvements across dynamic, interaction, and perspective-taking oriented tracks. In contrast, training on a much larger 200K template-style corpus that follows the construction process of VSI-Bench (Yang et al., 2024) brings only a marginal +1.29 average gain, underscoring the value of diverse, manually curated spatial tasks over synthetic templates.

Generalization to VSI-Bench. To examine cross-benchmark generalization, we adopt the SpaceR-7B pipeline and compare supervised training with and without OmniSpatial. Adding OmniSpatial improves the overall score on *VSI-Bench* from 41.68 to 43.68. Notably, it boosts categories requiring ordering, counting, and metric/room-size reasoning (e.g., *appearance_order*, *obj_counting*, *obj/room_size*). These results indicate that OmniSpatial provides complementary supervision that transfers to external spatial tasks rather than overfitting to in-benchmark patterns.

5 RELATED WORKS

5.1 BENCHMARKING SPATIAL REASONING

Various studies have introduced innovative benchmarking methodologies (Szymanska et al., 2024; Chen et al., 2024; Cheng et al., 2024; Cai et al., 2024; Song et al., 2024; Qi et al., 2025; Ray et al., 2024) to advance spatial reasoning evaluation. Spatial VQA (Du et al., 2024) was among the first to incorporate spatial information into vision-language models, enabling fundamental spatial relationship reasoning. SpatialBot (Cai et al., 2024) categorized spatial reasoning into various hierarchical levels, extending its applicability to robotic manipulation tasks. RoboSpatial (Song et al., 2024) proposes a large-scale template-based spatial relationship dataset, focusing on positional relationships from different perspectives. VSI-Bench (Yang et al., 2024) combined video data (Chandrasegaran et al., 2024; Liu et al., 2023c; Fu et al., 2024a; Li et al., 2024b; Fang et al., 2024b) with cognitive maps (Momennejad et al., 2023; Apostolopoulos & Groumpos, 2023) to simulate human-like spatial cognition and optimize reasoning in dynamic environments. Recently, SoFar (Qi et al., 2025) introduced the 6-DoF SpatialBench to evaluate the understanding of orientation.

While these benchmarks have made significant contributions, a unified framework encompassing a wide range of complex spatial reasoning tasks remains lacking. Inspired by prior spatial reasoning research (Xu et al., 2024b; Wang et al., 2024a; Lin et al., 2014; Nwankwo et al., 2024), we identified several limitations in existing benchmarks, such as reliance on generated images (Szymanska et al., 2024; Fu et al., 2024b; Kamath et al., 2023; Liu et al., 2023a; Rajabi & Kosecka, 2023; Shiri et al., 2024), LLM-generated templates (Linghu et al., 2024; Du et al., 2024; Radsch et al., 2025), and domain-specific focus (Xie et al., 2025; Chow et al., 2025; Danish et al., 2024). These issues hinder

their comprehensiveness and real-world applicability. To address these gaps, our study proposes a comprehensive and integrative spatial reasoning benchmark.

6 CONCLUSION

We introduce OmniSpatial, a benchmark for comprehensive visual-spatial reasoning. OmniSpatial distills spatial cognition into four primary categories—dynamic reasoning, complex spatial logic, spatial interaction, and perspective-taking—spanning 50 fine-grained subtasks and 8.4 K manually-curated question-answer pairs. Extensive experiments show that state-of-the-art proprietary and open-source VLMs peak at 57% accuracy—over 30 points below human performance—struggling especially with geometric reasoning and non-egocentric perspective taking. To bridge these gaps, we introduce **Point-Graph** for structured scene-graph reasoning and **SpatialCoT** for viewpoint-aware chain-of-thought, both yielding consistent gains and underscoring the value of structured and multi-view reasoning.

REFERENCES

- Rohan Anil, Sebastian Borgeaud, Yonghui Wu, Jean-Baptiste Alayrac, Jiahui Yu, Radu Soricut, Johan Schalkwyk, Andrew M. Dai, Anja Hauth, Katie Millican, David Silver, Slav Petrov, Melvin Johnson, Ioannis Antonoglou, Julian Schrittwieser, Amelia Glaese, Jilin Chen, Emily Pitler, Timothy P. Lillicrap, Angeliki Lazaridou, Orhan Firat, James Molloy, Michael Isard, Paul Ronald Barham, Tom Hennigan, Benjamin Lee, Fabio Viola, Malcolm Reynolds, Yuanzhong Xu, Ryan Doherty, Eli Collins, Clemens Meyer, Eliza Rutherford, Erica Moreira, Kareem Ayoub, Megha Goel, George Tucker, Enrique Piqueras, Maxim Krikun, Iain Barr, Nikolay Savinov, Ivo Danihelka, Becca Roelofs, Anaïs White, Anders Andreassen, Tamara von Glehn, Lakshman Yagati, Mehran Kazemi, Lucas Gonzalez, Misha Khalman, Jakub Sygnowski, and et al. Gemini: A family of highly capable multimodal models. *CoRR*, abs/2312.11805, 2023. 7, 8, 25
- Anthropic. The claude 3 model family: Opus, sonnet, haiku. <https://www.anthropic.com>, 2024. URL https://www-cdn.anthropic.com/de8ba9b01c9ab7cbabf5c33b80b7bbc618857627/Model_Card_Claude_3.pdf. 7
- Ioannis D Apostolopoulos and Peter P Groumpos. Fuzzy cognitive maps: their role in explainable artificial intelligence. *Applied Sciences*, 13(6):3412, 2023. 9
- Alan Baddeley. Working memory. *Comptes Rendus de l’Académie des Sciences-Series III-Sciences de la Vie*, 321(2-3):167–173, 1998. 2
- Jinze Bai, Shuai Bai, Shusheng Yang, Shijie Wang, Sinan Tan, Peng Wang, Junyang Lin, Chang Zhou, and Jingren Zhou. Qwen-vl: A frontier large vision-language model with versatile abilities. *CoRR*, abs/2308.12966, 2023. 7, 24
- Yoav Bar-Anan, Nira Liberman, and Yaacov Trope. The association between psychological distance and construal level: evidence from an implicit association test. *Journal of experimental psychology: General*, 135(4):609, 2006. 2
- Tom Brown, Benjamin Mann, Nick Ryder, Melanie Subbiah, Jared D Kaplan, Prafulla Dhariwal, Arvind Neelakantan, Pranav Shyam, Girish Sastry, Amanda Askell, et al. Language models are few-shot learners. *Advances in neural information processing systems*, 33:1877–1901, 2020. 24
- Jeffrey Buckley, Niall Seery, and Donal Canty. A heuristic framework of spatial ability: A review and synthesis of spatial factor literature to support its translation into stem education. *Educational Psychology Review*, 30(3):947–972, 2018. 25
- Wenxiao Cai, Yaroslav Ponomarenko, Jianhao Yuan, Xiaoqi Li, Wankou Yang, Hao Dong, and Bo Zhao. Spatialbot: Precise spatial understanding with vision language models. *CoRR*, abs/2406.13642, 2024. 2, 3, 7, 9, 25
- Christopher F Chabris, Thomas E Jerde, Anita W Woolley, Margaret E Gerbasi, Jonathon P Schuldt, Sean L Bennett, J Richard Hackman, and Stephen M Kosslyn. Spatial and object visualization cognitive styles: Validation studies in 3800 individuals. *Group brain technical report*, 2(1-20):2, 2006. 3
- Keshigeyan Chandrasegaran, Agrim Gupta, Lea M Hadzic, Taran Kota, Jimming He, Cristóbal Eyzaguirre, Zane Durante, Manling Li, Jiajun Wu, and Fei-Fei Li. Hourvideo: 1-hour video-language understanding. *Advances in Neural Information Processing Systems*, 37:53168–53197, 2024. 9, 27

- Boyuan Chen, Zhuo Xu, Sean Kirmani, Brian Ichter, Dorsa Sadigh, Leonidas J. Guibas, and Fei Xia. Spatialvlm: Endowing vision-language models with spatial reasoning capabilities. In *IEEE/CVF Conference on Computer Vision and Pattern Recognition, CVPR 2024, Seattle, WA, USA, June 16-22, 2024*, pp. 14455–14465. IEEE, 2024. [2](#), [3](#), [7](#), [9](#), [25](#)
- Shiqi Chen, Tongyao Zhu, Ruochen Zhou, Jinghan Zhang, Siyang Gao, Juan Carlos Niebles, Mor Geva, Junxian He, Jiajun Wu, and Manling Li. Why is spatial reasoning hard for vlms? an attention mechanism perspective on focus areas. *CoRR*, abs/2503.01773, 2025. [2](#), [3](#)
- An-Chieh Cheng, Hongxu Yin, Yang Fu, Qiushan Guo, Ruihan Yang, Jan Kautz, Xiaolong Wang, and Sifei Liu. Spatialrgpt: Grounded spatial reasoning in vision-language models. In Amir Globersons, Lester Mackey, Danielle Belgrave, Angela Fan, Ulrich Paquet, Jakub M. Tomczak, and Cheng Zhang (eds.), *Advances in Neural Information Processing Systems 38: Annual Conference on Neural Information Processing Systems 2024, NeurIPS 2024, Vancouver, BC, Canada, December 10 - 15, 2024*, 2024. [2](#), [9](#), [25](#)
- Junmo Cho, Jaesik Yoon, and Sungjin Ahn. Spatially-aware transformers for embodied agents. 2024. [25](#)
- Wei Chow, Jiageng Mao, Boyi Li, Daniel Seita, Vitor Guizilini, and Yue Wang. Physbench: Benchmarking and enhancing vision-language models for physical world understanding. *CoRR*, abs/2501.16411, 2025. [6](#), [9](#)
- Charles Corbière, Simon Roburin, Syrielle Montariol, Antoine Bosselut, and Alexandre Alahi. Retrieval-based interleaved visual chain-of-thought in real-world driving scenarios. *arXiv preprint arXiv:2501.04671*, 2025. [6](#)
- Muhammad Sohail Danish, Muhammad Akhtar Munir, Syed Roshan Ali Shah, Kartik Kuckreja, Fahad Shahbaz Khan, Paolo Fraccaro, Alexandre Lacoste, and Salman H. Khan. Geobench-vlm: Benchmarking vision-language models for geospatial tasks. *CoRR*, abs/2411.19325, 2024. [9](#)
- DeepSeek-AI, Daya Guo, Dejian Yang, Haowei Zhang, Junxiao Song, Ruoyu Zhang, Runxin Xu, Qihao Zhu, Shiron Ma, Peiyi Wang, Xiao Bi, Xiaokang Zhang, Xingkai Yu, Yu Wu, Z. F. Wu, Zhibin Gou, Zhihong Shao, Zhuoshu Li, Ziyi Gao, Aixin Liu, Bing Xue, Bingxuan Wang, Bochao Wu, Bei Feng, Chengda Lu, Chenggang Zhao, Chengqi Deng, Chenyu Zhang, Chong Ruan, Damai Dai, Deli Chen, Dongjie Ji, Erhang Li, Fangyun Lin, Fucong Dai, Fuli Luo, Guangbo Hao, Guanting Chen, Guowei Li, H. Zhang, Han Bao, Hanwei Xu, Haocheng Wang, Honghui Ding, Huajian Xin, Huazuo Gao, Hui Qu, Hui Li, Jianzhong Guo, Jiashi Li, Jiawei Wang, Jingchang Chen, Jingyang Yuan, Junjie Qiu, Junlong Li, J. L. Cai, Jiaqi Ni, Jian Liang, Jin Chen, Kai Dong, Kai Hu, Kaige Gao, Kang Guan, Kexin Huang, Kuai Yu, Lean Wang, Lecong Zhang, Liang Zhao, Litong Wang, Liyue Zhang, Lei Xu, Leyi Xia, Mingchuan Zhang, Minghua Zhang, Minghui Tang, Meng Li, Miaojun Wang, Mingming Li, Ning Tian, Panpan Huang, Peng Zhang, Qiancheng Wang, Qinyu Chen, Qiushi Du, Ruiqi Ge, Ruisong Zhang, Ruizhe Pan, Runji Wang, R. J. Chen, R. L. Jin, Ruyi Chen, Shanghao Lu, Shangyan Zhou, Shanhuang Chen, Shengfeng Ye, Shiyu Wang, Shuiping Yu, Shunfeng Zhou, Shuting Pan, and S. S. Li. Deepseek-r1: Incentivizing reasoning capability in llms via reinforcement learning. *CoRR*, abs/2501.12948, 2025. [27](#), [28](#)
- Runpei Dong, Zekun Qi, Linfeng Zhang, Junbo Zhang, Jianjian Sun, Zheng Ge, Li Yi, and Kaisheng Ma. Autoencoders as cross-modal teachers: Can pretrained 2d image transformers help 3d representation learning? In *Int. Conf. Learn. Represent. (ICLR)*, 2023. [28](#)
- Runpei Dong, Chunrui Han, Yuang Peng, Zekun Qi, Zheng Ge, Jinrong Yang, Liang Zhao, Jianjian Sun, Hongyu Zhou, Haoran Wei, Xiangwen Kong, Xiangyu Zhang, Kaisheng Ma, and Li Yi. DreamLLM: Synergistic multimodal comprehension and creation. In *Int. Conf. Learn. Represent. (ICLR)*, 2024. [28](#)
- Danny Driess, Fei Xia, Mehdi S. M. Sajjadi, Corey Lynch, Aakanksha Chowdhery, Brian Ichter, Ayzaan Wahid, Jonathan Tompson, Quan Vuong, Tianhe Yu, Wenlong Huang, Yevgen Chebotar, Pierre Sermanet, Daniel Duckworth, Sergey Levine, Vincent Vanhoucke, Karol Hausman, Marc Toussaint, Klaus Greff, Andy Zeng, Igor Mordatch, and Pete Florence. Palm-e: An embodied multimodal language model. In *Int. Conf. Mach. Learn. (ICML)*, 2023. [2](#), [25](#)
- Mengfei Du, Binhao Wu, Zejun Li, Xuanjing Huang, and Zhongyu Wei. Embspatial-bench: Benchmarking spatial understanding for embodied tasks with large vision-language models. In Lun-Wei Ku, Andre Martins, and Vivek Srikumar (eds.), *Proceedings of the 62nd Annual Meeting of the Association for Computational Linguistics, ACL 2024 - Short Papers, Bangkok, Thailand, August 11-16, 2024*, pp. 346–355. Association for Computational Linguistics, 2024. [2](#), [3](#), [9](#)
- Jiafei Duan, Wilbert Pumacay, Nishanth Kumar, Yi Ru Wang, Shulin Tian, Wentao Yuan, Ranjay Krishna, Dieter Fox, Ajay Mandlekar, and Yijie Guo. AHA: A vision-language-model for detecting and reasoning over failures in robotic manipulation. *CoRR*, abs/2410.00371, 2024. [25](#)
- J Eliot and IM Smith. An international directory of spatial tests. atlantic highlands, 1983. [25](#)

- Guofan Fan, Zekun Qi, Wenkai Shi, and Kaisheng Ma. Point-gcc: Universal self-supervised 3d scene pre-training via geometry-color contrast. In Jianfei Cai, Mohan S. Kankanhalli, Balakrishnan Prabhakaran, Susanne Boll, Ramanathan Subramanian, Liang Zheng, Vivek K. Singh, Pablo César, Lexing Xie, and Dong Xu (eds.), *Proceedings of the 32nd ACM International Conference on Multimedia, MM 2024, Melbourne, VIC, Australia, 28 October 2024 - 1 November 2024*, pp. 4709–4718. ACM, 2024. [28](#)
- Kuan Fang, Fangchen Liu, Pieter Abbeel, and Sergey Levine. MOKA: Open-World Robotic Manipulation through Mark-Based Visual Prompting. In *Proceedings of Robotics: Science and Systems*, Delft, Netherlands, July 2024a. [28](#)
- Xinyu Fang, Kangrui Mao, Haodong Duan, Xiangyu Zhao, Yining Li, Dahua Lin, and Kai Chen. Mmbench-video: A long-form multi-shot benchmark for holistic video understanding. 2024b. [9](#)
- Chaoyou Fu, Yuhan Dai, Yondong Luo, Lei Li, Shuhuai Ren, Renrui Zhang, Zihan Wang, Chenyu Zhou, Yunhang Shen, Mengdan Zhang, Peixian Chen, Yanwei Li, Shaohui Lin, Sirui Zhao, Ke Li, Tong Xu, Xiaowu Zheng, Enhong Chen, Rongrong Ji, and Xing Sun. Video-mme: The first-ever comprehensive evaluation benchmark of multi-modal llms in video analysis. *CoRR*, abs/2405.21075, 2024a. [9](#)
- Xingyu Fu, Yushi Hu, Bangzheng Li, Yu Feng, Haoyu Wang, Xudong Lin, Dan Roth, Noah A. Smith, Wei-Chiu Ma, and Ranjay Krishna. BLINK: multimodal large language models can see but not perceive. In Ales Leonardis, Elisa Ricci, Stefan Roth, Olga Russakovsky, Torsten Sattler, and Gül Varol (eds.), *Computer Vision - ECCV 2024 - 18th European Conference, Milan, Italy, September 29-October 4, 2024, Proceedings, Part XXIII*, volume 15081 of *Lecture Notes in Computer Science*, pp. 148–166. Springer, 2024b. [2](#), [9](#)
- Howard E Gardner. *Frames of mind: The theory of multiple intelligences*. Basic books, 2011. [2](#), [25](#)
- Ziyu Guo, Renrui Zhang, Xiangyang Zhu, Yiwen Tang, Xianzheng Ma, Jiaming Han, Kexin Chen, Peng Gao, Xianzhi Li, Hongsheng Li, and Pheng-Ann Heng. Point-bind & point-llm: Aligning point cloud with multi-modality for 3d understanding, generation, and instruction following. *CoRR*, abs/2309.00615, 2023. [28](#)
- Jiawei He, Danshi Li, Xinqiang Yu, Zekun Qi, Wenyao Zhang, Jiayi Chen, Zhaoxiang Zhang, Zhizheng Zhang, Li Yi, and He Wang. Dexvlg: Dexterous vision-language-grasp model at scale. *CoRR*, abs/2507.02747, 2025a. [25](#)
- Kaiming He, Xinlei Chen, Saining Xie, Yanghao Li, Piotr Dollár, and Ross B. Girshick. Masked autoencoders are scalable vision learners. In *IEEE/CVF Conf. Comput. Vis. Pattern Recog. (CVPR)*, 2022. [24](#)
- Xialin He, Runpei Dong, Zixuan Chen, and Saurabh Gupta. Learning getting-up policies for real-world humanoid robots. *CoRR*, abs/2502.12152, 2025b. [28](#)
- Mary Hegarty. Components of spatial intelligence. In *Psychology of learning and motivation*, volume 52, pp. 265–297. Elsevier, 2010. [25](#)
- Mary Hegarty and D Waller. Individual differences in spatial abilities. *The Cambridge handbook of visuospatial thinking*, pp. 121–169, 2005. [25](#)
- Geoffrey E. Hinton, Oriol Vinyals, and Jeffrey Dean. Distilling the knowledge in a neural network. In *Adv. Neural Inform. Process. Syst. (NeurIPS)*, volume abs/1503.02531, 2015. [28](#)
- Haoxu Huang, Fanqi Lin, Yingdong Hu, Shengjie Wang, and Yang Gao. Copa: General robotic manipulation through spatial constraints of parts with foundation models. *CoRR*, abs/2403.08248, 2024a. [25](#), [28](#)
- Wenlong Huang, Chen Wang, Yunzhu Li, Ruohan Zhang, and Li Fei-Fei. Rekep: Spatio-temporal reasoning of relational keypoint constraints for robotic manipulation. In *Annu. Conf. Robot. Learn. (CoRL)*, 2024b. [2](#), [25](#), [28](#)
- Aaron Hurst, Adam Lerer, Adam P. Goucher, Adam Perelman, Aditya Ramesh, Aidan Clark, AJ Ostrow, Akila Welihinda, Alan Hayes, Alec Radford, Aleksander Madry, Alex Baker-Whitcomb, Alex Beutel, Alex Borzunov, Alex Carney, Alex Chow, Alex Kirillov, Alex Nichol, Alex Paino, Alex Renzin, Alex Tachard Passos, Alexander Kirillov, Alexi Christakis, Alexis Conneau, Ali Kamali, Allan Jabri, Allison Moyer, Allison Tam, Amadou Crookes, Amin Tootoonchian, Ananya Kumar, Andrea Vallone, Andrej Karpathy, Andrew Braunstein, Andrew Cann, Andrew Codisoti, Andrew Galu, Andrew Kondrich, Andrew Tulloch, Andrey Mishchenko, Angela Baek, Angela Jiang, Antoine Pelisse, Antonia Woodford, Anuj Gosalia, Arka Dhar, Ashley Pantuliano, Avi Nayak, Avital Oliver, Barret Zoph, Behrooz Ghorbani, Ben Leimberger, Ben Rossen, Ben Sokolowsky, Ben Wang, Benjamin Zweig, Beth Hoover, Blake Samic, Bob McGrew, Bobby Spero, Bogo Gierler, Bowen Cheng, Brad Lightcap, Brandon Walkin, Brendan Quinn, Brian Guarraci, Brian Hsu, Bright Kellogg, Brydon Eastman, Camillo Lugaresi, Carroll L. Wainwright, Cary Bassin, Cary Hudson, Casey Chu, Chad Nelson, Chak Li, Chan Jun Shern, Channing Conger, Charlotte Barette, Chelsea Voss, Chen

- Ding, Cheng Lu, Chong Zhang, Chris Beaumont, Chris Hallacy, Chris Koch, Christian Gibson, Christina Kim, Christine Choi, Christine McLeavey, Christopher Hesse, Claudia Fischer, Clemens Winter, Coley Czarnecki, Colin Jarvis, Colin Wei, Constantin Koumouzelis, and Dane Sherburn. Gpt-4o system card. *CoRR*, abs/2410.21276, 2024. 7, 25
- Aaron Jaech, Adam Kalai, Adam Lerer, Adam Richardson, Ahmed El-Kishky, Aiden Low, Alec Helyar, Aleksander Madry, Alex Beutel, Alex Carney, Alex Iftimie, Alex Karpenko, Alex Tachard Passos, Alexander Neitz, Alexander Prokofiev, Alexander Wei, Allison Tam, Ally Bennett, Ananya Kumar, Andre Saraiva, Andrea Vallone, Andrew Duberstein, Andrew Kondrich, Andrey Mishchenko, Andy Applebaum, Angela Jiang, Ashvin Nair, Barret Zoph, Behrooz Ghorbani, Ben Rossen, Benjamin Sokolowsky, Boaz Barak, Bob McGrew, Borys Minaiev, Botao Hao, Bowen Baker, Brandon Houghton, Brandon McKinzie, Brydon Eastman, Camillo Lugaresi, Cary Bassin, Cary Hudson, Chak Ming Li, Charles de Bourcy, Chelsea Voss, Chen Shen, Chong Zhang, Chris Koch, Chris Orsinger, Christopher Hesse, Claudia Fischer, Clive Chan, Dan Roberts, Daniel Kappler, Daniel Levy, Daniel Selsam, David Dohan, David Farhi, David Mely, David Robinson, Dimitris Tsipras, Doug Li, Dragos Oprica, Eben Freeman, Eddie Zhang, Edmund Wong, Elizabeth Proehl, Enoch Cheung, Eric Mitchell, Eric Wallace, Erik Ritter, Evan Mays, Fan Wang, Felipe Petroski Such, Filippo Raso, Florencia Leoni, Foivos Tsimpouras, Francis Song, Fred von Lohmann, Freddie Sulit, Geoff Salmon, Giambattista Parascandolo, Gildas Chabot, Grace Zhao, Greg Brockman, Guillaume Leclerc, Hadi Salman, Haiming Bao, Hao Sheng, Hart Andrin, Hessam Bagherinezhad, Hongyu Ren, Hunter Lightman, Hyung Won Chung, Ian Kivlichan, Ian O’Connell, Ian Osband, Ignasi Clavera Gilaberte, and Ilge Akkaya. Openai o1 system card. *CoRR*, abs/2412.16720, 2024. 7, 27
- Aishwarya Kamath, Johan Ferret, Shreya Pathak, Nino Vieillard, Ramona Merhej, Sarah Perrin, Tatiana Matejovicova, Alexandre Ramé, Morgane Riviére, Louis Rouillard, Thomas Mesnard, Geoffrey Cideron, Jean-Bastien Grill, Sabela Ramos, Edouard Yvinec, Michelle Casbon, Etienne Pot, Ivo Penchev, Gaël Liu, Francesco Visin, Kathleen Kenealy, Lucas Beyer, Xiaohai Zhai, Anton Tsitsulin, Róbert Busa-Fekete, Alex Feng, Naveen Sachdeva, Benjamin Coleman, Yi Gao, Basil Mustafa, Iain Barr, Emilio Parisotto, David Tian, Matan Eyal, Colin Cherry, Jan-Thorsten Peter, Danila Sinopalnikov, Surya Bhupatiraju, Rishabh Agarwal, Mehran Kazemi, Dan Malkin, Ravin Kumar, David Vilar, Idan Brusilovsky, Jiaming Luo, Andreas Steiner, Abe Friesen, Abhanshu Sharma, Abheesht Sharma, Adi Mayrav Gilady, Adrian Goedeckemeyer, Alaa Saade, Alexander Kolesnikov, Alexei Bendebury, Alvin Abdagic, Amit Vadi, András György, André Susano Pinto, Anil Das, Ankur Bapna, Antoine Miech, Antoine Yang, Antonia Paterson, Ashish Shenoy, Ayan Chakrabarti, Bilal Piot, Bo Wu, Bobak Shahriari, Bryce Petrini, Charlie Chen, Charline Le Lan, Christopher A. Choquette-Choo, CJ Carey, Cormac Brick, Daniel Deutsch, Danielle Eisenbud, Dee Cattle, Derek Cheng, Dimitris Paparas, Divyashree Shivakumar Sreepathihalli, Doug Reid, Dustin Tran, Dustin Zelle, Eric Noland, Erwin Huizenga, Eugene Kharitonov, Frederick Liu, Gagik Amirkhanyan, Glenn Cameron, Hadi Hashemi, Hanna Klimczak-Plucinska, Harman Singh, Harsh Mehta, Harshal Tushar Lehri, Hussein Hazimeh, Ian Ballantyne, Idan Szepkator, and Ivan Nardini. Gemma 3 technical report. *CoRR*, abs/2503.19786, 2025. 7
- Amita Kamath, Jack Hessel, and Kai-Wei Chang. What’s “up” with vision-language models? investigating their struggle with spatial reasoning. pp. 9161–9175, 2023. 2, 9
- Eliza Kosoy, Annya Dahmani, Andrew K. Lampinen, Iulia M. Comsa, Soojin Jeong, Ishita Dasgupta, and Kelsey Allen. Decoupling the components of geometric understanding in vision language models. *CoRR*, abs/2503.03840, 2025. 2, 3
- Jongwon Lee and Robert Bednarz. Components of spatial thinking: Evidence from a spatial thinking ability test. *Journal of geography*, 111(1):15–26, 2012. 25
- Phillip Y Lee, Jihyeon Je, Chanho Park, Mikaela Angelina Uy, Leonidas Guibas, and Minhyuk Sung. Perspective-aware reasoning in vision-language models via mental imagery simulation. *CoRR*, abs/2504.17207, 2025. 3
- Bo Li, Yuanhan Zhang, Dong Guo, Renrui Zhang, Feng Li, Hao Zhang, Kaichen Zhang, Yanwei Li, Ziwei Liu, and Chunyuan Li. Llava-onevision: Easy visual task transfer. *CoRR*, abs/2408.03326, 2024a. 7
- Dingming Li, Hongxing Li, Zixuan Wang, Yuchen Yan, Hang Zhang, Siqi Chen, Guiyang Hou, Shengpei Jiang, Wenqi Zhang, Yongliang Shen, et al. Viewspatial-bench: Evaluating multi-perspective spatial localization in vision-language models. *arXiv preprint arXiv:2505.21500*, 2025. 6
- Kunchang Li, Yali Wang, Yinan He, Yizhuo Li, Yi Wang, Yi Liu, Zun Wang, Jilan Xu, Guo Chen, Ping Lou, Limin Wang, and Yu Qiao. Mvbench: A comprehensive multi-modal video understanding benchmark. In *IEEE/CVF Conference on Computer Vision and Pattern Recognition, CVPR 2024, Seattle, WA, USA, June 16-22, 2024*, pp. 22195–22206. IEEE, 2024b. 9
- Zijing Liang, Yanjie Xu, Yifan Hong, Penghui Shang, Qi Wang, Qiang Fu, and Ke Liu. A survey of multimodal large language models. In *Proceedings of the 3rd International Conference on Computer, Artificial Intelligence and Control Engineering*, pp. 405–409, 2024. 4, 5

- Tsung-Yi Lin, Michael Maire, Serge J. Belongie, James Hays, Pietro Perona, Deva Ramanan, Piotr Dollár, and C. Lawrence Zitnick. Microsoft COCO: common objects in context. In David J. Fleet, Tomás Pajdla, Bernt Schiele, and Tinne Tuytelaars (eds.), *Computer Vision - ECCV 2014 - 13th European Conference, Zurich, Switzerland, September 6-12, 2014, Proceedings, Part V*, volume 8693 of *Lecture Notes in Computer Science*, pp. 740–755. Springer, 2014. [9](#)
- Xiongkun Linghu, Jiangyong Huang, Xuesong Niu, Xiaojian (Shawn) Ma, Baoxiong Jia, and Siyuan Huang. Multi-modal situated reasoning in 3d scenes. 2024. [9](#)
- Benlin Liu, Yuhao Dong, Yiqin Wang, Yongming Rao, Yansong Tang, Wei-Chiu Ma, and Ranjay Krishna. Coarse correspondence elicit 3d spacetime understanding in multimodal language model. *CoRR*, abs/2408.00754, 2024a. [25](#)
- Fangyu Liu, Guy Emerson, and Nigel Collier. Visual spatial reasoning. *Trans. Assoc. Comput. Linguistics*, 11: 635–651, 2023a. [2](#), [9](#)
- Hao Liu, Wilson Yan, Matei Zaharia, and Pieter Abbeel. World model on million-length video and language with blockwise ringattention. *CoRR*, abs/2402.08268, 2024b. [25](#)
- Haotian Liu, Chunyuan Li, Qingyang Wu, and Yong Jae Lee. Visual instruction tuning. In *Adv. Neural Inform. Process. Syst. (NeurIPS)*, 2023b. [7](#)
- Haotian Liu, Chunyuan Li, Yuheng Li, and Yong Jae Lee. Improved baselines with visual instruction tuning. In *IEEE/CVF Conf. Comput. Vis. Pattern Recog. (CVPR)*, 2024c. [7](#)
- Yuan Liu, Haodong Duan, Yuanhan Zhang, Bo Li, Songyang Zhang, Wangbo Zhao, Yike Yuan, Jiaqi Wang, Conghui He, Ziwei Liu, Kai Chen, and Dahua Lin. Mmbench: Is your multi-modal model an all-around player? *CoRR*, abs/2307.06281, 2023c. [9](#)
- Yuan Liu, Cheng Lin, Zijiao Zeng, Xiaoxiao Long, Lingjie Liu, Taku Komura, and Wenping Wang. Syncdreamer: Generating multiview-consistent images from a single-view image. In *The Twelfth International Conference on Learning Representations, ICLR 2024, Vienna, Austria, May 7-11, 2024*. OpenReview.net, 2024d. [6](#)
- Yunze Liu, Yun Liu, Che Jiang, Kangbo Lyu, Weikang Wan, Hao Shen, Boqiang Liang, Zhoujie Fu, He Wang, and Li Yi. HOI4D: A 4d egocentric dataset for category-level human-object interaction. In *IEEE/CVF Conf. Comput. Vis. Pattern Recog. (CVPR)*, 2022. [4](#), [5](#), [27](#)
- Chenyang Ma, Kai Lu, Ta Ying Cheng, Niki Trigoni, and Andrew Markham. Spatialpin: Enhancing spatial reasoning capabilities of vision-language models through prompting and interacting 3d priors. In Amir Globersons, Lester Mackey, Danielle Belgrave, Angela Fan, Ulrich Paquet, Jakub M. Tomczak, and Cheng Zhang (eds.), *Advances in Neural Information Processing Systems 38: Annual Conference on Neural Information Processing Systems 2024, NeurIPS 2024, Vancouver, BC, Canada, December 10 - 15, 2024*, 2024. [2](#)
- Margherita Malanchini, Kaili Rimfeld, Nicholas G Shakeshaft, Andrew McMillan, Kerry L Schofield, Maja Rodic, Valerio Rossi, Yulia Kavas, Philip S Dale, Elliot M Tucker-Drob, et al. Evidence for a unitary structure of spatial cognition beyond general intelligence. *npj Science of Learning*, 5(1):9, 2020. [25](#)
- Lynn McGarvey, Lixin Luo, Zachary Hawes, and Spatial Reasoning Study Group. Spatial skills framework for young engineers. *Early engineering learning*, pp. 53–81, 2018. [25](#)
- Chiara Meneghetti, Laura Miola, Tommaso Feraco, Veronica Muffato, and Tommaso Feraco Miola. Individual differences in navigation: an introductory overview. *Prime archives in psychology*, 2, 2022. [3](#)
- Ida Momennejad, Hosein Hasanbeig, Felipe Vieira Frujeri, Hiteshi Sharma, Nebojsa Jojic, Hamid Palangi, Robert Osazuwa Ness, and Jonathan Larson. Evaluating cognitive maps and planning in large language models with cogeval. 2023. [2](#), [9](#)
- Yao Mu, Qinglong Zhang, Mengkang Hu, Wenhai Wang, Mingyu Ding, Jun Jin, Bin Wang, Jifeng Dai, Yu Qiao, and Ping Luo. Embodiedgpt: Vision-language pre-training via embodied chain of thought. In *Adv. Neural Inform. Process. Syst. (NeurIPS)*, 2023. [25](#)
- Soroush Nasiriany, Fei Xia, Wenhao Yu, Ted Xiao, Jacky Liang, Ishita Dasgupta, Annie Xie, Danny Driess, Ayzaan Wahid, Zhuo Xu, Quan Vuong, Tingnan Zhang, Tsang-Wei Edward Lee, Kuang-Huei Lee, Peng Xu, Sean Kirmani, Yuke Zhu, Andy Zeng, Karol Hausman, Nicolas Heess, Chelsea Finn, Sergey Levine, and Brian Ichter. PIVOT: iterative visual prompting elicits actionable knowledge for vlms. In *Forty-first International Conference on Machine Learning, ICML 2024, Vienna, Austria, July 21-27, 2024*. OpenReview.net, 2024. [25](#)

-
- Nora S Newcombe and Thomas F Shipley. Thinking about spatial thinking: New typology, new assessments. In *Studying visual and spatial reasoning for design creativity*, pp. 179–192. Springer, 2014. 25
- Linus Nwankwo, Bjoern Ellensohn, Vedant Dave, Peter Hofer, Jan Forstner, Marlene Villneuve, Robert Galler, and Elmar Rueckert. Envodat: A large-scale multisensory dataset for robotic spatial awareness and semantic reasoning in heterogeneous environments. *CoRR*, abs/2410.22200, 2024. 9
- OpenAI. GPT-4 technical report. *CoRR*, abs/2303.08774, 2023. 7
- OpenAI. Introducing gpt-4.1 in the api, 2025a. URL <https://openai.com/index/gpt-4-1>. 7
- OpenAI. Openai o3 and o4-mini system card, 2025b. URL <https://openai.com/research/o3-o4-mini-system-card>. 2, 7, 8, 28
- Maxime Oquab, Timothée Darcet, Théo Moutakanni, Huy V. Vo, Marc Szafraniec, Vasil Khalidov, Pierre Fernandez, Daniel Haziza, Francisco Massa, Alaaeldin El-Nouby, Mido Assran, Nicolas Ballas, Wojciech Galuba, Russell Howes, Po-Yao Huang, Shang-Wen Li, Ishan Misra, Michael Rabbat, Vasu Sharma, Gabriel Synnaeve, Hu Xu, Hervé Jégou, Julien Mairal, Patrick Labatut, Armand Joulin, and Piotr Bojanowski. Dinov2: Learning robust visual features without supervision. *Trans. Mach. Learn. Res.*, 2024, 2024. 24
- Yuang Peng, Yuxin Cui, Haomiao Tang, Zekun Qi, Runpei Dong, Jing Bai, Chunrui Han, Zheng Ge, Xiangyu Zhang, and Shu-Tao Xia. Dreambench++: A human-aligned benchmark for personalized image generation. *CoRR*, abs/2406.16855, 2024. 28
- Atin Pothiraj, Elias Stengel-Eskin, Jaemin Cho, and Mohit Bansal. Capture: Evaluating spatial reasoning in vision language models via occluded object counting. *CoRR*, abs/2504.15485, 2025. 2, 3
- Fred H Previc. The neuropsychology of 3-d space. *Psychological bulletin*, 124(2):123, 1998. 2
- Charles Ruizhongtai Qi, Hao Su, Kaichun Mo, and Leonidas J. Guibas. Pointnet: Deep learning on point sets for 3d classification and segmentation. In *IEEE/CVF Conf. Comput. Vis. Pattern Recog. (CVPR)*, pp. 77–85, 2017a. 28
- Charles Ruizhongtai Qi, Li Yi, Hao Su, and Leonidas J. Guibas. Pointnet++: Deep hierarchical feature learning on point sets in a metric space. In *Adv. Neural Inform. Process. Syst. (NIPS)*, pp. 5099–5108, 2017b. 28
- Zekun Qi, Runpei Dong, Guofan Fan, Zheng Ge, Xiangyu Zhang, Kaisheng Ma, and Li Yi. Contrast with reconstruct: Contrastive 3d representation learning guided by generative pretraining. In *Int. Conf. Mach. Learn. (ICML)*, 2023a. 28
- Zekun Qi, Muzhou Yu, Runpei Dong, and Kaisheng Ma. VPP: efficient conditional 3d generation via voxel-point progressive representation. In *Adv. Neural Inform. Process. Syst. (NeurIPS)*, 2023b. 6, 28
- Zekun Qi, Runpei Dong, Shaochen Zhang, Haoran Geng, Chunrui Han, Zheng Ge, Li Yi, and Kaisheng Ma. Shapellm: Universal 3d object understanding for embodied interaction. In *Computer Vision - ECCV 2024 - 18th European Conference, Milan, Italy, September 29-October 4, 2024, Proceedings, Part XLIII*, volume 15101 of *Lecture Notes in Computer Science*, pp. 214–238. Springer, 2024. 2, 25, 28
- Zekun Qi, Wenyao Zhang, Yufei Ding, Runpei Dong, Xinqiang Yu, Jingwen Li, Lingyun Xu, Baoyu Li, Xialin He, Guofan Fan, Jiazhao Zhang, Jiawei He, Jiayuan Gu, Xin Jin, Kaisheng Ma, Zhizheng Zhang, He Wang, and Li Yi. Sofar: Language-grounded orientation bridges spatial reasoning and object manipulation. *CoRR*, abs/2502.13143, 2025. 2, 7, 9, 25, 28
- Alec Radford, Jong Wook Kim, Chris Hallacy, Aditya Ramesh, Gabriel Goh, Sandhini Agarwal, Girish Sastry, Amanda Askell, Pamela Mishkin, Jack Clark, Gretchen Krueger, and Ilya Sutskever. Learning transferable visual models from natural language supervision. In *Int. Conf. Mach. Learn. (ICML)*, volume 139 of *Proceedings of Machine Learning Research*, pp. 8748–8763. PMLR, 2021. 24
- Tim Rädtsch, Leon D. Mayer, Simon Pavicic, A. Emre Kavur, Marcel Knopp, Baris Öztürk, Klaus H. Maier-Hein, Paul F. Jaeger, Fabian Isensee, Annika Reinke, and Lena Maier-Hein. Bridging vision language model (VLM) evaluation gaps with a framework for scalable and cost-effective benchmark generation. *CoRR*, abs/2502.15563, 2025. 9
- Navid Rajabi and Jana Kosecka. Towards grounded visual spatial reasoning in multi-modal vision language models. *CoRR*, abs/2308.09778, 2023. 9
- Santhosh Kumar Ramakrishnan, Erik Wijmans, Philipp Krähenbühl, and Vladlen Koltun. Does spatial cognition emerge in frontier models? *CoRR*, abs/2410.06468, 2024. 25

-
- Tiago Ramalho, Tomás Kociský, Frederic Besse, S. M. Ali Eslami, Gábor Melis, Fabio Viola, Phil Blunsom, and Karl Moritz Hermann. Encoding spatial relations from natural language. *CoRR*, abs/1807.01670, 2018. [2](#)
- Arijit Ray, Jiafei Duan, Reuben Tan, Dina Bashkirova, Rose Hendrix, Kiana Ehsani, Aniruddha Kembhavi, Bryan A. Plummer, Ranjay Krishna, Kuo-Hao Zeng, and Kate Saenko. SAT: spatial aptitude training for multimodal language models. *CoRR*, abs/2412.07755, 2024. [9](#)
- Machel Reid, Nikolay Savinov, Denis Teplyashin, Dmitry Lepikhin, Timothy P. Lillicrap, Jean-Baptiste Alayrac, Radu Soricut, Angeliki Lazaridou, Orhan Firat, Julian Schrittwieser, Ioannis Antonoglou, Rohan Anil, Sebastian Borgeaud, Andrew M. Dai, Katie Millican, Ethan Dyer, Mia Glaese, Thibault Sottiaux, Benjamin Lee, Fabio Viola, Malcolm Reynolds, Yuanzhong Xu, James Molloy, Jilin Chen, Michael Isard, Paul Barham, Tom Hennigan, Ross McIlroy, Melvin Johnson, Johan Schalkwyk, Eli Collins, Eliza Rutherford, Erica Moreira, Kareem Ayoub, Megha Goel, Clemens Meyer, Gregory Thornton, Zhen Yang, Henryk Michalewski, Zaheer Abbas, Nathan Schucher, Ankesh Anand, Richard Ives, James Keeling, Karel Lenc, Salem Haykal, Siamak Shakeri, Pranav Shyam, Aakanksha Chowdhery, Roman Ring, Stephen Spencer, Eren Sezener, and et al. Gemini 1.5: Unlocking multimodal understanding across millions of tokens of context. *CoRR*, abs/2403.05530, 2024. [2](#), [7](#), [25](#)
- Konstantinos I. Roumeliotis and Nikolaos D. Tselikas. Chatgpt and open-ai models: A preliminary review. *Future Internet*, 15(6):192, 2023. [7](#)
- Julia Rozanova, Deborah Ferreira, Krishna Dubba, Weiwei Cheng, Dell Zhang, and André Freitas. Grounding natural language instructions: Can large language models capture spatial information? *CoRR*, abs/2109.08634, 2021. [25](#)
- Ruoxi Shi, Hansheng Chen, Zhuoyang Zhang, Minghua Liu, Chao Xu, Xinyue Wei, Linghao Chen, Chong Zeng, and Hao Su. Zero123++: a single image to consistent multi-view diffusion base model. *CoRR*, abs/2310.15110, 2023. [6](#)
- Fatemeh Shiri, Xiao-Yu Guo, Mona Far, Xin Yu, Reza Haf, and Yuan-Fang Li. An empirical analysis on spatial reasoning capabilities of large multimodal models. pp. 21440–21455, 2024. [2](#), [9](#)
- Chan Hee Song, Valts Blukis, Jonathan Tremblay, Stephen Tyree, Yu Su, and Stan Birchfield. Robospacial: Teaching spatial understanding to 2d and 3d vision-language models for robotics. *CoRR*, abs/2411.16537, 2024. [2](#), [9](#), [25](#)
- Ilias Stogiannidis, Steven McDonagh, and Sotirios A. Tsaftaris. Mind the gap: Benchmarking spatial reasoning in vision-language models. *CoRR*, abs/2503.19707, 2025. [3](#), [25](#)
- Emilia Szymanska, Mihai Dusmanu, Jan-Willem Buurlage, Mahdi Rad, and Marc Pollefeys. Space3d-bench: Spatial 3d question answering benchmark. *CoRR*, abs/2408.16662, 2024. [2](#), [3](#), [9](#)
- Yihong Tang, Ao Qu, Zhaokai Wang, Dingyi Zhuang, Zhaofeng Wu, Wei Ma, Shenhao Wang, Yunhan Zheng, Zhan Zhao, and Jinhua Zhao. Sparkle: Mastering basic spatial capabilities in vision language models elicits generalization to composite spatial reasoning. *CoRR*, abs/2410.16162, 2024. [25](#)
- Edward C Tolman. Cognitive maps in rats and men. *Psychological review*, 55(4):189, 1948. [2](#)
- Hugo Touvron, Thibaut Lavril, Gautier Izacard, Xavier Martinet, Marie-Anne Lachaux, Timothée Lacroix, Baptiste Rozière, Naman Goyal, Eric Hambro, Faisal Azhar, Aurélien Rodriguez, Armand Joulin, Edouard Grave, and Guillaume Lample. Llama: Open and efficient foundation language models. *CoRR*, abs/2302.13971, 2023a. [25](#)
- Hugo Touvron, Louis Martin, Kevin Stone, Peter Albert, Amjad Almahairi, Yasmine Babaei, Nikolay Bashlykov, Soumya Batra, Prajjwal Bhargava, Shriti Bhosale, Dan Bikel, Lukas Blecher, Cristian Canton-Ferrer, Moya Chen, Guillem Cucurull, David Esiobu, Jude Fernandes, Jeremy Fu, Wenyin Fu, Brian Fuller, Cynthia Gao, Vedanuj Goswami, Naman Goyal, Anthony Hartshorn, Saghar Hosseini, Rui Hou, Hakan Inan, Marcin Kardas, Viktor Kerkez, Madian Khabsa, Isabel Kloumann, Artem Korenev, Punit Singh Koura, Marie-Anne Lachaux, Thibaut Lavril, Jenya Lee, Diana Liskovich, Yinghai Lu, Yuning Mao, Xavier Martinet, Todor Mihaylov, Pushkar Mishra, Igor Molybog, Yixin Nie, Andrew Poulton, Jeremy Reizenstein, Rashi Rungta, Kalyan Saladi, Alan Schelten, Ruan Silva, Eric Michael Smith, Ranjan Subramanian, Xiaoqing Ellen Tan, Binh Tang, Ross Taylor, Adina Williams, Jian Xiang Kuan, Puxin Xu, Zheng Yan, Iliyan Zarov, Yuchen Zhang, Angela Fan, Melanie Kambadur, Sharan Narang, Aurélien Rodriguez, Robert Stojnic, Sergey Edunov, and Thomas Scialom. Llama 2: Open foundation and fine-tuned chat models. *CoRR*, abs/2307.09288, 2023b. [25](#)
- Yaacov Trope and Nira Liberman. Construal-level theory of psychological distance. *Psychological review*, 117(2):440, 2010. [2](#)

-
- David H Uttal, Nathaniel G Meadow, Elizabeth Tipton, Linda L Hand, Alison R Alden, Christopher Warren, and Nora S Newcombe. The malleability of spatial skills: a meta-analysis of training studies. *Psychological bulletin*, 139(2):352, 2013. [25](#)
- David H Uttal, Kiley McKee, Nina Simms, Mary Hegarty, and Nora S Newcombe. How can we best assess spatial skills? practical and conceptual challenges. *Journal of Intelligence*, 12(1):8, 2024. [25](#)
- Jonathan Wai, David Lubinski, and Camilla P Benbow. Spatial ability for stem domains: aligning over 50 years of cumulative psychological knowledge solidifies its importance. *Journal of educational Psychology*, 101(4): 817, 2009. [25](#)
- Naoki Wake, Atsushi Kanehira, Kazuhiro Sasabuchi, Jun Takamatsu, and Katsushi Ikeuchi. Gpt-4v(ision) for robotics: Multimodal task planning from human demonstration. *IEEE Robotics Autom. Lett.*, 9(11): 10567–10574, 2024. [25](#)
- Jiayu Wang, Yifei Ming, Zhenmei Shi, Vibhav Vineet, Xin Wang, Sharon Li, and Neel Joshi. Is A picture worth A thousand words? delving into spatial reasoning for vision language models. 2024a. [9](#)
- Peng Wang, Shuai Bai, Sinan Tan, Shijie Wang, Zhihao Fan, Jinze Bai, Keqin Chen, Xuejing Liu, Jialin Wang, Wenbin Ge, Yang Fan, Kai Dang, Mengfei Du, Xuancheng Ren, Rui Men, Dayiheng Liu, Chang Zhou, Jingren Zhou, and Junyang Lin. Qwen2-vl: Enhancing vision-language model’s perception of the world at any resolution. *CoRR*, abs/2409.12191, 2024b. [7](#), [8](#), [24](#), [25](#)
- Siting Wang, Luoyang Sun, Cheng Deng, Kun Shao, Minnan Pei, Zheng Tian, Haifeng Zhang, and Jun Wang. Spatialviz-bench: Automatically generated spatial visualization reasoning tasks for mllms. *arXiv preprint arXiv:2507.07610*, 2025. [6](#)
- Wenshan Wu, Shaoguang Mao, Yadong Zhang, Yan Xia, Li Dong, Lei Cui, and Furu Wei. Visualization-of-thought elicits spatial reasoning in large language models. *CoRR*, abs/2404.03622, 2024. [25](#)
- Shaoyuan Xie, Lingdong Kong, Yuhao Dong, Chonghao Sima, Wenwei Zhang, Qi Alfred Chen, Ziwei Liu, and Liang Pan. Are vlms ready for autonomous driving? an empirical study from the reliability, data, and metric perspectives. *CoRR*, abs/2501.04003, 2025. [9](#)
- Jiale Xu, Weihao Cheng, Yiming Gao, Xintao Wang, Shenghua Gao, and Ying Shan. Instantmesh: Efficient 3d mesh generation from a single image with sparse-view large reconstruction models. *CoRR*, abs/2404.07191, 2024a. [6](#)
- Liuchang Xu, Shuo Zhao, Qingming Lin, Luyao Chen, Qianqian Luo, Sensen Wu, Xinyue Ye, Hailin Feng, and Zhenhong Du. Evaluating large language models on spatial tasks: A multi-task benchmarking study. *CoRR*, abs/2408.14438, 2024b. [9](#)
- Jianwei Yang, Hao Zhang, Feng Li, Xueyan Zou, Chunyuan Li, and Jianfeng Gao. Set-of-mark prompting unleashes extraordinary visual grounding in GPT-4V. *CoRR*, abs/2310.11441, 2023. [25](#)
- Jihan Yang, Shusheng Yang, Anjali W. Gupta, Rilyn Han, Li Fei-Fei, and Saining Xie. Thinking in space: How multimodal large language models see, remember, and recall spaces. *CoRR*, abs/2412.14171, 2024. [2](#), [9](#), [27](#)
- Wentao Yuan, Jiafei Duan, Valts Blukis, Wilbert Pumacay, Ranjay Krishna, Adithyavairavan Murali, Arsalan Mousavian, and Dieter Fox. Robopoint: A vision-language model for spatial affordance prediction for robotics. *CoRR*, abs/2406.10721, 2024. [2](#), [7](#), [25](#)
- Junyu Zhang, Runpei Dong, Han Wang, Xuying Ning, Haoran Geng, Peihao Li, Xialin He, Yutong Bai, Jitendra Malik, Saurabh Gupta, and Huan Zhang. Alphaone: Reasoning models thinking slow and fast at test time. *CoRR*, abs/2505.24863, 2025a. [28](#)
- Linfeng Zhang, Xin Chen, Runpei Dong, and Kaisheng Ma. Region-aware knowledge distillation for efficient image-to-image translation. In *34th British Machine Vision Conference 2023, BMVC 2023, Aberdeen, UK, November 20-24, 2023*, pp. 345–346. BMVA Press, 2023. URL <http://proceedings.bmvc2023.org/345/>. [28](#)
- Shaochen Zhang, Zekun Qi, Runpei Dong, Xiuxiu Bai, and Xing Wei. Positional prompt tuning for efficient 3d representation learning. *CoRR*, abs/2408.11567, 2024a. [28](#)
- Wenyao Zhang, Hongsi Liu, Zekun Qi, Yunnan Wang, Xinqiang Yu, Jiazhao Zhang, Runpei Dong, Jiawei He, He Wang, Zhizheng Zhang, Li Yi, Wenjun Zeng, and Xin Jin. Dreamvla: A vision-language-action model dreamed with comprehensive world knowledge. *CoRR*, abs/2507.04447, 2025b. [25](#)

Zhihao Zhang, Jun Zhao, Qi Zhang, Tao Gui, and Xuanjing Huang. Unveiling linguistic regions in large language models. pp. 6228–6247, 2024b. [25](#)

Lianmin Zheng, Wei-Lin Chiang, Ying Sheng, Siyuan Zhuang, Zhanghao Wu, Yonghao Zhuang, Zi Lin, Zhuohan Li, Dacheng Li, Eric P. Xing, Hao Zhang, Joseph E. Gonzalez, and Ion Stoica. Judging llm-as-a-judge with mt-bench and chatbot arena. In *Advances in Neural Information Processing Systems 36: Annual Conference on Neural Information Processing Systems 2023, NeurIPS 2023, New Orleans, LA, USA, December 10 - 16, 2023*, 2023. [7](#), [8](#)

Jinguo Zhu, Weiyun Wang, Zhe Chen, Zhaoyang Liu, Shenglong Ye, Lixin Gu, Yuchen Duan, Hao Tian, Weijie Su, Jie Shao, et al. Internv13: Exploring advanced training and test-time recipes for open-source multimodal models. *CoRR*, abs/2504.10479, 2025. [7](#), [8](#)

Brianna Zitkovich, Tianhe Yu, Sichun Xu, Peng Xu, Ted Xiao, Fei Xia, Jialin Wu, Paul Wohlhart, Stefan Welker, Ayzaan Wahid, Quan Vuong, Vincent Vanhoucke, Huong T. Tran, Radu Soricut, Anikait Singh, Jaspiar Singh, Pierre Sermanet, Pannag R. Sanketi, Grecia Salazar, Michael S. Ryoo, Krista Reymann, Kanishka Rao, Karl Pertsch, Igor Mordatch, Henryk Michalewski, Yao Lu, Sergey Levine, Lisa Lee, Tsang-Wei Edward Lee, Isabel Leal, Yuheng Kuang, Dmitry Kalashnikov, Ryan Julian, Nikhil J. Joshi, Alex Irpan, Brian Ichter, Jasmine Hsu, Alexander Herzog, Karol Hausman, Keerthana Gopalakrishnan, Chuyuan Fu, Pete Florence, Chelsea Finn, Kumar Avinava Dubey, Danny Driess, Tianli Ding, Krzysztof Marcin Choromanski, Xi Chen, Yevgen Chebotar, Justice Carbajal, Noah Brown, Anthony Brohan, Montserrat Gonzalez Arenas, and Kehang Han. RT-2: vision-language-action models transfer web knowledge to robotic control. In *Conference on Robot Learning, CoRL 2023, 6-9 November 2023, Atlanta, GA, USA*, volume 229 of *Proceedings of Machine Learning Research*, pp. 2165–2183. PMLR, 2023. [25](#)

Contents

1	Introduction	2
2	Preliminaries: Visual–Spatial Reasoning	3
2.1	Taxonomy of Visual–Spatial Reasoning	3
2.2	Rationale for Classification	4
3	OmniSpatial: Comprehensive Spatial Reasoning Benchmark	4
3.1	Overview	4
3.2	Benchmark Construction	5
3.2.1	Data Collection	5
3.2.2	Question-Answer Annotation	6
3.3	Improving Visual Spatial Reasoning Abilities	6
3.3.1	PointGraph: Explicit Modeling of Object Relationships	6
3.3.2	SpatialCoT: Stimulating Spatial Imagination via Novel Views	6
4	Experiments	6
4.1	Evaluation Setup	6
4.2	Evaluation Metrics	8
4.3	Main Results	8
4.4	Training Exploration	9
5	Related Works	9
5.1	Benchmarking Spatial Reasoning	9
6	Conclusion	10
A	Detailed Task Design	20
A.1	Dynamic Reasoning	20
A.1.1	Manipulation	20
A.1.2	Motion Analysis	21
A.2	Complex Logic	21
A.2.1	Pattern Recognition	21
A.2.2	Geometric Reasoning	21
A.3	Spatial Interaction	22
A.3.1	Traffic Analysis	22
A.3.2	Localization	22
A.3.3	Geospatial Strategy	23
A.4	Perspective Taking	23
A.4.1	Egocentric	23
A.4.2	Allocentric	24
A.4.3	Hypothetical Perspective Taking	24
B	Additional Related Works	24
B.1	Spatial Vision-Language Models	24
B.2	Spatial Reasoning in Psychology	25
C	Additional Ablation Studies	25
C.1	Evaluation and Format Strategy	25
C.2	Evaluation on the full OmniSpatial benchmark	26
C.3	Details of Human Baseline & Inter-Annotator Agreement	26
D	System Prompts	27
E	Additional Visualization	27
F	Limitation & Future Works	27
G	Broader Impacts	28

A DETAILED TASK DESIGN

OmniSpatial aims to comprehensively evaluate the spatial reasoning capabilities of Vision-Language Models, covering four major categories: Dynamic Reasoning, Complex Logic, Spatial Interaction, and Perspective Taking. Each category not only focuses on different types of spatial reasoning tasks but also includes challenges based on real-world application scenarios. This approach helps researchers better understand and enhance models’ multi-domain spatial reasoning abilities. The following presents the underlying considerations and practical value behind each task design.

A.1 DYNAMIC REASONING

The Dynamic Reasoning category focuses on the model’s understanding of object movement and its changes, assessing the ability to make accurate judgments in uncertain or rapidly changing environments. Spatial dynamics are critical not only in robot control but also have broad applications in fields like autonomous driving and intelligent surveillance.

A.1.1 MANIPULATION

Operational Position Selection This task evaluates how models determine the optimal interaction point with objects in complex environments. Selecting the best grasping point can prevent tilting or damage to objects and improve the efficiency and precision of operations. This task is crucial in robotic grasping, especially when environmental conditions are unstable.

Movement Direction Determination This task assesses the model’s ability to predict the movement direction of an object or itself, providing decision support for automated systems and helping to optimize robot motion strategies.

Intent Recognition Intent recognition involves inferring the purpose or goal behind a movement. This task is particularly important for contextual analysis, such as determining whether a person is reaching for a door handle to open or close a door. This capability enhances the reasoning of human-robot interactions and optimizes the interaction experience of intelligent assistants and robots.

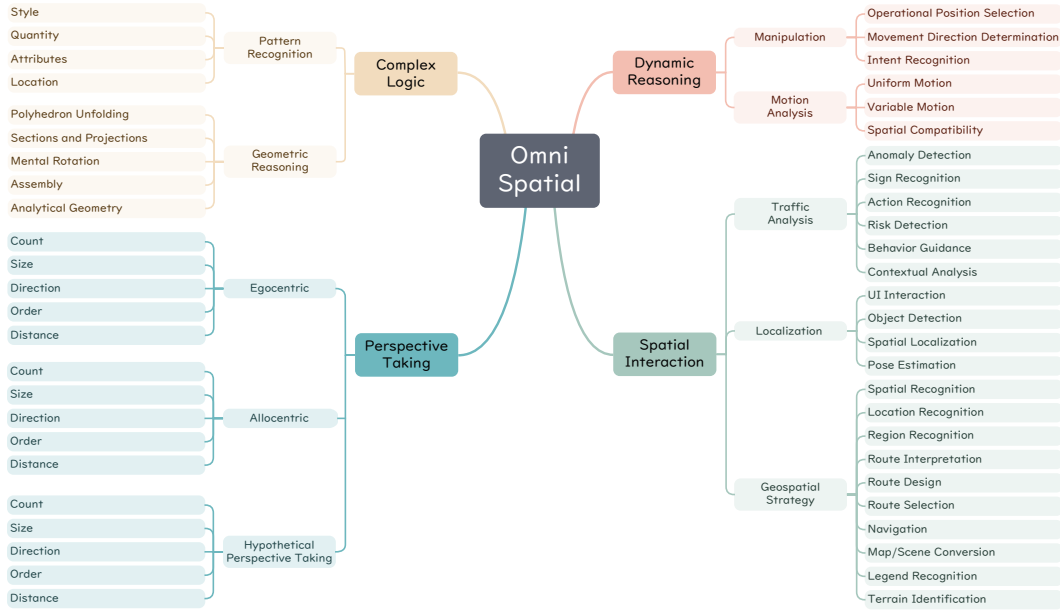


Figure 7: **OmniSpatial tasks.** The tasks are organized into three levels, with each of the four categories of spatial abilities containing no fewer than two subtasks. The final level features a more detailed subdivision, inspired by real-life scenarios

A.1.2 MOTION ANALYSIS

Uniform Motion The model’s ability to reason about uniform motion reflects its fundamental understanding of time and spatial relationships, such as estimating the speed or time required for a target to move. This is applicable in areas like object tracking and path prediction, such as estimating vehicle travel time or train arrival time.

Variable Motion Variable motion analysis focuses on understanding acceleration and deceleration processes. By predicting the position changes of an object during variable motion, the model can better simulate dynamic phenomena in the physical world, such as calculating braking distance for vehicles. This is critical in autonomous driving and robot control.

Spatial Compatibility Tasks that assess whether an object fits within a specific space directly relate to the precision of robots and automated devices in real-world operations. For instance, determining whether luggage can fit into an overhead compartment is applicable in logistics and automated warehouses, helping systems make effective object adaptation decisions.

A.2 COMPLEX LOGIC

The Complex Logic category focuses on higher-order spatial reasoning, including tasks such as geometric transformations and pattern recognition, challenging the model’s ability to abstractly understand and reason in multi-dimensional spatial environments.

A.2.1 PATTERN RECOGNITION

Style Style recognition tasks assess the model’s ability to infer visual rules in structured patterns. Typical operations include completing missing parts, combining or subtracting shapes, comparing similarities and differences, and performing visual logic like black-white inversion. This skill is crucial for tasks like intelligence tests and diagrammatic reasoning.

Quantity Quantity-based tasks evaluate the model’s ability to perform visual numerosity reasoning, focusing on implicit quantitative patterns such as the number of points, lines, regions, elements, or strokes. These tasks require abstract counting under diverse spatial configurations, often without explicit numerical labels or symbols.

Attributes Attribute-based tasks evaluate the model’s ability to reason about non-numeric visual properties such as symmetry (axial or radial), curvature, and openness. These tasks require the recognition of structural features that do not rely on quantity but rather on geometric or perceptual traits.

Location Location tasks evaluate the model’s ability to reason about spatial changes such as translation, rotation, and reflection. The focus is on how objects shift in space while preserving their structure. This skill is essential for grid-based reasoning, motion prediction, and geometric pattern understanding.

A.2.2 GEOMETRIC REASONING

Polyhedron Unfolding This task examines whether the model can infer the 2D net of a 3D object, reflecting its ability to mentally construct spatial layouts. It is particularly relevant to applications such as packaging design, industrial manufacturing, and aerospace engineering.

Sections and Projections By evaluating how models interpret 2D cross-sections or projections from different viewpoints, this task challenges their capacity to connect visual appearance with internal structure—key to fields like medical imaging, architecture, and mechanical design.

Mental Rotation Mental rotation requires the model to simulate the rotation of objects in mind and track changes across views. It underpins spatial reasoning in tasks ranging from CAD modeling to object manipulation in virtual and augmented reality.

Assembly This task involves reasoning about how separate parts fit together into a coherent whole, testing the model’s understanding of geometric constraints. It has broad relevance in robotics, structural analysis, and physical assembly planning.

Analytical Geometry These tasks are inspired by classic geometry problems, requiring models to reason about spatial relations using angles, distances, and symmetry. They bridge mathematical logic with visual structure, supporting applications in structured reasoning and spatial abstraction.

A.3 SPATIAL INTERACTION

The Spatial Interaction category evaluates a model’s ability to reason about interactions with objects and environments. It includes tasks such as *Traffic Analysis*, *Localization*, and *Geospatial Strategy*, reflecting the model’s understanding and application of spatial knowledge in real-world scenarios.

A.3.1 TRAFFIC ANALYSIS

Anomaly Detection This task focuses on identifying potential dangers or traffic violations in complex scenes, such as unsafe following distances or unusual vehicle behavior. It plays a key role in ensuring safety in autonomous driving systems.

Sign Recognition This task evaluates the model’s ability to detect and interpret traffic signs, including speed limits, no-entry zones, and yield signs. Accurate recognition is critical for safe and rule-compliant decision-making.

Action Recognition This task involves identifying or predicting the actions of traffic participants, such as driver gestures, police signals, or pedestrian intentions. It is important for understanding dynamic human behavior in traffic environments.

Risk Detection This task aims to detect immediate hazards in the environment, such as an opening car door or a pedestrian crossing the road. Timely detection supports effective avoidance and control strategies.

Behavior Guidance This task provides context-aware behavioral suggestions, such as advising to turn off high beams or reminding that parking is prohibited. It enhances overall driving safety and compliance.

Contextual Analysis This task assesses the model’s ability to interpret spatial relations and behaviors based on environmental cues. For example, estimating wind conditions to anticipate overtaking behavior or understanding road status to infer potential risks.

A.3.2 LOCALIZATION

UI Interaction This task requires the model to determine which icon should be selected within a user interface based on contextual understanding, and to accurately localize its position. It reflects the model’s ability to integrate semantic interpretation with spatial reasoning, supporting applications in intelligent assistants and automated interface control.

Object Detection This task involves identifying specific target objects within an image. It is often paired with spatial localization to jointly assess what the object is and where it is located.

Spatial Localization This task focuses on determining the precise position of objects within a scene. It is commonly evaluated alongside object detection to answer questions like “What is at this location?” or “Where is this object?”

Pose Estimation This task estimates the orientation and spatial configuration of objects, such as detecting whether a cup is upright or tipped over. It is frequently integrated with spatial localization to enable more nuanced scene understanding.

A.3.3 GEOSPATIAL STRATEGY

Spatial Recognition Assesses the model’s capacity to identify spatial structures such as rooms, corridors, or zones within a scene. This is essential for semantic navigation and indoor mapping.

Location Recognition This task evaluates the model’s ability to identify specific locations on a map or scene, such as recognizing the position marked as “You are here” or locating a designated landmark. It reflects the model’s capacity to associate spatial markers with real-world positions.

Region Recognition Focuses on distinguishing and classifying regions in a broader spatial context, such as residential vs. industrial zones on a map.

Route Interpretation Tests the model’s ability to follow or explain a route depicted in a map or scene. It requires understanding directional arrows, route labels, and spatial transitions.

Route Design Involves selecting or generating an optimal path to reach a given goal, considering spatial constraints and possible alternatives.

Route Selection Compares multiple candidate routes and chooses the most suitable one based on efficiency, safety, or contextual requirements.

Navigation Evaluates the model’s ability to understand *smartphone or in-vehicle navigation interfaces*, including interpreting turn-by-turn directions, identifying route segments, and understanding map overlays. This is crucial for building intelligent voice assistants and real-time guidance systems.

Map/Scene Conversion Tests the ability to mentally convert between map views and real-world scenes, which is critical in correlating schematic representations with physical surroundings.

Legend Recognition It requires identifying and interpreting map symbols (e.g., stairs, elevators, emergency exits) and a foundational skill in navigation and spatial reasoning.

Terrain Identification Focuses on distinguishing types of terrain (e.g., flat, uphill, water-crossing), which is essential for planning safe and feasible paths in outdoor navigation or robotics.

A.4 PERSPECTIVE TAKING

This category evaluates the model’s ability to understand spatial relationships from different view-points. Since changes in perspective directly affect what is observed, the ability to reason across varying angles is essential for robotic perception and interaction.

A.4.1 EGOCENTRIC

Count Counting the number of visible objects from the current perspective is crucial for dynamic interaction. For example, in robotic grasping tasks, knowing how many targets are visible helps determine the appropriate operation strategy.

Size Judging the size of an object from the observer’s viewpoint aids robots or virtual systems in depth perception, helping assess whether an object can be grasped or properly placed.

Direction This refers to the direction directly seen by the observer. It is especially important in autonomous driving scenarios, where understanding object movement helps predict traffic conditions and enables timely responses.

Order Analyzing the arrangement of multiple objects in an image is essential for robotic operations, helping prioritize which objects to interact with first.

Distance The distance between objects as perceived from the observer’s viewpoint is a key capability in navigation systems, enabling path planning and obstacle avoidance.

A.4.2 ALLOCENTRIC

Count Understanding how the perceived quantity of objects changes under different viewpoints is key. Due to variations in position and orientation, occlusion often occurs—for example, a driver may have blind spots, while a road surveillance camera can see objects hidden in those areas. This task evaluates the model’s ability to judge the difference in object counts from various observation points.

Size This task involves evaluating an object’s size from a specified observer’s viewpoint. Due to the general principle that closer objects appear larger and distant ones appear smaller, objects of the same size may look different to different observers. The model is expected to either infer the true size based on reference objects or estimate how perceived size changes with viewing position.

Direction This task emphasizes judging directions from abstract positions, such as another agent’s viewpoint or a map. The answers often differ from what is directly observed, requiring one to adopt the target’s perspective—engaging in perspective-taking. It is crucial not only for large-scale path planning but also for understanding an object’s intrinsic orientation.

Order This task requires observing the arrangement of objects from a specified viewpoint—for example, the seating order of students in the front row as seen by a teacher on the podium, which is exactly reversed from what a camera at the back of the classroom would capture. Only by understanding “what the target sees” can one make accurate predictions or judgments about the scene.

Distance Differences in the observer’s position and orientation lead to variations in perceived size and distance. For example, in the same scene, a photographer taking pictures of the same object from different camera angles will capture different impressions of its size and distance. Changing the camera position essentially means changing the perspective. This ability is vital for coordination and environmental assessment in human-robot interaction or multi-robot collaborative tasks.

A.4.3 HYPOTHETICAL PERSPECTIVE TAKING

This category focuses on imagining the scene from a specified but non-existent viewpoint, requiring the model to mentally adopt a fictional position—an advanced form of perspective-taking in spatial reasoning.

Count Predicting how many target objects would be visible from a hypothetical viewpoint—for example, a person standing at the opposite corner of the street may see a different distribution of objects. The model must reason about occlusion, orientation, and visibility from the imagined perspective.

Size Inferring the apparent size of objects from a hypothetical location and direction. For instance, the same object may appear larger when viewed up close or smaller when viewed from above. The model needs to simulate how visual scale changes with altered viewpoints.

Direction Reasoning about how an object’s direction appears from a location where no observer is present. For example, a pedestrian walking toward a doorway would appear “head-on” from the entrance, but present a different direction from a side view.

Order Simulating the arrangement of objects from another location helps assess how spatial sequences change across viewpoints. For example, the seating order seen from the podium may be the reverse of what’s seen from the back of the room.

Distance Estimating relative distances between objects from a hypothetical position requires mentally adopting a new viewpoint. This supports effective planning and coordination in tasks such as multi-robot navigation or collaborative manipulation.

B ADDITIONAL RELATED WORKS

B.1 SPATIAL VISION-LANGUAGE MODELS

Spatial vision-language models integrate computer vision (He et al., 2022; Oquab et al., 2024; Radford et al., 2021) and natural language processing (Bai et al., 2023; Wang et al., 2024b; Brown et al., 2020;

Anil et al., 2023; Touvron et al., 2023a;b; Zhang et al., 2024b) to enhance machine understanding of spatial relationships. Recent research (Qi et al., 2024; Chen et al., 2024; Cheng et al., 2024; Cai et al., 2024; Song et al., 2024; Yuan et al., 2024; Qi et al., 2025) has increasingly focused on extending vision-language models to support spatial reasoning in dynamic and 3D environments. One of the pioneering works in this domain, SpatialVLM (Chen et al., 2024), has significantly advanced spatial reasoning by constructing an RGB-D based visual question-answering dataset. These models (Hurst et al., 2024; Reid et al., 2024; Wang et al., 2024b) effectively process multimodal data containing spatial information, serving as a bridge between visual perception and linguistic reasoning.

Further advancements (Liu et al., 2024b;a; Ramakrishnan et al., 2024; Tang et al., 2024; Yang et al., 2023; Rozanova et al., 2021; Wu et al., 2024; Stogiannidis et al., 2025) include SpatialRGPT (Cheng et al., 2024), which extends RGB-D spatial understanding by incorporating 3D scene graphs and spatial data to improve inference capabilities. Similarly, SpatialBot (Cai et al., 2024) explores hierarchical deep reasoning mechanisms to handle depth and spatial structures in complex environments. Recently, SoFar (Qi et al., 2025) proposed semantic orientation and trained an open-world orientation model to enhance the orientation understanding of VLMs, significantly improving spatial understanding and robotic operation capabilities (Cho et al., 2024; Driess et al., 2023; Mu et al., 2023; Zitkovich et al., 2023; Wake et al., 2024; Huang et al., 2024b; Nasiriany et al., 2024; Duan et al., 2024; Huang et al., 2024a; Qi et al., 2025; He et al., 2025a; Zhang et al., 2025b). However, existing research remains limited in addressing the full complexity and comprehensiveness of spatial reasoning tasks. To bridge this gap, our study aims to develop a more comprehensive benchmark that rigorously evaluates spatial reasoning capabilities.

B.2 SPATIAL REASONING IN PSYCHOLOGY

In psychology, spatial reasoning refers to an individual’s ability to acquire, organize, utilize, and adapt spatial knowledge, recognized as one of the nine primary reasonings (Gardner, 2011). To systematically characterize this ability, Buckley et al. (2018) proposed a factor analysis-based framework, distinguishing between spatial visualization, spatial relations (such as mental rotation), and spatial orientation. Malanchini et al. (2020) further identified a strong correlation between spatial orientation and object manipulation skills. Additionally, Newcombe & Shipley (2014) introduced a classification system for spatial thinking, dividing spatial reasoning into two dimensions: intrinsic-extrinsic and static-dynamic. Furthermore, many studies also have contributed to the development of frameworks (Wai et al., 2009; Lee & Bednarz, 2012; Malanchini et al., 2020; Hegarty, 2010; McGarvey et al., 2018) and evaluation methods (Eliot & Smith, 1983; Uttal et al., 2024; 2013; Hegarty & Waller, 2005) for spatial reasoning. Their framework highlights the distinction between object-centric spatial properties and external reference frames, offering valuable insights for applications such as navigation and path planning. These psychological frameworks provide complementary perspectives for understanding and assessing spatial reasoning, offering theoretical foundations for embodied intelligent systems. Inspired by these classifications, our study proposes a novel taxonomy for visual-spatial reasoning, aiming to advance spatial reasoning research in vision-language models.

C ADDITIONAL ABLATION STUDIES

C.1 EVALUATION AND FORMAT STRATEGY

The choice of evaluation format and answer-extraction strategy can materially influence how fully a large language model’s capabilities are expressed. Because our benchmark introduces a novel visual-spatial reasoning task, Table 7 reports the performance impact of different prompting and evaluation schemes. We consider three prompting paradigms—Direct QA, Zero-shot CoT, and Manual CoT—and three evaluation methods: (i) regex-based field extraction (RE), in which the VLM is instructed to place its answer in a fixed slot at the end of the response; (ii) JSON extraction, where the answer must appear in a dedicated answer field; and (iii) LLM-based free-form evaluation, for which we employ GPT-4.1-mini as an adjudicator.

We observe that reasoning-centric models that strongly obey formatting directives (e.g., Gemini-2.5-flash) cannot be reliably scored with regex extraction, because their compulsory chain-of-thought interferes with the required output template. For standard models, all three evaluation strategies yield comparable scores, and both CoT variants consistently outperform the Direct QA baseline by

Table 7: Comparative analysis of various prompting and evaluation strategies.

Prompt Type	Eval Type	Avg.	Dynamic Reasoning		Spatial Interaction		Complex Logic		Perspective Taking				
			Manipulate	Motion Analysis	Traffic Analysis	Locate	Geospatial Strategy	Pattern Recognition	Geometric Reasoning	Ego Centric	Allo Centric	Hypothetical	
GPT-4.1-mini													
Zero-shot	None	Direct	39.22	57.57	36.18	58.12	44.95	53.45	12.58	18.58	62.94	37.61	37.83
	None	RE	48.86	64.05	58.55	57.65	59.43	56.91	28.87	34.06	68.82	37.18	41.20
	CoT	RE	49.81	62.97	58.96	59.06	62.48	58.55	27.63	32.52	69.41	40.11	40.96
Manual	CoT	RE	49.76	65.68	58.90	58.59	64.38	56.91	28.45	32.13	69.61	39.31	41.20
	None	JSON	48.23	61.08	55.55	57.41	58.86	54.00	28.89	29.16	70.20	40.96	40.48
	CoT	JSON	48.70	58.67	57.17	57.88	57.71	55.09	28.89	29.29	69.02	40.16	42.89
Manual	CoT	JSON	48.87	64.32	56.53	59.06	60.19	56.36	29.28	30.19	72.55	39.57	39.28
	None	LLM	48.02	60.54	56.82	58.59	58.10	57.45	28.04	32.90	68.24	37.55	38.31
	CoT	LLM	48.36	64.05	56.71	58.59	58.86	57.27	27.84	33.29	67.06	38.30	38.80
Manual	CoT	LLM	49.85	62.97	59.48	58.12	61.33	58.36	28.04	31.61	69.02	41.12	39.28
Gemini-2.5-flash													
Zero-shot	None	LLM	51.47	66.22	65.90	63.53	71.43	66.36	32.99	34.84	70.59	31.91	38.55
	CoT	LLM	51.53	63.51	61.27	58.82	67.62	65.45	42.27	34.84	79.41	35.90	32.53
	CoT	LLM	52.12	67.57	62.72	68.24	73.33	60.91	38.14	34.19	75.49	35.90	33.73
Qwen-VL2.5-3B													
Zero-shot	None	Direct	44.04	60.27	52.20	47.53	50.48	52.73	22.68	30.32	65.49	36.49	30.84
	None	RE	41.45	58.65	43.06	39.53	50.67	48.73	32.78	22.58	61.96	37.66	37.35
	CoT	RE	40.64	59.73	43.87	46.12	48.38	43.27	25.36	22.84	59.61	36.54	37.59
Manual	CoT	RE	40.07	55.68	46.65	47.29	40.57	46.00	28.04	24.39	60.39	33.35	31.57
	None	JSON	38.08	62.97	32.49	46.59	48.95	47.64	24.54	23.61	62.16	35.85	27.47
	CoT	JSON	39.20	61.35	40.40	48.94	45.52	47.27	22.27	24.00	65.29	33.51	27.71
Manual	CoT	JSON	38.37	58.11	34.28	42.35	46.29	48.55	27.63	24.65	62.75	36.54	26.75
	None	LLM	42.10	66.22	43.99	44.00	51.24	50.73	27.84	25.42	70.00	35.90	29.40
	CoT	LLM	35.89	54.59	36.24	49.41	40.19	40.18	24.95	20.13	61.37	29.20	33.98
Manual	CoT	LLM	36.26	53.78	34.10	50.35	42.10	44.00	23.51	26.06	60.39	31.38	23.86

a small margin. Accordingly, in the main results table, we evaluate non-reasoning models with the Manual CoT + RE setting, whereas reasoning-oriented models are assessed with Manual CoT + LLM evaluation.

C.2 EVALUATION ON THE FULL OMNISPIATIAL BENCHMARK

To complement the main experiments, we further conduct evaluation on the entire 8.4K OmniSpatial test set without applying the train/test split. This setting measures model performance on all available annotated questions, thereby reducing variance due to subset sampling and providing a more holistic view of spatial reasoning ability. Table 8 reports the results across all twelve fine-grained tracks.

Overall, the relative ranking of models remains stable compared to the smaller-scale splits discussed in the main text. Gemini-2.5-Pro achieves the highest average score of 55.05, securing Rank 1 among all compared systems. ChatGPT o3 follows closely with 54.52, while Gemini-2.5-Flash achieves 51.80. Other proprietary systems, such as GPT-4.1 and GPT-4o, also maintain consistent performance. On the open-source side, Qwen-VL-2.5-32B achieves the strongest result with 43.97, outperforming other Qwen variants and aligning with the trends observed in the evaluations.

A closer per-track analysis highlights complementary strengths across models. ChatGPT o3 excels at *Manipulate*, *Traffic Analysis*, and also leads in *Pattern Recognition*, *Ego-Centric*, and *Hypothetical* reasoning. In contrast, Gemini-2.5-Pro dominates *Locate*, *Geospatial Strategy*, *Geometric Reasoning*, and *Allo-Centric* perspective taking. Gemini-2.5-Flash yields the highest accuracy on *Motion Analysis*. These complementary strengths suggest that different architectures capture distinct aspects of spatial reasoning, and point towards potential benefits of ensembling or multi-expert distillation.

C.3 DETAILS OF HUMAN BASELINE & INTER-ANNOTATOR AGREEMENT

To establish an upper bound of performance, we conducted a human evaluation on the OmniSpatial benchmark. Six human annotators (graduate students with backgrounds in vision and robotics) were recruited. Each participant was presented with a randomized subset of questions covering all four tracks and a balanced selection of fine-grained tasks. The interface was blinded: multiple-choice options were randomized and no additional context was provided. Annotators were instructed to answer independently without external resources.

Table 8: **Evaluation on the full OmniSpatial benchmark.** **Dark green** marks the best Avg. accuracy and **light green** marks the second-best Avg. accuracy in all the models.

Method	Avg.	Rank	Dynamic Reasoning		Spatial Interaction			Complex Logic		Perspective Taking			
			Manipulate	Motion Analysis	Traffic Analysis	Locate	Geospatial Strategy	Pattern Recognition	Geometric Reasoning	Ego Centric	Allo Centric	Hypothetical	
Proprietary Models													
GPT-4o	44.47	5	60.00	57.97	62.38	55.24	59.09	29.90	31.01	42.06	24.34	28.05	
GPT-4.1	48.75	4	61.18	66.67	66.60	69.52	60.91	30.93	35.58	47.06	27.26	33.06	
o3-04-16	54.52	2	71.05	63.64	70.61	69.05	61.70	42.55	47.15	53.35	30.98	46.28	
Gemini-2.0-Flash	42.41	7	56.47	56.76	55.95	63.81	57.27	15.46	30.04	43.20	24.56	28.05	
Gemini-2.5-Flash	51.80	3	54.84	70.43	65.33	66.00	68.75	39.53	39.46	52.70	33.49	36.84	
Gemini-2.5-Pro	55.05	1	66.67	68.34	69.10	78.85	71.15	36.17	50.17	50.65	39.57	37.89	
Open-source Models													
Qwen-VL-2.5-3B	39.76	8	57.65	47.34	49.07	49.52	58.18	29.90	26.97	40.62	30.47	29.88	
Qwen-VL-2.5-32B	43.97	6	58.82	52.42	52.97	68.57	51.82	27.84	29.51	51.70	26.82	35.98	

Each item was labeled by three different annotators, and the final answer was obtained via majority vote. To quantify annotation reliability, we report inter-annotator agreement (IAA) using Krippendorff’s α for multi-annotator agreement. Table 9 summarizes the results across tracks. We also report 95% confidence intervals (bootstrap over questions) for human accuracy.

Table 9: Human baseline accuracy and inter-annotator agreement (IAA) across tracks.

Track	Accuracy (%)	Krippendorff’s α
Dynamic Reasoning	95.2 \pm 1.3	0.92
Spatial Interaction	93.5 \pm 1.6	0.85
Complex Logic	87.9 \pm 5.5	0.76
Perspective Taking	94.4 \pm 2.2	0.80
Overall	92.6 \pm 1.5	0.84

These results indicate that human annotators achieve $\sim 89\%$ average accuracy, with substantial agreement across annotators ($\kappa/\alpha \approx 0.84$). This provides a reliable estimate of the human upper bound and confirms the internal consistency of the benchmark.

D SYSTEM PROMPTS

We present all the system prompts used in our experiments in Figs. 8 and 9 to facilitate reproducibility. We observe that some models are sensitive to the choice of system prompt, which may stem from distributional biases in their training data. In contrast, inference-oriented models generally exhibit stronger generalization capabilities and are less reliant on carefully crafted prompts.

E ADDITIONAL VISUALIZATION

We present more examples of question-answer pairs from the OmniSpatial, with perspective taking, spatial interaction, dynamic reasoning, and complex logic, shown in Figs. 10 to 13, respectively. Our benchmark comprises a rich collection of data samples spanning diverse scenarios, resolutions, lighting conditions, and geographical regions. It includes both absolute numerical analyses and relative spatial relationships, aiming to comprehensively evaluate the spatial reasoning capabilities of vision-language models.

F LIMITATION & FUTURE WORKS

Although OmniSpatial includes some image clips with dynamic information from HOI4D (Liu et al., 2022), the complexity of the operational tasks still lags behind that of long videos (Yang et al., 2024; Chandrasegaran et al., 2024). Moreover, while PointGraph & Spatial CoT enhances VLM’s spatial understanding through point cues, the improvement is not fundamental in nature. Spatial reasoning tasks are more like mathematics and coding tasks, require longer and more complex reasoning (DeepSeek-AI et al., 2025; Jaech et al., 2024).

3D information is crucial for spatial reasoning, and future work involves introducing 3D representation (Dong et al., 2023; Qi et al., 2023a; 2024; 2023b) and perception (Qi et al., 2017a;b; Zhang et al., 2024a; Fan et al., 2024), as well as 3D VLMs (Peng et al., 2024; Dong et al., 2024; Guo et al., 2023; Qi et al., 2024; 2025), reasoning model (Zhang et al., 2025a; DeepSeek-AI et al., 2025; OpenAI, 2025b) and knowledge distillation (Zhang et al., 2023; Hinton et al., 2015; Dong et al., 2023; Qi et al., 2023a). The ultimate goal of spatial reasoning is to empower robots, and future work also involves robot execution tasks (Huang et al., 2024a; Fang et al., 2024a; Qi et al., 2025; Huang et al., 2024b; He et al., 2025b).

G BROADER IMPACTS

OmniSpatial promises several positive societal benefits. By pushing models to reason about motion, collision risk and traffic scenes, it can hasten the arrival of safer autonomous vehicles and service robots that foresee hazards and navigate crowded spaces responsibly. Its geometric-reasoning tasks—from polyhedron unfolding to assembly—offer data that can streamline product design, packaging and manufacturing, lowering material use and energy waste. The benchmark’s localization, UI-interaction and perspective-taking challenges cultivate spatially aware assistants that improve AR/VR experiences, access tools for visually impaired users and more natural human-computer interfaces.

[Default System Prompt]

You are a spatial-reasoning assistant.

Task

You will receive

1. ****Image**** - a single RGB frame depicting a scene.
2. ****Question**** - a natural-language query about spatial relationships between objects in the image.
3. ****Options**** - ≥ 2 answer candidates, each tagged by a capital letter (A, B, C, D...).

Based on the image and question, provide your answer.

Always ground your answer in the visual evidence; do not hallucinate unseen objects.

If uncertain, pick the most plausible option—never refuse or reply “insufficient information.”

[Zero-shot CoT System Prompt]

You are a spatial-reasoning assistant.

Task

You will receive

1. ****Image**** - a single RGB frame depicting a scene.
2. ****Question**** - a natural-language query about spatial relationships between objects in the image.
3. ****Options**** - ≥ 2 answer candidates, each tagged by a capital letter (A, B, C, D...).

Think step by step and provide the answer.

Always ground your answer in the visual evidence; do not hallucinate unseen objects.

If uncertain, pick the most plausible option—never refuse or reply “insufficient information.”

[Manual CoT System Prompt]

You are a spatial-reasoning assistant.

Task

You will receive

1. ****Image**** - a single RGB frame depicting a scene.
2. ****Question**** - a natural-language query about spatial relationships between objects in the image.
3. ****Options**** - ≥ 2 answer candidates, each tagged by a capital letter (A, B, C, D...).

Guidelines

Please follow these steps to analyze the image and answer the question:

1. First, carefully observe the image and identify all relevant objects and their spatial relationships.
2. Next, break down the question into key components that need to be addressed.
3. Think through the spatial reasoning step-by-step to arrive at your answer. It may be necessary to transfer perspective to better understand the scene.
4. Finally, select the most appropriate option (A, B, C, or D) based on your analysis.

Always ground your answer in the visual evidence; do not hallucinate unseen objects.

If uncertain, pick the most plausible option—never refuse or reply “insufficient information.”

Figure 8: System prompts used in OmniSpatial evaluation.

[Blind Evaluation System Prompt]

You are a spatial-reasoning assistant.

Task

You will receive

1. **Question** - a natural-language query about spatial relationships.
2. **Options** - ≥ 2 answer candidates, each tagged by a capital letter (A, B, C, D...).

Based on the question only, provide your answer.

[LLM Judgement System Prompt]

You are a judge for QA tests.

The user will provide:

Question: The original question.

Pred: The predicted answer.

GT: The ground truth answer.

You need to judge whether the predicted answer is correct or not; just judge the final answer.

If the predicted answer is correct, respond with "True".

If the predicted answer is incorrect, respond with "False".

[Direct System Prompt]

You are a spatial-reasoning assistant.

Task

You will receive

1. **Image** - a single RGB frame depicting a scene.
2. **Question** - a natural-language query about spatial relationships between objects in the image.
3. **Options** - ≥ 2 answer candidates, each tagged by a capital letter (A, B, C, D...).

Note: You only need to respond with A, B, C, or D without providing any additional information.

[RE Format]

End your answer with a separate line formatted exactly as:

Answer: X

where $X \in \{A, B, C, D\}$.

[JSON Format]

You need to respond with the answer in JSON format:

```
```json
{
 "analysis": "The analysis of the image and question",
 "answer": "A"
}
```

```

[LLM Format]

Your answer must be clear and accurate.

Figure 9: System prompts used in OmniSpatial evaluation.

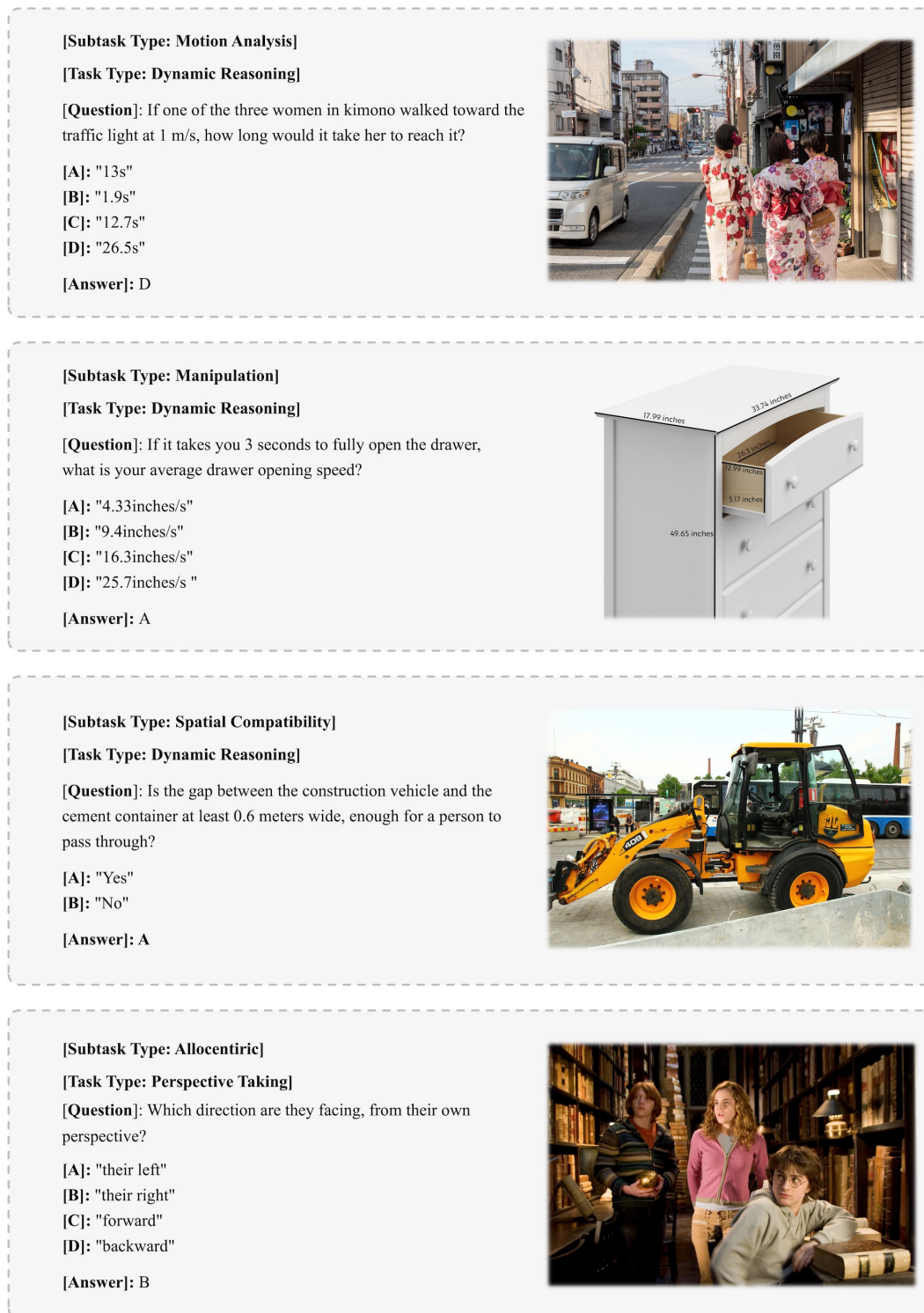


Figure 10: Visualization example of OmniSpatial data samples.

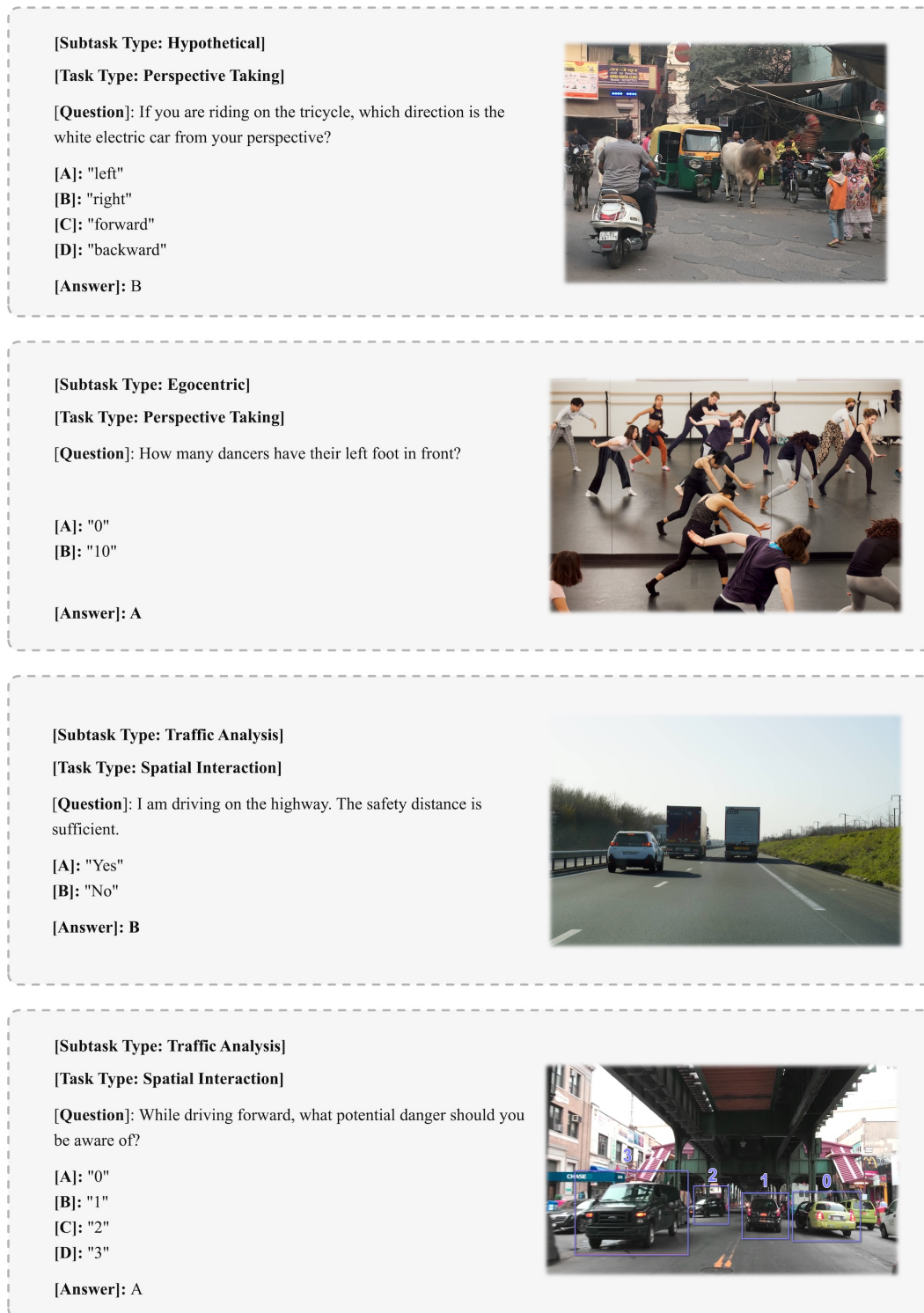


Figure 11: Visualization example of OmniSpatial data samples.

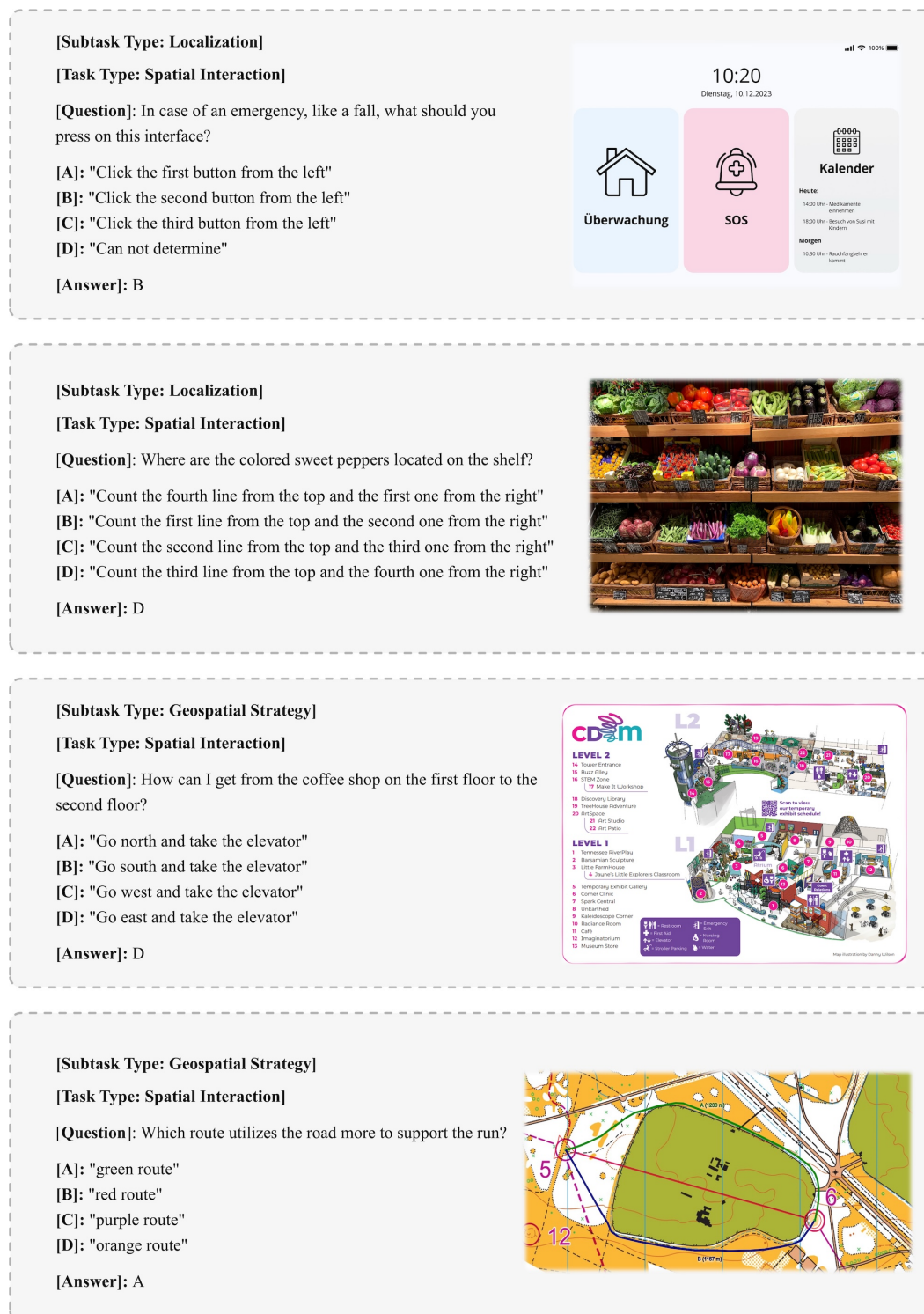


Figure 12: Visualization example of OmniSpatial data samples.

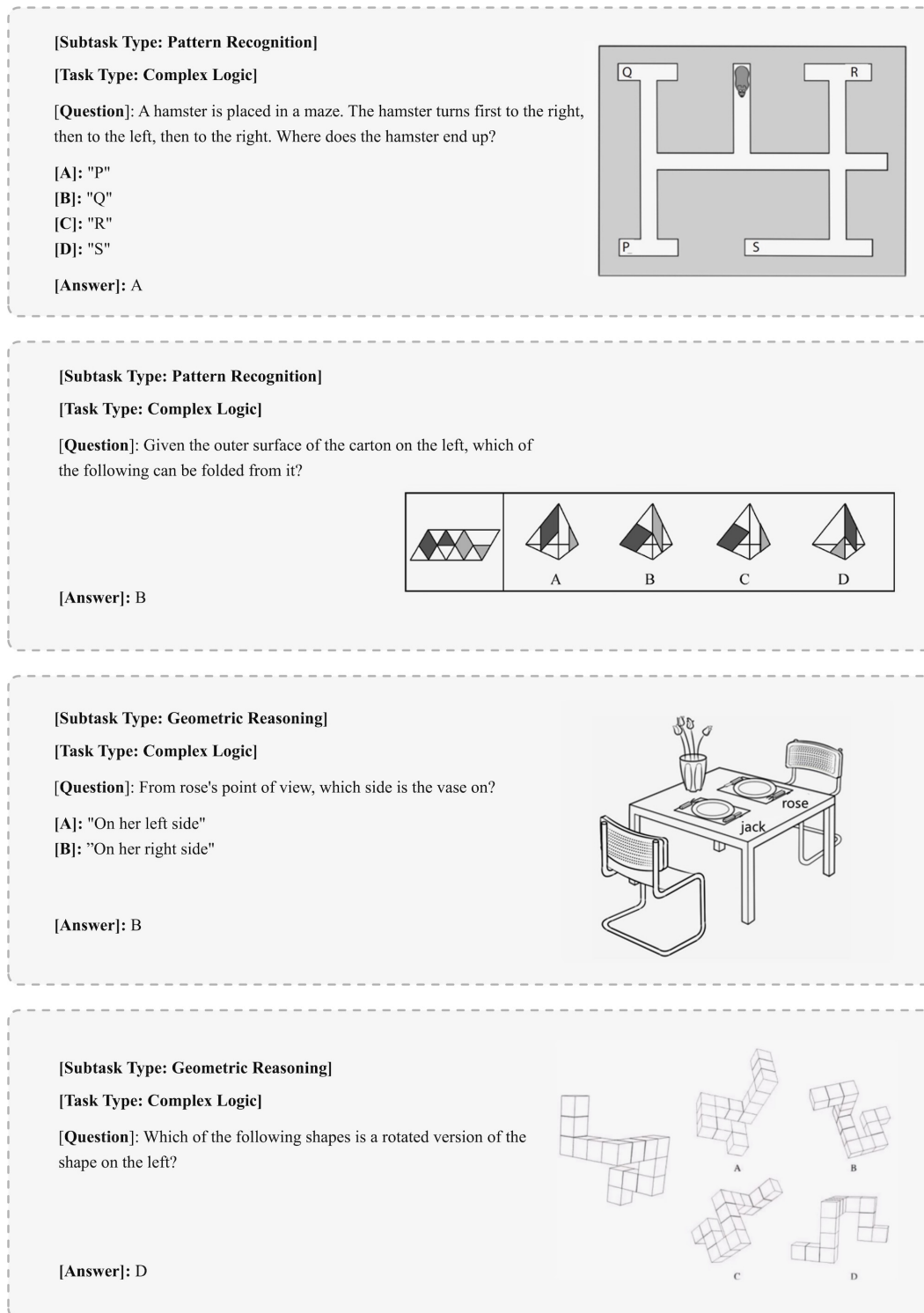


Figure 13: Visualization example of OmniSpatial data samples.