# Large Language Models for Synthetic Participatory Planning of Shared Automated Electric Mobility Systems

Jiangbo Yu, McGill University, Email: jiangbo.yu@mcgill.ca

#### Abstract

Unleashing the synergies of rapidly evolving mobility technologies in a multi-stakeholder landscape presents unique challenges and opportunities for addressing urban transportation problems. This paper introduces a novel synthetic participatory method, critically leveraging large language models (LLMs) to create digital avatars representing diverse stakeholders to plan shared automated electric mobility systems (SAEMS). These calibratable agents collaboratively identify objectives, envision and evaluate SAEMS alternatives, and strategize implementation under risks and constraints. The results of a Montreal case study indicate that a structured and parameterized workflow provides outputs with high controllability and comprehensiveness on an SAEMS plan than generated using a single LLM-enabled expert agent. Consequently, the approach provides a promising avenue for cost-efficiently improving the inclusivity and interpretability of multi-objective transportation planning, suggesting a paradigm shift in how we envision and strategize for sustainable and equitable transportation systems.

*Keywords*: Generative Artificial Intelligence; Smart Planning; Human-AI; Multi-Criteria; Machine Learning; Explainable; Infrastructure; Expert System

# 1. Introduction

Mobility systems worldwide, at a pivotal crossroads, confront escalating challenges aging infrastructure, increasing environmental impacts from transportation emissions, and widening service provision gaps that exacerbate social inequalities. These challenges demand resilient and adaptive planning strategies that effectively leverage both existing and emerging technologies—including autonomous driving, vehicle electrification, advanced communication, and Mobility-as-a-Service (MaaS) platforms. Shared Automated Electric Mobility Systems (SAEMS), exemplified by on-demand autonomous electric bikeshare systems, autonomous transit and passenger car services, and unmanned aerial vehicle (UAV) delivery services, present viable solutions to these pressing issues.

However, the potential of SAEMS to benefit diverse populations often remains underrealized amid climatic, technological, and socioeconomic uncertainties. This shortfall largely stems from the complexity of integrating a broad spectrum of domain knowledge and perspectives—ranging from charging systems engineering to urban policies, and from local business operations to residents' daily experiences—into coherent planning processes. Therefore, an inclusive and anticipatory planning framework is crucial. It must be capable of synthesizing diverse technical and non-technical stakeholder inputs to ensure the comprehensiveness and inclusiveness of any proposed SAEMS to ensure that these systems evolve in a manner that is equitable and aligned with broader societal goals.

Traditional participatory planning, while valuable, often faces various barriers that limit its effectiveness and inclusivity, including the logistical and administrative challenges of coordinating meetings, the financial and organizational obstacles of providing adequate incentives for participation, and difficulty of reaching consensus (Gosling, 2018). Longer participatory sessions can also lead to participant fatigue, resulting in lower-quality outcomes, and participants may churn or be unable to participate continuously due to other life commitments.

This paper proposes a novel synthetic participatory approach that utilizes generative artificial intelligence to create digital avatars representing diverse stakeholder groups. These avatars, powered by multimodal Large Language Models (LLMs) (Wang et al., 2024), participate in virtual deliberations, enhancing the planning process's inclusivity, efficiency, and adaptability. This method not only streamlines stakeholder engagement but also integrates diverse perspectives more effectively than traditional methods. Specifically, the synthetic participatory approach offers several benefits, including lower costs, consistency, and the ability to run simulations as many times as needed, testing different formats. We deploy our methods on city of Montreal, and the results show that our methods outperform human experts in satisfying residents' needs as well as service accessibility and ecology metrics. The method is expected to facilitate initial phase of a participatory planning process by foreseeing and preparing for potential scenarios, but it is also expected to gradually become part of the official planning process through direct interactions between real human stakeholders and digital representatives of themselves or of other stakeholders when they have other commitments.

The proposed method simulates the whole process of transportation planning, ranging from identifying issues and objectives to ideation and evaluation of alternatives. The method can generate comprehensive transportation plans with controllable and interpretable parameters. Each agent can represent a specific aspect of real life, such as personality, socioeconomic background, or health condition, with controllable parameters. These calibratable agents in a virtual participatory process identify objectives, conceive future SAEMS, and strategize implementation with each other, and potentially with real human stakeholders as an instantiation of human-machine collaborative decision-making. This prospect leverages the strengths of both human intelligence and artificial intelligence to develop, test, and refine infrastructure improvements in a simulated, risk-free environment. The synthetic human-machine teaming framework is illustrated in Figure 1, showing how data from various sources are utilized to evaluate safety improvement alternatives in a simulation testbed. The synthetic human-AI team provides a novel information architecture, distributing knowledge across a flexible network of AI agents. This approach not only enhances the planning process but also contributes to the development of interpretable and explainable AI. Furthermore, it is perhaps the first time to provide a mathematical description of a prompting framework for expert system development.

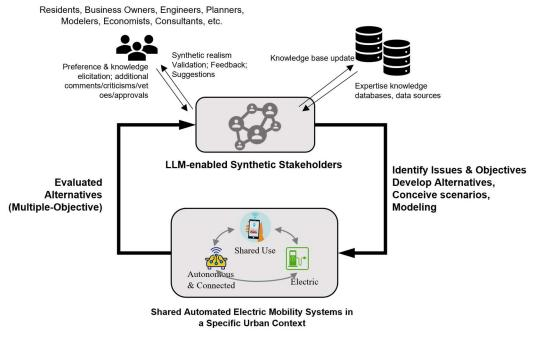


Figure 1: Conceptual illustration of the interaction between a planning agency and the corresponding urban systems.

The remainder of this paper is organized as follows: Section 2 offers a comprehensive review of the relevant literature, establishing the foundation for understanding the current landscape of SAEMS planning and the role of participatory decision-making and AI-enhanced transportation systems. Section 3 details the methodology, focusing on the architecture and workflow of the synthetic participatory process involving digital avatars. Section 4 presents the context and settings of a case study in Montreal; this section specifies the background, prompting and output processing methods, parameterizations, baseline definition, and alternative scenario definitions. Section 5 discusses the simulation results obtained from the case study, highlighting the effectiveness and implications of the synthetic participatory approach for SAEMS planning. Section 6 delves into the broader challenges and future prospects of integrating human-machine collaboration in urban mobility systems planning. This section also compares the synthetic participatory approach with conventional participatory methods, especially focusing on literature related to Montreal. Section 7 concludes the paper by summarizing the key findings, contributions, and implications for future research and practice in the field of SAEMS planning and synthetic participatory decision-making.

# 2. Literature Review

## 2.1 Technological Foundation and Planning of SAEMS

The transition towards sustainable urban mobility is increasingly characterized by automation, electrification, and advanced communication technologies. The convergence of these technologies aims to address challenges such as high human labor costs, low transport capacity utilization, and high emissions. Javed et al. (2022) underscore the transformative potential of such systems within the context of smart cities, highlighting the need for a holistic approach to urban mobility that leverages automation, connectivity, and electrification paradigms.

Automation plays a crucial role in SAEMS, particularly through the development of autonomous vehicles (AVs). The integration of AVs into shared mobility services promises to enhance efficiency, reduce human error, and improve accessibility. Planning for AV infrastructure (e.g., dedicated AV corridors and zones), as identified by Gomes Correia & Ferreira (2023), is critical to introduce and accommodate AV operations, covering areas such as physical infrastructure, communication systems, policies, and regulations. Yu & Chen (2021) suggest the importance of differentiating the installation rate and the usage rate when projecting the on-road AVs and empahsize the endogenous impact of AV infrastructures and traffic regulations on AV adoptions.

Electrification is a cornerstone of SAEMS, with studies like (Azin et al., 2021; Wang et al., 2023, 2024) emphasizing the need for charging infrastructure and subsidy policies to support the adoption of electric mobility. Huang et al. (2022) explore the joint planning of charging infrastructure and autonomous fleets, considering distributed renewable resources, underscoring the complexity of electrification planning in the context of SAEMS.

The planning and optimization of shared mobility systems are explored by (Chen & Liu, 2023), highlighting the integration of fleet management, charging infrastructure, and user demand. When the shared systems are on-demand or demand-responsive (rather than reservation-based), managing curb usage (e.g., static and dynamic pick-up and drop-off locations) and depot siting and capacity planning are critical (Yu & Hyland, 2023). (Vosooghi et al., 2020) assess the impact of charging infrastructure on the performance of shared autonomous electric vehicle services, providing insights into the operational considerations of shared mobility.

Sheppard et al. (2019) present a joint optimization scheme for the planning and operations of shared autonomous electric vehicle (SAEV) fleets serving mobility on demand. Their research highlights the importance of integrating fleet management, charging infrastructure, and user demand to optimize the performance of SAEVs. This approach aligns with the multidisciplinary challenges in SAEMS planning, emphasizing the need for a unified methodology that considers operational and infrastructural aspects of shared mobility services. Miao et al. (2019) identify the need for a comprehensive system design approach that incorporates new emerging features of autonomous connected electric vehicle-based carsharing system and addresses the limitations of conventional car-sharing policies and electric vehicle technologies, such as costly vehicle relocation, restricted vehicle range, and lengthy recharge times. Dean et al. (2022) highlight the potential synergy from careful coordination between charging activities and repositioning activities of operating SAEVs for reducing rider wait time, empty travel distance, and non-revenue operation time. Paudel & Das (2023) focus on infrastructure planning for ride-hailing services using SAEVs, indicating the potential for participatory methods to address strategic planning challenges.

Despite the emphasis on technical aspects of SAEMS planning, there is a notable gap in integrating social considerations, particularly through participatory approaches. The integration of ACES components within SAEMS underscores the complexity of urban transportation planning in the era of rapid technological change. A balanced approach that addresses both the technical and social dimensions of planning is essential for creating sustainable, efficient, and inclusive urban mobility solutions. Future research should continue to bridge the gap between technical planning and social considerations, ensuring that SAEMS are developed and implemented in a manner that meets the diverse needs of urban communities.

#### 2.2 Participatory Planning

Participatory approaches in transportation planning are increasingly recognized for their ability to engage diverse stakeholders in the decision-making process, leading to more inclusive and sustainable urban mobility solutions. This section reviews recent literature on

participatory methods, highlighting their relevance in various contexts and the challenges they address.

Becu et al. (2008) examine the potential of participatory processes for collective decisionmaking through the (computer simulation-aided) Companion Modeling (ComMod) approach. Applied to a watershed conflict in northern Thailand, their study highlights the challenges of making stakeholders understand the model as a representation of reality and the concept of scenarios as hypothetical situations. The research emphasizes the importance of stakeholder involvement in assessing model assumptions, interpreting simulation results, and suggesting scenarios for conflict resolution. Tatum et al. (2020) detail the Altona Mobility Lab, part of the "Cities-4-People" project funded by Horizon 2020, which implements locally developed mobility solutions through a co-creative approach. The lab serves as a model for urban living labs, demonstrating the process of community building, ideation, and implementation of usercentric mobility solutions. The analysis of this project offers insights into the potential successes and challenges of the Living Lab method for participatory development of sustainable mobility solutions. Acheampong et al. (2023) explore the use of participatory multi-criteria visioning and appraisal framework in the UK and Australia to envision and evaluate autonomous vehicle (AV) futures. Their study reveals stakeholders' mixed attitudes towards AVs and emphasizes the importance of governance in mediating the politics of AV implementation. This research underscores the critical role of participatory approaches in reconciling divergent values and competing visions in urban transport planning, especially concerning disruptive technologies like AVs.

In the context of Montreal, Boisjoly & Yengoh (2017a) investigate the barriers and opportunities of local participatory approaches in transportation planning. They highlight the need for clear social equity goals and skilled facilitation to support the integration of diverse perspectives. This study demonstrates the potential of Local Transportation Plans (LTPs) to address transport-related social aspects, provided that the process is inclusive and well-supported. Fouracre et al. (2006) argue for a more participatory approach to transport planning in developing countries, emphasizing the importance of understanding household activity patterns and the implications of travel on livelihoods. Their case studies in Harare, Accra, and Colombo illustrate how participatory methods can better support the needs of low-income populations and contribute to poverty alleviation objectives. Wang & Noe (2010) review knowledge sharing research, emphasizing the importance of organizational, interpersonal, team, cultural, and motivational factors in facilitating knowledge sharing. Their findings have implications for participatory planning in transportation, where knowledge sharing among stakeholders is crucial for effective decision-making.

Nalmpantis et al. (2019) evaluate innovative ideas for public transport proposed by citizens using Multi-Criteria Decision Analysis (MCDA). In their study, the Analytic Hierarchy Process method ranks ideas based on feasibility, utility, and innovativeness. The results highlight the importance of citizen participation in generating and prioritizing innovative solutions for public transport, demonstrating the value of participatory techniques in enhancing the attractiveness of public transport systems. Campisi et al. (2020) explore public opinion on personal mobility vehicle use in Palermo, Italy. Their study underscores the significance of participatory planning processes in understanding and addressing the real needs of road users, emphasizing the role of sociodemographic characteristics in shaping public opinion and transport planning. Schröder et al. (2019) advocate for a transdisciplinary research and stakeholder engagement framework to address consumption-based emissions and impacts in cities. They emphasize the need for inclusive participation in sustainable consumption and production (SCP) initiatives, highlighting the potential for reducing cities' environmental footprints through combined production and consumption-based approaches. The Delphi technique, as discussed by Kezar & Maxey (2016) and Melander (2018), offers a

structured approach to participatory research. Kezar & Maxey (2016) propose a change-oriented Delphi to create solutions for challenges in higher education, while Melander (2018) reflects on the method's application in transport scenario studies. Merfeld et al. (2019) conduct a fourstage Delphi study to uncover drivers, barriers, and future developments in carsharing with shared autonomous vehicles (SAVs). Their findings emphasize technological aspects, consumer acceptance, and legislative concerns, pointing out the secondary perception of sustainability and ethics in the context of SAVs. Schmalz et al. (2021) share lessons learned from a two-round Delphi-based scenario study, providing valuable insights for researchers applying the Delphi technique to prospective questions and other research settings. Their study highlights the importance of planning an appropriate period for distributing questionnaires and the potential of projections that create dissent among panelists. Beiderbeck et al. (2021) present technical recommendations derived from a Delphi study that was conducted amid the outbreak of the COVID-19 pandemic in 2020. These studies highlight the Delphi method's potential in exploring divergent ideas about the future and its adaptability to various research settings. The literature on participatory approaches in transportation planning underscores the importance of engaging diverse stakeholders, the potential of structured methods like the Delphi technique, and the need to address challenges related to governance, social equity, and technological uncertainties. These studies collectively demonstrate the value of participatory methods in developing more inclusive and sustainable urban mobility solutions.

# **2.3 Human-AI Collaborative Decision-Making and Potential LLM Enhancement**

Human-AI collaboration leverages the combined strengths of human intuition and AI's computational power to enhance the design and operational efficiencies of complex sociotechnical systems. Studies such as those by Yin et al. (2015) and Gall et al. (2021) underscore the importance of integrating human cognitive processes with AI systems, proposing a collaborative framework where humans and machines work together and learn from each other. This approach is essential for automating design tasks and fostering an upward-spiral cognitive process in decision-making. Reisenbichler et al. (2022) amphasize the need for human-centered AI in the architecture, engineering, and construction (AEC) industry, advocating for AI systems that understand and utilize human input to amplify human abilities and reflect realistic conceptions. They highlight the importance of integrating natural language processing and machine reading comprehension to create environments that satisfy human preferences and enhance collaboration, safety, and project management in the AEC sector. In the realm of freight infrastructure planning, Yu et al. (2021) demonstrate how machine learning algorithms, when paired with human expertise, can effectively analyze and interpret large datasets, such as truck parking behaviors. This collaboration not only improves the decision-making process but also ensures that outcomes are practical and closely aligned with stakeholder needs. Furthermore, (Zhang et al., 2022) explore the concept of integrated humanmachine intelligence (IHMI) in civil engineering, discussing the fusion of AI's efficiency with human adaptability to advance decision-making in civil engineering projects in business-asusual and emergent situations. They call for future studies to explore the value, methods, and challenges of applying IHMI in civil engineering, identifying knowledge gaps that need addressing to maximize the benefits of this integration. These insights showcase the versatile benefits of human-AI collaboration in managing and solving complex challenges in sociotechnical systems across various sectors, emphasizing the need for technologies that enhance human capabilities and respect human input.

LLM role playing represents a cutting-edge application of Large Language Models (LLMs) that extends beyond traditional uses, venturing into dynamic simulations of humanlike behaviors and decision-making processes. This approach leverages the advanced capabilities of LLMs to create interactive scenarios where artificial agents simulate complex social interactions and cognitive behaviors. Ghaffarzadegan et al. (2024) explore the integration of LLMs in generative agent-based modeling, which is instrumental in mimicking human decision-making within diverse social systems. This methodology allows for the simulation of nuanced human interactions, providing insights into how individuals and groups might respond to various stimuli or changes within their environment. Such models are particularly valuable in scenarios where understanding human behavior dynamics is crucial for the development of effective strategies and interventions. (Shanahan et al., 2023) discuss the risks associated with anthropomorphism in LLM role playing, emphasizing the necessity of maintaining clear boundaries between human-like and machine-driven behaviors. They argue for the importance of ensuring that the outputs and actions of LLMs are strictly interpretable and aligned with their intended applications, avoiding misrepresentations that could lead to incorrect or unethical uses of the technology. Park et al. (2023) introduce the concept of generative agents that simulate human behavior within interactive environments. These agents are designed to perform daily activities, engage in social interactions, and respond to environmental cues, much like humans do. This level of simulation can be used in various applications, from virtual reality and gaming environments to more serious uses such as training programs for social skills, emergency response drills, or even urban planning. LLM role playing is an innovative field that offers significant potential across various domains; however, as this technology progresses, it is crucial to address ethical considerations and ensure the accuracy and appropriateness of the simulations to avoid potential misuses and societal harm.

The application of Large Language Models (LLMs) in role-playing scenarios within transportation systems planning presents several challenges and opportunities, particularly around elicitation, calibration, and validation of the models. Achieving accurate alignment of LLM outputs with real-world data and user preferences is crucial for their effective application in decision-making processes. Incorporating these advanced methodologies and frameworks offers substantial opportunities for enhancing decision-making in transportation planning. However, it is crucial to address the challenges associated with the calibration and validation of LLMs to ensure their outputs are reliable and relevant.

### 3. Methodology

This section first introduces a synthetic participatory planning framework that integrates generative AI, particularly LLMs, for conceiving and planning SAEMS in the context of overall urban systems. The framework is grounded in the principles of participatory modeling and decision-making, the capabilities of generative AI for simulating complex human interactions, and the domain knowledge of transportation systems engineering and planning. We then present the workflow for utilizing such a framework in Section 3.2-3.5.

#### 3.1 Framework

The proposed decision support system consists of three main components: a set of digital avatars representing stakeholders that form a synthetic team, a multimodal LLM for generating and processing natural language interactions, and a computational and data storage platform that enable participatory modeling and evaluates design and planning alternatives. As illustrated in Figure 1, the digital avatars mimic human stakeholders, such as residents, policymakers, and technical experts, enabling their participation in the planning process in simulation. The LLM enables the intelligence of the digital representatives of these stakeholders and simulate their activities and interactions to identify problems and solution alternatives, and then collaboratively develop models and evaluate these alternatives. Figure 2 shows the procedure of how decision support system functions -- the three components interact in an iterative, three-step workflow. In the following subsections, we will present the details in each step.

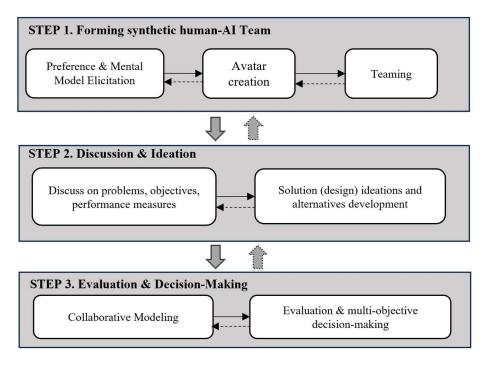


Figure 2. Synthetic participatory planning process of future mobility systems

#### **3.2 Forming Synthetic Team**

The workflow begins with collecting information from key stakeholders, which enables the creation of their digital avatars (representatives). The elicitation methods can be a combination of surveys, interviews, revealed preferences, observed behaviors, and biometric measurement. When conditions allow, we can even directly analyze the participatory procedures. The information can then be used generate digital avatars of the participants. In later steps, these avatars will engage in simulated participatory processes for identifying urban problems and objectives and for envisioning and planning future mobility systems; therefore, the training, validation, and testing of these avatars are crucial for ensuring their accuracy and reliability in representing stakeholder preferences.

The elicitation process involves obtaining responses and observations from *S* stakeholders regarding their background, socioeconomic conditions, temperament, health conditions, and their views on identified problems, objectives, and performance metrics of SAEMS planning. This can be generally represented as a function:

$$Q: \Psi \to \mathcal{R} \tag{1}$$

where Q represents the measurement that maps a given mental state  $\psi_s \in \Psi$  to a response  $r \in \mathcal{R}$ . S is the set of S stakeholders, with their corresponding mental states stored in a set  $\psi = [\psi_1, \psi_2, ..., \psi_s ..., \psi_s], \forall s \in S$  and  $S = \dim(\psi)$ .  $\psi_s$  is a state vector (abstract construct) that stores all the information needed for the functional mapping of Q. A set of  $Q \in Q^{train}$  produces all the necessary responses for (digitally) reconstructing the person in LLM (at least for the present planning purpose). From the perspective of the proposed synthetic approach, these attributes of a stakeholder become the parameters to be estimated. Note that, once we impose Q on  $\psi_s$  (or measure  $\psi_s$  with the operator Q),  $\psi_s$  might alter. We can denote the change of  $\psi$  (i.e.,  $\dot{\psi}$ ) as an operator H on  $\psi$ , or simply  $\dot{\psi} = H(\psi)$ , where H describes how  $\psi$  evolves. It is challenging to parameterize the conversion influence. But Yu and Jayakrishnan (2018) proposed a quantum cognition approach.

Suppose that all the information we need about a stakeholder *s* is in  $\psi_s$ , so the resultant responses is in  $r_s = [r_s^1, r_s^2, ..., r_s^n, ..., r_s^N]^T$ , where  $r^n$  is the *n*th response to  $Q^n \in Q^{train}$ ,  $N = card(Q^{train})$ . The expected response to a *Q* should approximate the observed response. That is, a new question Q' on the synthetic agent will produce a response similar to  $r_s^n$ .

$$r_s^n \leftarrow \mathbb{E}(\mathcal{LM}(Q'|y_1)) \tag{2}$$

where  $Q' \in Q^{train}$ .

To ensure the reliability and validity of the data collected, the training process involves fine-tuning the prompt of LLM to accurately predict the response to any relevant  $Q \in Q^{train}$ . Let a function f maps a response (a string) to a feature vector  $\mu_s$ . The distance between the meaning of an actual response and a predicted response can then be measured as.

$$\mathcal{J}(f(r_s^n), f(\mathbb{E}(\mathcal{LM}(Q'|y_1)))) = \frac{\hat{\mu}'_s \cdot \mu_s}{\|\hat{\mu}'_s\| \|\mu_s\|}$$
(3)

where  $\hat{\mu}'_s$  is the predicted feature vector and  $\|\cdot\|$  is the Euclidean norm.

The calibration process involves optimizing the parameters  $\theta$  of the avatar model to minimize the difference between the avatars' responses and the actual responses of the professionals for the training set (for  $Q \in Q^{train}$ ), the validation set (for  $Q' \in Q^{train}, Q' \neq Q$ ), and the test set (for  $Q'' \in Q^{test}$ ). This estimation can be expressed as an optimization problem that minimizes the loss function such as the following:

$$\min_{\rho_0,\rho_1,\theta_1} \mathcal{T} = \left\| \mathcal{J}\left( f(r_s^n), f\left(\mathbb{E}(\mathcal{LM}(Q'|y_1))\right) \right) \right\|_2$$
(4)

where  $\mathcal{T}$  is a loss function that measures the discrepancy (in Euclidean Norm) between the actual responses and the predicted responses across all the stakeholders. In other words, we want  $\lim_{n \to \infty} \mathcal{LM}_n(u_1|u_0, u_1, y_1) \to r, \forall s \in S$ .

An LLM enables the simulation of realistic stakeholder dialogues and interactions within the participatory modeling process. The model allows the digital representatives of the stakeholders to generate nuanced responses, enhancing the depth and realism of participatory simulations. Let denote the process of sending the initial with input (suppose the initial system instruction is already provided) as:

$$y_1 = \mathcal{LM}(u_1|u_0) \tag{5}$$

where  $u_0 = u_0(\rho_0, r)$  and  $u_1 = u_1(r, \rho_1)$ .  $\rho_0$  is the prompt template for the initial instruction which is a string with variable length (or a fixed maximum length) and with dim (r) number of blanks to be filled out by each string element in the vector  $r \in \mathcal{R}$ . The collection of the generated stakeholders is  $\psi$  which we can extract from  $y_1$ . We use  $\mathcal{F}_{\psi}$  to denote the corresponding function that maps the input to the created set of digital avatars. That is,

$$\psi = \mathcal{F}_{\psi}(y_1) \tag{6}$$

In a group composed of digital avatars and perhaps also real human participants, each entity is informed of the motivations of the group and is aware of other entities and avatars to facilitate coherent interactions. The workflow leverages LLMs' prompting capabilities and includes mechanisms for synthesizing and retrieving information from other agents, leading to the generation of innovative ideas and ensuring logical coherence among agents. We can further add information about the team formation (e.g., who will be the facilitators, etc.) through adjusting  $\rho_0$  and  $\rho_1$  or through add-on instructions. We define the resultant output from this step is a tuple of all the inputs and outputs (with sequence preserved). That is  $x_1 = (u_0, u_1, y_1)$ .

#### **3.3** Collaborative Visioning, Ideation, and Design under Constraints

This step involves utilizing the synthetic team to identify existing problems of the mobility systems, specifying planning objectives and the associated performance metrics (including their decision weights), and generating solutions (conceiving design alternatives and the associated implementation plans). Overall, we can denote the output from the LLM as

$$y_2 = \mathcal{LM}(u_2|(u_0, u_1, y_1)) = \mathcal{LM}(u_2|x_1)$$
<sup>(7)</sup>

where  $u_2 = u_2(\rho_2, \theta_2)$ . Where  $\rho_2$  is a string with variable lengths that contains the background information about this stage of decision-making. Vector  $\theta_2$  provides the parameters in this stage that can be joint with the string  $\rho_2$  to for a complete string ( $\rho_2$  has at least dim ( $\theta_2$ ) blanks).

This step starts with identifying status quo, problems, objectives, and performance measures. This phase involves the synthetic participants identifying existing conditions, problems (including constraints), objectives, and performance metrics, which form the basis for subsequent discussions and decision-making.

The prompt in this step needs to specify the soft and hard constraints that form a clear decision space, so that  $\mathcal{P} = \mathcal{F}_{\mathcal{P}}(y_2)$ ,  $card(\mathcal{P}) = M > 0$ , and  $\mathcal{P} = B$ , where *B* is the complete set of *M* constraints. Similarly, we can elicit objectives and performance metrics. That is,  $\mathcal{O} = \mathcal{F}_{\mathcal{O}}(y_2)$ ,  $card(\mathcal{O}) = V > 0$ , and  $\mathcal{K} = \mathcal{F}_{\mathcal{K}}(y_2)$ ,  $card(\mathcal{K}) = K \ge V$ . Each element in  $\mathcal{K}$  is a two-dimensional tuple that contains the score of the performance metric and the corresponding decision weight. That is, the *k*th element of  $\mathcal{K}^k$  is  $(g_k, w_k)$ ,  $\forall k \in \{1, 2, ..., K\}$ .

The present step then generates solutions and develops alternative using the identified status quo and the specified objectives and performance metrics. In this phase, participants ideate solution alternatives *while* considering constraints and practicality. The process encourages creativity while ensuring that proposed solutions are feasible and aligned with the identified objectives. This can be specified as  $\mathcal{D} = \mathcal{F}_{\mathcal{D}}(y_2)$ . The final output from this step is a tuple  $x_2 = (u_0, u_1, y_1, u_2, y_2)$ .

In our methodology, AI assistants play a pivotal role in facilitating different forms of participatory engagement, tailored to the specific needs of the discussion format. In open discussions, AI assistants can act as moderators or facilitators, guiding the conversation flow and ensuring that all stakeholder *perspectives* are considered. In Delphi sessions, these AI tools are utilized as summary generators, synthesizing complex inputs into concise overviews that aid in progressing rounds of expert consultation. Our framework is versatile, accommodating various configurations from a single AI assistant to multiple agents. In scenarios where a single AI assistant simulates a discussion or Delphi process, the attention mechanism of the Large Language Model (LLM) is crucial. It selectively focuses on the profiles of each virtual agent, drawing from historical outputs to simulate nuanced interactions. Conversely, in multi-agent setups where each stakeholder is represented by a distinct LLM agent, the methodology expands to facilitate interactions across agents. Here, the output of one agent can be seamlessly integrated into the input of another, either sequentially or in parallel, allowing for a dynamic exchange of ideas and fostering a more comprehensive deliberative process.

#### 3.4 Collaborative Evaluation of Alternatives and Continuous Improvement

Evaluating design alternatives with specific decision contexts requires evaluation models. Generally speaking, there are two types – directly utilize the implicit mental models for each stakeholder (or their digital avatar) to evaluate alternatives in multiple rounds of participatory modeling sessions to build a common ground. The case study will directly provide the final set of design alternatives and let the digital avatars to evaluate each alternative. However, we can also let the synthetic participants to jointly develop simulation models of SAEMS alternatives (and their interactions with the natural and built environment). The prompts need to be specific so that that the model has the capability to evaluate all the design alternatives previously defined with outputs on all the performance metrics. Insights from avatar interactions enrich these models, enabling a dynamic approach to planning that incorporates diverse perspectives and preferences. This paper does not prescribe which method is better.

Once we have an evaluation method (generated by or specified by the user of the synthetic participatory planning process) that allows multiple stakeholders to perform multi-criteria Evaluation and Decision-Making, the third step of the prompt ensures that the selected alternatives are evaluated based on various criteria, reflecting the interests and concerns of different stakeholders.

$$y_3 = \mathcal{LM}(u_3 | x_2) \tag{8}$$

where  $u_3 = u_3(\rho_3, \theta_3)$ . We can then obtain the final evaluation score vector *E* using a function (operator)  $\mathcal{F}_E$  that converts  $y_3$  to obtain the attribute value vector,  $\boldsymbol{g}$ , and the corresponding decision weight vector,  $\boldsymbol{w}$ , for the *J* attributes. The results are  $v_i = \sum g_{ij} \cdot w_j$ . If  $v_i > v_k$ , then the option *i* is more preferrable than the option *j*. That is,  $i \ge j$ . Combining the previous information along with the new outputs, we have  $x_3 = (u_0, u_1, y_1, u_2, y_2, u_3, y_3)$ .

Figure 3 summarizes the proposed three-step process, where the inputs composed of strings and parameters are sent into an LLM for obtaining the output responses. Then all the prior inputs, outputs, and the new prompt (also composed of strings and parameters) are combined as the new input for the next step. In terms of continuous improvement, we can run a real participatory process and compare the results with the statistical average condition from the simulated participatory processes. The proposal is scalable to more than three steps. It is also allowable to decompose a step into multiple steps.

**Figure 3.** Illustration of the proposed multi-step simulation procedure of the synthetic participatory approach for planning SAEMS.

#### 3.5 Prompt and Parameter Sensitivity Analysis

The sensitivity of the LLM outputs to inputs and parameters is analyzed by varying the prompts or wordings used in creating the avatars. This analysis is crucial for understanding how different linguistic formulations affect the calibration process (and hence, the research conclusions). Let  $\theta = \{\theta_1, \theta_2, ..., \theta_l, ..., \theta_L\}, \theta \in \Theta$ , be the set of L LLM parameters corresponding to different prompts. The sensitivity of each parameter  $\theta_i$  is evaluated by measuring the change in the output  $u_i$  with respect to the variation of  $\theta_i$ :

$$\delta_{u_i:\theta_l} = \mathbb{E}\left(\sum_{i\in I} \sigma_i \cdot \frac{\partial \mathcal{LM}(u_i|x_{i-1})}{\partial u_i} \cdot \frac{\partial u_i}{\partial \theta_l}\right)$$
(9)

Similarly, we can obtain  $\delta_{u_i;\rho_j}$  (the sensitivity of  $u_i$  with respect to the variation of  $\rho_j$ ). As not all the directions of perturbation is feasible (e.g., changing one letter or word in a prompt sentence might not an comprehensible or Grammarly correct sentence), the equation above might not be applicable, not to mention that the differentials might not exist. Therefore, we have  $\sigma_i$  being a dummy variable with 1 when the direction is differentiable, and 0 if not.

To perform sensitivity analysis, various techniques can be employed, depending on the complexity of the function and the availability of data. Due to the complexity of an LLM, even we have the complete information about the model architecture and parameters, it might still not be impractical to use analytical methods (direct calculation of sensitivity coefficients with closed forms). Therefore, numerical Methods (numerical techniques such as finite difference methods can be used to approximate the derivatives) and Monte Carlo simulations (especially when dealing with uncertainty in inputs or parameters) are recommended.

The results of sensitivity analysis provide valuable insights into the behavior of the proposed system and method. High sensitivity coefficients indicate that the function is highly responsive to changes in the corresponding input or parameter, which may require careful control or robust design. On the other hand, low sensitivity coefficients suggest that the function is relatively insensitive, allowing for more flexibility in design and operation.

# 4. Case Study

This case study delves into the application of the synthetic participatory approach within the urban mobility planning landscape of Montreal—a city renowned for its dedication to sustainable transportation and pioneering infrastructure initiatives. The goal of this study is to showcase the enhanced efficacy of integrating LLM-enabled digital avatars with multi-criteria decision-making strategies.

#### 4.1 Background

Montreal, the largest city in Quebec, Canada, is characterized by its diverse population, extensive public transportation network, and various social events and tourism activities. The city has been implementing sustainable mobility solutions, such as expanding its bike-sharing program, developing pedestrian-friendly streets, and introducing electric buses to its public transit fleet. Despite these efforts, Montreal faces challenges like traffic congestion, aging infrastructure, and balancing transportation demands with environmental sustainability goals. The city has set ambitious goals to reduce greenhouse gas emissions, increase the use of public and active transportation modes, and enhance urban mobility systems' efficiency and accessibility. In fact, REM is already a good example of the city and region's effort on automating and electrifying the mass transit systems.

As the present paper is being written, the city is in the process of producing their 2050 Land Use and Mobility Plan<sup>1</sup>, which recognizes the interactions of land use and mobility services and hence simultaneously plans for the two major aspects. There are six phases in this process. Phase I (Assessing the city's situation) and Phase II (Imagining possible futures) have been completed. It is now collecting public comments regarding the current city vision from Phase II. The city will improve the vision and the implementation strategy (Phase IV). In Phase V, the city council will provide additional comments and decide whether to adopt the plan. Phase VI will focus on implementing the plan and monitoring the progress (and adjust when necessary). The process started in around 2019 (and just finished Phase II in year 2024), indicating the heavy effort and cost of producing such a plan. The previous plan was released in 2008 with following five main objectives:

- Create optimal conditions for getting around the city
- Improve residents' quality of life
- Improve the environment
- Support the vitality of Montréal's economy
- Integrate the planning of transportation with that of land use

The SAEMS planning in the present case study has a narrower scope than that of the city's ongoing land use and mobility plan, as the case study focuses on planning the SAEMS (as a subsystem of Montreal's mobility system). However, the publicly available information released by the present planning process is likely to provide useful information. The rest of the case study will refer to the existing reports such as the report presenting the results of

<sup>&</sup>lt;sup>1</sup> Montreal's 2050 Land Use and Mobility Plan: <u>https://montreal.ca/en/articles/creating-2050-land-use-and-mobility-plan-15575</u>

citizen focus group, the report on the city project ideation workshop, the sustainable mobility survey, and (Phase II's) *City Vision: Imaging the Montreal of 2050.* I leave the study of expanding the study scope using the proposed synthetic participatory approach to future research.

# 4.2 Prompting and Output Processing

<u>Creating Human Agents and AI Assistants: Prompt Engineering and Calibration.</u> The process begins with introducing the decision context and purpose to the AI agent that will simulate the participatory planning process. For  $\rho_0$ , we have:

"You are an expert in simulating a participatory planning process for the City of Montreal's future shared automated electric mobility systems (SAEMS). Suppose the planning activity occurs in the year 2024, and the planning horizon year is 2044."

Then, we prompt to construct digital avatars representing Montreal's stakeholders such as residents, policymakers, urban planners, and transportation engineers. Instead of using the prompt to detailing their socioeconomic backgrounds, temperaments, and preferences, this case study directly prompts to request the generation of S number of stakeholders. The profiles (and the associated probability distributions) of the generated stakeholder avatars are one main aspect of our research interest. For  $\rho_1$ , we have:

### "Create $\theta_1$ stakeholder(s) as their digital avatar(s)."

Due to the stochasticity of LLM outputs, the LLM will respond by requesting additional details instead of directly generating digital representatives in rare occasions. In simulations, we drop these cases, though it is likely that further prompting can help utilize these cases.

<u>Team Formation and Synthetic Participatory Process</u>. In this step, we use two sequential prompts to guide the AI agent. We simplify the case by not introducing any real stakeholder participant in the participatory process. The team composed of (only) digital representatives of the stakeholders engages in a participatory process that includes identifying existing conditions, objectives, and performance metrics; then the team collaborative generates solution alternatives (design alternatives and implementation plans). Various participatory methods, such as the Synthetic Delphi approach and Synthetic focus groups, are explored to determine their impact on the planning outcomes.

## For $\rho_2^1$ , we have

"Concretely simulate the process and obtain the results from using a  $\theta_2^1$ -round Delphi method to let them collaboratively identify issues, objectives, performance metrics, and decision weights for each round. Then synthesize the information to form 5 issues, 5 objectives, 10 performance metrics (0-10 for each metric), and decision weights (sum up to 1.0). Be clear which performance metric is for which objective."

# For $\rho_2^2$ , we have

"Concretely simulate a  $\theta_2^2$ -min free-style brainstorming session to generate 3 mutually exclusive SAEMS alternatives with detailed specifications and the corresponding 20-year implementation plans with 4-year intervals (with a specific monetary amount for each interval) under a total budget of  $\theta_2^3$  million CAD (Net Present Value)."

Evaluation, Decision-Making, and Team Adjustment. The synthetic participants collaboratively develop models to evaluate solution alternatives, using the multi-criteria evaluation and decision framework. For  $\rho_3$ , we have:

"Evaluate the alternatives using the previously identified performance metrics -make best guess about values about the variables and probabilities collaboratively. Compare the final scores and recommend the best alternative."

#### 4.3 Parameterization, Baseline, and Scenario Settings

The participatory process leads to the development of objectives, performance metrics, identifying key variables and their interactions within specific SAEMS. Key parameters, such as team size, participatory methods, and associated durations and efforts, are defined for different settings. The process results in identifying key issues, objectives, performance metrics, stakeholders, design alternatives, and final selection of the most suitable plan for Montreal's SAEMS.

The defined settings provide a structured approach to explore the impacts of different team compositions and participatory methods on the synthetic participatory planning process. This parameterization allows for a systematic analysis of how variations in the planning process influence the identification of problems, objectives, performance metrics, and the development and evaluation of alternatives for Montreal's SAEMS.

Key parameters include team size  $(\theta_1)$ , number of Delphi rounds for identifying problems, objectives, and performance metrics  $(\theta_2^1)$ , the duration of free-style discussion and ideation  $(\theta_2^2)$  in minutes, and the budget constraints  $(\theta_2^3)$  in million Canadian dollars (net present value, NPV). We set the base scenario as  $[\theta_1, \theta_2^1, \theta_2^2, \theta_2^3] = [10, 3, 90, 150]$ . In the next section, we will first present the results (including the stochasticity) of the base scenario. Then we will explore the impact of perturbating the base scenario on the results of the synthetic participatory process.

Note that in the case study, we essentially use words such as Delphi and free-style brainstorming or discussions as parameters rather than simulating the specific conversations or dialogues. We leave simulating the conversations or dialogues to future research.

## 5. Simulation Results

This section presents the results of the synthetic participatory planning process for SAEMS in Montreal. The simulation outcomes are discussed under two main subsections: base scenario results and sensitivity analysis of different scenarios based on various prompt settings. One complete round of simulation instance is shown in Appendix A. The simulations are performed using the OpenAI API version "gpt-4-turbo-preview" in February and March 2024.

#### **5.1 Baseline Instance**

In this subsection, we analyze the results of multiple runs of the baseline scenario, where each simulation generates a different set of five stakeholders. Table 1 shows the 10 generated digital representatives of the stakeholders in SAEMS. Each avatar has a unique perspective and stake in the successful planning and implementation of SAEMS, demonstrating the necessity of a collaborative approach that recognizes and addresses the wide range of concerns and objectives. We can further request additional detailing for each avatar, and we leave the investigation of the optimal fidelity for a given SAEMS decision context to future research.

Stakeholder	Profile
City Planner	An experienced urban planner specializing in transportation
	infrastructure, with a focus on land use densification and sustainable and
	efficient mobility solutions for marginalized communities.
Transport Engineer	A professional with expertise in the design and implementation of
	transportation facilities such as signal timing, intersection channelization, and roadside arrangement.
Policy Maker	A government official responsible for developing and enacting policies
	and investments that promote transportation systems that are in favor of
	their constituent.
Environmental	A representative from a non-profit organization dedicated to reducing
Advocate or specialist	carbon emissions and promoting environmentally friendly transportation options.
Community	A respected member of a local community group, representing the
Representative	interests and concerns of residents who will be directly impacted by the SAEMS.
Technology	The founder of a startup company specializing in shared autonomous
Entrepreneur or	vehicle technology and electric mobility solutions.
Innovator	
Academic Researcher	An academic or scientist conducting research on the impacts of shared automated electric mobility systems on urban environments.
Local Business Owner	Represents the interests of local businesses, focusing on how SAEMS
or Representative	can support economic growth and accessibility. Interested in how
-	SAEMS can impact local commerce, potentially increasing foot traffic
	but also raising concerns about congestion and parking.
Public Transit	An official from Montreal's public transportation agency, focused on
Authority	integrating SAEMS with existing transit networks.
Representative	
Public Safety Official	Concentrates on the safety implications of SAEMS, including emergency
or Expert	response, accident prevention, and security measures.

 Table 1. 10 generated digital representatives of stakeholders and the summaries of their profiles.

Stakeholders collaboratively identified and prioritized objectives for the potential SAEMS in Montreal, highlighting the importance of sustainability and accessibility as the leading concerns. The group collaboratively determines the performance metrics for concretely evaluating these objectives, with decision weights reflecting the collective priorities of this diverse group. Table 2 shows an instance.

Objective	Performance Metrics	Weight
Traffic flow improvement	Average travel time reduction, congestion reduction percentage, public transit integration level	0.15
Environmental footprint minimization	Greenhouse gas emission reduction, energy efficiency improvement, noise pollution reduction	0.15
Equity enhancement	Accessibility index for disadvantaged groups, affordability index for transportation	0.10
Infrastructure Integration	SAEMS network coverage, intermodal connectivity level	0.30
Technological innovation fostering	Adoption rate of new SAEMS features, collaboration level with tech companies	0.30

Table 2: Final List of Identified Issues, Objectives, Performance Metrics, and Decision Weights.

The brainstorming session yielded three distinct SAEMS alternatives focusing on comprehensive transit solutions, modular mobility integration, and environmental sustainability.

Alternative 1: The Eco-Friendly Route focuses on minimize environmental impact and promote sustainability. Specifically, the city will deploy shared electric vehicles (EVs) fleets with high energy efficiency and low emissions and invest in installation of renewable energy charging stations powered by solar and wind energy, and promote the implementation of green roofs, permeable pavement, and urban green spaces to mitigate heat island effect and enhance biodiversity. The collaborative generated implementation plan is:

- Years 1-4: Pilot phase in downtown areas, deploying 100 EVs and 50 charging stations (\$20 million).
- Years 5-8: Expand to suburban areas, increasing fleet size to 300 EVs and 150 charging stations (\$30 million).
- Years 9-12: Integrate with public transit network, adding 500 EVs and 250 charging stations (\$40 million).
- Years 13-16: Enhance infrastructure resilience, with upgrades to 700 EVs and 350 charging stations (\$25 million).
- Years 17-20: Evaluate and improve system efficiency, optimizing fleet operations and adding 800 EVs and 400 charging stations (\$35 million).

Alternative 2: The Equity and Accessibility Initiative focuses on improving transportation access for all communities. Specifications: (1) Inclusive Design: Implement accessible vehicle designs and infrastructure to accommodate individuals with disabilities, (2) affordable Fares: Introduce fare structures that consider income levels and provide subsidies for low-income users, and (3) accessible stations: Upgrade existing and new stations to be accessible to individuals with mobility challenges. The collaborative generated implementation plan is:

- Years 1-4: Accessibility upgrades in key locations, retrofitting 50 stations and 200 vehicles (\$15 million).
- Years 5-8: Expand service to underserved areas, adding 500 vehicles and 100 new stations (\$35 million).
- Years 9-12: Implement fare subsidies for low-income users, providing discounts and incentives (\$30 million).
- Years 13-16: Enhance accessibility features, adding 300 vehicles and upgrading 50 stations (\$25 million).
- Years 17-20: Conduct community outreach and feedback, engaging with stakeholders to improve accessibility (\$25 million).

Alternative 3: The Technological Innovation Pathway focuses on Pioneer new technologies and enhance user experience. Specifications: (1) Autonomous Vehicles: Deploy a fleet of autonomous vehicles with advanced safety features and AI-driven capabilities, (2) AI-driven Route Optimization: Implement AI algorithms to optimize vehicle routes and minimize congestion, and (3) Smart Infrastructure: Upgrade infrastructure to support smart connectivity, enabling real-time communication between vehicles and infrastructure. The collaborative generated implementation plan is:

- Years 1-4: Pilot autonomous vehicle fleet, introducing 50 autonomous vehicles and testing AI algorithms (\$25 million).
- Years 5-8: Expand autonomous fleet and implement AI-driven route optimization, adding 200 autonomous vehicles and optimizing routes (\$40 million).
- Years 9-12: Upgrade infrastructure for smart connectivity, installing sensors and communication systems (\$30 million).
- Years 13-16: Enhance user experience with app integration, developing user-friendly apps for trip planning and payment (\$20 million).

• Years 17-20: Evaluate and integrate emerging technologies, upgrading systems based on feedback and technological advancements (\$35 million).

The description, specification, and implementation plans (4-year intervals) are summarized in Table 3. Each alternative comes with a pragmatic 20-year phased implementation plan (with 5-year intervals), indicating financial implications to the stakeholders. Table 4 summarizes the collaborative multi-criteria evaluation of the three alternatives.

Based on the provided metrics and estimated scores, the "Eco" alternative emerges as the most favorable option in terms of both the total score (38) and the weighted score (7.75). This alternative is scored high in integration with emission minimization and its complementary nature to infrastructure such as public transit, factors that are critical to the successful and sustainable implementation of SAEMS. Although the "Equitable" and "Techno" alternatives present compelling benefits in areas such as congestion reduction, accessibility and affordability, they fall slightly behind "Eco" in comprehensive fit, innovation, and public transit synergy. The "Eco" alternative also has a moderate requirement for financial commitment in the initialization phase (the first five years), allowing the public agency for lower risk (compared to the "Techno" alternative. Continued stakeholder engagement and detailed feasibility studies will be essential in refining and implementing this ambitious plan.

Alternative	2024-2028	2028-2032	2032-2036	2036-2040	2040-2044	Period and Cumulative
						Financial Commitment
	IS": Focus on min ploy electric vehi		(salloo uspa) 140 120 100			
	Pilot phase in downtown areas (\$20 million)	Expand to suburban areas (\$30 million)	Integrate with public transit network (\$40 million)	Enhance infrastructure resilience (\$25 million)	Evaluate and improve system efficiency (\$35 million)	160 100 100 100 100 100 100 100
	SAEMS": Impro ign, affordable fa		access for all com tations.	nmunities.		160 140 120 120 100
	Accessibility upgrades in key locations (\$15 million)	Expand service to underserved areas (\$35 million)	Implement fare subsidies for low-income users (\$30 million)	Enhance accessibility features (\$25 million)	Conduct community outreach and feedback (\$25 million).	160 140 100 80 60 40 20 2024-2028 2032 2032-2036 2036-2040 2040-2044 Investment Period (20-Year Planning Hoarizon)
			s and enhance user ation, smart infrast		cifically, deploy	Equity and Accessibility Initiative — Cumulative (no discount)
	Pilot autonomous vehicle fleet in dedicated areas or zones (\$25 million).	Expand autonomous fleet and implement AI-driven route optimization (\$40 million)	Upgrade infrastructure for smart connectivity (\$30 million)	Enhance user experience with app integration (\$20 million)	Evaluate and integrate emerging technologies (\$35 million).	Control of the second s

1 Table 3: Final List of Design Alternatives, Corresponding Implementation Plans

Objectives	Weights	"Eco"	"Equitable"	"Techno"
Traffic Flow Improvement	0.15	7 (1.05)	5 (0.75)	9 (1.35)
Environmental Footprint Minimization	0.15	8 (1.20)	6 (0.90)	7 (1.05)
Equity Enhancement	0.10	7 (0.70)	9 (0.90)	4 (0.40)
Infrastructure Integration	0.30	9 (2.10)	5 (1.50)	8 (2.70)
Technological Innovation Fostering	0.30	7 (7.75)	5 (1.50)	8 (2.40)
Total Score (Avg Weighted Score)	1.00	38 (7.75)	30 (5.55)	36 (7.60)

Table 4: Evaluation Scores (By Metrics) and the Total Weighted Scores for Each Alternative

#### **5.2 Sensitivity Analysis**

This subsection explores how the results of the synthetic participatory planning process change in response to different settings. The analysis aims to understand the impact of variations in team size, participatory methods, and the duration/effort allocated to different phases of the process on the planning outcomes.

### 5.2.1 Impact on Stakeholder Profiles

We examine the frequency of different stakeholder profiles generated in the simulations. To analyze the synthetic stakeholder profiles generated across multiple simulations, we employ a time with bar charts for different parameter settings, where we visualize the frequency of each stakeholder type. This provides a clear view of which profiles are most commonly generated and how they are distributed across simulations. Figure 4 shows the distribution of a stakeholder type to appear at least once from 150 simulations for each parameter setting.

With the increase of the number of stakeholders, generated synthetic stakeholders that are fall in the same categories start to increase, though the specifics start to increase. For example, one simulation might generates a resident's association leader, a senior citizen representative, and youth representative, all of whom fall into community representatives. The LLM also starts generating different types of urban planners and engineers. For example, the LLM starts generating different types of planners that focus on land zoning, public parks, transportation, etc. We also notice that with the increase from 1 to 10 stakeholders, the coverage of stakeholders (at least by one stakeholder) start to quickly increase, while from 10 to 20, most additional stakeholder fall into existing categories (i.e., there are more likely to have more than one stakeholder that in one category). This results show that explicitly requesting the LLM to generate more can avoid the agent directly assumes that the key decision-maker is a city or urban planner. 

Statisheddar Frequency							
Stakeholder -	1 5 10 15		20	Example Profile			
City Planner	89%	100%	100%	100%	100%	An experienced urban planner specializing in transportation infrastructure, with a focus on sustainable and efficient mobility solutions.	
Transport Engineer	5%	90%	100%	100%	100%	A professional with expertise in the design and implementation of advanced transportation systems, including automated and electric vehicles.	
Policy Maker	2%	60%	100%	100%	100%	A government official responsible for developing and enacting policies that support the integration of SAEMS into the city's transportation network.	
Environmental Advocate or specialist	1%	30%	100%	100%	100%	A representative from a non-profit organization dedicated to reducing carbon emissions and promoting environmentally friendly transportation options.	
Community Representative	1%	40%	100%	100%	100%	A respected member of a local community group, representing the interests and concerns of residents who will be directly impacted by the SAEMS.	
Technology Entrepreneur or Innovator	0%	0%	91%	100%	100%	The founder of a startup company specializing in autonomous vehicle technology or electric mobility	
Academic Researcher	0%	20%	90%	100%	100%	An academic or scientist conducting research on the impacts of shared automated electric mobility systems on urban environments.	
Local Business Owner or Representative (e.g., Resturant, Tourism/Hotel, Real Estate)	0%	30%	88%	100%	100%	Represents the interests of local businesses, focusing on how SAEMS can support economic growth and accessibility. Interested in how SAEMS can impact local commerce, potentially increasing foot traffic but also raising concerns about congestion and parking.	
Public Transit Authority Representative	0%	40%	84%	95%	95%	An official from Montreal's public transportation agency, focused on integrating SAEMS with existing transit networks.	
Public Safety Official or Expert	0%	10%	35%	94%	98%	Concentrates on the safety implications of SAEMS, including emergency response, accident prevention, and security measures.	
Transport User	0%	10%	29%	51%	89%	A regular commuter who relies on public transportation. He is interested in how SAEMS can improve his daily commute and provide more flexible travel options. Juan is concerned about the affordability and reliability of SAEMS compared to traditional public transit.	
Accessibility Advocate	0%	20%	26%	45%	89%	A disability rights activist working to ensure that SAEMS are accessible to all, including people with disabilities and seniors. Nadia emphasizes the importance of universal design and user-friendly interfaces.	
Public Health Expert or official	0%	0%	21%	56%	73%	Examines the health implications of SAEMS, including air quality, noise pollution, and active transportation options.	
Social equity Advcoate	0%	20%	19%	45%	85%	A representative from a social justice organization. SEA focuses on ensuring that SAEMS are accessible and affordable to all segments of the population, particularly marginalized communities, and that the planning process is inclusive and participatory.	
Mobility Service Provider	0%	10%	11%	35%	44%	The CEO of a company offering shared mobility services, such as car-sharing or ride-hailing, that will be complemented by SAEMS.	
Investor	0%	0%	9%	10%	52%	A financial stakeholder interested in funding innovative transportation projects, particularly those involving automation and electrification.	
Technology Expert	0%	10%	8%	12%	35%	Specializes in autonomous vehicle technology and AI systems. Provides insights into the technical feasibility and innovation potential of SAEMS.	
Traffic Management Specialist	0%	10%	3%	9%	19%	With expertise or experience in managing urban traffic flows and parking, this avatar is concerned with how SAEMS will impact congestion and traffic patterns. They work on developing strategies to optimize traffic management and reduce travel times.	

Figure 4. Histogram showing the frequency of different stakeholder profiles generated across simulations.

# 5.2.2 Impact on Objectives and Performance Metrics.

The influence of varying team sizes (denoted as S) and the number of Delphi rounds (denoted as R) on the articulation of objectives and performance metrics, including the assignment of decision weights, is critically evaluated through comparative analysis across multiple simulation scenarios. Simulations incorporating different numbers of stakeholder avatars are conducted to discern the effects of larger team compositions. While more extensive teams tend to offer a wider array of perspectives, they also introduce increased complexity in interactions and potentially protract the decision-making process. To systematically analyze these dynamics, the objectives identified across simulations are categorized into ten distinct groups, as detailed in Table 5. Additionally, Figure 5 presents a summary of the average decision weights assigned in each configuration along with their standard deviations, reflecting the inherent stochasticity of the simulation outcomes.

#### Table 5

Acronym	Objectives	Generated Performance Metric Examples
ENRM	Environmental Impact and Sustainability	CO2 emissions reduction, energy efficiency
EFFIC	Congestion Reduction and Mobility Efficiency	Average Travel Time, Traffic Flow Improvement, vehicle kilometers traveled
SAFTY	Safety Enhancement, Regulatory Compliance	Number of accidents, comfort and perceived safety
ACCESS	Accessibility Improvement	Coverage Area of SAEMS, service availability, number of hospitals and libraries in 15 min buffer
PubTrans	Integration with public transit and other public services	Increase in transit coverage, multimodal transit usage, transit connectivity
Econ	Economic Viability	Cost-effectiveness, return on investment, employment stimulation
Pub-Adopt	Maximize public support and acceptance, market penetration	Public positive perception or acceptance rate. Potential user adoption rate, market share, user rating
R&R	Technology and infrastructure integration and reliability, cost effectiveness, Security, Resilience	System uptime, passenger feedback, tech innovation rate. Resilience to natural disasters, potential frequency and severity of cyberattacks, emergency response time
Equity	Equity and Inclusivity	Service Accessibility for disadvantaged groups, fair pricing, affordability
Infra Use	Efficient energy and infrastructure utilization	Existing facility and equipment utilization. Including promotion of urban green space, even charging station usage

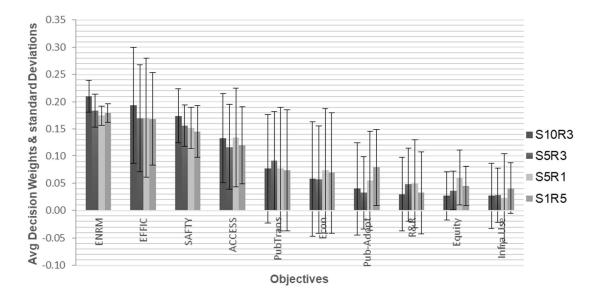


Figure 5. Decision weights for each category of objective and for each of the four parameter settings (team size and Delphi number of rounds).

As evidenced across various scenarios, the objectives concerning environmental and sustainability impact, congestion, safety, and accessibility consistently received higher decision weights. Interestingly, as the team size increases, the distribution of weights becomes more even, suggesting a broader consensus among a larger group of stakeholders. However, the impact of increasing the number of Delphi rounds appears nonlinear. Transitioning from one to three stakeholders tends to produce more specific objectives and lower variation in decision weights, possibly indicating the LLM's capacity for simulating a consensus-building effect. Conversely, expanding the team from three to five stakeholders does not yield significant changes, suggesting diminishing sensitivity to additional Delphi rounds. Larger groups may also require more rounds to achieve consensus, highlighting a potential efficiency trade-off.

Moreover, analysis of the 'negative' boundary conditions reveals that when decision weights are low, they tend to be highly skewed. Specifically, certain alternatives are seldom selected (thus, often receiving zero weight); however, when these alternatives are chosen, their weights typically range from 0.10 to 0.20. This pattern underscores the importance of framing and participatory methods in replicating results for validation and mitigating common biases in participatory decision-making.

Further analysis suggests that increasing the number of Delphi rounds beyond three yields minimal impact on consensus quality. Both small groups with fewer rounds and larger groups with more rounds tend to lead to more evenly distributed weights, posing an interesting question for real-world applicability. The exploration of a more diverse range of participatory methods—transitioning from structured approaches like the Delphi method to more free-form discussions—could provide insightful contrasts. Different methods likely influence the level of consensus, depth of discussion, and creativity of the solutions generated, shaping the dynamics of the planning process in distinct ways."

#### 5.2.3 Impact on Design Alternatives and the Evaluation

This subsection conducts a sensitivity analysis to evaluate the impact of team size, the duration of free-style ideation sessions, and budget constraints on the identification of issues and development of alternatives within the synthetic participatory process. We hypothesize that

longer durations might allow for more in-depth discussions, while shorter sessions could necessitate more efficient and focused deliberations. Our results help assess the robustness of baseline scenario outcomes and identify potential areas for optimization. Settings that consistently yield better alignment with planning objectives might be favored in future simulations. We explore the diversity of design alternatives conceived by synthetic teams and their alignment with the identified objectives and performance metrics. The analysis focuses on several common design alternatives generated during the planning process, as summarized in Table 6. The frequency and distribution of these alternatives across simulations highlight trends and preferences among synthetic teams. For instance, a frequent selection of a particular alternative might indicate a strong emphasis on optimizing certain aspects like travel efficiency.

	Alternative	Description
1	Advanced/multimodal mobility network	Fully integrate SAEMS with public transit, bikesharing, offering seamless multimodal trip planning and fare integration.
2	Integrated MaaS platform	developing an integrated Mobility as a Service (MaaS) platform that offers a seamless and personalized mobility experience for users, integrating various modes of transportation including SAEMS.
3	Urban mobility hub	focuses on creating urban mobility hubs that serve as centralized locations for various modes of transportation, including SAEMS, public transit, cycling, and walking. These hubs are designed to improve connectivity and accessibility while reducing the reliance on private vehicles with sufficient charging (and discharging) capabilities
4	Automated shuttles	A network of automated shuttles providing first-mile/last-mile connectivity.
5	Basic System Upgrade	Implement a basic SAEMS with limited coverage and vehicle fleet size.
6	Sustainable Urban Mobility	Integrated SAEMS with green spaces and urban planning to create a more sustainable and livable city environment.
7	Smart transport infrastructure	Focuses on upgrading the city's road infrastructure with smart sensors and communication technologies to improve traffic management and enhance the efficiency of SAEMS. Use of AI
8	Urban Air Mobility System	Implement a network of autonomous aerial vehicles for passenger and cargo transport, reducing ground congestion and improving accessibility.

Table 6. Common design alternatives generated during the planning process

Each design alternative undergoes evaluation based on its alignment with established objectives and performance metrics. For example, an alternative might score highly on environmental impacts due to the integration of electric transit systems, while another might be favored for enhancing accessibility.

The variability in the evaluation results is analyzed through the distribution and scores for each performance metric. A radar chart is utilized to visualize the variability in priorities among synthetic teams across simulations (Figure 6). This method allows us to identify common trends or outliers in planning outcomes.

Smaller teams tend to favor alternatives that align closely with the expertise of urban planners and engineers, while larger teams (15 members or more) do not exhibit significant changes in preference, suggesting a saturation point in the influence of team size on decision-making. We

select the most representative cases for analysis instead of averaging, to avoid obscuring tradeoffs inherent in the planning process. It is evident that budget constraint is an important factor. As shown in the case of "S10-R3-D90-B150," the trade-off effect among different objectives are clearly lessened than the trade offs in other settings that have

This comprehensive analysis of the evaluation scores provides insights into the strengths and weaknesses of each design alternative, guiding the refinement of urban mobility strategies for Montreal.

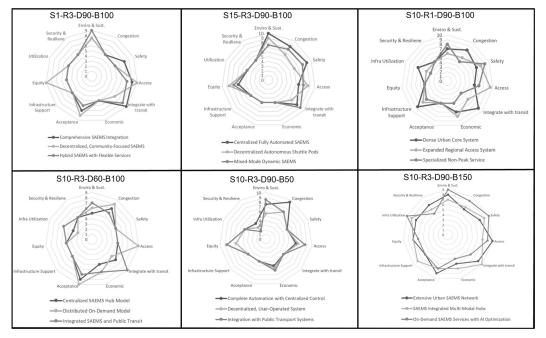


Figure 6. Radar chart comparison among the representative alternatives generated from six different settings.

# 6. Discussion

The results from the participatory modeling process for Montreal's SAEMS underscore the potential for significant improvements in urban mobility, environmental sustainability, and social inclusivity. This discussion section reflects on the implications of these findings, the challenges encountered during the modeling and simulation process, comparison with existing literature on Montreal's opinion elicitation and participatory planning effort, and the broader relevance of this study to urban mobility planning and policy.

# **6.1 Implications of Findings**

The application of the synthetic participatory approach using LLM-enabled digital avatars significantly enhances the inclusivity and efficiency of the urban mobility planning process. By simulating a diverse range of stakeholder inputs, this approach ensures that multiple perspectives are considered, reducing the risk of overlooking critical aspects of urban mobility. This method also streamlines the decision-making process, allowing for quicker iterations and adaptations to new information.

The findings suggest that varying team sizes and Delphi round numbers can influence the diversity and quality of planning outcomes. Smaller teams tend to produce more focused and efficient deliberations, which could be advantageous in early stages of planning when quick

decisions are needed. Larger teams, however, provide broader perspectives, beneficial for comprehensive strategic planning where diverse inputs are crucial.

The synthetic participatory approach presents a cost-effective alternative to traditional methods by reducing the logistical and financial burdens associated with organizing physical meetings and managing stakeholder engagement over long periods. This aspect is particularly relevant for cities with limited resources but high aspirations for improving urban mobility.

# 6.2 Technical Challenges and Clarifications

One of the primary challenges encountered in the participatory modeling process is ensuring that digital avatars accurately and comprehensively represent real-world stakeholders. While the avatars are effective in simulating a range of perspectives, they may not fully capture the breadth of real-world experiences and concerns. Ongoing efforts to enhance the realism and depth of these representations are essential, as is continuous validation with empirical data to ensure that the avatars remain relevant and accurate over time.

Balancing the complexity of the models with the need for actionable insights presents a significant challenge. Overly complex models risk becoming impractical for decision-makers, as they can obfuscate clear paths to action with excessive detail. Conversely, overly simplified models may fail to capture essential dynamics of the system, potentially leading to suboptimal decisions. Finding the right balance to maintain both model utility and manageability is critical.

Integrating the outputs of simulations into a cohesive analytical framework can be challenging. Each simulation might generate varying design alternatives, and grouping similar alternatives for statistical analysis often requires manual intervention. Additionally, synthesizing qualitative insights from various rounds into a unified analysis presents further complications. Strategies to automate these processes and enhance the analytical capabilities of the simulation software are needed.

The introduction of digital avatars and synthetic participatory processes raises complex issues in their estimation, calibration, and validation. Developing robust methods for accurately simulating and adjusting these avatars to reflect evolving stakeholder views is crucial. Although this paper recognizes these challenges, detailed solutions and methodologies are subjects for future research. The case study utilizes a single LLM for simulating the cases. The use of multiple Large LLMs simulate multi-stakeholder decision-making might introduce significant computational demands, and one might still needs one more LLM to coordinate the interactions. However, comparing single-agent versus multi-agent configurations might reveals interesting differences in performance and feasibility. Launching multiple LLM instances to simulate individual agents and facilitating inter-agent communication can be computationally intensive but may offer more comprehensive insights by mimicking more dynamic and realistic interactions among stakeholders. I acknowledge the need for further clarification on the optimal use of single versus multi-agent approaches in synthetic participatory processes.

## 6.3 Relationship with Existing Literature on Participatory Planning in Montreal

The proposed synthetic participatory planning approach for SAEMS has the promise to be further developed on methods and findings from the existing literature on (public and expert) opinion elicitation and participatory planning in Montreal. The literature reveals a growing interest in understanding public preferences and involving diverse stakeholders in the transportation planning process, which aligns with the objectives of our proposed method.

Various studies such as (Damant-Sirois & El-Geneidy, 2015; Dent et al., 2021; Mildenberger et al., 2016; Thouez et al., 2007; Zapolskytė et al., 2022)highlight the importance of capturing public opinions and preferences to inform transportation policies and infrastructure projects.

Our synthetic participatory approach, by integrating digital avatars representing diverse stakeholders, offers a novel way to incorporate a broad spectrum of opinions and preferences in the planning process. This inclusivity is crucial for addressing complex issues like climate change and urban mobility, where public support and acceptance are essential for successful implementation.

The literature on participatory planning in Montreal, including works by (Boisjoly & Yengoh, 2017b; Gauthier, 2005; Kold-Taylor & de Guerre, 2020) emphasizes the need for inclusive and participatory processes to develop sustainable and equitable transportation solutions. Our synthetic participatory method aligns with this emphasis by enabling a virtual participatory process that can complement traditional public consultation methods. This approach can potentially overcome some of the limitations identified in the literature, such as the narrow contribution of local communities in the planning process and the challenges of integrating diverse perspectives.

By leveraging LLMs and digital avatars, our method advances the paradigm of participatory planning in several ways. First, it allows for more dynamic and iterative engagement with stakeholders, enabling the exploration of a wider range of scenarios and alternatives. Second, it provides a cost-efficient way to improve the inclusivity and interpretability of multi-objective transportation planning, addressing the call for more flexible and innovative policy responses highlighted in the literature (Lesteven & Godillon, 2020). Finally, our method contributes to the ongoing discussion on how to effectively integrate public opinions and participatory approaches into transportation planning, offering a new avenue for enhancing the sustainability and resilience of urban transportation systems.

### 6.4 Future Research and Broader Implications

Future studies should consider exploring the potential correlations between specific stakeholder profiles and the objectives and design alternatives identified in the planning process. For instance, if a strong correlation exists between 'Traffic Congestion' and the profile of 'Transportation Engineer', this would imply that transportation engineers are frequently generated in simulations where traffic congestion is a key issue. Conversely, a weak or negative correlation might indicate a lesser association of transportation engineers with traffic congestion problems. Such analyses could help in understanding how different stakeholder profiles influence the prioritization of various urban mobility challenges. However, the interaction among stakeholders and their influence on planning outcomes may not always be straightforward or additive, posing challenges in correlation analysis. Detailed investigation into these complex, nonlinear relationships is necessary to refine the synthetic participatory planning process, ensuring the most relevant perspectives are included in decision-making.

The synthetic participatory approach introduces the possibility for digital-real hybrid interactions, which can significantly enhance the learning and adaptation processes within urban planning. This method allows for adjustments in procedural details and can even reset or rewind deliberations, providing a dynamic platform for testing various scenarios and strategies. Future research could explore how these capabilities could be exploited to streamline the planning process, merging traditionally sequential phases into parallel activities. This could potentially accelerate the overall planning cycle, from public opinion elicitation to plan development and feedback gathering.

With advancements in multimodal LLMs, there is a promising avenue for incorporating experiential learning into the synthetic participatory process. Future applications could include showing pictures and videos of infrastructure and urban environments to digital avatars, enhancing their understanding and responsiveness to real-world contexts. This multimodal

interaction could further improve the realism and effectiveness of the synthetic deliberations, providing a richer, more immersive planning experience.

An intriguing aspect for further investigation is the impact of varying personalities and backgrounds of the digital avatars on the planning outcomes. Understanding how these characteristics influence the deliberation dynamics and decision-making processes could provide deeper insights into human-machine collaboration. Future research could explore how different configurations of avatar personalities and backgrounds affect the robustness and creativity of urban mobility solutions.

Another critical area of research is the examination of the nonlinear dynamics in stakeholder interactions within the synthetic participatory framework. The specific prompts and configurations of LLMs used in simulations may significantly influence these dynamics. Detailed studies on how these factors interact and affect the decision-making process could lead to more sophisticated and nuanced models, better suited to handle the complexities of urban mobility planning.

By addressing these areas, future research can significantly advance our understanding of the synthetic participatory process and its application to urban mobility planning. These efforts will not only enhance the methodology but also broaden its applicability and effectiveness in addressing the multifaceted challenges of urban environments.

# 7. Conclusion

This paper has introduced a novel synthetic participatory approach to urban mobility planning, utilizing LLMs to generate digital avatars representing diverse stakeholder groups. The case study centered on Montreal's hypothetical planning of future SAEMS as demonstrated the potential of this method to revolutionize traditional participatory planning processes by enhancing efficiency, inclusivity, and adaptability. The findings indicate that the synthetic participatory approach facilitates a more comprehensive integration of stakeholder perspectives, leading to robust and diverse urban mobility solutions. By employing digital avatars, the method overcomes many of the logistical and financial barriers associated with traditional stakeholder engagement. Moreover, the flexibility to simulate various stakeholder interactions and scenarios allows for a more thorough exploration of potential outcomes and strategies, ensuring that urban mobility plans are both resilient and forward-thinking.

The study contributes to the field of urban planning and transportation systems engineering by illustrating how AI can be synergistically combined with participatory models to enhance the decision-making process. The use of AI not only augments the capacity to process and integrate large volumes of unstructured (mostly text) data but also enables the simulation of complex stakeholder dynamics that would be difficult to manage in real-world settings. This approach is particularly beneficial for cities like Montreal, where urban mobility challenges are compounded by diverse population needs and environmental considerations. The implications of this research extend to policy development and urban planning practice. By providing a clearer understanding of how different stakeholder inputs affect mobility outcomes, policymakers can make more informed decisions that align with broader social, economic, and environmental goals. Furthermore, the methodology outlined in this paper offers a replicable and scalable model that other cities can adapt to their specific contexts, promoting a more systematic and interpretable approach to urban mobility planning.

Despite its strengths, the synthetic participatory approach faces challenges, including the accuracy and authenticity of stakeholder representation through digital avatars, and the complexity of managing advanced AI systems. Future research should focus on refining these models to enhance their realism and applicability. Additionally, longitudinal studies are

needed to assess the long-term impacts of decisions facilitated by this AI-augmented participatory process.

While challenges remain, the synthetic participatory planning process represents a significant advancement in how cities can approach urban mobility planning. It offers a promising pathway toward creating more sustainable, efficient, and inclusive urban environments. As technological capabilities continue to evolve, so too will the opportunities to further enhance this approach.

#### References

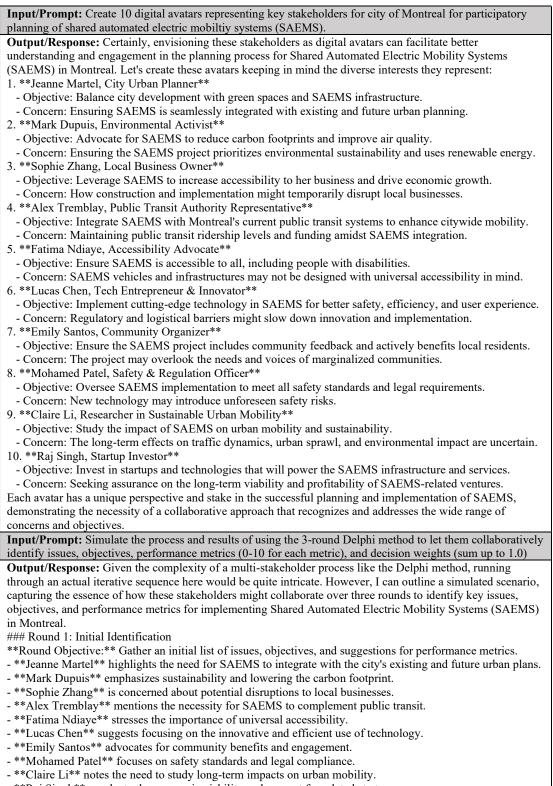
- Acheampong, R. A., Legacy, C., Kingston, R., & Stone, J. (2023). Imagining urban mobility futures in the era of autonomous vehicles—insights from participatory visioning and multi-criteria appraisal in the UK and Australia. *Transport Policy*, 136, 193–208. https://doi.org/10.1016/j.tranpol.2023.03.020
- Azin, B., Yang, X. (Terry), Marković, N., & Liu, M. (2021). Infrastructure enabled and electrified automation: Charging facility planning for cleaner smart mobility. *Transportation Research Part D: Transport and Environment*, 101, 103079. https://doi.org/10.1016/j.trd.2021.103079
- Becu, N., Neef, A., Schreinemachers, P., & Sangkapitux, C. (2008). Participatory computer simulation to support collective decision-making: Potential and limits of stakeholder involvement. *Land Use Policy*, 25(4), 498– 509. https://doi.org/10.1016/j.landusepol.2007.11.002
- Beiderbeck, D., Frevel, N., von der Gracht, H. A., Schmidt, S. L., & Schweitzer, V. M. (2021). Preparing, conducting, and analyzing Delphi surveys: Cross-disciplinary practices, new directions, and advancements. *MethodsX*, 8, 101401. https://doi.org/10.1016/j.mex.2021.101401
- Boisjoly, G., & Yengoh, G. T. (2017a). Opening the door to social equity: local and participatory approaches to transportation planning in Montreal. *European Transport Research Review*, 9(3), 43. https://doi.org/10.1007/s12544-017-0258-4
- Boisjoly, G., & Yengoh, G. T. (2017b). Opening the door to social equity: local and participatory approaches to transportation planning in Montreal. *European Transport Research Review*, 9(3), 43. https://doi.org/10.1007/s12544-017-0258-4
- Campisi, T., Akgün, N., Ticali, D., & Tesoriere, G. (2020). Exploring Public Opinion on Personal Mobility Vehicle Use: A Case Study in Palermo, Italy. *Sustainability*, 12(13), 5460. https://doi.org/10.3390/su12135460
- Chen, Y., & Liu, Y. (2023). Integrated Optimization of Planning and Operations for Shared Autonomous Electric Vehicle Systems. *Transportation Science*, *57*(1), 106–134. https://doi.org/10.1287/trsc.2022.1156
- Damant-Sirois, G., & El-Geneidy, A. M. (2015). Who cycles more? Determining cycling frequency through a segmentation approach in Montreal, Canada. *Transportation Research Part A: Policy and Practice*, 77, 113–125. https://doi.org/10.1016/j.tra.2015.03.028
- Dean, M. D., Gurumurthy, K. M., de Souza, F., Auld, J., & Kockelman, K. M. (2022). Synergies between repositioning and charging strategies for shared autonomous electric vehicle fleets. *Transportation Research Part D: Transport and Environment*, 108, 103314. https://doi.org/10.1016/j.trd.2022.103314
- Dent, N., Hawa, L., DeWeese, J., Wasfi, R., Kestens, Y., & El-Geneidy, A. (2021). Market-Segmentation Study of Future and Potential Users of the New *Réseau Express Métropolitain* Light Rail in Montreal, Canada. *Transportation Research Record: Journal of the Transportation Research Board*, 2675(10), 1043–1054. https://doi.org/10.1177/03611981211014528
- Fouracre, P. R., Sohail, M., & Cavill, S. (2006). A Participatory Approach to Urban Transport Planning in Developing Countries. *Transportation Planning and Technology*, 29(4), 313–330. https://doi.org/10.1080/03081060600905665
- Gall, T., Vallet, F., Douzou, S., & Yannou, B. (2021). RE-DEFINING THE SYSTEM BOUNDARIES OF HUMAN-CENTRED DESIGN. Proceedings of the Design Society, 1, 2521–2530. https://doi.org/10.1017/pds.2021.513
- Gauthier, M. (2005). La planification des transports et le développement durable à Montréal : quelles procédures de débat public pour quelles solutions intégrées ? *Flux*, *n*° 60-61(2), 50–63. https://doi.org/10.3917/flux.060.0050
- Ghaffarzadegan, N., Majumdar, A., Williams, R., & Hosseinichimeh, N. (2024). Generative agent-based modeling: an introduction and tutorial. System Dynamics Review, 40(1). https://doi.org/10.1002/sdr.1761
- Gomes Correia, M., & Ferreira, A. (2023). Road Asset Management and the Vehicles of the Future: An Overview, Opportunities, and Challenges. *International Journal of Intelligent Transportation Systems Research*, *21*(3), 376–393. https://doi.org/10.1007/s13177-023-00366-0
- Gosling, J. P. (2018). SHELF: The Sheffield Elicitation Framework (pp. 61–93). https://doi.org/10.1007/978-3-319-65052-4\_4
- Huang, X., Tian, M., Tan, W., Sun, Y., Pan, X., Tang, H., & Ding, Z. (2022). Joint Charging Infrastructure and Autonomous Fleet Planning Considering Distributed Renewable Resources. *IEEE Transactions on Industry Applications*, 58(6), 6920–6930. https://doi.org/10.1109/TIA.2022.3202878
- Javed, A. R., Shahzad, F., Rehman, S. ur, Zikria, Y. Bin, Razzak, I., Jalil, Z., & Xu, G. (2022). Future smart cities: requirements, emerging technologies, applications, challenges, and future aspects. *Cities*, 129, 103794. https://doi.org/10.1016/j.cities.2022.103794

- Kezar, A., & Maxey, D. (2016). The Delphi technique: an untapped approach of participatory research. *International Journal of Social Research Methodology*, 19(2), 143–160. https://doi.org/10.1080/13645579.2014.936737
- Kold-Taylor, L., & de Guerre, D. W. (2020). From Cars to Bicycles: an Ecosystem View of Montreal Traffic as a Wicked Problem. Systemic Practice and Action Research, 33(1), 55–75. https://doi.org/10.1007/s11213-019-09514-8
- Lesteven, G., & Godillon, S. (2020). Fuelling the controversy on Uber's arrival: A comparative media analysis of Paris and Montreal. *Cities*, *106*, 102864. https://doi.org/10.1016/j.cities.2020.102864
- Melander, L. (2018). Scenario development in transport studies: Methodological considerations and reflections on delphi studies. *Futures*, 96, 68–78. https://doi.org/10.1016/j.futures.2017.11.007
- Merfeld, K., Wilhelms, M.-P., Henkel, S., & Kreutzer, K. (2019). Carsharing with shared autonomous vehicles: Uncovering drivers, barriers and future developments – A four-stage Delphi study. *Technological Forecasting and Social Change*, 144, 66–81. https://doi.org/10.1016/j.techfore.2019.03.012
- Miao, H., Jia, H., Li, J., & Qiu, T. Z. (2019). Autonomous connected electric vehicle (ACEV)-based car-sharing system modeling and optimal planning: A unified two-stage multi-objective optimization methodology. *Energy*, 169, 797–818. https://doi.org/10.1016/j.energy.2018.12.066
- Mildenberger, M., Howe, P., Lachapelle, E., Stokes, L., Marlon, J., & Gravelle, T. (2016). The Distribution of Climate Change Public Opinion in Canada. *PLOS ONE*, *11*(8), e0159774. https://doi.org/10.1371/journal.pone.0159774
- Nalmpantis, D., Roukouni, A., Genitsaris, E., Stamelou, A., & Naniopoulos, A. (2019). Evaluation of innovative ideas for Public Transport proposed by citizens using Multi-Criteria Decision Analysis (MCDA). *European Transport Research Review*, 11(1), 22. https://doi.org/10.1186/s12544-019-0356-6
- Park, J. S., O'Brien, J., Cai, C. J., Morris, M. R., Liang, P., & Bernstein, M. S. (2023). Generative Agents: Interactive Simulacra of Human Behavior. *Proceedings of the 36th Annual ACM Symposium on User Interface Software and Technology*, 1–22. https://doi.org/10.1145/3586183.3606763
- Paudel, D., & Das, T. K. (2023). Infrastructure planning for ride-hailing services using shared autonomous electric vehicles. *International Journal of Sustainable Transportation*, 17(10), 1139–1154. https://doi.org/10.1080/15568318.2022.2155892
- Reisenbichler, M., Reutterer, T., Schweidel, D. A., & Dan, D. (2022). Frontiers: Supporting Content Marketing with Natural Language Generation. *Marketing Science*, 41(3), 441–452. https://doi.org/10.1287/mksc.2022.1354
- Schmalz, U., Spinler, S., & Ringbeck, J. (2021). Lessons Learned from a Two-Round Delphi-based Scenario Study. *MethodsX*, 8, 101179. https://doi.org/10.1016/j.mex.2020.101179
- Schröder, P., Vergragt, P., Brown, H. S., Dendler, L., Gorenflo, N., Matus, K., Quist, J., Rupprecht, C. D. D., Tukker, A., & Wennersten, R. (2019). Advancing sustainable consumption and production in cities -A transdisciplinary research and stakeholder engagement framework to address consumption-based emissions and impacts. *Journal of Cleaner Production*, 213, 114–125. https://doi.org/10.1016/j.jclepro.2018.12.050
- Shanahan, M., McDonell, K., & Reynolds, L. (2023). Role play with large language models. *Nature*, *623*(7987), 493–498. https://doi.org/10.1038/s41586-023-06647-8
- Sheppard, C. J. R., Bauer, G. S., Gerke, B. F., Greenblatt, J. B., Jenn, A. T., & Gopal, A. R. (2019). Joint Optimization Scheme for the Planning and Operations of Shared Autonomous Electric Vehicle Fleets Serving Mobility on Demand. *Transportation Research Record: Journal of the Transportation Research Board*, 2673(6), 579–597. https://doi.org/10.1177/0361198119838270
- Tatum, K., Cekic, T., Landwehr, A., Noennig, J., Knieling, J., & Schroeter, B. (2020). Co-creation of Local Mobility Solutions: Lessons from the Mobility Lab in Hamburg-Altona (pp. 16–27). https://doi.org/10.1007/978-3-030-38028-1 2
- Thouez, J.-P., André, P., & Bussière, Y. (2007). Does a sustainable development concept bring a change in transport planning? The case of the implementation of three major infrastructures in Montreal. Sustainable Development and Planning III, 835–842. https://doi.org/10.2495/SDP070792
- Vosooghi, R., Puchinger, J., Bischoff, J., Jankovic, M., & Vouillon, A. (2020). Shared autonomous electric vehicle service performance: Assessing the impact of charging infrastructure. *Transportation Research Part D: Transport and Environment*, 81, 102283. https://doi.org/10.1016/j.trd.2020.102283
- Wang, L., Ma, C., Feng, X., Zhang, Z., Yang, H., Zhang, J., Chen, Z., Tang, J., Chen, X., Lin, Y., Zhao, W. X., Wei, Z., & Wen, J. (2024). A survey on large language model based autonomous agents. *Frontiers of Computer Science*, 18(6), 186345. https://doi.org/10.1007/s11704-024-40231-1

- Wang, S., & Noe, R. A. (2010). Knowledge sharing: A review and directions for future research. *Human Resource Management Review*, 20(2), 115–131. https://doi.org/10.1016/j.hrmr.2009.10.001
- Wang, Z., Yu, J. (Gabe), Chen, A., & Fu, X. (2024). Subsidy policies towards zero-emission bus fleets: A systematic technical-economic analysis. *Transport Policy*, 150, 1–13. https://doi.org/10.1016/j.tranpol.2024.02.022
- Wang, Z., Yu, J., Li, G., Zhuge, C., & Chen, A. (2023). Time for hydrogen buses? Dynamic analysis of the Hong Kong bus market. *Transportation Research Part D: Transport and Environment*, 115, 103602. https://doi.org/10.1016/j.trd.2022.103602
- Yin, Y. H., Nee, A. Y. C., Ong, S. K., Zhu, J. Y., Gu, P. H., & Chen, L. J. (2015). Automating design with intelligent human-machine integration. *CIRP Annals*, 64(2), 655–677. https://doi.org/10.1016/j.cirp.2015.05.008
- Yu, J., & Chen, A. (2021). Differentiating and modeling the installation and the usage of autonomous vehicle technologies: A system dynamics approach for policy impact studies. *Transportation Research Part C: Emerging Technologies*, 127. https://doi.org/10.1016/j.trc.2021.103089
- Yu, J. G., Selby, B., Vlahos, N., Yadav, V., & Lemp, J. (2021). A feature-oriented vehicle trajectory data processing scheme for data mining: A case study for Statewide truck parking behaviors. *Transportation Research Interdisciplinary Perspectives*, 11. https://doi.org/10.1016/j.trip.2021.100401
- Yu, J., & Hyland, M. F. (2023). Coordinated flow model for strategic planning of autonomous mobility-ondemand systems. *Transportmetrica A: Transport Science*, 1–39. https://doi.org/10.1080/23249935.2023.2253474
- Zapolskytė, S., Trépanier, M., Burinskienė, M., & Survilė, O. (2022). Smart Urban Mobility System Evaluation Model Adaptation to Vilnius, Montreal and Weimar Cities. *Sustainability*, 14(2), 715. https://doi.org/10.3390/su14020715
  - Zhang, C., Kim, J., Jeon, J., Xing, J., Ahn, C., Tang, P., & Cai, H. (2022). Toward Integrated Human-Machine Intelligence for Civil Engineering: An Interdisciplinary Perspective. *Computing in Civil Engineering 2021*, 279–286. https://doi.org/10.1061/9780784483893.035

# **Appendix A: Prompt and Scenario Specifications**

Input and outputs in an example scenario in Section 5.



- \*\*Raj Singh\*\* speaks to the economic viability and support for related startups.

\*\*Summary of Round 1:\*\* Integration with urban planning, sustainability, accessibility, community engagement, safety, and innovation were mentioned as key issues.

### Round 2: Refinement and Structuring

\*\*Round Objective:\*\* Refine the list of issues, form structured objectives, and suggest detailed performance metrics with initial weights.

Feedback and ideas from Round 1 are anonymized and shared. Stakeholders are asked to prioritize them and suggest metrics and weights.

- \*\*Integration with urban planning\*\* becomes an objective, with a performance metric on planning process alignment (0-10 scale), suggested weight: 0.15.

- \*\*Sustainability\*\* focuses on carbon footprint reduction, metric on annual emissions decrease, weight: 0.20.

- \*\*Accessibility\*\* is crystallized into a metric evaluating user accessibility ratings, weight: 0.15.

- \*\*Community engagement\*\* is measured by community feedback scores, weight: 0.10.

- \*\*Safety\*\* translates into reportable incidents, with fewer incidents scoring higher, weight: 0.10.

- \*\*Innovation\*\* is gauged by the number of new technologies adopted, weight: 0.05.

- \*\*Support for startups\*\* is measured by startup success rates in the sector, weight: 0.05.

- \*\*Public transit complement\*\* is evaluated by public transport ridership changes, weight: 0.10.

- \*\*Economic viability\*\* is assessed by ROI and economic impact studies, weight: 0.10.

\*\*Summary of Round 2:\*\* A refined set of objectives and initial performance metrics are agreed upon, with tentative weights suggesting a hierarchy of priorities.

### Round 3: Finalization and Consensus

\*\*Round Objective:\*\* Finalize the decision weights and adjust performance metrics based on group feedback. The feedback from Round 2 is compiled and shared for a final round of refinements. Stakeholders are asked to confirm or adjust the weights and metrics.

- Small adjustments are made to weights based on collective feedback, emphasizing sustainability and accessibility more strongly.

- A consensus is reached on all metrics and their weights, with slight increases for sustainability (0.25) and accessibility (0.20) to reflect their crucial importance.

- The importance of innovation and startup success is combined into an "Innovation and economic impact" metric, increased slightly to 0.15.

\*\*Final Results:\*\*

1. \*\*Integration with Urban Planning:\*\* 0.15

2. \*\*Sustainability (Carbon Footprint Reduction):\*\* 0.25

3. \*\*Accessibility (User Accessibility Ratings):\*\* 0.20

4. \*\*Community Engagement (Feedback Scores):\*\* 0.05

5. \*\*Safety (Reportable Incidents):\*\* 0.10

6. \*\*Innovation and Economic Impact:\*\* 0.15

7. \*\*Public Transit Complement (Ridership Changes):\*\* 0.10

\*\*Conclusion:\*\*

Stakeholders collaboratively identified and prioritized objectives for the SAEMS project in Montreal, highlighting the importance of sustainability and accessibility as the leading concerns. Performance metrics

have been determined for evaluating these objectives, with decision weights reflecting the collective priorities of this diverse group. This exercise exemplifies a detailed participatory planning process, allowing for a balanced approach to developing shared automated electric mobility systems.

**Input/Prompt:** Simulate a 60 min free-style brainstorming session to generate 3 SAEMS alternatives and the corresponding 20-year implementation plans.

Output/Response: Simulated 60-Minute Free-Style Brainstorming Session on SAEMS Alternatives

\*\*Objective:\*\* Develop three innovative SAEMS alternatives with respective 20-year implementation plans for the city of Montreal.

### Opening (5 minutes)

- \*\*Facilitator:\*\* Opens the session with a short introduction to the agenda and encourages creativity and openmindedness.

### Idea Generation Phase (15 minutes)

Participants throw out ideas rapidly, building off one another's suggestions without criticism. Ideas range from fully automated transit networks to hybrid human-electric vehicle interfaces.

### Discussion and Refinement Phase (25 minutes)

The group discusses the feasibility, potential impacts, and integration of ideas, condensing them into three distinct alternatives. Considerations include technology, infrastructure, societal impacts, and regulatory requirements.

### Development of 20-Year Implementation Plans (10 minutes)

For each alternative, the group outlines a phased implementation plan considering initial development, pilot testing, scaling, and full city-wide deployment.

### Wrap-Up (5 minutes)

- \*\*Facilitator:\*\* Summarizes the session's outcomes and discusses next steps for feasibility studies and community consultation.

----

### Alternative 1: Comprehensive Automated Transit Network (CATN)

- \*\*Description:\*\* A city-wide network of fully automated electric vehicles (buses, shuttles, and personal pods), integrated with existing transit infrastructure.

- \*\*Year 1-5:\*\* Feasibility study, regulatory adjustments, pilot in a controlled environment.

- \*\*Year 6-10:\*\* Expand pilot to a larger area, develop infrastructure (charging stations, dedicated lanes), initiate public engagement campaigns.

- \*\*Year 11-15:\*\* Begin phased city-wide implementation, continuous monitoring and system adjustments based on data analysis and feedback.

- \*\*Year 16-20:\*\* Full implementation, expansion to suburbs, integration with neighboring cities' transport systems for seamless regional mobility.

### Alternative 2: Dynamic Mobility Hubs (DMH)

- \*\*Description:\*\* Strategically placed mobility hubs across the city offering a mix of SAEMS vehicles, bikesharing, and public transit links, enhanced with smart technology for dynamic routing and scheduling.

- \*\*Year 1-5:\*\* Identify strategic locations, pilot the first few hubs, partner with tech companies for system development.

- \*\*Year 6-10:\*\* Analyze pilot outcomes, begin large-scale deployment of additional hubs, integrate with local businesses and services.

- \*\*Year 11-15:\*\* Evaluate system efficiency, make necessary adjustments, expand the network based on urban development trends.

- \*\*Year 16-20:\*\* Full maturity of DMHs, focus on sustainability improvements, explore innovative transportation technologies to incorporate into the hubs.

### Alternative 3: Green Corridor Network (GCN)

 - \*\*Description:\*\* Creation of "green corridors" in the city, prioritizing pedestrian traffic, cycling, and ecofriendly automated shuttles, linking major points of interest and reducing urban congestion and pollution.
 - \*\*Year 1-5:\*\* Urban planning adjustments, select initial corridors, community consultation.

- \*\*Year 6-10:\*\* Implement the first green corridors with pedestrian zones, bike lanes, and automated shuttle service, focus on environmental impact assessments.

- \*\*Year 11-15:\*\* Scale up based on success and feedback, add more corridors, enhance connectivity between them, introduce more green spaces.

- \*\*Year 16-20:\*\* Full integration into city's landscape, continuous improvement in shuttle technology for efficiency, focus on maintaining the ecological health of urban spaces.

\*\*Conclusion:\*\* The brainstorming session yielded three distinct SAEMS alternatives focusing on comprehensive transit solutions, modular mobility integration, and environmental sustainability. Each alternative comes with a pragmatic 20-year phased implementation plan, offering flexible frameworks adaptable to technological advancements and urban development needs.

**Input/Prompt:** Evaluate the three alternatives using the previously identified performance metrics -- make best guess about values about the variables and probabilities collaboratively. Compare the final scores and recommend the best alternative.

**Output/Response:** To evaluate the three SAEMS alternatives proposed for Montreal—Comprehensive Automated Transit Network (CATN), Dynamic Mobility Hubs (DMH), and Green Corridor Network (GCN)— we will apply the performance metrics and decision weights detailed before. For simplicity, each metric will be rated on a scale of 0-10, and these scores will be multiplied by the previously identified decision weights. \*\*Recap of Decision Weights:\*\*

1. Integration with Urban Planning: 0.15

2. Sustainability (Carbon Footprint Reduction): 0.25

3. Accessibility (User Accessibility Ratings): 0.20

4. Community Engagement (Feedback Scores): 0.05

5. Safety (Reportable Incidents): 0.10

6. Innovation and Economic Impact: 0.15

7. Public Transit Complement (Ridership Changes): 0.10

Given the theoretical nature of this evaluation, the following scores are hypothetical estimates intended to simulate a probable outcome based on the described plans.

### Estimated Scores:

#### 1. Comprehensive Automated Transit Network (CATN)

1. Integration with Urban Planning: 9 (1.35)

2. Sustainability: 8 (2.00)

3. Accessibility: 8 (1.60)

4. Community Engagement: 6 (0.30)

5. Safety: 7 (0.70)

6. Innovation and Economic Impact: 9 (1.35) 7. Public Transit Complement: 9 (0.90) \*\*Total Weighted Score:\*\* 8.20 #### 2. Dynamic Mobility Hubs (DMH) 1. Integration with Urban Planning: 8 (1.20) 2. Sustainability: 7 (1.75) 3. Accessibility: 9 (1.80) 4. Community Engagement: 8 (0.40) 5. Safety: 8 (0.80) 6. Innovation and Economic Impact: 8 (1.20) 7. Public Transit Complement: 8 (0.80) \*\*Total Weighted Score:\*\* 7.95 #### 3. Green Corridor Network (GCN) 1. Integration with Urban Planning: 7 (1.05) 2. Sustainability: 9 (2.25) 3. Accessibility: 7 (1.40) 4. Community Engagement: 9 (0.45) 5. Safety: 6 (0.60) 6. Innovation and Economic Impact: 7 (1.05) 7. Public Transit Complement: 7 (0.70) \*\*Total Weighted Score:\*\* 7.50 ### Analysis and Recommendation: Based on the provided metrics and estimated scores, the \*\*Comprehensive Automated Transit Network (CATN)\*\* emerges as the most favorable option with a total weighted score of 8.20. This alternative scores particularly high in integration with urban planning, innovation, and its complementary nature to public transit, factors that are critical to the successful and sustainable implementation of SAEMS. Although the \*\*Dynamic Mobility Hubs (DMH)\*\* and \*\*Green Corridor Network (GCN)\*\* present compelling benefits in areas such as sustainability, accessibility, and community engagement, they fall slightly behind CATN in comprehensive fit, innovation, and public transit synergy. \*\*Recommendation:\*\* The Comprehensive Automated Transit Network (CATN) is recommended for Montreal's SAEMS initiative. Its high scores across most metrics, especially in areas prioritized by stakeholders (integration, innovation, sustainability, and public transit complement), make it the most promising alternative for meeting the city's future mobility needs. Continued stakeholder engagement and detailed feasibility studies will be essential in refining and implementing this ambitious plan.