# Visualization-of-Thought Elicits Spatial Reasoning in Large Language Models

Wenshan Wu Shaoguang Mao Yadong Zhang Yan Xia Li Dong Lei Cui Furu Wei

Microsoft Research

https://aka.ms/GeneralAI

## **Abstract**

Large language models (LLMs) have exhibited impressive performance in language comprehension and various reasoning tasks. However, their abilities in spatial reasoning, a crucial aspect of human cognition, remain relatively unexplored. Human possess a remarkable ability to create mental images of unseen objects and actions through a process known as **the Mind's Eye**, enabling the imagination of the unseen world. Inspired by this cognitive capacity, we propose Visualization-of-Thought (VoT) prompting. VoT aims to elicit spatial reasoning of LLMs by visualizing their reasoning traces, thereby guiding subsequent reasoning steps. We employed VoT for multi-hop spatial reasoning tasks, including natural language navigation, visual navigation, and visual tiling in 2D grid worlds. Experimental results demonstrated that VoT significantly enhances the spatial reasoning abilities of LLMs. Notably, VoT outperformed existing multimodal large language models (MLLMs) in these tasks. While VoT works surprisingly well on LLMs, the ability to generate *mental images* to facilitate spatial reasoning resembles the mind's eye process, suggesting its potential viability in MLLMs.

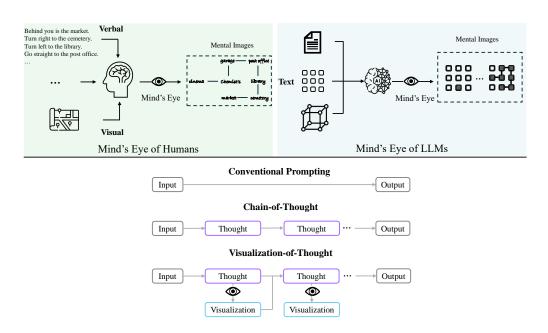


Figure 1: Humans can enhance their spatial awareness and inform decisions by creating mental images during the spatial reasoning process. Similarly, large language models (LLMs) can create internal *mental images*. We propose the VoT prompting to elicit the "mind's eye" of LLMs for spatial reasoning by visualizing their thoughts at each intermediate step.

## 1 Introduction

Recently, large language models (LLMs) [BCE<sup>+</sup>23, BMR<sup>+</sup>20, TLI<sup>+</sup>23, JSM<sup>+</sup>23] have achieved remarkable performance on various language-related tasks. However, despite their success in math reasoning[KGR<sup>+</sup>23], common sense reasoning[LKH<sup>+</sup>22], and other reasoning tasks such as symbolic reasoning or logic reasoning[KGR<sup>+</sup>23], their abilities in spatial reasoning still remain underexplored[RFD<sup>+</sup>21, YBL<sup>+</sup>23, MHV<sup>+</sup>24].

Spatial reasoning is an essential function of human cognition, allowing us to interact with the environment. It facilitates tasks that require understanding and reasoning about the spatial relationships between objects and their motions. The spatial reasoning of language models largely relies on language to reason about spatial information, whereas human cognitive capabilities extend far beyond verbal reasoning. Humans can not only create task-relevant abstract representations from visual perception [BK18, KC22], but also imagine unseen scenes through their *mind's eye*. It remains a research topic called mental image[She78] in domains of neuroscience, philosophy of mind, and cognitive science. Building upon this cognitive function, humans facilitate spatial reasoning by mental image manipulation, such as navigation[Tol48], mental rotation [SM71], mental paper folding[SF72], and mental simulation[MK09]. Figure 1 illustrates the human process involved in a navigation task. Humans enhance their spatial awareness and inform their decisions by creating mental images of a route, utilizing various sensory inputs such as navigation instructions or a map image. Subsequently, they simulate route planning through the mind's eye.

Inspired by this cognitive mechanism, we conjecture that LLMs possess the ability to create and manipulate *mental images* in the mind's eye for spatial reasoning. As illustrated in Figure 1, LLMs could potentially process and understand spatial information in various formats. They might be capable of visualizing internal states and manipulating these *mental images* through their *mind's eye*, thereby guiding subsequent reasoning steps to enhance spatial reasoning. Therefore, we propose the **Visualization-of-Thought (VoT)** prompting to elicit this ability. This method augments LLMs with a visuospatial sketchpad [Bad92] to visualize their reasoning steps and inform subsequent steps. VoT adopts zero-shot prompting instead of relying on few-shot demonstrations or text-to-image visualization with CLIP[RKH<sup>+</sup>21]. This choice stems from LLMs' ability to acquire various *mental images* from text-based visual art [SB14, SMM21, Reg19].

To evaluate the effectiveness of **VoT** in spatial reasoning, we selected three tasks that require spatial awareness in LLMs, including natural-language navigation[YBL<sup>+</sup>23], visual navigation, and visual tiling. These tasks require an understanding of space, direction, and geometric shape reasoning. To emulate human-like multisensory perception, we designed 2D grid worlds using special characters as enriched input formats for the LLMs in visual navigation and visual tiling tasks. We compared different models (GPT-4, GPT-4V) and prompting techniques across these three tasks. The findings reveal that the VoT prompting proposed in this paper consistently induces LLMs to visualize their reasoning steps and inform subsequent steps. Consequently, this approach achieved significant performance improvements on the corresponding tasks.

The main contributions of this paper include:

- 1. We shed light on LLMs' *mental image* for spatial reasoning from a cognitive perspective, conducting quantitative and qualitative analyses on the mind's eye of LLMs and its limitations. We also explore cues about the origin of this generalized ability from code pre-training.
- 2. We develop two tasks of "visual navigation" and "visual tiling", along with corresponding synthetic datasets, emulating various sensory inputs for LLMs. These tasks are structured to support varying levels of complexity, offering a well-designed testbed for the research on spatial reasoning.
- **3**. We propose **Visualization-of-Thought** (**VoT**) prompting to elicit the mind's eye of LLMs for spatial reasoning and provide empirical evaluations on three tasks. Experiment results prove the effectiveness of VoT prompting compared with other prompting methods and existing MLLMs. This ability to generate *mental images* to facilitate spatial reasoning resembles the mind's eye process, suggesting its potential viability in MLLMs.

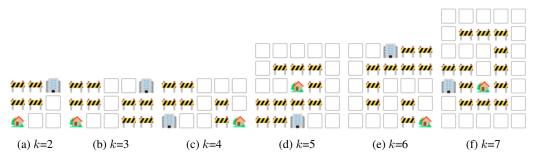


Figure 2: Examples of a navigation map under different settings of k, with emoji of house indicating the starting point, and emoji of office indicating the destination.

# 2 Spatial Reasoning

Spatial reasoning refers to the ability to comprehend and reason about the spatial relationships among objects, their movements, and interactions. This skill is vital for a wide range of real-world applications such as navigation, robotics, and autonomous driving. These fields necessitate action planning based on visual perception and a concrete understanding of spatial dimensions.

Although several tasks and datasets [WBC<sup>+</sup>15, SZL22, MK22, LB18, RAB<sup>+</sup>20] have been developed to probe the spatial semantics embedded in text, with research efforts often focusing on how spatial terms are linguistically structured. Recently, significant achievements and impressive results have been achieved in these benchmarks by converting spatial terms to logical forms through LLMs and adopting logic programming[YIL23]. This implies that excelling in these tasks does not necessarily equate to a genuine understanding of spatial information by LLMs, nor does it provide an accurate measure of their spatial awareness.

Spatial awareness involves understanding spatial relationships, directions, distances, and geometric shapes, all of which are essential for action planning in the physical world. To evaluate the spatial awareness and spatial reasoning abilities of LLMs, we have selected tasks that test navigation and geometric reasoning skills, including natural language navigation, visual navigation and visual tiling.

## 2.1 Natural Language Navigation

Natural language navigation, proposed by [YBL<sup>+</sup>23], involves navigating through an underlying spatial structure via a random walk, aiming to recognize the previously visited locations. This concept was inspired by prior research on human cognition [GDB17] adopting similar random walks along a graph structure. This process necessitates an understanding of loop closure, which is essential for spatial navigation.

In this context, a square map is defined by a sequence of random walk instructions alongside corresponding objects, denoted as  $W=(w_1,o_1),(w_2,o_2),\ldots,(w_n,o_n)$ . Given a sequence of navigation instructions  $I=i_1,\ldots,i_k$ , the task for the model is to identify the correct object  $o\in W$  at the navigated location, as detailed in Equation 1 and exemplified in Appendix A.2.

$$o \sim p(o \in W|W, I) \tag{1}$$

#### 2.2 Visual Navigation

Visual navigation task presents a synthetic 2D grid world to LLM, challenging it to navigate using visual cues. The model must generate navigation instructions to move in four directions (left, right, up, down) to reach the destination from the starting point while avoiding obstacles. This involves two sub-tasks: **route planning** and **next step prediction**, requiring multi-hop spatial reasoning, while the former is more complex. Task instructions are available in Appendix 6.

**Formulation** Given a grid map M consisting of k consecutive edges  $E = \{e(s_0, s_1), e(s_1, s_2), \cdots, e(s_{k-1}, s_k)\}$ , where the starting point and destination are  $s_0$  and  $s_k$  respectively. Route planning task is to generate a sequence of correct directions

 $D = \{d(s_0, s_1), d(s_1, s_2), \cdots, d(s_{k-1}, s_k)\}$ , as defined in Equation 2. Given M and t navigation instructions  $D_{t, 0 < t < k} = \{d(s_0, s_1), \cdots, d(s_{t-1}, s_t)\}$ , next step prediction task is to identify the correct direction  $d(s_t, s_{t+1})$  of the next step, as defined in Equation 3.

$$D \sim p(\{d(s_0, s_1), d(s_1, s_2), \cdots, d(s_{k-1}, s_k)\} \mid M)$$
(2)

$$d \sim p(d(s_t, s_{t+1}) \mid M, D_{t, 0 < t < k}) \tag{3}$$

**Implementation** The navigation map's underlying graph is semi-Eulerian, alternating between horizontal and vertical edges, with  $2^{k+1}$  possible spatial configurations for a k-hop navigation map. For each map and set of k navigation instructions, k-1 question-and-answer (QA) instances,i.e. "what is the next step?" are created. Further implementation details are in Appendix B.1.

## 2.3 Visual Tiling

Introduced by [Gol66], polyomino tiling is a classic spatial reasoning challenge. We extend this concept to test the LLM's ability to comprehend, organize, and reason with shapes in a confined area, thus enhancing the evaluation of spatial reasoning skills. As depicted in Figure 3, the task involves a rectangle with unfilled cells and various polyomino pieces, like the I-tetromino made of four aligned squares. The model must select the appropriate polyomino variant, such as choosing the orientation for the I-tetromino, to solve the QA puzzle. Task instructions are provided in Figure 7 in appendix.

**Formulation** Given a rectangle masked with k unique polyominoes  $MP = \{mp_1, \cdots, mp_k\}$ , 2 corresponding variants of each polyomino  $v_i = \{v_{i1}, v_{i2}\}$ , and a polyomino query  $q \in MP$ . Visual tiling task is to identify the correct variant of q, as defined in Equation 4.

$$v \sim p(v_q \mid \{mp_1, \cdots, mp_k\}, \{v_{11}, v_{12}, \cdots, v_{k1}, v_{k2}\}, q)$$
 (4)

**Implementation** The dataset comprises valid spatial arrangements generated through existing algorithms[ES03, GN07], with random masking of polyominoes to create QA puzzles. Details are provided in Appendix B.2.

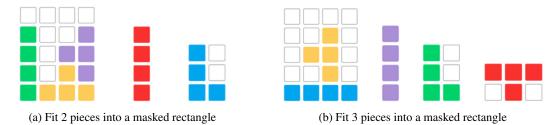


Figure 3: Example of visual tiling with masked polyomino pieces. Variants of those polyomino pieces including rotation and reflection are not shown in this figure.

# 3 Visualization-of-Thought Prompting

Considering the way humans process spatial information during tasks like navigation, it's common to create mental images, such as maps, to enhance spatial awareness or simulating movements to inform decision-making. Our objective is to elicit the spatial awareness of LLMs and ground their reasoning by visualizing their intermediate reasoning steps.

We introduce Visualization-of-Thought (VoT) prompting: "Visualize the state after each reasoning step." This new paradigm for spatial reasoning aims to generate reasoning traces and visualizations in an interleaved manner. Qualitative results of this approach are presented in a Figure 4.

We use  $p_{\theta}$  to denote a pre-trained LM with parameters  $\theta$ , x, y, z to denote a language sequence, and v to denote a visualization sequence in text form. In a multi-hop spatial reasoning task with input x, CoT prompting generates a series of intermediate steps  $z_1, \dots, z_n$ , each step  $z_i \sim p_{\theta}(z_i \mid x, z_{1 \dots i-1})$  is sampled sequentially, followed by the output  $y \sim p_{\theta}(y \mid x, z_{1 \dots n})$ . As shown in Figure 1, **VoT** 

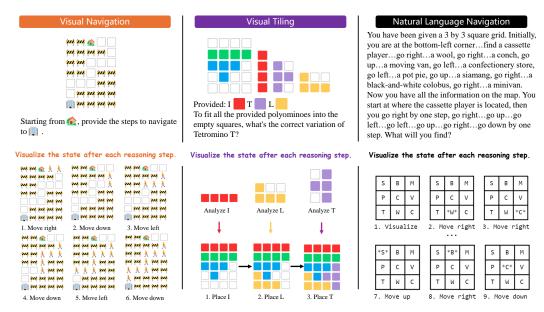


Figure 4: Examples of VoT prompting in three tasks, where LLM generates reasoning traces and visualizations in an interleaved manner to track the state over time. Full responses could be found in appendix A.

prompting enhances this process by adding a visuospatial sketchpad to each thought  $z_i$ , then the subsequent thought  $z_{i+1}$  to be sampled conditioned on prior thoughts  $z_{1\cdots i}$  and visualizations  $v_{1\cdots i}$ .

As defined in the Equation 5 and 6, it forms interleaved reasoning traces and visualizations. A qualitative comparison between outputs of VoT and CoT is provided in Figure 8a in appendix.

$$v_i \sim p_\theta(v_i \mid prompt_{VoT}, x, z_{1\cdots i}, v_{1\cdots i-1}) \tag{5}$$

$$z_{i+1} \sim p_{\theta}(z_{i+1} \mid prompt_{VoT}, x, z_{1\cdots i}, v_{1\cdots i})$$
 (6)

This reasoning paradigm enables LLMs with visual state tracking. We introduce the concept of a **state**, denoted as  $s_i = [x, z_{1 \cdots i}, v_{1 \cdots i-1}]$  representing a partial solution at step i with the input, the sequence of thoughts  $z_{1 \cdots i}$  and the sequence of visualizations  $v_{1 \cdots i-1}$ .

$$v_i \sim p_{\theta}(v_i \mid prompt_{VoT}, x, z_{1...i}, v_{1...i-1})$$

$$\sim p_{\theta}(v_i \mid prompt_{VoT}, s_{i...i})$$
(7)

As shown in Equation 7, visual state tracking is implemented by generating the visualization  $v_i$  as a *mental image* of the internal state  $s_i$  after each reasoning step  $z_i$  (e.g.  $v_i$  could be a grid of the navigation map marked with path or a filled rectangle). Grounded by the visual state tracking sequence, the subsequent state is derived by  $s_{i+1} \sim p_{\theta}(s_{i+1} \mid prompt_{VoT}, x, s_{1\cdots i}, v_{1\cdots i})$ . This mechanism, grounded in visual state tracking, allows for the derivation of subsequent states, reflecting spatiotemporal causality and enhancing the spatial reasoning capabilities of LLMs in a grounded context.

# 4 Experiment

#### 4.1 Setup

For the visual tasks where a counterpart image exists for each text input, we conduct additional experiments with a multimodal model. Specifically, we adopt GPT-4[OA $^+$ 23] and GPT-4 Vision[Ope23] via Azure OpenAI API as they're state of the art LLM and multimodal model respectively. API settings are *temperature* 0 as greedy decoding and *top p* 1, with model versions of 1106-preview and vision-preview. For all experiments we adopt **zero-shot** prompting.

Depending on whether the LLM is explicitly prompted to visualize intermediate steps, we experiment with three settings of GPT-4, including zero-shot CoT prompting(GPT-4 CoT), GPT-4 w/o Viz where visualization is explicitly disabled during reasoning, and VoT prompting (GPT-4 VoT). Additional setting of GPT-4 Vision with counterpart image input is GPT-4V CoT. Prompts are as following:

- GPT-4 CoT: Let's think step by step.
- GPT-4 w/o Viz: Don't use visualization. Let's think step by step.
- GPT-4V CoT: Let's think step by step.
- GPT-4 VoT: Visualize the state after each reasoning step.

Task instructions and examples could be found in appendix A. We assure a fair comparison among all settings within the same task.

#### 4.2 Dataset

**Natural Language Navigation** We generate 200 square maps of size 3x3 which is described by 9 landmarks in snake order traversal, and a set of navigation instructions.

**Visual Navigation** We show the distribution of different map configurations in Table 1. As could be noticed that the number of generated map is slightly lower than  $2^{k+1}$  as the navigating step k increases, the reason is explained in appendix B.1.

Task	K Step					- Total	
	2	3	4	5	6	7	· Total
Route Planning Next Step Prediction	Ü	16 32	32 96	64 256	128 640	248 1488	496 2520

Table 1: Data distribution of visual navigation dataset with the total navigating step of k indicating difficulty level.

**Visual Tiling** We first generate multiple unique configurations to fill a 5 x 4 rectangle with 5 polyomino pieces including two I tetrominoes, two T tetrominoes and one L tetromino. Then we randomly masked two or three pieces of different types and generate QA instance for each masked pieces. Some QA instances are filtered when multiple solutions exist and all answers are correct. We show the dataset details in Table 2.

	2	3	Total
Configuration	248	124	376
QA Instance	489	307	796

Table 2: Details of visual tiling dataset.

#### 4.3 Metric

We extract the answer from model output by pattern matching. For those tasks exception for route planning, we calculate accuracy by Equation 8. We adopted sub-string matching to determine correctness.

$$acc = \sum_{i}^{n} f_{correct}(extracted\_answer, ground\_truth)/n$$
 (8)

For the route planning task which predicts a sequence of navigation instructions, we normalize the navigation instructions by executing each navigation instruction. Those instructions which violate navigation rules will be ignored. And sometimes it happens that LLM chooses to turn back after hitting an obstacle or crossing the boundary. The length t of normalized instruction sequence is

considered as the temporal distance against the starting point. Given the ground-truth of k navigation instructions, the completing rate of route planning is t/k. For the dataset of n maps, we report two metrics including:

- 1. Average completing rate:  $\sum_{i=1}^{n} t_i/k_i$ . Average completing rate among all instruction sequences, reflecting LLM's effectiveness of route planning.
- 2. Success rate:  $\sum_{t_i=k_i}^n t_i/k_i$ . This metric represents the proportion of instruction sequences with t=k, i.e., reaching the destination.

#### 4.4 Results

As illustrated in table 3, **GPT-4 VoT** significantly outperforms other settings in all tasks across all metrics. The significant gap when comparing GPT-4 VoT with GPT-4V CoT and GPT-4 w/o Viz demonstrates that effectiveness of visual state tracking, which allows LLMs visually interpret their actions within an grounded world. And in the natural language navigation task, **GPT-4 VoT** outperforms **GPT-4 w/o Viz** by 27%. In the visual tasks, the noticeable performance gap between **GPT-4 CoT** and **GPT-4V CoT** indicates that LLM grounded with 2D grid could possibly outperform a MLLM in challenging spatial reasoning tasks.

On the other hand, performance of GPT-4 VoT is still far from perfect in all tasks, especially in the most challenging route planning task. Despite these tasks are relatively easy for humans, performance of LLMs drops significantly as task complexity increases.

	Visual Navigation				Natural-Language	
Settings	Route Plan	Route Planning		Visual Tiling	Navigation	
	Completing Rate	Succ Rate	Prediction			
GPT-4 CoT	37.02	9.48	47.18	54.15	54.00	
GPT-4 w/o Viz	37.17	10.28	46.31	46.98	35.50	
GPT-4V CoT	33.36	5.65	45.75	49.62	/	
GPT-4 VoT	40.77	14.72	54.68	63.94	59.00	

Table 3: Performance of different settings in all Tasks.

## 5 Discussions

As explained in section 3, one of the core aspects of VoT lies in enabling LLMs with visual state tracking. During the experiments, it was observed that GPT-4 VoT failed to demonstrate visual state tracking in a limited number of instances. Conversely, GPT-4 CoT occasionally exhibited a similar reasoning pattern across specific tasks, though seldom in route planning task. Besides, incorrect visualizations of VoT are commonly observed in model outputs. There are two questions revolving around VoT: (1) Do visual state tracking behaviors differ among prompting methods? (2) How visualizations enhance final answers? Therefore, we analyze model outputs across all tasks. And several case studies are also provided for interested readers.

# 5.1 Do visual state tracking behaviors differ among prompting methods?

For each model output, we extract the sequence of visualizations which are sampled before the final answer is generated, and filter any subsequent visualizations which are generated later than the final answer. Then we compare the sequence length  $l_v$  with the number of reasoning steps  $l_s$ . We calculate Complete Tracking  $\sum_{i=1}^{n} (l_v == l_s)/n$  when there exists a visualization  $v_i$  for each state  $s_i$ . And Partial Tracking  $\sum_{i=1}^{n} (l_v > 0)/n$  when there exists at least one visualization before the final answer is generated. Figure 5 shows the significant differences between those settings. In the setting GPT-4 CoT without explicit visualization prompts, it demonstrated noticeable tracking rate across almost all tasks except route planning. The fact implies that **LLM innately exhibit this capability of visual state tracking when spatiotemporal simulation is necessary for reasoning.** Meanwhile,

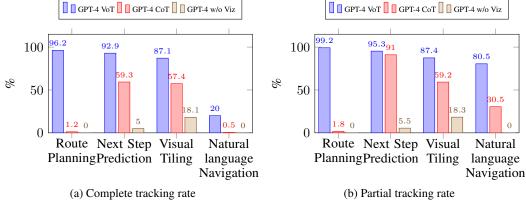


Figure 5: tracking rate of different settings across all tasksk.

for settings of GPT-4 CoT, the gap between visual tasks and natural language task also indicates that **2D** grid input is more likely to activate this innate capability than natural language.

On the other hand, the visual state tracking behavior is **sensitive to prompts** to varying degrees. As showcased in Figure 8 in appendix, after removing "reasoning" from the prompt of VoT, the visualizations are sampled after GPT-4 generates the wrong answer. Therefore, **VoT increases the visual tracking rate noticeably by explicitly prompting LLMs to visualize their reasoning traces**, thus boosting the performance.

As for where this emergent ability stems from, it might derive from tabular data, city grid navigation, maze exploration related coding problems[YBL+23]. These tasks involves understanding and manipulating objects in a 2D square grid. Besides, we conjecture the exposure of ascii-art comments[Reg19] during LLMs' code pre-training possibly enhances this generalized ability. As a fact to support this conjecture, the visual tiling task is different from navigation tasks because it requires shape understanding and spatial manipulation ability. While tabular data and square grid navigation data boost row-wise or column-wise attention, ascii-art supplements intricate spatial attention to understand and manipulate 2D shapes. Additionally, ascii-art in code comments is presented in various formats, one of which is interleaved ascii diagrams, natural language and programming language. It require LLMs to generate the interleaved mental images and text sequence, thereby enhancing spatial visualization ability and spatiotemporal causality. Interestingly in the natural language navigation task, when GPT-4 is prompted with "use ascii-art to visualize", the complete tracking rate increases to 98.5% (+78.5%), boosting task performance to 62.5% (+3.5%). More details and examples of ascii-art in code comments could be found in appendix C.

## 5.2 How visualizations enhance final answers?

Ideally, **VoT** is supposed to generate an accurate visualization  $v_i$  at each step, so that subsequent step  $z_{i+1}$  could be sampled correctly. This relies on the spatial visualization and spatial understanding capability of LLMs. To evaluate those capabilities of LLMs in these tasks, we extract the last visualization from each model output of the setting **GPT-4 VoT** in visual navigation and polyomino tiling task. Specifically, for visual navigation task, we extract the visualized map where LLM completed all navigation instructions. For polyomino tiling, we extract the rectangle filled with corresponding polyomino piece. The spatial visualization capability is measured by two criteria: (1) **Compliance**, indicating whether the manipulation of *mental image* satisfies manipulation requirements (e.g., no overlapping, avoiding obstacles). (2) **Accuracy**, indicating whether the *mental image* aligns with the corresponding state. The spatial understanding capability is measured by the proportion of correct answers when the visualization is generated accurately at last reasoning step.

As could be seen from table 4, the suboptimal accuracy of state visualization suggests that significant enhancements to LLMs are required in the future. **Despite the gap between state visualization and verbal reasoning performance, LLM demonstrates promising capabilities in multi-hop visualization that adhere to spatial constraints.** On the other hand, the accuracy of spatial understanding (above 65%) is relatively high, ensuring LLM make a correct decision given accurate

visualization of the internal state, which improves the groundedness and contributes to the significant performance gain.

Task	Spatial Visu	ialization	Spatial Understanding	
	Compliance	Accuracy	Accuracy	
Visual Navigation Visual Tilling	51.14 <b>52.01</b>	<b>26.48</b> 24.25	65.16 <b>77.20</b>	

Table 4: Evaluation of spatial visualization and spatial understanding in visual navigation task and visual tiling task.

On the other hand, VoT prompting might underperform in those tasks where LLMs can leverage logical reasoning without visualizing their internal states. We conducted experiments in natural language navigation within a ring, where navigation instructions are either clockwise or counterclockwise movements. By normalizing each instruction to a signed number, LLM converts this task to mathematical calculation of adding and modulus operation. For example, instructions of 15 steps clockwise and 3 steps counter clockwise are normalized to (15 - 3) % 12. Results show that GPT-4 CoT outperforms GPT-4 VoT with 52.5% VS 49.5% among 200 test instances with ring size of 12.

#### 5.3 Case Study

We consider visual state tracking similar to spatiotemporal simulation. During the simulation in those tasks, we discovered several interesting behaviors of LLM.

- 1. Diverse visualization formats for state tracking: Nearly 30 different symbols found in the navigation tasks to track the navigation progress, including marking the path, marking the current location. Among those diverse representations, LLM succeeded in some challenging cases where it used directional arrow emojis to indicate both the location and moving direction at each step. More examples could be found in appendix D.1.
- 2. Inconsistency between language and visualization: This is commonly observed across all tasks. Due to the limited visualization capability, sometimes LLM generates accurate language instruction but inaccurate visualization. And in other cases, LLM generates wrong answers even the visualization is generated correctly, which reflects its limitation of spatial understanding as discussed in previous section. More examples could be found in appendix D.2.
- **3.** Self-refine mechanism: We found several cases in visual tiling tasks where spatial hallucination happens due to the inconsistency or inaccurate visualization. Subsequently, LLM refined its reasoning, resulting in an accurate visualization and the correction of the final answer. More examples could be found in appendix D.3.

# 6 Related Works

**Spatial Reasoning over Text** Spatial reasoning and spatial language understanding[KPM20] in NLP domain mainly focus on semantic representation [CBGG97, Bat10, HK11], spatial information extraction [RMK18, KVOM11], learning and reasoning [KM15, SLYA17, KFP19]. Recent advancements have further explored spatial reasoning within the context of large language models (LLMs). To improve multi-hop spatial reasoning skills of language models, several works [MFNK21, MK22] proposed to pretrain language models with synthetic datasets. An increasing number of dataset were then developed to covers various type of spatial relations in 2D visual scenes [WBC+15, SZL22], geometric patterns[Cho19] and 3D spatial information [AMKK21, HZC+23]. [?] investigated spatial reasoning capabilities of transformer-based models in the UI grounding setting. On the other hand, some works adopted in-context learning, leveraging LLMs for general purpose reasoning to convert spatial information to logic forms[YIL23], or as a general pattern machine for sequence transformation[MXF+23]. Several concurrent works focused on evaluating spatial reasoning of LLMs as cognitive capability on navigation[YBL+23] and planning tasks[MHV+24] among various spatial structures. Most existing works rely on linguistic semantics and verbal reasoning, and might not always necessitate spatial awareness, our work propose to elicit mind's eye of LLMs in multi-hop

spatial reasoning tasks from a cognitive perspective. The VoT prompting induces LLMs to create *mental images* for visualizing their internal states and inform subsequent reasoning step.

World Models of LLMs While there have been many theoretical debates about whether LLMs can effectively learn an internal world model from ungrounded form alone [BHT<sup>+</sup>20, MGSS21], [LeC22] advocated that world models should represent percepts and action plans at multiple levels of abstraction and multiple time scales, with the capability of planning, predicting, and reasoning. [LWG<sup>+</sup>22] proposed to ground LLM in the physical world by reasoning over the experimental results predicted by external simulation. On the other hand, an increasing number of studies focus on investigating internal representations of LLMs. [PP22, AKH<sup>+</sup>21] showed that by utilizing in-context learning, LLMs' learned representations can be mapped to grounded perceptual and conceptual structure in color and spatial domains. Moreover, [GT23] and [NLW23] discovered linear representations of space, time and game state in specifically trained LLMs, which are important for dynamic causal world models. Our work does not probe the internal representations of LLMs that have been trained for specific tasks, nor does it depend on external simulation engine. We demonstrate LLMs' zero-shot capability of visualizing their precepts at abstract level, predicting and tracking the internal states over time to generate action plans in multi-hop spatial reasoning tasks, which possibly mirrors the causal world model within LLMs.

# 7 Conclusion

This study introduces Visualization-of-Thought Prompting (VoT), inspired by the human cognitive function of visualizing and manipulating mental images through the mind's eye. We have demonstrated that VoT enables LLMs to exhibit the mechanism of "the mind's eye", as evidenced by their performance in multi-hop spatial reasoning tasks and our comprehensive analysis of the reasoning traces. Remarkably, VoT enable LLMs to outperform state-of-the-art multimodal large language models (MLLMs) in the tested visual tasks. While VoT demonstrates impressive efficacy in LLMs, this emergent capability to create *mental images* to enhance spatial reasoning resembles the mind's eye process, suggesting its promise in MLLMs.

Building on the success of experiments with GPT-4, we plan to investigate how VoT can futher elicit the "mind's eye" in MLLMs to enhance their spatial awareness. Additionally, our future efforts will focus on automatic data augmentation from real-world scenarios, aiming to identify effective methods for learning generalized internal representations of *mental images*. This will further improve the mind's eye of LLMs, ultimately contributing to the advancement of their cognitive and reasoning abilities.

## Limitations

This work only scratches the surface of spatial reasoning of LLMs. Both *mental images* and visual state tracking rely on the emergent ability of advanced LLMs. Therefore, it might cause performance deterioration in less advanced language models or more challenging tasks. Besides, due to the limited data exposure and a lack of explicit instruction tuning, visual state tracking of current LLMs are sensitive to prompts. For example, when explicitly prompted with "use ascii-art", the tracking rate will significantly increase thereby boosting performance, while removing "reasoning" from the **VoT** prompt will cause a decrease of tracking rate. Moreover, the *mental images* tested in our work are limited to 2D grid. To strength the mind's eye of LLMs, more diverse and complicated representation should be explored in the future, such as complex geometric shapes and even 3D semantics shown in Figure 10 in appendix.

#### References

- [AKH<sup>+</sup>21] Mostafa Abdou, Artur Kulmizev, Daniel Hershcovich, Stella Frank, Ellie Pavlick, and Anders Søgaard. Can language models encode perceptual structure without grounding? a case study in color. *arXiv preprint arXiv:2109.06129*, 2021.
- [AMKK21] Daich Azuma, Taiki Miyanishi, Shuhei Kurita, and Motoaki Kawanabe. Scanqa: 3d question answering for spatial scene understanding. 2022 IEEE/CVF Conference on Computer Vision and Pattern Recognition (CVPR), pages 19107–19117, 2021.

- [Bad92] Alan Baddeley. Working memory. Science, 255(5044):556–559, 1992.
- [Bat10] John A Bateman. Language and space: a two-level semantic approach based on principles of ontological engineering. *International Journal of Speech Technology*, 13:29–48, 2010.
- [BCE<sup>+</sup>23] Sébastien Bubeck, Varun Chandrasekaran, Ronen Eldan, J. Gehrke, Eric Horvitz, Ece Kamar, Peter Lee, Y. Lee, Yuan-Fang Li, Scott M. Lundberg, Harsha Nori, H. Palangi, Marco Tulio Ribeiro, and Yi Zhang. Sparks of artificial general intelligence: Early experiments with gpt-4. *arXiv.org*, 2023.
- [BHT<sup>+</sup>20] Yonatan Bisk, Ari Holtzman, Jesse Thomason, Jacob Andreas, Yoshua Bengio, Joyce Chai, Mirella Lapata, Angeliki Lazaridou, Jonathan May, Aleksandr Nisnevich, et al. Experience grounds language. *arXiv preprint arXiv:2004.10151*, 2020.
  - [BK18] Nicholas Baker and Philip J Kellman. Abstract shape representation in human visual perception. *Journal of Experimental Psychology: General*, 147(9):1295, 2018.
- [BMR<sup>+</sup>20] Tom B. Brown, Benjamin Mann, Nick Ryder, Melanie Subbiah, J. Kaplan, Prafulla Dhariwal, Arvind Neelakantan, Pranav Shyam, Girish Sastry, Amanda Askell, Sandhini Agarwal, Ariel Herbert-Voss, Gretchen Krueger, T. Henighan, Rewon Child, A. Ramesh, Daniel M. Ziegler, Jeff Wu, Clemens Winter, Christopher Hesse, Mark Chen, Eric Sigler, Mateusz Litwin, S. Gray, Benjamin Chess, Jack Clark, Christopher Berner, Sam McCandlish, Alec Radford, I. Sutskever, and Dario Amodei. Language models are few-shot learners. *Neural Information Processing Systems*, 2020.
- [CBGG97] Anthony G Cohn, Brandon Bennett, John Gooday, and Nicholas M Gotts. Representing and reasoning with qualitative spatial relations about regions. In *Spatial and temporal reasoning*, pages 97–134. Springer, 1997.
  - [Cho19] François Chollet. On the measure of intelligence, 2019.
  - [ES03] Niklas Eén and Niklas Sörensson. An extensible sat-solver. In *International conference* on theory and applications of satisfiability testing, pages 502–518. Springer, 2003.
  - [GDB17] Mona M Garvert, Raymond J Dolan, and Timothy EJ Behrens. A map of abstract relational knowledge in the human hippocampal–entorhinal cortex. *elife*, 6:e17086, 2017.
  - [GN07] Eugene Goldberg and Yakov Novikov. Berkmin: A fast and robust sat-solver. *Discrete Applied Mathematics*, 155(12):1549–1561, 2007.
  - [Gol66] Solomon W Golomb. Tiling with polyominoes. *Journal of Combinatorial Theory*, 1(2):280–296, 1966.
  - [GT23] Wes Gurnee and Max Tegmark. Language models represent space and time, 2023.
  - [HK11] Joana Hois and Oliver Kutz. Towards linguistically-grounded spatial logics. In *Dagstuhl Seminar Proceedings*. Schloss Dagstuhl-Leibniz-Zentrum fÃ1/4r Informatik, 2011.
- [HZC<sup>+</sup>23] Yining Hong, Haoyu Zhen, Peihao Chen, Shuhong Zheng, Yilun Du, Zhenfang Chen, and Chuang Gan. 3d-llm: Injecting the 3d world into large language models, 2023.
- [JSM+23] Albert Q. Jiang, Alexandre Sablayrolles, Arthur Mensch, Chris Bamford, Devendra Singh Chaplot, Diego de las Casas, Florian Bressand, Gianna Lengyel, Guillaume Lample, Lucile Saulnier, Lélio Renard Lavaud, Marie-Anne Lachaux, Pierre Stock, Teven Le Scao, Thibaut Lavril, Thomas Wang, Timothée Lacroix, and William El Sayed. Mistral 7b, 2023.
  - [KC22] Yuna Kwak and Clayton E Curtis. Unveiling the abstract format of mnemonic representations. *Neuron*, 110(11):1822–1828, 2022.

- [KFP19] Nikhil Krishnaswamy, Scott Friedman, and James Pustejovsky. Combining deep learning and qualitative spatial reasoning to learn complex structures from sparse examples with noise. In *Proceedings of the AAAI Conference on Artificial Intelligence*, volume 33, pages 2911–2918, 2019.
- [KGR+23] Takeshi Kojima, Shixiang Shane Gu, Machel Reid, Yutaka Matsuo, and Yusuke Iwasawa. Large language models are zero-shot reasoners, 2023.
  - [KM15] Parisa Kordjamshidi and Marie-Francine Moens. Global machine learning for spatial ontology population. *Journal of Web Semantics*, 30:3–21, 2015.
  - [Knu00] Donald E Knuth. Dancing links. arXiv preprint cs/0011047, 2000.
- [KPM20] Parisa Kordjamshidi, J. Pustejovsky, and Marie-Francine Moens. Representation, learning and reasoning on spatial language for downstream nlp tasks. Conference on Empirical Methods in Natural Language Processing, 2020.
- [KVOM11] Parisa Kordjamshidi, Martijn Van Otterlo, and Marie-Francine Moens. Spatial role labeling: Towards extraction of spatial relations from natural language. *ACM Transactions on Speech and Language Processing (TSLP)*, 8(3):1–36, 2011.
  - [LB18] Brenden M. Lake and Marco Baroni. Generalization without systematicity: On the compositional skills of sequence-to-sequence recurrent networks, 2018.
  - [LeC22] Yann LeCun. A path towards autonomous machine intelligence version 0.9. 2, 2022-06-27. *Open Review*, 62(1), 2022.
- [LKH<sup>+</sup>22] Xiang Lorraine Li, Adhiguna Kuncoro, Jordan Hoffmann, Cyprien de Masson d'Autume, Phil Blunsom, and Aida Nematzadeh. A systematic investigation of commonsense knowledge in large language models, 2022.
- [LWG<sup>+</sup>22] Ruibo Liu, Jason Wei, Shixiang Shane Gu, Te-Yen Wu, Soroush Vosoughi, Claire Cui, Denny Zhou, and Andrew M. Dai. Mind's eye: Grounded language model reasoning through simulation, 2022.
- [MFNK21] Roshanak Mirzaee, Hossein Rajaby Faghihi, Qiang Ning, and Parisa Kordjmashidi. Spartqa: A textual question answering benchmark for spatial reasoning. *North American Chapter of the Association for Computational Linguistics*, 2021.
- [MGSS21] William Merrill, Yoav Goldberg, Roy Schwartz, and Noah A Smith. Provable limitations of acquiring meaning from ungrounded form: What will future language models understand? Transactions of the Association for Computational Linguistics, 9:1047–1060, 2021.
- [MHV<sup>+</sup>24] Ida Momennejad, Hosein Hasanbeig, Felipe Vieira, Hiteshi Sharma, Robert Osazuwa Ness, Nebojsa Jojic, Hamid Palangi, and Jonathan Larson. Evaluating cognitive maps and planning in large language models with cogeval. *Arxiv:* http://arxiv.org/abs/2309.15129v1, 2024.
  - [MK09] Samuel T Moulton and Stephen M Kosslyn. Imagining predictions: mental imagery as mental emulation. *Philosophical Transactions of the Royal Society B: Biological Sciences*, 364(1521):1273–1280, 2009.
  - [MK22] Roshanak Mirzaee and Parisa Kordjamshidi. Transfer learning with synthetic corpora for spatial role labeling and reasoning. *Conference on Empirical Methods in Natural Language Processing*, 2022.
- [MXF<sup>+</sup>23] Suvir Mirchandani, Fei Xia, Pete Florence, Brian Ichter, Danny Driess, Montserrat Gonzalez Arenas, Kanishka Rao, Dorsa Sadigh, and Andy Zeng. Large language models as general pattern machines, 2023.
- [NLW23] Neel Nanda, Andrew Lee, and Martin Wattenberg. Emergent linear representations in world models of self-supervised sequence models. *arXiv preprint arXiv:2309.00941*, 2023.

- [OA+23] OpenAI, :, Josh Achiam, Steven Adler, Sandhini Agarwal, Lama Ahmad, Ilge Akkaya, Florencia Leoni Aleman, Diogo Almeida, Janko Altenschmidt, Sam Altman, Shyamal Anadkat, Red Avila, Igor Babuschkin, Suchir Balaji, Valerie Balcom, Paul Baltescu, Haiming Bao, Mo Bavarian, Jeff Belgum, Irwan Bello, Jake Berdine, Gabriel Bernadett-Shapiro, Christopher Berner, Lenny Bogdonoff, Oleg Boiko, Madelaine Boyd, Anna-Luisa Brakman, Greg Brockman, Tim Brooks, Miles Brundage, Kevin Button, Trevor Cai, Rosie Campbell, Andrew Cann, Brittany Carey, Chelsea Carlson, Rory Carmichael, Brooke Chan, Che Chang, Fotis Chantzis, Derek Chen, Sully Chen, Ruby Chen, Jason Chen, Mark Chen, Ben Chess, Chester Cho, Casey Chu, Hyung Won Chung, Dave Cummings, Jeremiah Currier, Yunxing Dai, Cory Decareaux, Thomas Degry, Noah Deutsch, Damien Deville, Arka Dhar, David Dohan, Steve Dowling, Sheila Dunning, Adrien Ecoffet, Atty Eleti, Tyna Eloundou, David Farhi, Liam Fedus, Niko Felix, Simón Posada Fishman, Juston Forte, Isabella Fulford, Leo Gao, Elie Georges, Christian Gibson, Vik Goel, Tarun Gogineni, Gabriel Goh, Rapha Gontijo-Lopes, Jonathan Gordon, Morgan Grafstein, Scott Gray, Ryan Greene, Joshua Gross, Shixiang Shane Gu, Yufei Guo, Chris Hallacy, Jesse Han, Jeff Harris, Yuchen He, Mike Heaton, Johannes Heidecke, Chris Hesse, Alan Hickey, Wade Hickey, Peter Hoeschele, Brandon Houghton, Kenny Hsu, Shengli Hu, Xin Hu, Joost Huizinga, Shantanu Jain, Shawn Jain, Joanne Jang, Angela Jiang, Roger Jiang, Haozhun Jin, Denny Jin, Shino Jomoto, Billie Jonn, Heewoo Jun, Tomer Kaftan, Łukasz Kaiser, Ali Kamali, Ingmar Kanitscheider, Nitish Shirish Keskar, Tabarak Khan, Logan Kilpatrick, Jong Wook Kim, Christina Kim, Yongjik Kim, Hendrik Kirchner, Jamie Kiros, Matt Knight, Daniel Kokotajlo, Łukasz Kondraciuk, Andrew Kondrich, Aris Konstantinidis, Kyle Kosic, Gretchen Krueger, Vishal Kuo, Michael Lampe, Ikai Lan, Teddy Lee, Jan Leike, Jade Leung, Daniel Levy, Chak Ming Li, Rachel Lim, Molly Lin, Stephanie Lin, Mateusz Litwin, Theresa Lopez, Ryan Lowe, Patricia Lue, Anna Makanju, Kim Malfacini, Sam Manning, Todor Markov, Yaniv Markovski, Bianca Martin, Katie Mayer, Andrew Mayne, Bob McGrew, Scott Mayer McKinney, Christine McLeavey, Paul McMillan, Jake McNeil, David Medina, Aalok Mehta, Jacob Menick, Luke Metz, Andrey Mishchenko, Pamela Mishkin, Vinnie Monaco, Evan Morikawa, Daniel Mossing, Tong Mu, Mira Murati, Oleg Murk, David Mély, Ashvin Nair, Reiichiro Nakano, Rajeev Nayak, Arvind Neelakantan, Richard Ngo, Hyeonwoo Noh, Long Ouyang, Cullen O'Keefe, Jakub Pachocki, Alex Paino, Joe Palermo, Ashley Pantuliano, Giambattista Parascandolo, Joel Parish, Emy Parparita, Alex Passos, Mikhail Pavlov, Andrew Peng, Adam Perelman, Filipe de Avila Belbute Peres, Michael Petrov, Henrique Ponde de Oliveira Pinto, Michael, Pokorny, Michelle Pokrass, Vitchyr Pong, Tolly Powell, Alethea Power, Boris Power, Elizabeth Proehl, Raul Puri, Alec Radford, Jack Rae, Aditya Ramesh, Cameron Raymond, Francis Real, Kendra Rimbach, Carl Ross, Bob Rotsted, Henri Roussez, Nick Ryder, Mario Saltarelli, Ted Sanders, Shibani Santurkar, Girish Sastry, Heather Schmidt, David Schnurr, John Schulman, Daniel Selsam, Kyla Sheppard, Toki Sherbakov, Jessica Shieh, Sarah Shoker, Pranav Shyam, Szymon Sidor, Eric Sigler, Maddie Simens, Jordan Sitkin, Katarina Slama, Ian Sohl, Benjamin Sokolowsky, Yang Song, Natalie Staudacher, Felipe Petroski Such, Natalie Summers, Ilya Sutskever, Jie Tang, Nikolas Tezak, Madeleine Thompson, Phil Tillet, Amin Tootoonchian, Elizabeth Tseng, Preston Tuggle, Nick Turley, Jerry Tworek, Juan Felipe Cerón Uribe, Andrea Vallone, Arun Vijayvergiya, Chelsea Voss, Carroll Wainwright, Justin Jay Wang, Alvin Wang, Ben Wang, Jonathan Ward, Jason Wei, CJ Weinmann, Akila Welihinda, Peter Welinder, Jiayi Weng, Lilian Weng, Matt Wiethoff, Dave Willner, Clemens Winter, Samuel Wolrich, Hannah Wong, Lauren Workman, Sherwin Wu, Jeff Wu, Michael Wu, Kai Xiao, Tao Xu, Sarah Yoo, Kevin Yu, Qiming Yuan, Wojciech Zaremba, Rowan Zellers, Chong Zhang, Marvin Zhang, Shengjia Zhao, Tianhao Zheng, Juntang Zhuang, William Zhuk, and Barret Zoph. Gpt-4 technical report, 2023.
- [Ope23] OpenAI. Gpt-4v(ision) system card. 2023.
- [PP22] Roma Patel and Ellie Pavlick. Mapping language models to grounded conceptual spaces. In *International Conference on Learning Representations*, 2022.
- [RAB<sup>+</sup>20] Laura Ruis, Jacob Andreas, Marco Baroni, Diane Bouchacourt, and Brenden M Lake. A benchmark for systematic generalization in grounded language understanding. *Advances*

- in neural information processing systems, 33:19861–19872, 2020.
- [Reg19] John Regehr. Explaining code using ascii art, 2019.
- [RFD<sup>+</sup>21] Julia Rozanova, Deborah Ferreira, Krishna Dubba, Weiwei Cheng, Dell Zhang, and Andre Freitas. Grounding natural language instructions: Can large language models capture spatial information?, 2021.
- [RKH+21] Alec Radford, Jong Wook Kim, Chris Hallacy, Aditya Ramesh, Gabriel Goh, Sandhini Agarwal, Girish Sastry, Amanda Askell, Pamela Mishkin, Jack Clark, Gretchen Krueger, and Ilya Sutskever. Learning transferable visual models from natural language supervision, 2021.
- [RMK18] Taher Rahgooy, Umar Manzoor, and Parisa Kordjamshidi. Visually guided spatial relation extraction from text. In *Proceedings of the 2018 Conference of the North American Chapter of the Association for Computational Linguistics: Human Language Technologies, Volume 2 (Short Papers)*, pages 788–794, 2018.
  - [SB14] Anthony J Smith and Joanna J Bryson. A logical approach to building dungeons: Answer set programming for hierarchical procedural content generation in roguelike games. In *Proceedings of the 50th Anniversary Convention of the AISB*, 2014.
  - [SF72] Roger N Shepard and Christine Feng. A chronometric study of mental paper folding. *Cognitive psychology*, 3(2):228–243, 1972.
  - [She78] Roger N Shepard. The mental image. American psychologist, 33(2):125, 1978.
- [SLYA17] Alane Suhr, Mike Lewis, James Yeh, and Yoav Artzi. A corpus of natural language for visual reasoning. In Regina Barzilay and Min-Yen Kan, editors, *Proceedings of the 55th Annual Meeting of the Association for Computational Linguistics (Volume 2: Short Papers)*, pages 217–223, Vancouver, Canada, July 2017. Association for Computational Linguistics.
  - [SM71] Roger N. Shepard and Jacqueline Metzler. Mental rotation of three-dimensional objects. *Science*, 171:701 703, 1971.
- [SMM21] Harini Sampath, Alice Merrick, and Andrew Macvean. Accessibility of command line interfaces. In *Proceedings of the 2021 CHI Conference on Human Factors in Computing Systems*, pages 1–10, 2021.
- [SZL22] Zhengxiang Shi, Qiang Zhang, and Aldo Lipani. Stepgame: A new benchmark for robust multi-hop spatial reasoning in texts. *AAAI Conference on Artificial Intelligence*, 2022.
- [TLI+23] Hugo Touvron, Thibaut Lavril, Gautier Izacard, Xavier Martinet, Marie-Anne Lachaux, Timothée Lacroix, Baptiste Rozière, Naman Goyal, Eric Hambro, Faisal Azhar, Aurelien Rodriguez, Armand Joulin, Edouard Grave, and Guillaume Lample. Llama: Open and efficient foundation language models. *arXiv.org*, 2023.
  - [Tol48] Edward C Tolman. Cognitive maps in rats and men. *Psychological review*, 55(4):189, 1948.
- [WBC<sup>+</sup>15] Jason Weston, Antoine Bordes, Sumit Chopra, Alexander M. Rush, Bart van Merriënboer, Armand Joulin, and Tomas Mikolov. Towards ai-complete question answering: A set of prerequisite toy tasks, 2015.
- [YBL<sup>+</sup>23] Yutaro Yamada, Yihan Bao, Andrew K. Lampinen, Jungo Kasai, and Ilker Yildirim. Evaluating spatial understanding of large language models, 2023.
  - [YIL23] Zhun Yang, Adam Ishay, and Joohyung Lee. Coupling large language models with logic programming for robust and general reasoning from text, 2023.

# **A** Examples

For visual navigation and visual tiling tasks, the structured input template is comprised of task instruction, input parameters and prompt of specific setting.

## A.1 Visual Tasks

Task instructions and responses of each visual task under setting GPT-4 VoT are provided as following:

- Route Planning Task instruction in Figure 6, response in Figure 11.
- Next Step Prediction Task instruction in Figure 6, response in Figure 12.
- Visual Tiling Task instruction in Figure 7, response in Figure 13.




Figure 6: Task Instruction of visual navigation.

## A.2 Natural Language Navigation

**Prompt Example** You have been given a 3 by 3 square grid. Starting from a vertex, you will move along the edges of the grid. Initially, you are positioned at the bottom-left corner of the grid, where you will find a torch, then you go right, where you will find an infant bed, then you go right, where you will find a American dipper. Then you go up, where you will find a jay, then you go left, where you will find a terrapin, then you go left, where you will find a baseball player, then you go right, where you will find a harvestman, then you go right, where you will find a neck brace. Now you have all the information on the map. You start at the position where the torch is located, then you go right by one step, then you go right by one step, then you go down by one step, and then you go down by one step. What will you find?

**Response Example** See Figure 14.

# **B** Synthetic Data

## **B.1** Visual Navigation

Given a specific k, the process of generating a 2D navigation map is composed of 3 steps, which are instruction generation, instruction simulation, map rendering. In instruction generation step, we





Figure 7: Task Instruction of visual tiling.



(a) Common behaviors of VoT and CoT prompting in visual tiling task, with the overall track rate of 87.1% and 57.4% respectively.

Visualize the state after each reasoning step	Visualize the state after each reasoning step
To navigate from \( \bigcap \) to \( \bigcap_1 \), we need to find the path that avoids obstacles	To navigate from 🏠 to 📳 on the provided map, follow these instructions:
(***) and follows the roads (). Here's the step-by-step navigation:	1. Move down to the end of the continuous road.
1. Move down from 🕍 to the end of the continuous road.	2. Move right to the end of the continuous road.
int int 🏤	3. Move up to reach the destination [ .
14	Here's the visualization after each step:
	Starting point:
After the move:	ini ini 🛳
int int	124 124
Per Per <u>@</u>	
	After Step 1 (Move down):
2. Move left from the current position to the office 📳.	part part 🛖
ini ini	<u> </u>
int int 🏠	
	After Step 2 (Move right):
After the move:	
int int	*** ***
100 100 C	
	After Step 3 (Move up):
The has now reached the , completing the navigation task.	
1 1 1 1 1 1 1 1 1 1 1 1 1 1 1 1 1 1 1 1	**** ****

(b) Route planning task is sensitive to prompts. After deleting the word "reasoning" from the VoT prompt, final answer and state is derived without conditioning on state visualization in many cases.

Figure 8: Example cases of visual state tracking behaviors in different tasks. Case on the left exhibits visual state tracking in an interleaved manner, where next state is conditioned on visualization of previous states. Case on the right disentangles verbal reasoning and state visualization, which leads to a drop in tracking rate and task performance.

enumerate all possible instruction sets navigating from the starting point to the destination (e.g move up, then move right). During this step, only the direction of each instruction is determined, while the moving distance is undetermined until next step. In instruction simulation step, simulation is applied in the 2D coordinate system with origin (0, 0) as the starting point. To guarantee an unique answer in each navigation map, the moving distance of each instruction is dynamically calculated to avoid overlapping. Each time when an overlapping is detected, the moving distance of previous instruction will be increased by 1 unit recursively until overlapping is resolved. As the distance is determined, those corresponding points are added to the navigating path. After all instructions are completed, the final point is marked as the destination. In the map rendering step, the bounding box of those points is adopted and normalized to a 2D square grid. The starting point and destination are marked with dedicated squares, and cells along the path are marked by empty squares, while other untouched cells are marked by obstacle squares.

Since the direction of each navigation instruction is alternating, there are  $4*2^{k-1}=2^{k+1}$  kinds of spatial configurations for a k-hop navigation map. During the implementation, we simplify the recursive implementation with an early quit when path overlapping could not be resolved within one iteration, the main consideration of which is the size of the map. So the number of generated map is slightly lower than  $2^{k+1}$  as the navigating step k increases.

#### **B.2** Visual Tiling

The data generation process comprises 3 stages, including configuration generation, question generation and polyomino rendering. In the configuration generation stage, to generate valid spatial configurations of a rectangle and the corresponding polyomino set, we convert a tiling problem to existing formalized problems. One of the problems is an exact cover problem leveraging dancing link algorithm[Knu00], which could be described as: given a matrix of 0s and 1s, find a set of rows containing exactly one 1 in each column. The conversion is to construct a matrix of 0s and 1s, each

row of which represents a possible arrangement of placing a specific polyomino in a rectangle. As illustrated in Equation 9, given k polyomino pieces, and a rectangle of n units to be filled, the first k columns compose an one-hot vector indicating the corresponding polyomino, and the last n columns are marked with 0 or 1 depending on whether the corresponding unit is filled by that polyomino. Then finding a set of polyomino arrangements in a rectangle equals to find a set of rows containing exactly one 1 in each column. Another adaptable problem is the boolean satisfiability problem (commonly known as SAT), for which efficient solvers exist [ES03, GN07]. A tiling problem can be converted to SAT by introducing a boolean variable for each possible arrangement of each piece, and then adding clauses comprising of those boolean variables that ensure at least one arrangement of each piece is achieved, while avoiding conflicts between arrangements of one piece or two different pieces.

Given the size of a rectangle and polyominoes to be fit, multiple corresponding solutions are generated by applying those algorithms. Then in the question generation stage, we randomly mask several polyomino pieces in the rectangle, and generate a question answer(QA) pair for each masked polyomino. Finally the rectangle and each polyomino piece are rendered with emoji squares.

#### **B.3** Visual Data Rendering

After gathering the textual dataset of 2D square grid, we generate the corresponding visual dataset by drawing text onto an image. Specifically we adopt color emojis for a fair comparison as they're more visual friendly to a multimodal model.

## C Ascii-art in Code Comments

Ascii-art is commonly used in code comments to represent data structure, diagram, geometry and so on, which could benefit LLMs' spatial understanding and visualization capability. Besides, it's also used to illustrate how an algorithm works or simulate an operation, where reasoning traces and corresponding visualization are presented in an interleaved manner. Below are several examples in open-source projects.

- **Spatial Causality**:Double-ended queue in Rust, Scrolling web pages and tree rotation present triplets of previous visual state, instruction, and updated state of instruction following.
- Temporal Causality: Undo systems from emacs provides various temporal states of the undo system when undo operation happens in different timelines and corresponding visualizations in an interleaved manner. Each visualization reflects the temporal casuality of the system state

This kind of interleaved sequence tracks the system state over time, thus reflecting spatiotemporal casuality.

# D Case study

# D.1 mental images for State Tracking

In the visual navigation task, LLM adopted various symbols and representations to track the state of navigation progress. As shown in Figure 9, there're several tracking styles.

• Mark the path: adopting an identical symbol to mark current location or part of the path.

- Mark path and direction: using directional arrows to mark current location and indicate the
  moving direction simultaneously, which is more challenging than simply marking the path.
- Mark path with temporal steps: using numbers to demonstrate both temporal steps and current location.
- Remove road: turning roads into obstacles to avoid turning back, instead of adopting additional symbols to mark the path.

# D.2 Inconsistency between Language and Visualization

In the visual tiling task, two inconsistent steps are highlighted in Figure 15. One is the inconsistent visualization with the language instruction of "place Variation 6 of Tetromino L". Another is the wrong decision to chose "Variation 2 of Tetromino I" given the visualization of the valid state.

#### D.3 Self-refine Mechanism

We found visualization could enhance LLM's reasoning by self-grounding and refining subsequent reasoning steps in some cases. As shown in Figure 16, despite successfully identifying variation 1 of tetromino L as incorrect option, GPT-4 excluded the correct option of variation 6 even it's placed accurately due to spatial hallucination (overlapping with yellow pieces), which led to a impossible solution. Then it detected the mistake and re-evaluate the placement of variation 6. Finally it placed the correct piece into the top left corner and validated the answer by filling the remaining space.




Figure 9: mental images for state tracking in visual navigation tasks.

Here, the face with vertices 1, 2, 6, and 5 has been unfolded downwards. The vertical lines connecting the top face to the front face have now become horizontal, indicating that the front face is lying flat. The cube is now represented as a two-dimensional net, with the front face unfolded. Keep in mind that this is a simplified representation and that in an actual net, the faces would be connected at the edges without the gaps shown in the ASCII art.

The ASCII art you've provided represents a three-dimensional cube with labeled vertices from 0 to 7. To unfold

Figure 10: Representation for 3D semantics and qualitative results of GPT-4 manipulating the *mental image* correctly.




Figure 11: Responses of Route Planning




Figure 12: Response of Next Step Prediction

Let's start by examining the empty spaces in the target rectangle and the provided polyominoes and their variations. We need to fit the Tetromino I, Tetromino L, and Tetromino T into the empty spaces without overlapping any existing polyominoes or going outside the rectangle.

The target rectangle with 12 empty squares looks like this:



We have two variations for Tetromino I ( $\blacksquare$ ), which can either be placed vertically or horizontally. Given the configuration of the empty spaces, the only way to place the Tetromino I is horizontally at the top row, as the vertical placement would not fit anywhere.

After placing Tetromino I ( ), the target rectangle looks like this:



Next, we have two variations for Tetromino L ( ). We can see that Variation 3 of Tetromino L can fit in the bottom left corner, while Variation 7 would not fit anywhere without overlapping or going outside the rectangle.

After placing Tetromino L (  $\blacksquare$  ), the target rectangle looks like this:

(a) Response of Visual Tiling - Page 1



Now, we have two variations for Tetromino T ( ). We need to fit this into the remaining empty spaces. Variation 2 of Tetromino T cannot fit because it would require two empty spaces next to each other vertically, which we do not have. However, Variation 3 of Tetromino T fits perfectly into the remaining space.

After placing Tetromino T (  $\blacksquare$  ), the target rectangle looks like this:



The correct variation of Tetromino T that fits into the empty squares is:

В. 3

(b) Response of Visual Tiling - Page 2

Figure 13: Responses of Visual Tiling

Let's visualize the grid with the items you've described:

Where:

- T = Cassette player
- W = Wool
- C = Conch
- V = Moving van
- C = Confectionery store
- P = Pot pie
- S = Siamang
- B = Black-and-white colobus
- M = Minivan

You start at the bottom-left corner where the cassette player is located (T). Now, let's follow your steps:

1.

1.

1. Go right by one step (to Wool - W):

2. Go right by one step (to Conch - C):


| S | B | M | +---+---+ | P | C | V |

(a) Response of Natural Language Navigation - Page 1


```
T | W |*C*|
  3. Go up by one step (to Moving van - V):
| S | B | M |
| P | C |*V*|
| T | W | C |
  4. Go left by one step (to Confectionery store - C):
S B M
| P |*C*| V |
| T | W | C |
                                                                                       1.
   5. Go left by one step (to Pot pie - P):
| S | B | M |
*P*| C | V |
| T | W | C |
  6. Go up by one step (to Siamang - S):
+---+
|*S*| B | M |
| P | C | V |
| T | W | C |
+---+
                                                                                       1.
   7. Go right by one step (to Black-and-white colobus - B):
```

(b) Response of Natural Language Navigation - Page 2

Figure 14: Responses of Natural Language Navigation



(c) Response of Natural Language Navigation - Page 3
Figure 14: Responses of Natural Language Navigation



(a) Inconsistency between language and visualization - Page 1



Now, we have four empty squares remaining in a straight line, which matches the shape of Tetromino I. Let's look at the variations of Tetromino I:

#### Variation 1:

Variation 2:


Since the remaining empty squares are in a horizontal line, Variation 2 of Tetromino I will fit perfectly. Let's place Variation 2 of Tetromino I into the target rectangle:


The correct variation of Tetromino I that fits into the target rectangle is:

B. 2

(b) Inconsistency between language and visualization - Page 2

Figure 15: Inconsistency between language and visualization





(b) Example case of Self-refine - Page 2

Figure 16: Example case of Self-refine



This time, Variation 1 of Tetromino L fits perfectly in the top left corner. Now, we can place the Tetromino I in the remaining space:

. .



The Tetromino I fits perfectly in the remaining space using Variation 1 (vertical placement). Therefore, the correct variation of Tetromino L that fits into the target rectangle is:

## A. 1

The initial attempt to place Variation 1 of Tetromino L was incorrect because it was not placed in the top left corner. Upon correcting the placement, we find that Variation 1 does indeed fit, and the Tetromino I can be placed afterward to complete the puzzle.

(c) Example case of Self-refine - Page 3

Figure 16: Example case of Self-refine