# Real-time 3D semantic occupancy prediction for autonomous vehicles using memory-efficient sparse convolution

Samuel Sze and Lars Kunze<sup>1</sup>

Abstract-In autonomous vehicles, understanding the surrounding 3D environment of the ego vehicle in real-time is essential. A compact way to represent scenes while encoding geometric distances and semantic object information is via 3D semantic occupancy maps. State of the art 3D mapping methods leverage transformers with cross-attention mechanisms to elevate 2D vision-centric camera features into the 3D domain. However, these methods encounter significant challenges in realtime applications due to their high computational demands during inference. This limitation is particularly problematic in autonomous vehicles, where GPU resources must be shared with other tasks such as localization and planning. In this paper, we introduce an approach that extracts features from front-view 2D camera images and LiDAR scans, then employs a sparse convolution network (Minkowski Engine), for 3D semantic occupancy prediction. Given that outdoor scenes in autonomous driving scenarios are inherently sparse, the utilization of sparse convolution is particularly apt. By jointly solving the problems of 3D scene completion of sparse scenes and 3D semantic segmentation, we provide a more efficient learning framework suitable for real-time applications in autonomous vehicles. We also demonstrate competitive accuracy on the nuScenes dataset.

# I. INTRODUCTION

The rise of Autonomous Vehicles (AV) heralds a transformative era in transportation, moving us to potentially more efficient and safer alternatives. At the heart of these autonomous systems is a software stack composed of perception, localization, planning, and control. Among these, perception is crucial as it enables the vehicle to interpret and understand its surroundings, serving as the foundation for all subsequent vehicle decision-making. Typically, AV's deploy a suite of sensors such as cameras and LiDARs to perceive their surroundings. Cameras operate in 2D perspective image space, capturing essential color and texture details but lacking 3D spatial information. In contrast, sensors like LiDAR inherently provide 3D coordinates, albeit often with lower spatial resolution. For a holistic 3D scene understanding, both pixel-level information from cameras and sparse spatial information from LiDARs should be leveraged.

Traditional scene understanding uses 3D object detection methods that take in sensor information from cameras and LiDARs and project 3D bounding boxes across objects of interest such as vehicles, pedestrians, and traffic lights. However, while 3D object detection provides information about object instances, it often fails to capture complex object geometries and background information such as drivable space and buildings [1], [2]. An alternative approach to scene

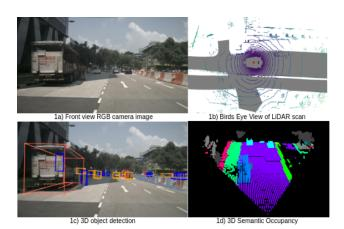


Fig. 1. Scene understanding methods using camera and LiDAR in nuScenes. Top two images shows perceived sensor output. Bottom two images shows scene predictions made from sensor output.

understanding is constructing 3D semantic occupancy maps, which partition the environment into a structured grid map with a predefined resolution, allowing each grid cell to be assigned a semantic label.

Nevertheless, 3D semantic occupancy prediction of outdoor scenes proves to be difficult due to the scenes' sparsity. Large areas such as the sky and occluded space captured by the camera often contain no relevant information. Most autonomous vehicles use rotary beam LiDARs which are inherently sparse, leading to overall sparse LiDAR data. To accurately interpret and fill in the missing parts of the environment, these algorithms must incorporate elements of 3D scene completion in addition to 3D semantic segmentation.

In this work, we focus on applying the existing sparse 3D convolution engine, Minkowski Engine [3], to a fused sensor representation of 2D camera and 3D LiDAR data for 3D semantic occupancy prediction. While the Minkowski Engine itself is a mature method, our key contribution lies in the innovative application of this sparse convolution framework to the problem of 3D semantic occupancy prediction. The fused sensor data enables sparse convolution to effectively handle outdoor scenes, allowing for accurate scene completion and semantic segmentation. Thereby, our main contributions are listed as the following:

- We propose the design of a novel sparse 3D convolution (Minkowski Engine [3]) model to perform 3D semantic occupancy prediction that jointly solves the problem of scene completion and semantic segmentation.
- We evaluate the model's 3D scene completion and semantic segmentation performance, achieving compet-

<sup>&</sup>lt;sup>1</sup>Samuel Sze and Lars Kunze is with the Cognitive Robotics Group, Oxford Robotics Institute, Department of Engineering Science, University of Oxford: (samuels,lars)@robots.ox.ac.uk

- itive accuracy against other algorithms on nuScenes dataset [1].
- We conduct time and memory usage evaluations to ensure model's real-time inference capabilities are close to human perception rates of 20 - 30 frames per second (FPS).

#### II. RELATED WORK

## A. Camera View Transformation

Camera view transformation techniques can be broadly bifurcated into two categories: extending 2D camera representations into a 3D domain or initializing a 3D domain and distilling 2D information onto it. The former aims to "lift" the camera image from perspective view to a 3D view, whereas the latter aims to "pull" camera information onto a predefined 3D space. Past lifting techniques includes probabilistic depth predictions for each camera pixel [4]–[8], as well as Multi-layer Perceptron (MLP) methods [9], [10]. A current popular pulling technique is using cross-attention based transformers where queries relayed from a discretized 3D space draws out keys and queries from a 2D perspective image [11]–[15].

Simple-BEV [16] suggests that the accuracy of Bird's Eye View (BEV) semantic prediction and similarly, 3D semantic occupancy prediction, often hinges more on factors like batch size, image resolution, and sensor fusion rather than sophisticated view transformation algorithms. Moreover, it is important to acknowledge that transforming views from 2D to 3D is inherently an ill-posed problem due to the absence of depth information in 2D images. This limitation highlights the necessity of employing deterministic methods that rely on additional sensors such as LiDARs. Arguing against the use of tools like LiDAR due to their cost overlooks their essential role in providing a fast and accurate method for view transformation.

#### B. 3D Semantic Scene Completion

Developments in 3D semantic scene completion of outdoor self-driving scenes is mainly spurred by well-curated datasets. With Semantic-KITTI [17], many LiDAR-based semantic scene completion methods appeared [18]–[20]. Given LiDAR as the only input, many of these methods do not require view transformation, simplifying the problem. However, most mainstream methods are built upon indoor LiDAR dataset such as NYUv2 [21] and ScanNet [22], and do not translate well to outdoor scenarios due to the sparsity of LiDAR points. Specific methods built upon Semantic-KITTI employed innovative solutions to densify the 3D scene. Notably, S3CNet [18] also uses Sparse convolution to balance computational budget while achieving state-ofthe-art results. Nevertheless, LiDAR data lacks color and texture information, limiting its ability to discern objects with similar shapes but different visual features, such as distinguishing a street pole from a traffic light. Hence, LiDAR-only methods still require some level of feature engineering such as spherical projection to a range image, creating truncated signed distance function (TSDF) volumes,

and estimating surface normal. These feature engineering inevitably requires additional tuning while introducing some level of noise.

More recently, multi-modal datasets such as nuScenes [23] and its extension, Occ3D-nuScenes [1], have enabled the development of vision-centric 3D semantic scene completion, primarily using cameras as the model input. Visioncentric methods, initially explored by Tesla [24] and further researched in various research studies [11], [25]-[27], employs cross-attention to geometrically relate 2D camera features into a 3D voxel grid, which is then used for BEV predictions or 3D semantic occupancy predictions. Efforts like deformable attention [14] and coarse-to-fine strategies [1] have been implemented to reduce the computational burden. Yet, a significant downside remains in the inherent dimensionality of establishing a dense 3D voxel grid, where attention mechanisms and transformers struggle to manage efficiently. Additionally, relying solely on camera data requires the model to simultaneously address the task of identifying and denoising distorted occluded areas on top of scene completion and semantic segmentation, posing a complex and challenging training task.

# C. Sparse Convolution

For 3D and higher dimension data, it is often inefficient to parse such data through traditional dense 3D convolutions as most grid cells are empty to begin with. In the context of 3D semantic occupancy prediction, sparse convolution operates on spatially sparse 3D data. It only considers 3D points that are specified, often ones which contains LiDAR or camera information, whilst discarding meaningless empty 3D points. Sparse Convolution Networks, like Minkowski Engine [3], have been effectively utilized in indoor scenes [28] and for single object analysis [29]. However, their application in outdoor driving scenes, particularly with the availability of multi-modal outdoor datasets, remains an area for exploration. Given their proficiency in selectively processing meaningful 3D points, these networks are well-suited for the large and sparse areas typical of LiDAR and camera data capturing outdoor environments. Adapting sparse convolution networks to outdoor 3D semantic occupancy prediction presents a promising avenue for addressing the computational challenges currently faced in this field.

# III. PROBLEM FORMULATION

Formally, we define the 3D semantic occupancy prediction within the context of one front-view camera positioned to view directly ahead of an autonomous vehicle. Given a 2D camera image of dimensions  $W \times H$ , where each pixel  $i_{ij}$  contains RGB values (R,G,B), the objective is to use view transformation to project, and sparse convolution to densify and segment image features into a 3D voxel space V with dimensions  $X \times Y \times Z$  in real-time. We define real-time to be at least 20 frames per second (20 FPS), with the goal of reaching 30 FPS to match human perception rate. Each voxel  $v_{xyz}$  in this 3D space should encapsulate semantic and spatial information based on camera and LiDAR. The

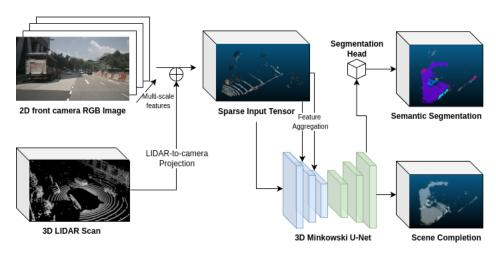


Fig. 2. Overview of System Pipeline

expected outcome is a labeled 3D voxel grid, where each voxel is affiliated with one of L class labels, denoted as  $L = \{l_1, l_2, ..., l_C\}$ , with C representing the aggregate number of distinct classes.

#### IV. METHOD

We utilize the Occ3D-nuScenes dataset [1], an extension of the nuScenes dataset, which is designed for 3D semantic occupancy prediction and benchmarking. It comprises of 28,130 Front camera RGB training images and 6019 validation images, as well as their corresponding voxelized ground truth semantic occupancy grid. The input LIDAR scans are obtained from the original nuScenes [23] dataset.

# A. System Pipeline

The system pipeline is shown in Figure 2. Using a calibrated extrinsic and intrinsic matrix, we first project LIDAR points onto the RGB image space. Each projected point is fused with RGB color information through bilinear interpolation. Subsequently, the fused data is unprojected back into the 3D space. We also perform feature extraction using EfficientNetV2 [30] at layer 3,4 and 6 to extract higher level 2D camera features and lift them to the 3D space using the same projection method but scaled accordingly to accommodate for a reduction in spatial dimensions. The deterministic nature of the LiDAR-to-camera projection, assuming the sensors are adeptly calibrated, offers an immediate and precise depth-location correspondence - a key attribute for real-time tasks in autonomous vehicles.

Initial representation now attributes of has spatial coordinates (x, y, z)and feature values Spatial coordinates is ([feats] + LiDARintensity).voxelized by a resolution of 0.4m, discretizing the pointcloud into a 3D tensor,  $T_{\rm sparse}$ .  $T_{\rm sparse}$  has dimensions of 200 x 200 x 16 grid units in tensor shape, covering a physical boundary of [-40m, -40m, -1m] to [40m, 40m, 5.4m].  $T_{\rm sparse}$  is later converted to Coordinate List format (COO) with only non-empty grids included during sparse convolution operations. We leverage the Minkowski Engine generative completion algorithm [31] to densify the sparse

tensor:  $T_{\rm dense} = \mathcal{M}(T_{\rm sparse})$ , where  $\mathcal{M}$  represents the generative scene completion operation. Scene completion is guided by Occ3D-nuScenes [1] dataset ground truth labels with the grid resolution to match  $T_{\rm sparse}$ 's dimension.

We carry out semantic segmentation on  $T_{\rm dense}$ , directly supervised by ground truth semantic labels. Both the semantic segmentation and scene completion step is trained as a multi-task problem, with the semantic segmentation having an additional network of smaller size, predicting outputs over 18 semantic categories. The final 3D semantic occupancy prediction has 200 x 200 x 16 voxel grid with 0.4m resolution.

# B. Minkowski Engine

Minkowski Engine processes sparse, high-dimensional data by focusing on non-zero data points and allowing adaptability in the kernel's shape and size. In other words, it follows a generalized convolution [3]. First, a sparse tensor is defined as a combination of a hash-table of coordinates and their corresponding features. Specifically, this is denoted as  $u = [C_{n \times d}, x_{n \times m}]$ , where  $C_{n \times d}$  represents the coordinates in COO format and  $x_{n \times m}$  corresponds to the feature vectors. The convolution operation within this framework is given by:

$$x_{\text{out}}^{u} = \sum_{i \in \mathcal{N}^{D}(u, C_{\text{in}})} W_{i} \cdot x_{\text{in}}^{u+i} \quad \text{for} \quad u \in C_{\text{out}}$$
 (1)

In equation 1,  $x_{\text{out}}^u$  is the output feature at point u.  $\mathcal{N}^D(u,C_{\text{in}})$  denotes the set of offsets defining the neighborhood of input coordinates around u that plays a part in the sparse convolution layer.  $W_i$  are the learnable weights of the convolution kernel, and  $x_{\text{in}}^{u+i}$  is the input feature at the position offset by i from u.

# C. Network Architecture

With reference to figure 3, the proposed 3D semantic occupancy prediction model utilizes 2 U-Net-like [32] like encoder-decoder networks sequentially. Both U-Net shares similar structure, with the scene completion U-Net having deeper layers and specialized modules such as Squeeze

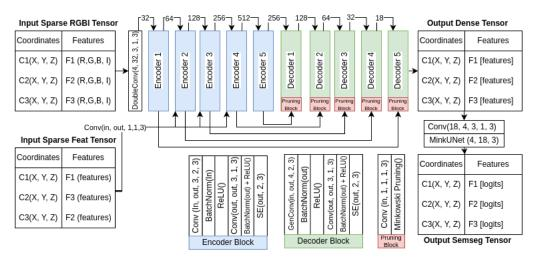


Fig. 3. Minkowski Engine Sparse Convolution Network Architecture. Scene Completion U-Net is shown in detail. MinkUNet is the Semantic Segmentation U-Net.

and Excite [33], Generative Convolution Transpose [31] and Sparse Pruning. An encoder block contains a double convolution Layer and a squeeze and excite (SE) layer. The convolution layer features batch normalization (BN) and ReLU activation to standardize the variable density of sparse data. The SE layer dynamically recalibrates channel-wise features through global average pooling, enhancing the model's focus on key features across the input sparse data. For certain encoder blocks, image features extracted from EfficientNetV2 [30] are also concatenated before further downsampling.

The decoder module for scene completion is designed for generative tasks. The process begins with generative transposed convolution capable of generating new coordinates with the outer product of the weight kernel and the input coordinates. A SE layer is attached after generation. At each decoder layer, a skip connection from the corresponding encoder is also added. Following that, a 3D binary classification convolution is applied to the sparse tensor which assigns a decision value to prune. The decision threshold is trainable with ground truth supervision. Redundant features are pruned using Minkowski Engine's built in pruning module. Overall, the decoder generates, upsamples, classifies, and then prunes voxels to iteratively create accurate 3D representation at each layer depth.

Upon reaching the final decoder layer, an additional semantic segmentation U-Net head is attached for the sole purpose of semantic segmentation of the densified sparse tensor. This U-Net features sparse convolution layers and skip connections, with bottleneck channel length of 256.

#### D. Loss Function

A multi-task loss function is defined to train the 3D Semantic Occupancy prediction model. The two terms are balanced by a Lambda ( $\lambda$ ) constant empirically set to 0.5. Experiments conducted on different  $\lambda$  constants is represented in the ablation study.

$$\mathcal{L}_{loss} = \mathcal{L}_{completion} + \lambda \mathcal{L}_{segmentation}$$
 (2)

 $\mathcal{L}_{\text{completion}}$  is a voxel based binary cross entropy with logits loss  $(\sum_{i,j,k} \lambda_{\text{BCE}}(p_{ijk},y_{ijk}))$ . It is computed over the volumetric occupancy on each decoder layer. This loss also tunes the decision threshold used for pruning generated voxels.

$$\mathcal{L}_{\text{segmentation}}(z, y) = -\frac{1 - \beta}{1 - \beta^{n_y}} \log \left( \frac{\exp(z_y)}{\sum_{j=1}^{C} \exp(z_j)} \right)$$
(3)

In normal semantic segmentation settings, multi-class cross entropy loss is sufficient with z being predicted logits and y being the ground truth labels. However, in Occ3D-nuScenes dataset, the class imbalance is extreme. For example, bicycle and motorcycle class is  $10^4$  times lower in frequency than drivable space and free class [34]. Therefore, a class-balanced loss is applied [35], where an effective number  $\beta$  is used to reweight the cross entropy loss function, giving more weight to classes with fewer effective samples. Effective number is set to  $\beta=0.9$ . Effective samples  $\beta^{n_y}$  is calculated by the normalized number of voxels representing each class over all ground truth voxels over the entire training dataset. Validity of the class balanced loss is evaluated in the ablation study.

#### V. EXPERIMENTS

#### A. Experimental Setup

The training was configured with the Adam optimizer at a learning rate of 1e-4, and a Cosine-Annealing learning rate schedule. The model was trained till convergence, with a batch size of 10. The hardware setup for the training included 1 NVIDIA RTX 4090 GPU and 24GB DDR4 RAM. Training VRAM usage is at 4.3 GB.

Data augmentation is performed on the input and ground truth dataset, which includes image features and LiDAR intensity value perturbation to simulate sensor noise (noise strength of 5% on normalized values), random translation (-4 to 4 voxel grids) and ground truth voxel masking (10%).

 $\label{table I} \mbox{\sc Table I}$  Quantitative results of 16 semantic classes on Occ3D-nuScenes validation dataset.

	MoU	Barrier	Bicycle	Bus	Car	Cons. Veh.	Motorcycle	Pedestrian	Traf. Cone	Trailer	Truck	Driv. Sur.	Other Flat	Sidewalk	Terrain	Manmade	Vegetation
MonoScene [25] (%)	6.06	7.23	4.26	4.93	9.38	5.67	3.98	3.01	5.90	4.45	7.17	14.91	6.32	7.92	7.43	1.01	7.65
OccFormer [36] (%)	21.93	30.29	12.32	34.40	39.17	14.44	16.45	17.22	9.27	13.90	26.36	50.99	30.96	34.66	22.73	6.76	6.97
BEVFormer [11] (%)	23.70	36.77	11.70	29.87	38.92	10.29	22.05	16.21	14.69	26.44	23.13	48.19	33.10	29.80	17.64	19.01	13.75
TPVFormer [27] (%)	27.83	38.90	13.67	40.78	45.90	17.34	19.99	18.85	14.30	26.69	34.17	55.65	35.47	37.55	30.70	19.40	16.78
CTF-Occ [1] (%)	28.53	39.33	20.56	38.29	42.24	16.93	24.52	22.72	21.05	22.98	31.11	53.33	33.84	37.98	33.23	20.79	18.0
NVOCC [37] (%)	54.19	57.98	46.40	52.36	63.07	35.68	48.81	42.98	41.75	60.82	49.56	87.29	58.29	65.93	63.30	64.28	53.76
Ours (%)	36.03	40.12	0.00	51.01	63.10	12.52	3.60	30.16	7.69	32.71	32.17	87.19	37.42	41.34	44.46	74.24	84.68

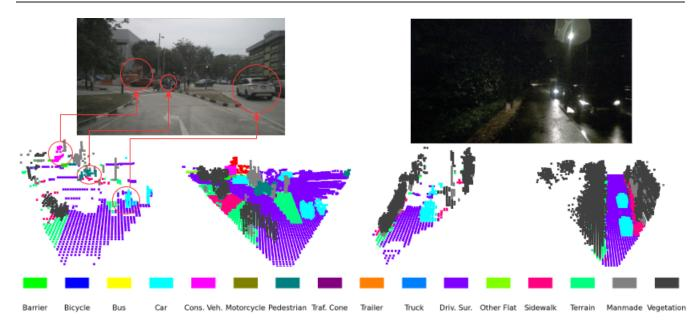


Fig. 4. Qualitative predictions on Occ3D-nuScenes validation dataset. Semantic occupancy grid is viewed in 3rd person perspective angle. Each group of images consists of occupancy prediction image on the left, ground truth label on the right, and front camera image on top.

# B. Scene Completion

We evaluate the 3D scene completion performance using binary voxel completion intersect over union (IoU), precision, recall, and F1 score to be compared with other scene completion methods. Referring to Table II, P represents the set of voxels predicted by the model, GT the set of voxels in the dense occupancy ground truth.

 $\label{table II} \textbf{Evaluation metrics for 3D scene completion Task}.$ 

Metric	Equation	Better
IoU	$\frac{ P \cap GT }{ P \cup GT }$	Higher
Precision	$\frac{\overline{\left P \cup GT\right }}{\left P \cap GT\right }$	Higher
Recall	$\frac{ P \cap GT }{ GT }$	Higher
F1 Score	2 × Precision×Recall Precision+Recall	Higher

We compare these metrics with other scene completion methods on the Occ3D-nuScenes validation dataset. In particular, TransformerFusion [38] and Atlas [39], which origi-

TABLE III  $\begin{tabular}{ll} Scene Completion evaluation on Occ3D-nuScenes validation set. \end{tabular}$ 

Model	IoU	Precision	Recall	F1 Score
TransformerFusion [38]	-	0.375	0.591	0.453
Atlas [39]	-	0.407	0.546	0.458
SurroundOcc [26]	0.347	0.414	0.602	0.483
MonoScene [25]	0.342	-	-	-
CTF-Occ [1]	0.377	-	-	-
Ours	0.533	0.775	0.632	0.690

nally targets the task of 3D reconstruction of indoor scenes from RGB-D images. SurroundOcc [26], MonoScene [25] and CTF-Occ [1] focuses on the same outdoor driving scene completion task. Values from these methods are achieved through dense ground truth supervision for fair comparison, as reported by [26]. Referring to Table III, our proposed method achieves an scene completion IoU of 0.533, outperforming the current state-of-art by 16%. We also show a

large improvement in precision, recall and f1, indicating we densify much more of the sparse input scene while being accurate to the ground truth.

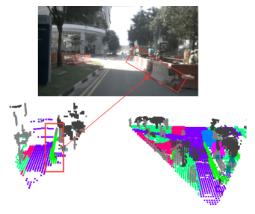


Fig. 5. This example shows the model's ability to predict dynamic obstacles such as temporary road barriers installed for construction on drivable surface.

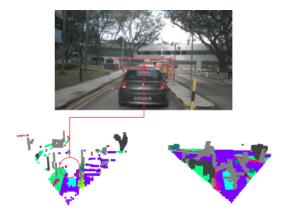


Fig. 6. This example shows the model's inability to hallucinate occluded areas caused by blocking cars. This is the expected performance as the model should not imagine areas without a proper occlusion handling method.

# C. Semantic Segmentation

In semantic segmentation, mIoU (mean Intersection over Union) is calculated using the following formula: mIoU =  $\frac{1}{N}\sum_{i=1}^{N}\frac{TP_i}{TP_i+FP_i+FN_i}$ , where N represents the total number of semantic classes,  $TP_i$  denotes True Positives for class i,  $FP_i$  represents False Positives for class i, and  $FN_i$  corresponds to False Negatives for class i. We monitored the semantic segmentation performance through mean Intersection over Union (mIoU) and semantic IoU for each semantic class, and compare it with baseline BEVFormer [11], several popular architectures [1], [27], [36] and NVOCC [37], current state-of-the-art. We do not compare the void and free class. Referring to Table I, we observe a 8 - 10 % improvement in mIoU over BEVFormer and CTF-Occ, as well as improvements in most semantic class IoU. Compared to NVOCC, we are competitive in car, drivable surface, manmade and vegetation. However, bicycle, motorcycle and




Fig. 7. This example shows a night time intersection with multiple vehicles. The model is able to detect both vehicles with their geometries. However, night time prediction of drivable surface is poor and further distances are empty.

traffic cones presents a significant challenge to the model's prediction. These small objects not only appear a lot less in Occ3D-nuScene's dataset due to class imbalance, but also potentially smoothed in the voxelization and convolution processes, erasing or blending their features with its surroundings. Methods to mitigate this problem will be discussed in section VI.

Figure 4 shows qualitative inferences of the model. Left group of day-time images demonstrates the model's ability to classify scene objects of varying distance and shapes into distinct semantic classes. Right group of images shows model's fidelity in low light environments: it is able to discern dark colored vehicles at night, as well as predicting obstacles on the left side of the drivable surface. However, the model does show a decrease in maximum prediction distance. More qualitative results are shown in Figure 5, 6, 7.

# D. Real-time Inference

Inference are performed on RTX 4090 with six multicamera images for the other models at 1600x900 image resolution. Since our model focuses on monocular camera, we use a batch size of 6 for fair comparison. We compare the inference time and GPU memory usage in Table IV, showing a 6 - 10 times increase in inference time, translating to a potential frame rate of 30 FPS and an achievable frame rate of 20 FPS while utilizing only 1.2GB of GPU memory.

TABLE IV

MODEL TIME EFFICIENCY AND GPU MEMORY USAGE COMPARISON

Model	Inference Time (s)	Memory Usage (MB)
BEVformer [11]	0.31	4500
MonoScene [25]	0.87	20300
SurroundOcc [26]	0.34	5900
CTF-Occ [1]	0.38	18000
Ours	0.03 - 0.05	1200

#### E. Ablation Study

Referring to Table V, we conducted ablation studies by removing the class balanced cross entropy loss and use standard focal loss, removing the squeeze and excite layer, and removing the higher level feature input tensor. "Ours" refers to the current model with all three components included. The results are validated against Occ3D-nuScenes validation dataset. The semantic segmentation mIoU and completion IoU are reported. We observed that removing the class balance loss results in a severe drop in both completion IoU and mIoU. This validates the problem of class imbalance in Occ3D-nuScenes dataset, and class balance loss correctly addresses it by leading the model to be sensitive to all classes in both scene completion and semantic segmentation. The incorporation of Squeeze-and-Excite layers leads to slight improvements in both mIoU and completion IoU. This can be attributed to the use of global average pooling, which enhances the model's adaptability to varying outdoor scenes. Lastly, concatenating higher level image features with the initial RGB + Intensity features achieved no significant performance improvements. This outcome could suggest that the initial feature set was likely sufficient for the task. It could also indicate the feature extractor, EfficientNetV2 [30], might have limited capacity to produce meaningful outdoor scene features.

 $\label{thm:table V} \textbf{Ablation Study on three core model components}.$ 

Description	Semseg mIoU	Completion IoU
Ours	0.3603	0.5329
Ours w/o CBLoss	0.3240	0.3911
Ours w/o SELayer	0.3360	0.4983
Ours w/o features	0.3622	0.5110

Referring to table VI, using a lambda value of 0.5 yields the best results, with a minor yet notable improvement in Semantic Segmentation mIoU to 0.3555 and a more significant enhancement in Completion IoU to 0.5243.

TABLE VI

LAMBDA CONSTANT EFFECT ON 3D SEMANTIC OCCUPANCY
PREDICTION.

λ	Semseg mIoU	Completion IoU
0.3	0.3534	0.5089
0.5	0.3555	0.5243
0.7	0.3466	0.5115

# VI. CONCLUSIONS AND FUTURE WORK

In this paper, we presented a Minkowski engine-based sparse convolution model capable of semantic scene completion on diverse outdoor autonomous vehicle driving scenes using LiDAR and a front-view camera. In particular, we demonstrated that the model is able to perform 3D semantic

occupancy prediction with significantly fewer computational resources compared to many current methods, achieving real-time inference while maintaining comparable accuracy. More broadly, the sparse convolution approach we propose for AVs offers a pathway to enhance the efficiency of real-time robotics perception.

To address the challenge of detecting and segmenting small objects, incorporating an object detection preprocessing step on the RGB images can be considered. By utilizing a pretrained lightweight object detection module, the 2D bounding boxes can be projected into the 3D space using the same camera-to-LiDAR transformation matrices, subsequently creating 3D ROI (Region of Interest) masks. These masks complement the input sparse tensor into the current network, providing guidance towards small objects during training and improving their segmentation accuracy.

Future work involves several aspects. Firstly, we aim to extend the current model to a multi-view camera setup for 360-degree occupancy prediction of the ego vehicle. Secondly, performing scene completion at distances beyond 20 meters proves challenging due to the sparsity of LiDAR points, specifically when using a 32-beam setup as in the nuScenes dataset [23]. Incorporating probabilistic techniques to fuse distant camera features and radars into the 3D space may help achieve better accuracy in these regions. Thirdly, employing self-supervision by creating pseudo-dense occupancy ground truth via monocular 2D camera-based depth estimation and semantic segmentation can help expand the training dataset, allowing the current model to become more robust in complex driving environments.

# ACKNOWLEDGMENT

This project was supported by the EPSRC project RAILS (EP/W011344/1) and the Oxford Robotics Institute's research project RobotCycle.

#### REFERENCES

- [1] X. Tian, T. Jiang, L. Yun, Y. Wang, Y. Wang, and H. Zhao, "Occ3d: A large-scale 3d occupancy prediction benchmark for autonomous driving," arXiv preprint arXiv:2304.14365, 2023.
- [2] X. Wang, Z. Zhu, W. Xu, Y. Zhang, Y. Wei, X. Chi, Y. Ye, D. Du, J. Lu, and X. Wang, "Openoccupancy: A large scale benchmark for surrounding semantic occupancy perception," arXiv preprint arXiv:2303.03991, 2023.
- [3] C. Choy, J. Gwak, and S. Savarese, "4d spatio-temporal convnets: Minkowski convolutional neural networks," in *Proceedings of the IEEE Conference on Computer Vision and Pattern Recognition*, 2019, pp. 3075–3084.
- [4] J. Philion and S. Fidler, "Lift, splat, shoot: Encoding images from arbitrary camera rigs by implicitly unprojecting to 3d," in Computer Vision–ECCV 2020: 16th European Conference, Glasgow, UK, August 23–28, 2020, Proceedings, Part XIV 16. Springer, 2020, pp. 194–210.
- [5] C. Reading, A. Harakeh, J. Chae, and S. L. Waslander, "Categorical depth distribution network for monocular 3d object detection," in Proceedings of the IEEE/CVF Conference on Computer Vision and Pattern Recognition, 2021, pp. 8555–8564.
- [6] Z. Liu, H. Tang, A. Amini, X. Yang, H. Mao, D. L. Rus, and S. Han, "Bevfusion: Multi-task multi-sensor fusion with unified bird'seye view representation," in 2023 IEEE International Conference on Robotics and Automation (ICRA). IEEE, 2023, pp. 2774–2781.

- [7] A. Hu, Z. Murez, N. Mohan, S. Dudas, J. Hawke, V. Badrinarayanan, R. Cipolla, and A. Kendall, "Fiery: Future instance prediction in bird'seye view from surround monocular cameras," in *Proceedings of the IEEE/CVF International Conference on Computer Vision*, 2021, pp. 15 273–15 282.
- [8] S. Schulter, M. Zhai, N. Jacobs, and M. Chandraker, "Learning to look around objects for top-view representations of outdoor scenes," in Proceedings of the European Conference on Computer Vision (ECCV), 2018, pp. 787–802.
- [9] T. Roddick and R. Cipolla, "Predicting semantic map representations from images using pyramid occupancy networks," 2020.
- [10] N. Hendy, C. Sloan, F. Tian, P. Duan, N. Charchut, Y. Xie, C. Wang, and J. Philbin, "Fishing net: Future inference of semantic heatmaps in grids," arXiv preprint arXiv:2006.09917, 2020.
- [11] Z. Li, W. Wang, H. Li, E. Xie, C. Sima, T. Lu, Y. Qiao, and J. Dai, "Bevformer: Learning bird's-eye-view representation from multi-camera images via spatiotemporal transformers," in *European* conference on computer vision. Springer, 2022, pp. 1–18.
- [12] L. Chen, C. Sima, Y. Li, Z. Zheng, J. Xu, X. Geng, H. Li, C. He, J. Shi, Y. Qiao, et al., "Persformer: 3d lane detection via perspective transformer and the openlane benchmark," in European Conference on Computer Vision. Springer, 2022, pp. 550–567.
- [13] A. Saha, O. Mendez, C. Russell, and R. Bowden, "Translating images into maps," in 2022 International conference on robotics and automation (ICRA). IEEE, 2022, pp. 9200–9206.
- [14] Y. Li, Z. Yu, C. Choy, C. Xiao, J. M. Alvarez, S. Fidler, C. Feng, and A. Anandkumar, "Voxformer: Sparse voxel transformer for camerabased 3d semantic scene completion," in *Proceedings of the IEEE/CVF* Conference on Computer Vision and Pattern Recognition, 2023, pp. 9087–9098.
- [15] Z. Xia, Y. Liu, X. Li, X. Zhu, Y. Ma, Y. Li, Y. Hou, and Y. Qiao, "Scpnet: Semantic scene completion on point cloud," in *Proceedings of the IEEE/CVF Conference on Computer Vision and Pattern Recognition*, 2023, pp. 17642–17651.
- [16] A. W. Harley, Z. Fang, J. Li, R. Ambrus, and K. Fragkiadaki, "Simplebev: What really matters for multi-sensor bev perception?" in 2023 IEEE International Conference on Robotics and Automation (ICRA). IEEE, 2023, pp. 2759–2765.
- [17] J. Behley, M. Garbade, A. Milioto, J. Quenzel, S. Behnke, C. Stachniss, and J. Gall, "Semantickitti: A dataset for semantic scene understanding of lidar sequences," in *Proceedings of the IEEE/CVF international conference on computer vision*, 2019, pp. 9297–9307.
- [18] R. Cheng, C. Agia, Y. Ren, X. Li, and L. Bingbing, "S3cnet: A sparse semantic scene completion network for lidar point clouds," in Conference on Robot Learning. PMLR, 2021, pp. 2148–2161.
- [19] S. Song, F. Yu, A. Zeng, A. X. Chang, M. Savva, and T. Funkhouser, "Semantic scene completion from a single depth image," in *Proceedings of the IEEE Conference on Computer Vision and Pattern Recognition (CVPR)*, July 2017.
- [20] S. Liu, Y. HU, Y. Zeng, Q. Tang, B. Jin, Y. Han, and X. Li, "See and think: Disentangling semantic scene completion," in *Advances* in *Neural Information Processing Systems*, S. Bengio, H. Wallach, H. Larochelle, K. Grauman, N. Cesa-Bianchi, and R. Garnett, Eds., vol. 31. Curran Associates, Inc., 2018.
- [21] P. K. Nathan Silberman, Derek Hoiem and R. Fergus, "Indoor segmentation and support inference from rgbd images," in ECCV, 2012.
- [22] A. Dai, A. X. Chang, M. Savva, M. Halber, T. Funkhouser, and M. Nießner, "Scannet: Richly-annotated 3d reconstructions of indoor scenes," in *Proc. Computer Vision and Pattern Recognition (CVPR)*, IEEE, 2017.
- [23] H. Caesar, V. Bankiti, A. H. Lang, S. Vora, V. E. Liong, Q. Xu, A. Krishnan, Y. Pan, G. Baldan, and O. Beijbom, "nuscenes: A multimodal dataset for autonomous driving," in *Proceedings of the IEEE/CVF conference on computer vision and pattern recognition*, 2020, pp. 11 621–11 631.
- [24] F. Richard, J. Schneider, D. Trines, and A. Wagner, "Tesla technical design report part i: Executive summary," arXiv preprint hep-ph/0106314, 2001.
- [25] A.-Q. Cao and R. de Charette, "Monoscene: Monocular 3d semantic scene completion," 2022.
- [26] Y. Wei, L. Zhao, W. Zheng, Z. Zhu, J. Zhou, and J. Lu, "Surroundocc: Multi-camera 3d occupancy prediction for autonomous driving," 2023.
- [27] Y. Huang, W. Zheng, Y. Zhang, J. Zhou, and J. Lu, "Tri-perspective view for vision-based 3d semantic occupancy prediction," 2023.

- [28] S. Huang, M. Usvyatsov, and K. Schindler, "Indoor scene recognition in 3d," IROS, 2020.
- [29] S. Alonso-Monsalve, L. H. Whitehead, A. Aurisano, and L. E. Sanchez, "Automated segmentation of computed tomography images with submanifold sparse convolutional networks," 2022.
- [30] M. Tan and Q. V. Le, "Efficientnetv2: Smaller models and faster training," 2021.
- [31] J. Gwak, C. B. Choy, and S. Savarese, "Generative sparse detection networks for 3d single-shot object detection," in *European conference* on computer vision, 2020.
- [32] O. Ronneberger, P. Fischer, and T. Brox, "U-net: Convolutional networks for biomedical image segmentation," 2015.
- [33] J. Hu, L. Shen, S. Albanie, G. Sun, and E. Wu, "Squeeze-and-excitation networks," 2019.
- [34] T. Vu, J.-H. Kim, M. Kim, S. Jung, and S.-G. Jeong, "Milo: Multitask learning with localization ambiguity suppression for occupancy prediction," 2023.
- [35] Y. Cui, M. Jia, T.-Y. Lin, Y. Song, and S. Belongie, "Class-balanced loss based on effective number of samples," 2019.
- [36] Y. Zhang, Z. Zhu, and D. Du, "Occformer: Dual-path transformer for vision-based 3d semantic occupancy prediction," 2023.
- [37] Z. Li, Z. Yu, D. Austin, M. Fang, S. Lan, J. Kautz, and J. M. Alvarez, "FB-OCC: 3D occupancy prediction based on forward-backward view transformation," arXiv:2307.01492, 2023.
- [38] A. Božič, P. Palafox, J. Thies, A. Dai, and M. Nießner, "Transformerfusion: Monocular rgb scene reconstruction using transformers," 2021.
- [39] Z. Murez, T. van As, J. Bartolozzi, A. Sinha, V. Badrinarayanan, and A. Rabinovich, "Atlas: End-to-end 3d scene reconstruction from posed images," 2020.