Sparse Sampling Transformer with Uncertainty-Driven Ranking for Unified Removal of Raindrops and Rain Streaks

Sixiang Chen 1,3* Tian Ye 1,3* Jinbin Bai 2 Erkang Chen 3 Jun Shi 4 Lei Zhu 1,5†

¹The Hong Kong University of Science and Technology (Guangzhou) ²National University of Singapore ³School of Ocean Information Engineering, Jimei University ⁴Xinjiang University ⁵The Hong Kong University of Science and Technology {sixianqchen, owentianye} @hkust-gz.edu.cn

jinbin.bai@u.nus.edu, ekchen@jmu.edu.cn, junshi2022@gmail.com, leizhu@ust.hk

Project page: https://ephemeral182.github.io/UDR_S2Former_deraining

Abstract

In the real world, image degradations caused by rain often exhibit a combination of rain streaks and raindrops, thereby increasing the challenges of recovering the underlying clean image. Note that the rain streaks and raindrops have diverse shapes, sizes, and locations in the captured image, and thus modeling the correlation relationship between irregular degradations caused by rain artifacts is a necessary prerequisite for image deraining. This paper aims to present an efficient and flexible mechanism to learn and model degradation relationships in a global view, thereby achieving a unified removal of intricate rain scenes. To do so, we propose a Sparse Sampling Transformer based on Uncertainty-Driven Ranking, dubbed UDR-S²Former. Compared to previous methods, our UDR-S²Former has three merits. First, it can adaptively sample relevant image degradation information to model underlying degradation relationships. Second, explicit application of the uncertainty-driven ranking strategy can facilitate the network to attend to degradation features and understand the reconstruction process. Finally, experimental results show that our UDR-S²Former clearly outperforms state-of-theart methods for all benchmarks.

1. Introduction

Rain is a ubiquitous condition that negatively impacts various computer vision tasks [2, 70]. In real-world rain scenes, raindrops and rain streaks are irregularly superimposed on clean images. Image deraining is employed to restore the clean images from the complex rain degradations. According to previous work [48], the imaging model



Figure 1: Illustration of the breakdown of complex rain degradation relationships and the thumbnails of our main ideas. Colored places indicate degradations. Two-way arrows represents modeling between degradations.

of precipitation, inclusive of rain streaks and raindrops, can be expressed as:

$$\mathcal{R}_{ds} = (1 - \mathcal{M}_r) \odot (\mathcal{B} + \mathcal{S}) + \eta \mathcal{D}, \tag{1}$$

where \mathcal{B} and \mathcal{S} denote the clean background and rain streak map. \mathcal{M}_r is a binary mask used to judge whether the pixel belongs to the raindrops or the background. \mathcal{D} is the raindrops and η means global atmospheric lighting coefficient.

As noted by CCN [48], removing rain streaks and raindrops in a unified manner cannot be achieved by simply combining separate methods for removing either. This is due to the complex nature of the physical models involved and the wide array of possible degradation combinations. Previous models developed to address singular forms of degradations [11, 12, 36, 49, 50, 55, 62] face notable obstacles when dealing with irregularly dispersed and diverse rain degradation types.

Specifically, current SOTA methods for image deraining primarily concentrate on using ViTs due to their abilities to model long-range dependencies [27, 40, 57, 58]. Among these methods, window-based self-attention [40, 57, 58] has gained popularity due to its computational efficiency. However, as shown in Fig.1, we argue that utilizing window-

^{*}Equal contributions.

[†]Lei Zhu (leizhu@ust.hk) is the corresponding author.

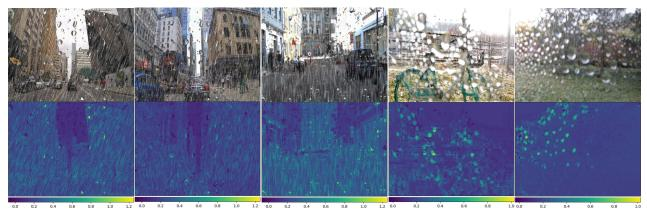


Figure 2: The uncertainty maps (bottom row) correspond to both real and synthetic samples (top row), with more significant uncertainty appearing in areas with severe and complicated degradations. This observation motivates us to use uncertainty explicitly to represent knowledge about degradation and to improve the model's understanding of degradation restoration.

based self-attention mechanisms can lead to incomplete degradation coverage, causing the breakdown of degradation relationships for unified rain degradation removal due to fixed window segmentation. This problem can be particularly pronounced when dealing with large raindrops or rain streaks at long distances simultaneously. However, in the case of complicated degradations, it is imperative to model the relationships between related forms of degradations.

Furthermore, with respect to the dense prediction task of rain removal, the density, shape, position, and size of raindrops and streaks are all uncertain, rendering it arduous for the network to restore clean images from diverse degradations. The CCN [48] requires using expensive and inflexible NAS to select an optimal architecture that effectively handles rain streaks and raindrops precisely. Inspired by uncertainty modeling [34] for image restoration, incorporating uncertainty learning can enhance the performance by reducing the error in model parameters [19], or serve as a regular term constraint to enhance the prediction quality of regions characterized by high uncertainty [44, 53]. Nevertheless, the mentioned design paradigm overlooks the importance of explicitly excavating uncertainty maps in facilitating the network's modeling of degradation features. For intricate rain scenes, we claim that learning uncertainty estimation can in turn affect the network to better focus on the complicated rain degradation areas. As depicted in Fig.2, the uncertainty map of the image exhibits greater concentration within the degraded region. It is our contention that by fully leveraging the properties of this uncertainty map, we can more effectively model the relationships of degradation and drive the network for the understanding of degradation restoration.

Specifically, to address the problems above, we first design the Sparse Sampling Attention to deal with complicated rain scenes. It sparsely learns the relevant degradation relationships from the entire image, thereby alleviating the drawback of large-scale degradation modeling in window-

based attention. Concurrently, we leverage the uncertainty map to guide feature learning for capturing more discriminative sampling features. To be exact, in order to fully leverage uncertainty information to promote the sampling of degradation features, we propose a novel ranking strategy and present a Constraint Matrix based on it. Such design further restricts the degree of attention to various rain degradations in the sampling process, boosting the modeling of relationships between degradations. Moreover, when restoring partially degraded regions, we consider the internal difference of the uncertainty map and use the ranking of the Correlation Map to strengthen the network to restore the degraded area by leveraging clean cues within the local regions.

Overall, our contributions can be summarized as follows:

- An uncertainty-driven sparse sampling transformer that fully models the global degradation relationships in an efficient manner is proposed to remove diverse rain streaks and raindrops.
- We introduce a ranking strategy in the uncertainty map to enable the model to emphasize various rain degradation features in the sampling process through a constructed constraint matrix.
- To enhance local reconstruction, we utilize the internal discrepancies within the uncertainty map to stimulate the network to extract credibly clean information.

2. Related Works

2.1. Single Image Deraining

Rain streak removal. Image restoration from adverse weather has made significant advancements over the years, owing to its paramount significance [8,9,30,41,64,66,67]. Recently, the field of single image deraining has been predominantly dominated by learning-based methods [28, 36, 37, 50, 55, 58, 59, 61–63, 74,75]. Zhu *et al.* [75] proposed a joint optimization algorithm that involves iteratively removing rain streaks from the background layer and non-rain

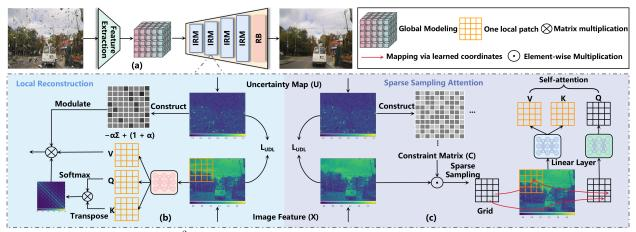


Figure 3: The overview of our UDR-S²Former pipline, which includes (a) our proposed restoration architecture, (b) the Local Reconstruction (LR) in the IRM module, (c) the Sparse Sampling Attention (SSA) constrained by the uncertainty map. For clarity, we only depict one local patch operation. The Feature Extraction and Global Modeling Modules, as well as the simple Refinement Block, are described in supplementary material due to page limitation.

details from the rain layer. This is achieved through the incorporation of three essential priors. PreNet [50] offered a recurrent layer to leverage the inter-stage dependencies of deep features, thereby constructing the progressive recurrent network. UMRL [63] proposed the uncertainty map to constrain the rain map in rainscapes and incorporate physical models to estimate the final deraining output. IDT [58] presented a transformer system comprising a complementary window-based transformer and spatial transformer, enabling improved capture of short- and long-range dependencies in rainy scenes.

Raindrop removal. Raindrops are frequently observed in rain scenes, and their diverse shapes and positions present difficulties removing them. Previous attempted to eliminate raindrops utilizing various methods, [14, 47, 49, 65]. The Eigen *et al.* [14] firstly introduced the learning-based paradigm for raindrop removal. AttenGAN [47] adopted the combination of GAN and attention mechanism to recover the clean image from raindrop degradations.

Most of the current design paradigms continue to create specialized networks for removing rain streaks or raindrops. A unified removal network design has still to be developed. While CCN [48] was the first to consider joint removal of rain degradation, their approach still requires expensive design such as NAS to address complex degradation characteristics. Other general-purpose networks [58,68] disregard these two degradation characteristics, leading to high computation and parameters when improving performance.

2.2. Vision Transformers for Image Restoration

ViTs exhibited superior global modeling capabilities, resulting in impressive performance on low-level vision tasks [3, 7, 10, 22, 52, 54, 68, 71] compared with previous CNNs' paradigm [4, 20, 21, 23, 24, 29, 31, 33, 73]. The window-based designs [39, 40, 52, 57, 58] were widely employed to overcome the computational complexity issue of

 ${\rm O}(N^2)$. Additionally, ART [71] utilized a combination of sparse and dense self-attention to manage computational overhead and achieved SOTA outcomes. Restormer [68] incorporated channel-based self-attention to circumvent the square-level complexity problem. Nevertheless, such designs limit the global receptive field of self-attention in spatial dimension and lack flexibility in dealing with intricate and changing degradations. We propose to use sparse sampling to address the aforementioned limitations by adaptively sampling information from the global field to meet the modeling requirements of the local.

2.3. Uncertainty in Deep Learning

According to Bayesian theory [34], uncertainty in deep learning can be classified into two types: (i) Aleatoric uncertainty, which refers to the inherent noise in the data. (ii) Epistemic uncertainty, which relates to the uncertainty of model parameters. Incorporating modeling uncertainty into the network can enhance its robustness and performance [1, 2]. In low-level fields, leveraging uncertainty can enable the network to prioritize reducing model prediction error [19] or serving as a loss function [32, 44, 53] to improve the reconstruction quality of areas with high uncertainty. Furthermore, uncertainty can assist in the more precise estimation of critical parameters in physical models [63]. Same as [44,53], we focus on aleatoric uncertainty in this paper. However, these paradigms do not explicitly utilize the distinctive characteristic of the uncertainty map to restrict the network's acquisition of features. This paper proposes leveraging uncertainty-driven ranking to facilitate the network to represent degradations.

3. Proposed UDR-S²Former Pipline

Network architecture. The architecture of the proposed network is illustrated in Fig.3. The network accepts a rain image as input, conducts image processing within the net-

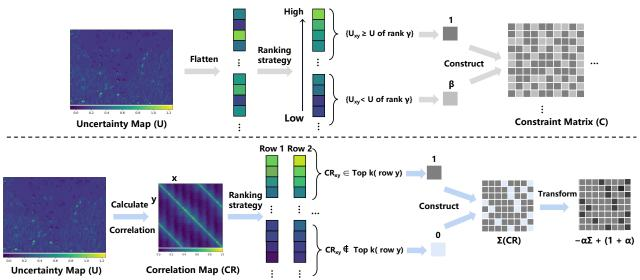


Figure 4: **Top row**: Constructing a constraint matrix according to the ranking strategy derived from the uncertain map. To simplify the explanation, we only present a one-dimensional ranking strategy. **Bottom row**: The procedure for utilizing the correlation map and ranking strategy to produce the matrix utilized for modulating the self-attention map. We only present the correlation map and ranking strategy within a patch for easy visualization.

work, and generates a high-quality restored image as output. Specifically, 1) the degraded image is fed into the Feature Extraction stage to acquire knowledge of features at various scales. This process is accomplished in four stages, each comprising basic convolutional blocks. 2) Upon completion of the feature extraction stage, we employ vanilla transformer to capture deep-level information and ensure the comprehensive utilization of global information. 3) The Image Reconstruction Module (IRM) is employed to represent degradation relationships in the form of sparse sampling self-attention, which is driven by uncertain learning. Further, it can trigger clean cues excavation to guide the restoration for local reconstruction. Skip connections are utilized in both the feature extraction stage and each stage of the image reconstruction module.

Preliminary for Uncertainty. For image deraining, we model the difference between the image \mathcal{B}_{gt} and its estimated deraining image $\hat{\mathcal{B}}$ as a Laplace distribution. The motivation for this choice is that the Laplace distribution is better suited for characterizing the edges of details in images than the Gaussian distribution. In addition, the L1 loss refers to the Laplace distribution [72]. The likelihood function can be expressed as follows:

$$p(\mathcal{B}_{gt}, \sigma; \mathcal{R}_{ds}) = \frac{1}{2\sigma} \exp\left(-\frac{||\hat{\mathcal{B}} - \mathcal{B}_{gt}||_1}{\sigma}\right),$$
 (2)

where \mathcal{B}_{gt} denotes the mean of this distribution. $\hat{\mathcal{B}}$ is output calculated by network from rain image \mathcal{R}_{ds} . σ means the uncertainty (variancce) of deraining image $\hat{\mathcal{B}}$. To simplify

the calculation, we transform the likelihood function into its log form and maximize it:

$$\arg\max_{\sigma} \ln p(\mathcal{B}_{gt}, \sigma; \mathcal{R}_{ds}) = \left(-\frac{||\hat{\mathcal{B}} - \mathcal{B}_{gt}||_1}{\sigma}\right) - \ln \sigma. \tag{3}$$

During the learning process, the aforementioned formula is inverted and utilized as a loss function, which is minimized for optimization. Additionally, we also follow [44] to circumvent the issue of training instability resulting from the presence of uncertainties in the form of zero values. Without being limited to a loss function, we aim to employ the ranking strategy to explicitly utilize estimated uncertainty. It enhances the modeling of complicated degradation relationships and drive the network to restore degraded regions.

3.1. Image Reconstruction Module

For the image reconstruction module of each stage, we can express it as:

$$IRM(\mathcal{X}, \mathcal{U}) = \{SSA(\mathcal{X}, \mathcal{U}), LR(\mathcal{X}, \mathcal{U})\}, \tag{4}$$

where $\{\cdot\}$ indicates that these two modules are alternately formed, with \mathcal{X} denoting the image feature, and \mathcal{U} representing the corresponding uncertainty map.

3.1.1 Sparse Sampling Attention Constrained by Uncertainty Map

The degradation of a large-scale area (raindrops) or longdistance span (rain streaks) can result in the loss of local relationships, particularly when a fixed window division is utilized. Moreover, a window-based design may limit the receptive field to a local area, leading to the loss of global knowledge when dealing with complicated degradations. However, it is crucial to fully exploit the modeling of

¹Restricted by the number of pages, we introduce the points 1) and 2) of our architecture in the supplementary material.



Figure 5: **Visualization of sparse sampling.** The yellow region denotes an 8×8 window patch. The red pixels are coordinates obtained from global sparse sampling to interact window patch for modeling the corresponding degradation relationship, which is not limited to the local patch (we draw multi-head sampling coordinates).

degradation relationships for removing diverse rain degradations due to their complicated degraded properties. In this part, we propose an uncertainty-driven sparse sampling approach to learn global coordinates for capturing associated rain degradations adaptively, effectively modeling degradations in diverse regions.

For a given image feature $\mathcal{X}^{\in \mathbb{R}^{C \times H \times W}}$, our primary objective is to establish a model that can accurately capture the degradation relationships. For each part of the degradations, the network should be prompted to concurrently consider correlation degradations occurring in other image regions to model it. Specifically, we let the network adaptively learn to match the degraded coordinates of other regions in the whole image, and map them to the same image patch, so as to model the degradation relationship at a low cost. The coordinates are learned as follows:

$$S, \mathcal{B} = \mathcal{F}(\mathcal{X}^{\in \mathbb{R}^{C \times H \times W}}), \tag{5}$$

where $\mathcal{F}(\cdot)$ represents the simple convolution and avgpooling operation to estimate scaling factors $\mathcal{S}^{\in \mathbb{R}^{C \times H \times W \times 2}}$ and biases $\mathcal{B}^{\in \mathbb{R}^{C \times H \times W \times 2}}$ (last dimension denotes x-axis and y-axis coordinates). We use them to transform the original coordinates of the feature map by multiplication and addition:

$$Coords^{T}(x,y) = \mathcal{G}(\underbrace{Coords^{O}(x,y) \times \mathcal{S} + \mathcal{B}}_{Coordinate \ Transformation}), \quad (6)$$

scaling factors and biases change the sampling location for each patch. Coords $^T(x,y)$ denotes the coordinates of sparse sampling from the global feature, which is leveraged to the local patch $\mathcal{X}_i^{S\in\mathbb{R}^{C\times\frac{H}{\mathcal{M}}\times\frac{H}{\mathcal{M}}}}$ (i denotes the i-th patch of \mathcal{M}^2 patches) after carrying out the function \mathcal{G} of $torch.nn.functional.grid_sample$, as shown in Fig.3 (c). We utilize the information obtained through global sparse sampling to match each degraded patches for corresponding degradation modeling and propose a novel attention mech-

anism, dubbed Sparse Sampling Attention (SSA):

$$SSA = \mathbf{Softmax} \left(\frac{\mathcal{Q}_i^P \mathcal{K}_i^{S^T}}{\sqrt{\mathcal{D}}} + p \right) \mathcal{V}_i^S, \tag{7}$$

where Q_i^P denotes the queries projected from original feature of *i*-th patch. \mathcal{K}_i^S and \mathcal{V}_i^S are obtained from global sampling feature. \mathcal{D} means the dimension number and p is the position embedding like [42].

Uncertainty map driven: Drawing inspiration from the obvious representation of deteriorated regions in the uncertainty map, we aim to incorporate the uncertainty map as an explicit constraint to restrict the level of attention towards the degradations in the sparse sampling procedure, to ensure the modeling of the degradation relationships. The operation is presented in Fig.4.

More specifically, with regard to the uncertain map $\mathcal{U}^{\in \mathbb{R}^{C \times H \times W}}$, we employ a ranking strategy to construct a constraint matrix $\mathcal{C}^{\in \mathbb{R}^{C \times H \times W}}$, which serves as a means of constraining the sampling process:

$$\left[\mathcal{C}^{n}(\mathcal{U}^{n})\right]_{xy} = \begin{cases} 1 & \mathcal{U}_{xy}^{n} \ge \mathcal{U}^{n} \text{ of rank } \gamma \\ \beta & \text{otherwise} \end{cases}, \tag{8}$$

where β and γ are the constraint factor and a threshold value of n-th dimension. Such a constraint matrix contains crucial cues from the uncertainty map with almost no computational overhead, and we utilize it to regularize our modeling of degradation relationships. The Eq.5 is further optimized as:

$$\mathcal{S}^{U}, \mathcal{B}^{U} = \mathcal{F}(\mathcal{X}^{\in \mathbb{R}^{C \times H \times W}} \times \mathcal{C}_{xy}), \tag{9}$$

wherein \times represents the element-wise multiplication. The β of \mathcal{C}_{xy} reduces the influence of irrelevant background areas in multiplication form. \mathcal{S}^U and \mathcal{B}^U are leveraged to obtain robust coordinates via Eq.6, which promotes the global sparse sampling while mitigating the interference of the background region. Thereby it facilitates the network to concentrate on degradation relationship modeling.

Our visualization is depicted in Fig.5. As we expected, the sampled red points adaptively have related degradation situations with the target point (see 8×8 yellow window). The sparse sampling strategy with uncertainty helps model the relation between local and long-range correlation degradations. Additionally, The most concentration of sampled pixels in a larger area maintains some semantic information and coherence, despite being sampled at a distance.

Discussion I: The merits of our sparse sampling compared with previous related work for image restoration. Compared to the latest sparse attention [71], which permitted each token to interact with a limited number of tokens, and with a fixed interval size. However, it still involved a manually designed mechanism. In complex rainy

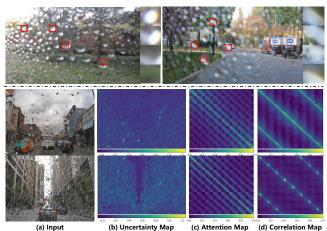


Figure 6: **Top row**: Our motivation about needing to strengthen the network to exploit non-degradation regions. Most information is lost due to the complicated rain degradations in the real world, so degradation-free information is needed to reconstruct the clean area. **Bottom row**: Visualizations on uncertainty map, correlation map and self-attention map. The attention points of the correlation map and the self-attention map differ. We can utilize the correlation map to direct the network's attention towards areas with significant differences, thus enhancing the restoration process through self-attention.

scenes, such an approach cannot flexibly capture degradation information from different locations. Our design aims to enable the network to learn the coordinates that can sample degradation information from any position, leading to an enhanced modeling performance of the degradation relationships and network flexibility.

Discussion II: uncertainty driven compared with prior paradigm and rain mask. Regarding uncertainty, the previous UMRL [63] approach used the uncertainty to optimize the rain streak map based on the physical model of the rain streak. Still, it only focused on optimizing the final map, ignoring the network's learning of the intermediate features. Our method uses uncertainty explicitly to drive the network to provide motivation-driven constraints and optimization for the degradation modeling and local reconstruction processes. Compared to the learned rain mask needed GT [46], i) uncertainty map has a theoretical unsupervised loss for practicing. ii). It outperforms the rain mask in representing the network's focus on intricate rain areas beyond mere location. iii). For large-area raindrops with a complicated physical model, it is difficult to learn a rain mask, but the uncertainty map can solve it well by using the discriminative representation of degradations.

3.1.2 Local Reconstruction with Correlation Ranking

In rain scenes, information in locally degraded regions is often obscured by rain streaks or raindrops, making it difficult to restore, see Fig.6. To address this issue, it is vital to leverage clean cues in the rain-free area. Building on the discriminative representation of degraded areas and

other regions in the uncertainty map, we propose using the uncertainty map to generate a correlation map. This map explicitly adjusts the attention map through a ranking approach, as shown in Fig.4 and Fig.3(b), which promotes the network to better leverage clean cues for reconstruction in the form of Query-Key.

We begin by partitioning uncertainty map $\mathcal{U}^{\in \mathbb{R}^{C \times H \times W}}$ into local patches $\mathcal{U}^{P \in \mathbb{R}^{C \times \frac{H}{M} \times \frac{H}{M}}}$ that correspond to those patches in the feature map. The presence of discriminative disparities within each patch of the uncertainty map motivates us to calculate the correlation map (\mathcal{CR}) between them:

$$CR_i = \mathcal{U}_i^P \times \mathcal{U}_i^{P^{\mathsf{T}}}.$$
 (10)

Upon obtaining the correlation map, our purpose is to leverage the degradation-free region to facilitate the restoration process of the degraded areas during image reconstruction. Significant differences (low correlation) between degradations and background in the uncertainty map can be considered a prompt, promoting the network to use clean cues from the background for local reconstruction. To this end, we modulate the self-attention map by selecting the low-correlation regions in the correlation map:

$$LR = \mathbf{Softmax} \left(\frac{\mathcal{Q}_i^P \mathcal{K}_i^{P^T}}{\sqrt{\mathcal{D}}} \times \underbrace{\left[-\alpha \mathbf{\Sigma}_i + (1+\alpha) \right] + p}_{\mathbf{Modulation \ Processing}} \right) \mathcal{V}_i^P,$$
(11)

where α is a modulation factor. The Σ is acquired via the Top k ranking approach, which can be expressed as follows:

$$\left[\mathbf{\Sigma}_{i}(\mathcal{CR}_{i})\right]_{xy} = \begin{cases} 1 & (\mathcal{CR}_{i})_{xy} \in \text{Top } \mathbf{k}(\text{ row } y) \\ 0 & \text{otherwise} \end{cases} . \quad (12)$$

In the experiments section, the key parameters of the above used are further studied. About our image reconstruction module, the self-attention FFNs are identical to vanilla vision transformer [13].

4. Loss Function

Our UDR-S²Former network will predict the derained result and an uncertainty map. Hence, the total loss of our network is defined as follows:

$$\mathcal{L}_{total} = \lambda_1 \mathcal{L}_{psnr}(\mathcal{B}_{pre}, \mathcal{B}_{gt}) + \lambda_2 \mathcal{L}_{perceptual}(\mathcal{B}_{pre}, \mathcal{B}_{gt}) + \lambda_3 \mathcal{L}_{UDL}(\mathcal{B}_{pre}, \mathcal{U}),$$
(13)

where \mathcal{B}_{pre} and \mathcal{B}_{gt} denote the predicted result of image deraining and the corresponding ground truth. \mathcal{U} denotes the predicted uncertainty map. \mathcal{L}_{psnr} and $\mathcal{L}_{perceptual}$ are the PSNR and perceptual losses, see [6,7]. \mathcal{L}_{UDL} denotes the uncertainty loss, see [44,53] for its definition. λ_1 , λ_2 and λ_3 are empirically set to 1, 0.2 and 1.

Table 1: Quantitative results compared with SOTA methods on the Rain200H [61] and Rain200L [61] datasets. Underline and bold indicate the first and second best results.

Method	Rain200)H [61]	Rain200L [61]			
Method	PSNR ↑	SSIM ↑	PSNR ↑	SSIM ↑		
GMM [38]	14.71	0.430	28.99	0.875		
JCAS [18]	14.87	0.471	30.05	0.897		
DDN [15]	26.36	0.803	34.93	0.958		
NLEDN [35]	29.51	0.891	38.56	0.980 0.959		
RESCAN [37]	27.45	0.821	35.08			
PreNet [50]	29.04	0.890	37.12	0.976		
UMRL [63]	28.71	0.887	36.43	0.973		
JORDER-E [60]	28.58	0.876	36.90	0.973		
MSPFN [28]	29.66	0.890	39.48	0.984		
CCN [48]	29.99	0.914	38.26	0.981		
MPRNet [69]	30.76	0.908	39.89	0.985		
DGUNet [43]	30.85	0.911	40.23	0.986		
Uformer [57]	30.80	0.911	40.20	0.986		
Restormer [68]	31.39	0.916	40.58	0.987		
IDT [58]	32.10	0.934	40.74	0.988		
NAFNet [5]	30.98	0.912	40.45	0.987		
UDR-S ² Former	32.59 ↑0.49	0.937 ↑0.003	40.96 ↑0.22	0.989 ↑0.001		

5. Experiments

5.1. Implementaion Details

Our UDR-S²Former model utilizes a 5-level encoderdecoder architecture. Within this architecture, the number of channel dimensions increases to $\{16, 32, 64, 128, 256\}$ across levels 1 to 5. Additionally, the Feature Extraction stage contains $\{4, 6, 7, 8\}$ convolutional blocks, while the transformer block number in the latent layer is 8, with 16 heads. Regarding reconstruction, we employ $\{3, 6, 7, 8\}$ Image Reconstruction Modules, composed alternately of Sparse Sampling Attention and Local Reconstruction, with $\{1, 2, 4, 8\}$ heads. The window size is fixed at 8×8. Finally, we set the constraint factor β , threshold value γ , modulation factor α , and the k value for the ranking strategy to 0.6, 0.8, 0.2, and 0.8, respectively. For the self-attention mechanism in this paper, we all use multi-head self-attention, which is consistent with vanilla ViT [13]. Additionally, during the last image reconstruction module of each stage, we convert the output feature and corresponding uncertainty map into the final image format, and the \mathcal{L}_{UDL} is utilized to supervise the learning process of uncertainty map.

During the training phase, we employed the Adam optimizer with initial momentum $\beta_1=0.9$ and $\beta_1=0.999$. We initially set the learning rate to 0.0003 and utilized a cyclic learning rate adjustment strategy, whereby the maximum learning rate is set to 0.00036. We trained our model with a data augmentation strategy that included randomly cropping 256×256 patches and using horizontal flipping and random image rotation to a fixed angle. Our training process involved 6×10^5 steps. To leverage perceptual loss, we used the first and third layers of VGG19 [51]. Our model is implemented using PyTorch [45] and the RTX 3090 GPU.

5.2. Evaluation Metrics and Datasets

Evaluation Metrics. In accordance with prior deraining methodologies [48, 58], follow [16, 17], the performance of the model is evaluated using PSNR [25] and SSIM [56]. As suggested in [48, 61], the assessment of PSNR and SSIM is based on the luminance channel, which refers to the Y

channel of the YCbCr space.

Rain Streak Datasets. In order to evaluate the effectiveness of our rain streak removal method, we follow the strategy of previous work [48] and select two benchmark datasets, namely Rain200H and Rain200L [61]. Both two datasets have 1800 synthetic images for training and 200 images for testing.

Raindrop Datasets. We also evaluate our method in a raindrop dataset (i.e., AGAN-Data) collected by Qian *et al.* [47]. AGAN-Data has 861 images for training and 58 images for testing.

Raindrops and Rain Streak Datasets. Our paper aims to develop a methodology that effectively addresses the challenges posed by the presence of large-area raindrops and complex rain streaks. To evaluate the proposed approach, we utilize the RainDS benchmark dataset [48], which includes both real-world and synthetic images, dubbed as RainDS-Real and RainDS-Syn, respectively. These datasets contain images of scenes that include rain streaks only (RS), raindrops only (RD), or both(RDS). RainDS-Syn has 3600 image pairs, with 3000 images used for training and the remaining 600 images for testing. Meanwhile, RainDS-Real comprises of 750 images, with 450 images for training and 300 images for evaluation.

5.3. Experimental Evaluation on Benchmarks

Compared Methods. Regarding removing raindrops and rain streaks in images, we conduct extensive experiments to compare various algorithms that can be used for image rain removal. (i) We compare previous SOTA methods (including GMM [38], JCAS [18], DDN [15], NLEDN [35], RESCAN [37], PreNet [50], UMRL [63], JORDER-E [60], MSPFN [28], CCN [48], IDT [58]). (ii) We also compare our network against universal image restoration methods, including MPRNet [69], DGUNet [43], Uformer [57], Restormer [68], NAFNet [5]). For the specific raindrop removal dataset, we compare against Eigen's model [14], Pix2Pix [26], AttentGAN [47], Quan's network [49], CCN [48], and IDT [58]. In the absence of pre-trained models, we conduct model retraining by utilizing publicly available code and subsequently evaluate the best model performance on test datasets to ensure a fair comparison.

Quantitative Comparison. Tables 1, 2, and 3 reports the quantitative results of our network and state-of-the-art methods on four benchmark datasets, which are Rain200H, Rain200L, RainDS, and AGAN-Data. As demonstrated in these Tables, our approach delivers superior metric results over compared state-of-the-art (SOTA) methods for single rain streaks or raindrop degradations. Moreover, by incorporating uncertainty to steer the network's attention towards challenging degradations, our method outperforms the IDT algorithm by 0.49dB, 0.22dB and 1.01dB on the Rain200H [61], Rain200L [61] datasets and AGAN-Data [47], while significantly outperforming previ-




Figure 7: Visual comparisons of removal for raindrops and rain streaks from RainDS-Syn [48] dataset. Zoom it for a better illustration.

Table 2: Quantitative comparisons of various SOTA approaches on the RainDS [48] benchmark. Our proposed method outperforms all other approaches on both synthetic and real-world datasets, including all types of precipitation (i.e., rain streaks (RS), raindrops (RD), and a combination of both (RDS)). The results are indicated in bold and underline, representing the first and second-best performances, respectively. ↑ means the higher is better. The #GFLOPs are calculated by 256×256 image resolution for a fair comparison.

		RainDS-Syn						RainDS-Real							
Method	Venue	RS		RD		RDS		RS		RD		RDS		#Param #GFLOPs	
		PSNR ↑	SSIM ↑	PSNR ↑	SSIM ↑	PSNR ↑	SSIM ↑	PSNR ↑	SSIM ↑	PSNR ↑	SSIM ↑	PSNR ↑	SSIM ↑		
GMM [38]	CVPR'2016	26.66	0.781	23.04	0.793	21.50	0.669	23.73	0.560	18.60	0.554	21.35	0.576	-	-
JCAS [18]	ICCV'2017	26.46	0.786	23.15	0.811	20.91	0.671	24.04	0.556	18.18	0.555	21.22	0.585	-	-
DDN [15]	CVPR'2017	30.41	0.869	27.92	0.885	26.85	0.796	24.85	0.683	23.12	0.642	22.47	0.606	-	-
NLEDN [35]	ACMMM'2018	36.24	0.958	34.87	0.957	32.13	0.917	27.02	0.723	24.71	0.671	24.06	0.650	-	-
RESCAN [37]	ECCV'2018	30.99	0.887	29.90	0.907	27.43	0.818	26.70	0.683	24.23	0.637	23.23	0.587	0.15M	32.32G
PreNet [50]	CVPR'2019	36.63	0.968	34.58	0.964	32.21	0.934	26.43	0.729	24.42	0.679	23.57	0.649	0.17M	66.58G
UMRL [63]	CVPR'2019	35.76	0.962	33.59	0.958	31.57	0.929	25.89	0.726	23.93	0.676	23.01	0.647	0.98M	16.50G
JORDER-E [60]	TPAMI'2019	33.65	0.925	33.51	0.944	30.05	0.870	26.56	0.713	24.34	0.662	23.54	0.629	4.17M	273.68G
MSPFN [28]	CVPR'2020	38.61	0.975	36.93	0.973	34.08	0.947	26.45	0.727	24.49	0.681	24.11	0.651	21.00M	708.44G
CCN [48]	CVPR'2021	39.17	0.981	37.30	0.976	34.79	0.957	27.46	0.737	25.14	0.701	24.93	0.679	3.75M	245.85G
MPRNet [69]	CVPR'2021	40.81	0.981	37.03	0.972	34.99	0.956	27.29	0.736	25.26	0.701	24.96	0.681	3.64M	148.55G
DGUNet [43]	CVPR'2022	41.09	0.983	37.56	0.975	35.34	0.959	27.52	0.737	25.33	0.702	24.99	0.683	12.18M	199.74G
Uformer [57]	CVPR'2022	40.69	0.972	37.08	0.966	34.99	0.954	26.89	0.730	25.31	0.701	24.83	0.686	20.63M	43.86G
Restormer [68]	CVPR'2022(Oral)	41.42	0.980	38.78	0.976	36.08	0.961	27.39	0.742	25.38	0.702	24.92	0.685	26.10M	140.99G
IDT [58]	TPAMI'2022	41.61	0.983	39.09	0.980	36.23	0.960	27.51	0.743	25.67	0.706	24.99	0.689	16.00M	61.90G
NAFNet [5]	ECCV'2022	40.39	0.972	37.23	0.974	34.99	0.957	27.49	0.729	25.23	0.701	24.64	0.663	40.60M	16.19G
UDR-S ² Former (Ours)	ICCV'2023	42.39 ↑0.78	0.988 ↑0.005	39.78 ↑0.69	0.983 ↑0.003	36.91 ↑0.68	0.966 ↑0.006	27.90 ↑0.39	0.745 ↑0.002	26.01 ↑0.34	0.709 ↑0.003	25.52 ↑0.53	0.691 ↑0.0	2 8.53M	21.58G

Table 3: Quantitative results compared with SOTA methods on the AGAN-Data [47]. Red and blue indicate the first and second best results.

Method	PSNR↑	SSIM↑
(ICCV'2013)Eigen's model [14]	21.31	0.757
(CVPR2017)Pix2Pix [26]	27.20	0.836
(CVPR'2018)AttenGAN [47]	31.59	0.917
(ICCV'2019)Quan's network [49]	31.37	0.918
(CVPR'2021)CCN [48]	31.34	0.929
(TPAMI'2022)IDT [58]	31.63	0.936
UDR-S ² Former	32.64	0.943

ous uncertainty-based [63] methods. Table 2 demonstrates that our approach surpasses all prior designs for jointly removing rain streaks and raindrops. While networks like Restormer [68] and IDT [58] can model long-distance dependencies sufficiently, our method is able to effectively model complex degradation relationships in rain-dominated landscapes (i.e., raindrops and rain streaks both) with uncertainty. Additionally, sparse sampling further facilitates the network's ability to obtain crucial global degradation information at a low cost, see Table 2. Based on the indicators,

our approach exhibits a significant advantage over the latest designs, including Restormer (36.08PSNR \rightarrow 36.91PSNR) and IDT (36.23PSNR \rightarrow 36.91PSNR), in both real-world and synthetic datasets. Additionally, we also present the comparison of speed and memory cost in the supplementary material to further demonstrate our superiority.

Visual Comparison. We present the comparisons of the visual effects in Fig.7-9. As depicted in the figures, we observe that in a scene containing rain streaks and raindrops, the scene information is either occluded by a broad range of raindrops or masked by dense rain streaks of varying scales. Other approaches either struggle to remove complex degradations or significantly compromise image details. Our approach leverages degradation relationship modeling to facilitate image restoration, and utilizes the clean information to recover intricate rain degradations. The resulting output exhibits higher fidelity with the more accurate restoration of great details. In real-world scenarios, our method enables the removal of various forms of degradation while recovering fine details, outperforming previous methods.




Figure 8: Visual results for real-world sample of RainDS-Real [48] dataset.




Figure 9: Visual results for real-world sample of RainDS-Real [48] dataset, Please zoom it for a better illustration.




Figure 10: About the ablation experiments of the parameter β , γ , α and k, the vertical axis is the PSNR metric.

6. Ablation Studies

To validate the effectiveness of our proposed design, we performed ablation experiments on UDR-S²Former. To this end, we utilized the training dataset of RainDS-Syn [48] for training our model, and evaluated its performance on the RDS scenes of the corresponding testing set. The experimental settings are kept consistent with the aforementioned ones. In the subsequent sections, we analyze the individual contributions of each module toward the performance.

6.1. Effectiveness of Image Reconstruction Module

Ablation researches of parameters mentioned in IRM. Our ablation studies involve thorough research of the parameters employed in the method, and we have depicted the results in Fig.10. As demonstrated, the optimal value for each parameter lies within a particular range, which can be attributed to our initial design motivation holding theoretical significance within that range.

Improvements of Sparse Sampling Attention (SSA) in IRM. We conducted a comparison of our sparse sampling

attention with sparse attention in ART [71] (SA), window-based self-attention [58] (WSA), and channel-dimension self-attention [68] (CSA). The results are shown in Table 4. It demonstrates that sparse sampling attention performs significantly better than previous designs, underscoring the importance of incorporating degradation information by adaptive sampling from a global perspective for the unified removal of complex rain scenes.

Table 4: Ablation studies on Table 5: Ablation studies on SSA (§3.1.1). UDR. (§3.1.1 and 3.1.2).

S	SA (§3.	.1.1).			U	UDR. (§3.1.1 and 3.1.2).				
	Setting	Model	PSNR	SSIM		Setting	Model	PSNR	SSIM	
	i	SA [71]	36.39	0.962		i	SSA w/o UD	36.25	0.960	
	ii	WSA [58]	36.15	0.959		ii	SSA w/o RS	36.29	0.961	
						iii	LR w/o UD	36.33	0.962	
	iii	CSA [68]	36.23	0.960		iv	LR w/o RS	36.45	0.963	
	iv	SSA (Ours)	<u>36.91</u>	0.966		v	Ours	36.91	0.966	

Gains of Uncertainty-Driven Ranking (UDR). In this section, we perform ablation studies of our uncertainty driven (UD) and ranking strategies (RS). The results in Table 5 demonstrate that leveraging uncertainty can effectively constrain the process of sparse sampling and facilitate the network to recover locally degraded regions. However, using uncertainty maps directly without employing a ranking strategy leads to a significant drop in performance, due to the lack of using explicit properties of uncertainty maps.

7. Conclusion

In this paper, we present a sparse sampling transformer with the uncertainty-driven ranking that removes rain streaks and raindrops in a unified approach. Our approach employs sparse sampling self-attention to effectively capture global degradation relationships in an adaptive manner. We explicitly leverage the uncertainty map via a ranking strategy to constrain the sampling process and facilitate local reconstruction. Our method achieves SOTA results while requiring minimal computational overhead, showcasing its superiority over existing approaches.

Acknowledgment. This work was supported by Guangzhou Municipal Science and Technology Project (Grant No. 2023A03J0671), and the National Natural Science Foundation of China (Grant No. 61902275).

References

- [1] Vijay Badrinarayanan, Alex Kendall, and Roberto Cipolla. Segnet: A deep convolutional encoder-decoder architecture for image segmentation. *IEEE transactions on pattern analysis and machine intelligence*, 39(12):2481–2495, 2017. 3
- [2] Jie Chang, Zhonghao Lan, Changmao Cheng, and Yichen Wei. Data uncertainty learning in face recognition. In *Proceedings of the IEEE/CVF conference on computer vision and pattern recognition*, pages 5710–5719, 2020. 1, 3
- [3] Haoyu Chen, Jinjin Gu, Yihao Liu, Salma Abdel Magid, Chao Dong, Qiong Wang, Hanspeter Pfister, and Lei Zhu. Masked image training for generalizable deep image denoising. In Proceedings of the IEEE/CVF Conference on Computer Vision and Pattern Recognition, pages 1692–1703, 2023. 3
- [4] Haoyu Chen, Jinjin Gu, and Zhi Zhang. Attention in attention network for image super-resolution. arXiv preprint arXiv:2104.09497, 2021. 3
- [5] Liangyu Chen, Xiaojie Chu, Xiangyu Zhang, and Jian Sun. Simple baselines for image restoration. In *European Conference on Computer Vision*, pages 17–33. Springer, 2022. 7, 8
- [6] Liangyu Chen, Xin Lu, Jie Zhang, Xiaojie Chu, and Chengpeng Chen. Hinet: Half instance normalization network for image restoration. In *Proceedings of the IEEE/CVF Con*ference on Computer Vision and Pattern Recognition, pages 182–192, 2021. 6
- [7] Sixiang Chen, Tian Ye, Yun Liu, and Erkang Chen. Dualformer: Hybrid self-attention transformer for efficient image restoration. *arXiv preprint arXiv:2210.01069*, 2022. 3, 6
- [8] Sixiang Chen, Tian Ye, Yun Liu, Erkang Chen, Jun Shi, and Jingchun Zhou. Snowformer: Scale-aware transformer via context interaction for single image desnowing. arXiv preprint arXiv:2208.09703, 2022. 2
- [9] Sixiang Chen, Tian Ye, Yun Liu, Taodong Liao, Yi Ye, and Erkang Chen. Msp-former: Multi-scale projection transformer for single image desnowing. *arXiv preprint* arXiv:2207.05621, 2022. 2
- [10] Sixiang Chen, Tian Ye, Jun Shi, Yun Liu, JingXia Jiang, Erkang Chen, and Peng Chen. Dehrformer: Real-time transformer for depth estimation and haze removal from varicolored haze scenes. In ICASSP 2023-2023 IEEE International Conference on Acoustics, Speech and Signal Processing (ICASSP), pages 1–5. IEEE, 2023. 3
- [11] Xiang Chen, Hao Li, Mingqiang Li, and Jinshan Pan. Learning a sparse transformer network for effective image deraining. In *Proceedings of the IEEE/CVF Conference on Computer Vision and Pattern Recognition*, pages 5896–5905, 2023. 1
- [12] Sen Deng, Mingqiang Wei, Jun Wang, Yidan Feng, Luming Liang, Haoran Xie, Fu Lee Wang, and Meng Wang. Detailrecovery image deraining via context aggregation networks. In Proceedings of the IEEE/CVF conference on computer vision and pattern recognition, pages 14560–14569, 2020. 1
- [13] Alexey Dosovitskiy, Lucas Beyer, Alexander Kolesnikov, Dirk Weissenborn, Xiaohua Zhai, Thomas Unterthiner,

- Mostafa Dehghani, Matthias Minderer, Georg Heigold, Sylvain Gelly, et al. An image is worth 16x16 words: Transformers for image recognition at scale. *arXiv preprint arXiv:2010.11929*, 2020. 6, 7
- [14] David Eigen, Dilip Krishnan, and Rob Fergus. Restoring an image taken through a window covered with dirt or rain. In Proceedings of the IEEE international conference on computer vision, pages 633–640, 2013. 3, 7, 8
- [15] Xueyang Fu, Jiabin Huang, Delu Zeng, Yue Huang, Xinghao Ding, and John Paisley. Removing rain from single images via a deep detail network. In *Proceedings of the IEEE conference on computer vision and pattern recognition*, pages 3855–3863, 2017. 7, 8
- [16] Jinjin Gu, Haoming Cai, Haoyu Chen, Xiaoxing Ye, Jimmy Ren, and Chao Dong. Image quality assessment for perceptual image restoration: A new dataset, benchmark and metric. arXiv preprint arXiv:2011.15002, 2020. 7
- [17] Jinjin Gu, Haoming Cai, Haoyu Chen, Xiaoxing Ye, Jimmy Ren, and Chao Dong. Pipal: a large-scale image quality assessment dataset for perceptual image restoration. In *European Conference on Computer Vision*, pages 633–651. Springer, 2020. 7
- [18] Shuhang Gu, Deyu Meng, Wangmeng Zuo, and Lei Zhang. Joint convolutional analysis and synthesis sparse representation for single image layer separation. In *Proceedings of the IEEE International Conference on Computer Vision*, pages 1708–1716, 2017. 7, 8
- [19] Ming Hong, Jianzhuang Liu, Cuihua Li, and Yanyun Qu. Uncertainty-driven dehazing network. In *Proceedings of the AAAI Conference on Artificial Intelligence*, volume 36, pages 906–913, 2022. 2, 3
- [20] Jie Huang, Yajing Liu, Feng Zhao, Keyu Yan, Jinghao Zhang, Yukun Huang, Man Zhou, and Zhiwei Xiong. Deep fourier-based exposure correction network with spatial-frequency interaction. In *European Conference on Computer Vision*, pages 163–180. Springer, 2022. 3
- [21] Jie Huang, Zhiwei Xiong, Xueyang Fu, Dong Liu, and Zheng-Jun Zha. Hybrid image enhancement with progressive laplacian enhancing unit. In *Proceedings of the* 27th ACM International Conference on Multimedia, page 1614–1622, 2019. 3
- [22] Jie Huang, Feng Zhao, Man Zhou, Jie Xiao, Naishan Zheng, Kaiwen Zheng, and Zhiwei Xiong. Learning sample relationship for exposure correction. In *Proceedings of the IEEE/CVF Conference on Computer Vision and Pattern Recognition (CVPR)*, pages 9904–9913, June 2023. 3
- [23] Jie Huang, Man Zhou, Yajing Liu, Mingde Yao, Feng Zhao, and Zhiwei Xiong. Exposure-consistency representation learning for exposure correction. In *Proceedings of the* 30th ACM International Conference on Multimedia, page 6309–6317, 2022. 3
- [24] Jie Huang, Pengfei Zhu, Mingrui Geng, Jiewen Ran, Xingguang Zhou, Chen Xing, Pengfei Wan, and Xiangyang Ji. Range scaling global u-net for perceptual image enhancement on mobile devices. In *Proceedings of the European Conference on Computer Vision (ECCV) Workshops*, September 2018. 3

- [25] Quan Huynh-Thu and Mohammed Ghanbari. Scope of validity of psnr in image/video quality assessment. *Electronics letters*, 44(13):800–801, 2008.
- [26] Phillip Isola, Jun-Yan Zhu, Tinghui Zhou, and Alexei A Efros. Image-to-image translation with conditional adversarial networks. In *Proceedings of the IEEE conference on* computer vision and pattern recognition, pages 1125–1134, 2017. 7, 8
- [27] Kui Jiang, Zhongyuan Wang, Chen Chen, Zheng Wang, Laizhong Cui, and Chia-Wen Lin. Magic elf: Image deraining meets association learning and transformer. arXiv preprint arXiv:2207.10455, 2022. 1
- [28] Kui Jiang, Zhongyuan Wang, Peng Yi, Chen Chen, Baojin Huang, Yimin Luo, Jiayi Ma, and Junjun Jiang. Multi-scale progressive fusion network for single image deraining. In Proceedings of the IEEE/CVF conference on computer vision and pattern recognition, pages 8346–8355, 2020. 2, 7,
- [29] Yeying Jin, Ruoteng Li, Wenhan Yang, and Robby T Tan. Estimating reflectance layer from a single image: Integrating reflectance guidance and shadow/specular aware learning. In *Proceedings of the AAAI Conference on Artificial Intelligence*, volume 37, pages 1069–1077, 2023. 3
- [30] Yeying Jin, Beibei Lin, Wending Yan, Wei Ye, Yuan Yuan, and Robby T. Tan. Enhancing visibility in nighttime haze images using guided apsf and gradient adaptive convolution, 2023. 2
- [31] Yeying Jin, Aashish Sharma, and Robby T Tan. Dc-shadownet: Single-image hard and soft shadow removal using unsupervised domain-classifier guided network. In *Proceedings of the IEEE/CVF International Conference on Computer Vision*, pages 5027–5036, 2021. 3
- [32] Yeying Jin, Wending Yan, Wenhan Yang, and Robby T Tan. Structure representation network and uncertainty feedback learning for dense non-uniform fog removal. In *Proceedings of the Asian Conference on Computer Vision*, pages 2041–2058, 2022. 3
- [33] Yeying Jin, Wenhan Yang, and Robby T Tan. Unsupervised night image enhancement: When layer decomposition meets light-effects suppression. In *European Conference on Computer Vision*, pages 404–421. Springer, 2022. 3
- [34] Alex Kendall and Yarin Gal. What uncertainties do we need in bayesian deep learning for computer vision? *Advances in neural information processing systems*, 30, 2017. 2, 3
- [35] Guanbin Li, Xiang He, Wei Zhang, Huiyou Chang, Le Dong, and Liang Lin. Non-locally enhanced encoder-decoder network for single image de-raining. In *Proceedings of the 26th ACM international conference on Multimedia*, pages 1056– 1064, 2018. 7, 8
- [36] Ruoteng Li, Loong-Fah Cheong, and Robby T Tan. Heavy rain image restoration: Integrating physics model and conditional adversarial learning. In *Proceedings of the IEEE/CVF conference on computer vision and pattern recognition*, pages 1633–1642, 2019. 1, 2
- [37] Xia Li, Jianlong Wu, Zhouchen Lin, Hong Liu, and Hongbin Zha. Recurrent squeeze-and-excitation context aggregation net for single image deraining. In *Proceedings of the Eu-*

- ropean conference on computer vision (ECCV), pages 254–269, 2018. 2, 7, 8
- [38] Yu Li, Robby T Tan, Xiaojie Guo, Jiangbo Lu, and Michael S Brown. Rain streak removal using layer priors. In *Proceedings of the IEEE conference on computer vision and pattern recognition*, pages 2736–2744, 2016. 7, 8
- [39] Jingyun Liang, Jiezhang Cao, Guolei Sun, Kai Zhang, Luc Van Gool, and Radu Timofte. Swinir: Image restoration using swin transformer. In *Proceedings of the IEEE/CVF Inter*national Conference on Computer Vision, pages 1833–1844, 2021. 3
- [40] Yuanchu Liang, Saeed Anwar, and Yang Liu. Drt: A lightweight single image deraining recursive transformer. In *Proceedings of the IEEE/CVF Conference on Computer Vision and Pattern Recognition*, pages 589–598, 2022. 1, 3
- [41] Yun Liu, Zhongsheng Yan, Sixiang Chen, Tian Ye, Wenqi Ren, and Erkang Chen. Nighthazeformer: Single nighttime haze removal using prior query transformer. *arXiv preprint arXiv:2305.09533*, 2023. 2
- [42] Ze Liu, Yutong Lin, Yue Cao, Han Hu, Yixuan Wei, Zheng Zhang, Stephen Lin, and Baining Guo. Swin transformer: Hierarchical vision transformer using shifted windows. In *Proceedings of the IEEE/CVF international conference on computer vision*, pages 10012–10022, 2021. 5
- [43] Chong Mou, Qian Wang, and Jian Zhang. Deep generalized unfolding networks for image restoration. In *Proceedings of* the IEEE/CVF Conference on Computer Vision and Pattern Recognition, pages 17399–17410, 2022. 7, 8
- [44] Qian Ning, Weisheng Dong, Xin Li, Jinjian Wu, and Guangming Shi. Uncertainty-driven loss for single image super-resolution. Advances in Neural Information Processing Systems, 34:16398–16409, 2021. 2, 3, 4, 6
- [45] Adam Paszke, Sam Gross, Francisco Massa, Adam Lerer, James Bradbury, Gregory Chanan, Trevor Killeen, Zeming Lin, Natalia Gimelshein, Luca Antiga, et al. Pytorch: An imperative style, high-performance deep learning library. Advances in neural information processing systems, 32, 2019.
- [46] Kuldeep Purohit, Maitreya Suin, AN Rajagopalan, and Vishnu Naresh Boddeti. Spatially-adaptive image restoration using distortion-guided networks. In *Proceedings of the IEEE/CVF International Conference on Computer Vision*, pages 2309–2319, 2021. 6
- [47] Rui Qian, Robby T Tan, Wenhan Yang, Jiajun Su, and Jiaying Liu. Attentive generative adversarial network for raindrop removal from a single image. In *Proceedings of the IEEE conference on computer vision and pattern recognition*, pages 2482–2491, 2018. 3, 7, 8
- [48] Ruijie Quan, Xin Yu, Yuanzhi Liang, and Yi Yang. Removing raindrops and rain streaks in one go. In *Proceedings of the IEEE/CVF Conference on Computer Vision and Pattern Recognition*, pages 9147–9156, 2021. 1, 2, 3, 7, 8, 9
- [49] Yuhui Quan, Shijie Deng, Yixin Chen, and Hui Ji. Deep learning for seeing through window with raindrops. In *Proceedings of the IEEE/CVF International Conference on Computer Vision*, pages 2463–2471, 2019. 1, 3, 7, 8
- [50] Dongwei Ren, Wangmeng Zuo, Qinghua Hu, Pengfei Zhu, and Deyu Meng. Progressive image deraining networks: A

- better and simpler baseline. In *Proceedings of the IEEE/CVF Conference on Computer Vision and Pattern Recognition*, pages 3937–3946, 2019. 1, 2, 3, 7, 8
- [51] Karen Simonyan and Andrew Zisserman. Very deep convolutional networks for large-scale image recognition. arXiv preprint arXiv:1409.1556, 2014. 7
- [52] Yuda Song, Zhuqing He, Hui Qian, and Xin Du. Vision transformers for single image dehazing. arXiv preprint arXiv:2204.03883, 2022. 3
- [53] Ming Tong, Yongzhen Wang, Peng Cui, Xuefeng Yan, and Mingqiang Wei. Semi-uformer: Semi-supervised uncertainty-aware transformer for image dehazing. *arXiv* preprint arXiv:2210.16057, 2022. 2, 3, 6
- [54] Jeya Maria Jose Valanarasu, Rajeev Yasarla, and Vishal M Patel. Transweather: Transformer-based restoration of images degraded by adverse weather conditions. In *Proceed*ings of the IEEE/CVF Conference on Computer Vision and Pattern Recognition, pages 2353–2363, 2022. 3
- [55] Tianyu Wang, Xin Yang, Ke Xu, Shaozhe Chen, Qiang Zhang, and Rynson WH Lau. Spatial attentive single-image deraining with a high quality real rain dataset. In *Proceedings of the IEEE/CVF Conference on Computer Vision and Pattern Recognition*, pages 12270–12279, 2019. 1, 2
- [56] Zhou Wang, Alan C Bovik, Hamid R Sheikh, and Eero P Simoncelli. Image quality assessment: from error visibility to structural similarity. *IEEE transactions on image processing*, 13(4):600–612, 2004. 7
- [57] Zhendong Wang, Xiaodong Cun, Jianmin Bao, Wengang Zhou, Jianzhuang Liu, and Houqiang Li. Uformer: A general u-shaped transformer for image restoration. In *Proceedings* of the IEEE/CVF Conference on Computer Vision and Pattern Recognition, pages 17683–17693, 2022. 1, 3, 7, 8
- [58] Jie Xiao, Xueyang Fu, Aiping Liu, Feng Wu, and Zheng-Jun Zha. Image de-raining transformer. *IEEE Transactions on Pattern Analysis and Machine Intelligence*, 2022. 1, 2, 3, 7, 8, 9
- [59] Ke Xu, Xin Tian, Xin Yang, Baocai Yin, and Rynson WH Lau. Intensity-aware single-image deraining with semantic and color regularization. *IEEE Transactions on Image Pro*cessing, 30:8497–8509, 2021. 2
- [60] Wenhan Yang, Robby T Tan, Jiashi Feng, Zongming Guo, Shuicheng Yan, and Jiaying Liu. Joint rain detection and removal from a single image with contextualized deep networks. *IEEE transactions on pattern analysis and machine* intelligence, 42(6):1377–1393, 2019. 7, 8
- [61] Wenhan Yang, Robby T Tan, Jiashi Feng, Jiaying Liu, Zongming Guo, and Shuicheng Yan. Deep joint rain detection and removal from a single image. In *Proceedings of the IEEE conference on computer vision and pattern recognition*, pages 1357–1366, 2017. 2, 7
- [62] Wenhan Yang, Robby T Tan, Jiashi Feng, Shiqi Wang, Bin Cheng, and Jiaying Liu. Recurrent multi-frame deraining: Combining physics guidance and adversarial learning. *IEEE Transactions on Pattern Analysis and Machine Intelligence*, 44(11):8569–8586, 2021. 1, 2
- [63] Rajeev Yasarla and Vishal M Patel. Uncertainty guided multi-scale residual learning-using a cycle spinning cnn for

- single image de-raining. In *Proceedings of the IEEE/CVF Conference on Computer Vision and Pattern Recognition*, pages 8405–8414, 2019. 2, 3, 6, 7, 8
- [64] Tian Ye, Yunchen Zhang, Mingchao Jiang, Liang Chen, Yun Liu, Sixiang Chen, and Erkang Chen. Perceiving and modeling density for image dehazing. In *European Conference on Computer Vision*, pages 130–145. Springer, 2022. 2
- [65] Shaodi You, Robby T Tan, Rei Kawakami, and Katsushi Ikeuchi. Adherent raindrop detection and removal in video. In Proceedings of the IEEE Conference on Computer Vision and Pattern Recognition, pages 1035–1042, 2013. 3
- [66] Hu Yu, Jie Huang, Yajing Liu, Qi Zhu, Man Zhou, and Feng Zhao. Source-free domain adaptation for real-world image dehazing. In *Proceedings of the 30th ACM International Conference on Multimedia*, page 6645–6654, 2022. 2
- [67] Hu Yu, Jie Huang, Yajing Liu, Qi Zhu, Man Zhou, and Feng Zhao. Source-free domain adaptation for real-world image dehazing. In *Proceedings of the 30th ACM International Conference on Multimedia*, page 6645–6654, 2022. 2
- [68] Syed Waqas Zamir, Aditya Arora, Salman Khan, Munawar Hayat, Fahad Shahbaz Khan, and Ming-Hsuan Yang. Restormer: Efficient transformer for high-resolution image restoration. In *Proceedings of the IEEE/CVF conference on computer vision and pattern recognition*, pages 5728–5739, 2022. 3, 7, 8, 9
- [69] Syed Waqas Zamir, Aditya Arora, Salman Khan, Munawar Hayat, Fahad Shahbaz Khan, Ming-Hsuan Yang, and Ling Shao. Multi-stage progressive image restoration. In Proceedings of the IEEE/CVF Conference on Computer Vision and Pattern Recognition, pages 14821–14831, 2021. 7, 8
- [70] Hao Zhang, Feng Li, Shilong Liu, Lei Zhang, Hang Su, Jun Zhu, Lionel Ni, and Harry Shum. Dino: Detr with improved denoising anchor boxes for end-to-end object detection. In *International Conference on Learning Representations*, 2022. 1
- [71] Jiale Zhang, Yulun Zhang, Jinjin Gu, Yongbing Zhang, Linghe Kong, and Xin Yuan. Accurate image restoration with attention retractable transformer. *arXiv* preprint *arXiv*:2210.01427, 2022. 3, 5, 9
- [72] Kai Zhang, Wangmeng Zuo, and Lei Zhang. Ffdnet: Toward a fast and flexible solution for cnn-based image denoising. *IEEE Transactions on Image Processing*, 27(9):4608–4622, 2018. 4
- [73] man zhou, Hu Yu, Jie Huang, Feng Zhao, Jinwei Gu, Chen Change Loy, Deyu Meng, and Chongyi Li. Deep fourier up-sampling. In *Advances in Neural Information Processing Systems*, volume 35, pages 22995–23008. Curran Associates, Inc., 2022. 3
- [74] Lei Zhu, Zijun Deng, Xiaowei Hu, Haoran Xie, Xuemiao Xu, Jing Qin, and Pheng-Ann Heng. Learning gated non-local residual for single-image rain streak removal. *IEEE Transactions on Circuits and Systems for Video Technology*, 31(6):2147–2159, 2020. 2
- [75] Lei Zhu, Chi-Wing Fu, Dani Lischinski, and Pheng-Ann Heng. Joint bi-layer optimization for single-image rain streak removal. In *Proceedings of the IEEE international* conference on computer vision, pages 2526–2534, 2017.