PathFusion: Path-Consistent Lidar-Camera Deep Feature Fusion

Lemeng Wu¹ Dilin Wang¹ Meng Li² Yunyang Xiong¹ Raghuraman Krishnamoorthi¹ Qiang Liu³ Vikas Chandra¹

¹ Meta Reality Labs ² Peking University ³ University of Texas at Austin

{lmwu, wdilin, yunyang, raghuraman, vchandra}@meta.com, meng.li@pku.edu.cn, lqiang@cs.utexas.edu

Abstract

Fusing 3D LiDAR features with 2D camera features is a promising technique for enhancing the accuracy of 3D detection, thanks to their complementary physical properties. While most of the existing methods focus on directly fusing camera features with raw LiDAR point clouds or shallowlevel 3D features, it is observed that directly combining 2D and 3D features in deeper layers actually leads to a decrease in accuracy due to feature misalignment. The misalignment, which stems from the aggregation of features learned from large receptive fields, becomes increasingly more severe as we delve into deeper layers. In this paper, we propose Path-Fusion as a solution to enable the alignment of semantically coherent LiDAR-camera deep feature fusion. PathFusion introduces a path consistency loss at multiple stages within the network, encouraging the 2D backbone and its fusion path to transform 2D features in a way that aligns semantically with the transformation of the 3D backbone. This ensures semantic consistency between 2D and 3D features, even in deeper layers, and amplifies the usage of the network's learning capacity. We apply PathFusion to improve a prior-art fusion baseline, Focals Conv, and observe an improvement of over 1.2% in mAP on the nuScenes test split consistently with and without testing-time data augmentations, and moreover, PathFusion also improves KITTI AP_{3D} (R11) by about 0.6% on the moderate level.

1. Introduction

LiDARs and cameras are widely used in autonomous driving as they offer complementary information for 3D detection [e.g., 3, 13, 41]. While LiDAR point clouds capture better geometry information, they are limited by low resolution due to the power and hardware limitations. On the other hand, cameras capture dense and colored images, rich in semantic information, but typically lack the shape and depth details required for geometry reasoning. Consequently, recent methods [22, 23, 26, 42] propose fusing 2D and 3D features from LiDAR point clouds and camera images to enable accurate and robust 3D detection.

The fusion of LiDAR and camera necessitates the projection of features into a unified feature space. Previous studies have suggested either lifting 2D camera features into 3D space [e.g., 7, 10, 22, 42, 43] or aligning both 2D and 3D features within a shared representation space, such as bird'seve view (BEV) [e.g., 26, 31]. One important question for feature fusion is to select the correct fusion stage, and we illustrate popular choices in Figure 1. Figure 1 (a) showcases shallow fusion [7, 9, 42], where camera features are directly fused with raw LiDAR points or shallow LiDAR features. Although shallow fusion benefits from the alignment facilitated by LiDAR and camera calibration, it forces camera features to pass through multiple modules designed for 3D feature extraction instead of 2D camera processing [22], such as voxelization. In contrast, deep fusion [22, 52] in Figure 1 (b) enables more specialized LiDAR and camera feature processing. However, due to the typical voxelization of multiple LiDAR points together, followed by aggregation with neighboring voxels prior to fusion, a single voxel may correspond to camera features derived from a large region (e.g., a union of foreground and background), leading to large ambiguity in feature alignment. This misalignment tends to have a notable negative impact on the overall network accuracy, often motivating many of the existing works to lean towards opting for shallow fusion [7].

In this paper, we introduce PathFusion, a method designed to enhance the fusion of deep LiDAR and camera features. As depicted in Figure 1 (c), our method works by constructing multiple fusion paths connecting 2D and 3D features. Starting from the same 2D camera features, our consistency loss enforces the feature produced by the 2D branch (e.g., the red path in Figure 1 (c)) to match the feature produced by the 3D branch (e.g., the blue path in Figure 1 (c)). Note that this is different from directly minimizing the difference between 2D and 3D, as they stem from different modalities and cannot be easily matched. Instead, our method traverses the same 2D inputs via the 2D branch to learn features that align with the 3D branch. Through simple mathematical

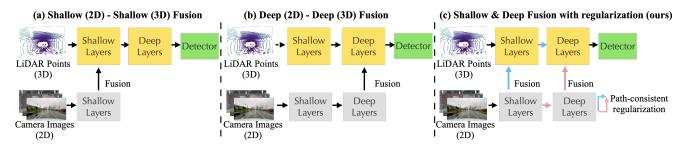


Figure 1. Overview of three different strategies to fuse the camera and LiDAR features: (a) Shallow fusion accurately fuses the 2D feature with the shallow 3D feature; (b) Deep fusion involves projecting the 2D features into the 3D feature space.; (c) Our method introduces the path consistency loss to mitigate the issue of feature misalignment.

induction, it's easy to see the network trained in this manner will yield semantically aligned features across the network.

Meanwhile, in contrast to prior approaches that propose new model architectures [e.g., 1, 22, 56] or new surrogate tasks [31], our work offers a fresh perspective by focusing on training regularization, which can be seamlessly integrated into existing methods. In particular, we apply our method to FocalConv [7] and expand its shallow fusion into deep fusion, demonstrating consistent improvements in accuracy. Specifically, when compared to FocalConv, PathFusion achieves a 0.62% improvement in AP_{3D} (R11) on the KITTI dataset, along with a 1.2% increase in mAP and a 0.7% enhancement in NDS on the nuScenes test set.

2. Related Work

3D Object Detection with LiDAR or Camera The goal of 3D object detection is to predict the 3D bounding box. Methods based on LiDAR mainly involve encoding the raw LiDAR point clouds [34, 35], or voxelizing them into sparse voxels [68]. Building upon these 3D features, a variety of single-stage and two-stage 3D detection approaches [2, 11, 14, 20, 38–40, 47, 53, 53, 55, 58, 64] have been proposed to predict the 3D bounding boxes of the target objects.

Another series of works focus on camera-based methods, wherein single-view or multi-view images are encoded using 2D backbones like ResNet [15]. Due to the absence of depth information, 2D-to-3D detection heads are developed to augment 2D features with implicitly or explicitly predicted depth, enabling the generation of 3D bounding boxes [17, 18, 23, 29, 30, 37, 46, 48, 50].

LiDAR-camera Fusion Due to the complementary properties of LiDARs and cameras, recent methods propose the joint optimization of both modalities, achieving superior accuracy compared to methods that rely solely on LiDAR or cameras. Illustrated in Figure 1 (a) and (b), these methods can be broadly categorized into two groups based on their fusion stages: (a) Shallow fusion enhances the point clouds or shallow LiDAR features with image features, enriching the LiDAR inputs with image semantic priors [7–10, 21, 24, 42, 49, 51, 59]. (b) Deep fusion involves lifting image features into 3D space and integrating them in the middle or deep stages of the backbone network [19, 25].

Shallow fusion methods, such as Focals Conv [7] and LargeKernel3D [8], have achieved state-of-the-art accuracy. In contrast, deep fusion models suffer from increasingly severe misalignment between camera and LiDAR features. Recently, Transfusion [1] and DeepFusion [22] propose alignment of LiDAR and camera features using transformers and leverage cross-attention to dynamically capture correlations between image and LiDAR features during fusion. However, the computational cost of attention scales linearly with the product of the number of voxels and pixels, significantly increasing model inference latency. For instance, the attention module in DeepFusion [22] leads to over a 30% increase in latency. To fully exploit the advantages of both shallow and deep-level fusion methods, our regularizationbased approach provides a novel model training perspective, demonstrating that existing simple fusion methods can also handle the issue of semantic misalignment with appropriate regularization.

Path and Cycle consistency To promote feature alignment in our study, we incorporate a regularization term during training based on path consistency. Path and cycle consistency are common methods used to validate whether samples in a graph can match after traversing paths or cycles. In the deep learning community, these methods find application in image matching [12, 65–67], domain transfer and adaptation [16, 57, 70], and enhancing feature quality in various general tasks, including segmentation and detection [44, 45, 62]. Our work introduces path consistency into the extraction and fusion of LiDAR and camera features, marking the first instance of such integration to enable accurate 3D object detection.

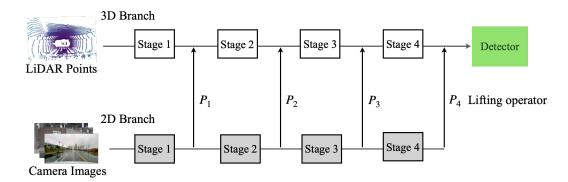


Figure 2. A generic 3D detection network with 2D feature fusion at different stages.

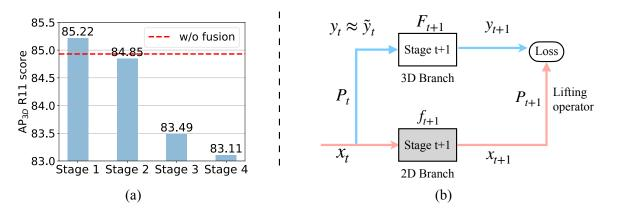


Figure 3. (a) Illustration of performance degradation with naive deep feature fusion. Results are on the KITTI val split. The baseline setup without feature fusion achieves a 84.93% of AP_{3D}(R11). (b) Illustration of our path-consistent loss.

3. Background: 2D and 3D feature fusion

The goal of Lidar-Camera feature fusion is to enhance 3D detection tasks with additional dense 2D semantic information captured by cameras. A generic 3D detection network with multi-stage 2D feature fusion is shown in Figure 2. The network mainly consists of three components: a 3D feature extraction branch, and 2D-to-3D feature lifting.

3D Feature Extraction Given a point cloud containing a set of N points, denoted as $\{p_i\}_{i=1}^N (p_i \in \mathbb{R}^3)$, the objective is to detect objects of interest within the point cloud. A typical preprocessing step involves voxelizing of the points, and transforming the representation of the point cloud into a voxel volume representation. Let $y_0 \in \mathbb{R}^{H \times W \times D}$ represent the resulting voxel volume, where H, W, and D respectively correspond to the height, width, and depth within the 3D space.

The 3D detection network is built with a stack of a 3D feature blocks [e.g. 33, 35, 68] and a detector head [e.g. 11, 20, 39, 58] with y_0 serving as the input. The 3D backbone often has multiple stages, with down-sampling applied

between each stage. Let $y_i \in \mathbb{R}^{C_i \times H_i \times W_i \times D_i}$ denote the feature maps generated by stage *i*, where C_i represents the channel size and H_i, W_i, D_i represent the respective height, width and depth after the down-sampling.

2D Feature Extraction Assume a RGB image denoted as $x_0 \in \mathbb{R}^{3 \times H' \times W'}$, which is captured along with the point cloud, where $H' \times W'$ represents the image resolution. Similarly, using a modern feature backbone (such as ResNet50), one can extract 2D features for x_0 at different stages. Denote $x_i \in \mathbb{R}^{C'_i \times H'_i \times W'_i}$ the extracted 2D feature at stage *i*, where C'_i denotes the channel size and $H'_i \times W'_i$ represents the size of the feature map. The line of 2D and 3D feature fusion work aims at lifting the 2D features $\{x_i\}$ to the 3D features $\{y_i\}$ to enhance 3D detection tasks.

2D-to-3D Feature Lifting An immediate challenge arises due to the distinct spatial resolutions of 2D and 3D feature maps, as well as their association with varying locations within the real-world 3D space. For illustrative purposes, let's consider the fusion of a 2D feature map x_i from stage *i*

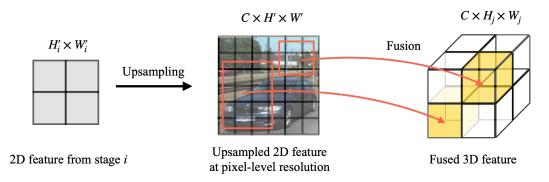


Figure 4. An illustration demonstrates the process of lifting features from 2D to 3D at a deeper stage. The upsampling is commonly implemented with a feature pyramid network [28]. The image is sourced from [13].

within the 2D branch, along with a 3D feature map y_j from stage j within the 3D branch. Existing approaches [e.g., 7, 8, 22] often work by first upsampling x_i to the original pixel-level resolution $H' \times W'$ using a feature pyramid network [28]. Then for each voxel within the 3D volume y_i , one can use the camera parameters to retrieve the corresponding 2D pixel-level feature for that voxel [e.g., 1, 7, 22, 42]. A demonstration of this process can be found in Figure 4. It's important to note that each voxel might correspond to a region of varying sizes. In this work, we follow the approach outlined in [7] and take the feature vector at the center as the representation of the image patch for the sake of simplicity. Finally, the fused 3D features could be a summation or concatenation of the lifted 2D features and the original 3D features derived from the 3D backbone.

4. Motivating Example: Challenges in Deep Feature Fusion

Feature fusion at the input level is intuitive and straightforward, as each LiDAR point can accurately associate with its corresponding 2D pixels using the camera parameters. However, the precise mapping between 2D and 3D is compromised due to feature aggregation in both the 2D and 3D backbones. This becomes especially pronounced in deep layers, where each voxel corresponds to a broader spatial region. Each region encompasses pixels that are significantly distant from each other in the 3D space, as exemplified by the car and background trees in Figure 4.

Ideally, one would seek to have each voxel and its corresponding 2D feature patch encode the same aspect of the physical world. Nonetheless, this correlation cannot be guaranteed within the network, given that both 2D and 3D features undergo non-linear transformations and downsampling. The consequence of this misalignment becomes more apparent as stages progress deeper and query regions expand. Naively attributing each voxel with 2D features that lack semantic relevance might lead to confusion within the 3D backbone, consequently compromising the performance of 3D detection.

We verify our hypothesis in Figure 3 (a). We closely follow the setting in prior-art Focals Conv [7], and alternate feature fusion from stage 1 to stage 4 as shown in Figure 2. In this case, we use VoxelNet [68] with Focals Conv as the 3D backbone and ResNet-50 [15] as the 2D backbone. Both the 2D and 3D backbones have four stages. We report AP_{3D} (R11) score on KITTI [13]. As shown in Figure 3 (a), the model trained with shallow feature fusion at stage 1 outperforms the baseline with no fusion, demonstrating the benefits of camera features for 3D detection. However, the performance drops consistently when fusing features at deeper layers due to potential semantic misalignment between 2D and 3D features. We propose a novel training regularization to address this issue in the following section.

5. Method: Deep Fusion with Path Consistency Regularization

We denote $x_i \sim y_i$ as an ideal semantic alignment between 2D features x_i and 3D features y_i , in a way that there exists a lifting operator P_i , such that the lifted 2D features $\tilde{y}_i = P_i \circ x_i$ and y_i are semantically aligned. We denote $\tilde{y}_i \approx y_i$ if \tilde{y}_i and y_i are semantically aligned, in a sense that \tilde{y}_i and y_i has a high similarity in the feature space.

For feature fusion between camera and LiDAR, the relationship $x_0 \sim y_0$ is valid at the input layer, where the mapping from 2D to 3D is exact. And P_0 can be constructed accurately with camera parameters. Let's assume $x_t \sim y_t$ holds for features at stage t. This implies there exists a P_t such that $\tilde{y}_t = P_t \circ x_t \approx y_t$. It remains to show $x_{t+1} \sim y_{t+1}$ so that we can conclude features at all stages are semantically aligned from the perspective of mathematical induction.

In the following, we first show how x_t and y_t is transformed in the 2D branch and 3D branch, respectively. Subsequently, we present a path-consistent loss that encourages the network to learn semantically aligned 2D and 3D features, that is $x_{t+1} \sim y_{t+1}$ (or $P_{t+1} \circ x_{t+1} \approx y_{t+1}$).

2D path On the 2D branch, x_t is first evolved with a stack of 2D convolutions layers (denoted as f_{t+1}) and then lifted by P_{t+1} . More precisely, the resulting 3D features can be written as the following,

$$y_{2D} = P_{t+1} \circ x_{t+1} = P_{t+1} \circ f_{t+1} \circ x_t.$$
(1)

Here, x_{t+1} corresponds to the output derived from f_{t+1} . We denote $A \circ B$ as applying operator A on the output from B. See the red path depicted in Figure 3 (b) for an illustration,

3D path The 3D counterpart, denoted as y_t , undergoes a straightforward transformation using a series of 3D convolution layers, represented as F_{t+1}),

$$y_{3D} = F_{t+1} \circ y_t \approx F_{t+1} \circ \tilde{y}_t = F_{t+1} \circ P_t \circ x_t. \quad (2)$$

Here we make the substitution $y_t \approx \tilde{y}_t = P_t \circ x_t$ based on our construction. See the blue path in Figure 3 (b) for an illustration.

Path-consistent regularization Our path-consistent regularization is simply defined as minimizing the distance between the lifted features y_{2D} and the 3D features y_{3D} such that $x_{t+1} \sim y_{t+1}$ as follows,

$$\mathcal{L}_{\text{consistency}}^{t} = loss(y_{2D}, y_{3D})$$

= $loss(\underbrace{P_{t+1} \circ f_{t+1} \circ x_{t}}_{2D \text{ path}}, \underbrace{F_{t+1} \circ P_{t} \circ x_{t}}_{3D \text{ path}}), \quad (3)$

where $loss(\cdot)$ denotes the loss function.

Note that our consistency loss only depends on the same input x_t . The information from both paths is dense. Furthermore, a simple loss function like negative cosine similarity or ℓ_1 distance works well because the features come from the same camera feature space.

An alternative implementation of the consistency regularization is to minimize the difference between features extracted from camera data and Lidar data, that is minimizing $loss(P_{t+1} \circ f_{t+1} \circ x_t, F_{t+1} \circ y_t)$. However, in practice, the 3D voxel feature y_t is often much sparser in comparison to the 2D feature x_t . This loss function is only applicable in region where y_t has values. Meanwhile, $F_{t+1} \circ y_t$ represents geometry-based features while $P_{t+1} \circ x_{t+1}$ represents color-based features. Consequently, designing a suitable loss function to measure the distance between these two is a complex task.

Path consistency for multi-stage networks In the case of mutli-stage feature fusion, where features are fused at both shallow and layers. Assume a case with a total of n stages. We apply the path consistency as defined in Eqn. 3 to all

these stages, that is,

$$\mathcal{L}_{\text{consistency}} = \sum_{t=1}^{n-1} \mathcal{L}_{\text{consistency}}^{t}$$
$$= \sum_{t=1}^{n-1} loss(\underbrace{P_{t+1} \circ f_{t+1} \circ x_t}_{\text{2D path}}, \underbrace{F_{t+1} \circ P_t \circ x_t}_{\text{3D path}}). \quad (4)$$

We refer to Eqn 4 as our path consistency loss.

Algorithm We augment the standard 3D detection loss with our path consistency loss. Overall, our training objective can be formulated as follows,

$$\mathcal{L} = \mathcal{L}_{3D} + \alpha \mathcal{L}_{\text{consistency}}.$$
 (5)

Here \mathcal{L}_{3D} is the primary loss for the 3D task that affects all the parameters. $\mathcal{L}_{\text{consistency}}$ represents our regularization loss for ensuring path consistency, with α functioning as a hyperparameter that determines the extent of this regularization's impact. As our goal is to regularize the 2D branch to improve the 3D detection task, we only back-propagate our path consistency loss through the lifting operators and the 2D backbone while stopping the corresponding gradients on the 3D backbone.

6. Experiments

We evaluate our method, PathFusion, on both the KITTI [13] dataset and the nuScenes [3] dataset. We choose Focals Conv [7] as our base model. We add our path-consistent loss on top of Focals Conv training to facilitate semantically aligned feature fusion between the 2D and 3D branches. Notably, we found that naively fusing LiDAR and camera features at deeper layers, akin to Focals Conv, results in significant performance degradation (as seen in Figure 3 (a)). However, our path-consistent regularization learns semantically aligned transforms from 2D to 3D, yielding consistent improvements as deeper features are fused. Specifically, when compared to Focals Conv using the same detector Voxel-RCNN, we achieved improvements in AP_{3D} (R11) from 85.22% to 85.84% on KITTI, and an improved mAP from 70.1% to 71.3% on nuScenes testing split.

PathFusion settings Focals Conv fuses stage 1 features from the 2D branch. We denote this implementation as Focals Conv-F. Building upon the Focals Conv-F setup, we introduce deep-level feature fusion using our path-consistent regularization. As outlined in Eqn. 4, we only apply our path consistency loss from stages beyond stage 1 because the misalignment concern only becomes substantial in deeper layers.

Method	Modality	Easy	Moderate	Hard
3DSSD [55]	L	89.71	79.45	78.67
STD [54]	L	89.70	79.80	79.30
SA-SSD [14]	L	90.15	79.91	78.78
PV-RCNN [39]	L	89.35	83.69	78.70
VoTr-TSD [33]	L	89.04	84.04	78.68
Pyramid-PV [32]	L	89.37	84.38	78.84
Voxel R-CNN [11]	L	89.41	84.54	78.93
Focals Conv [7]	L	89.52	84.93	79.18
LargeKernel3D [8]	L	89.52	85.07	79.32
F-PointNet [36]	LC	83.76	70.92	63.65
PointSIFT+SENet [63]	LC	85.62	72.05	64.19
3D-CVF [61]	LC	89.67	79.88	78.47
Focals Conv-F [7]	LC	89.82	85.22	85.19
PathFusion (ours)	LC	90.23	85.84	85.31

Table 1. Comparison on KITTI. Results are AP_{3D} (R11) for Car on the val split. L represents LiDAR input and LC represents both LiDAR and camera input. Focals Conv-F denotes the implementation with shallow fusion on stage 1 in Figure 2.

We choose cosine as our consistency loss and set $\alpha = 0.01$ in Eqn. 5 as default, , unless stated otherwise. Furthermore, our consistency regularization impacts parameters in a stage-wise manner. To elaborate, the consistency loss computed at the conclusion of stage *i* exclusively influences the back-propagation of parameters within stage *i* and the corresponding lifting operator P_i .

6.1. Results on KITTI

Dataset We follow the setting on KITTI [13] by splitting the dataset into 3,717 examples for training and 3,769 examples for validation. Each example in the KITTI dataset consists of a LiDAR input coupled with two camera inputs. We only use the LiDAR input and a single RGB image from the left camera for a fair comparison with Focals Conv [7].

Settings Following the setup in Focals Conv [7], we use Voxel RCNN [11] as as the overall detection framework, in which we use VoxelNet [68] with Focals Conv as the 3D backbone and ResNet-50 [15] as the 2D backbone. The ResNet-50 is pretrained on COCO [27] with Deeplabv3 [4]. To enable deep-level fusion, we introduce feature fusion in stage 4 and keep the original shallow-level fusion in stage 1.

We closely follow the training setting utilized in Focals Conv-F and train the model for 80 epochs using a batch size of 16. We use Adam optimizer with a learning rate of 0.01. We report the mean Average Precision (mAP) metric. The mAP calculates the 3D bounding box recall score on 11 positions. The metric is denoted as $AP_{3D}(R11)$.

Results We summarize our results in Table 1. We report the $AP_{3D}(R11)$ scores evaluated across the easy, moderate

and hard levels following the previous studies [7, 11, 39]. As we can see from Table 1, our method outperforms Focals Conv-F by 0.41%, 0.62%, 0.12% across the three levels and achieves 90.23%, 85.84% and 85.31% on AP_{3D}(R11). These results imply that our proposed PathFusion excels in learning better feature fusion, consistently leading to improved results.

6.2. Results on nuScenes

Dataset nuScenes [3]¹ is a large-scale 3D object detection dataset for self-driving. It consists of 700 scenes for training, 150 scenes for validation and additional 150 scenes for testing. Each scene has a sequence of frames, with each frame containing data captured by one LiDAR sensor and six cameras. In total, nuScenes contains 1.4M camera images and 390K LiDAR sweeps.

Settings Following Focals Conv-F [7], we use VoxelNet as our 3D backbone and use ResNet-50 pretrained using DeeplabV3 [4] on COCO [27] as the 2D backbone. We train the model for 20 epochs with batch size of 32 using Adam Optimizer with a learning rate of 0.001. We apply a cosine scheduler to decrease the learning rate to $1e^{-4}$. For the data augmentation, same as Focals Conv-F, we apply rotation, flip, translate, rescale and ground truth sampling augmentation during training. We extend the Focals Conv-F to fuse 2D and 3D features at both stage 1 and stage 2, see Figure 2.

Results We evaluate on both the nuScenes validation and test set, and report our results in Table 2 and Table 3, re-

¹https://www.nuscenes.org/

Method	mAP	NDS	Car	Truck	Bus	Trailer	C.V.	Ped	Mot	Byc	T.C.	Bar
Focals Conv-F	63.8	69.4	86.5	58.5	72.4	41.2	23.9	86.0	69.0	55.2	76.8	69.1
PathFusion (ours)	65.3	70.1	86.8	61.4	72.1	42.3	26.6	87.0	75.2	61.0	77.5	66.2

Table 2. Comparison with other methods on nuScenes val split without testing-time augmentations.

Method	Modality	mAP	NDS	Car	Truck	Bus	Trailer	C.V.	Ped	Mot	Byc	T.C.	Bar
3DSSD [55]	L	42.6	56.4	81.2	47.2	61.4	30.5	12.6	70.2	36.0	8.6	31.1	47.9
CBGS [69]	L	52.8	63.3	81.1	48.5	54.9	42.9	10.5	80.1	51.5	22.3	70.9	65.7
HotSpotNet [6]	L	59.3	66.0	83.1	50.9	56.4	53.3	23.0	81.3	63.5	36.6	73.0	71.6
CVCNET [5]	L	58.2	66.6	82.6	49.5	59.4	51.1	16.2	83.0	61.8	38.8	69.7	69.7
CenterPoint [58]	L	58.0	65.5	84.6	51.0	60.2	53.2	17.5	83.4	53.7	28.7	76.7	70.9
CenterPoint [†]	L	60.3	67.3	85.2	53.5	63.6	56.0	20.0	84.6	59.5	30.7	78.4	71.1
Focals Conv [7]	L	63.8	70.0	86.7	56.3	67.7	59.5	23.8	87.5	64.5	36.3	81.4	74.1
LargeKernel3D [8]	L	65.3	70.5	85.9	55.3	66.2	60.2	26.8	85.6	72.5	46.6	80.0	74.3
PointPainting [42]	LC	46.4	58.1	77.9	35.8	36.2	37.3	15.8	73.3	41.5	24.1	62.4	60.2
3DCVF [61]	LC	52.7	62.3	83.0	45.0	48.8	49.6	15.9	74.2	51.2	30.4	62.9	65.9
FusionPainting [52]	LC	66.3	70.4	86.3	58.5	66.8	59.4	27.7	87.5	71.2	51.7	84.2	70.2
MVF [60]	LC	66.4	70.5	86.8	58.5	67.4	57.3	26.1	89.1	70.0	49.3	85.0	74.8
PointAugmenting [43]	LC	66.8	71.0	87.5	57.3	65.2	60.7	28.0	87.9	74.3	50.9	83.6	72.6
Focals Conv-F [7]	LC	67.8	71.8	86.5	57.5	68.7	60.6	31.2	87.3	76.4	52.5	84.6	72.3
PathFusion (ours)	LC	69.0	72.6	87.5	59.8	69.3	62.0	34.7	87.6	77.3	53.7	85.3	72.9
Focals Conv-F [†]	LC	68.9	72.8	86.9	59.3	68.7	62.5	32.8	87.8	78.5	53.9	85.5	72.8
PathFusion (ours) ^{\dagger}	LC	70.2	73.6	88.0	61.4	69.4	64.1	34.9	88.5	80.2	54.8	85.9	73.2
Focals Conv-F [‡]	LC	70.1	73.6	87.5	60.0	69.9	64.0	32.6	89.0	81.1	59.2	85.5	71.8
PathFusion (ours) \ddagger	LC	71.3	74.3	88.7	62.6	70.1	64.9	35.9	89.8	82.5	59.6	86.0	72.4

Table 3. Comparison on the nuScenes test set. "L" represents LiDAR input, while "LC" represents a combination of LiDAR and camera input. The symbol † indicates double flip, and ‡ signifies double flip and rotation testing-time augmentation.

spectively. On the validation split, we achieve a 1.5% improvement on mAP and a 0.7% improvement on NuScenes Detection Score (NDS) compared to Focals Conv-F.

We further evaluate our model on the nuScenes test server. In line with Chen et al. [7], Liang et al. [26], Liu et al. [31], we report results with and without test-time data augmentation. For the testing-time augmentations, we follow [7] and use double flip and rotation with yaw angles spanning $[-6.25^{\circ}, 0^{\circ}, 6.25^{\circ}]$. We observe a consistent improvements over Focals Conv across all the settings, resulting from the incorporation of our path-consistent loss during training. Specifically, our best result outperforms Focals Conv-F by 1.2%, 1.3%, 1.2% mAP, and by 0.8%, 0.8%, 0.7% NDS on the test set for the settings both without and with testing-time data augmentation.

6.3. Ablation Studies

Choices of fusion configurations To study the importance of feature fusion at deep layers, we vary the feature fusion at different stages. We first evaluate on the KITTI dataset. As depicted in Table 4, without our path-consistent regularization, the best detection result is achieved when only the feature from stage 1 is fused. In contrast, our method leads to consistent improvements. And our best results are achieved by fusing all the stages.

We further evaluate on the nuScenes dataset. Here, to expedite experiment turnover, we adopt the practice of Focals Conv [7] and only train on a $\frac{1}{4}$ subset of the complete training set. As we can see from Table 5, without our path-consistent regularization, both the mAP and NDS score decrease significantly when deep features are fused. This trend aligns with our observations on the KITTI dataset. However, our method

Method	w/o Fusion	Stage 1	Stage 2	Stage 3	Stage 4	Stage 1&2	Stage 1&3	Stage 1&4	All Stages
w/o path consistency	84.93	85.22	84.85	83.49	83.11	85.01	84.85	84.02	83.97
w/ path consistency	-	-	85.69	85.76	85.78	85.79	85.82	85.84	85.88
Relative improvements	-	-	0.84	2.27	2.67	0.78	0.97	1.82	1.91

Table 4. Ablation study on various fusion configurations. Results are $AP_{3D}(R11)$ on the KITTI validation set. All Stages signifies the fusion from Stage 1 to Stage 4.

learns better feature fusion, resulting in a 0.7% improvement in mAP and a 0.6% improvement in NDS.

	mAP	NDS
Shallow-level fusion	61.7	67.2
Deep-level fusion	60.7	65.6
Shallow & Deep level fusion	61.5	67.0
+ path consistency	62.4	67.8

Table 5. Improvement over the baseline trained on a $\frac{1}{4}$ subset of nuScenes, evaluated on the validation set.

Method	Mean	Min	Max
Focals Conv-F	85.06 ± 0.34	84.59	85.43
PathFusion (ours)	85.84 ± 0.13	85.70	86.07

Table 6. Comparison on KITTI through 10 random trials. Results are AP_{3D} (R11) at the moderate level. *Min* and *Max* denotes the lowest and highest AP_{3D} (R11) score achieved out of the 10 runs.

Robustness of our method We found our method leads to significantly improved training stability. Specifically, we use the official Focals Conv-F repo² and repeat the experiments 10 times with different random seeds. We report the $AP_{3D}(R11)$ at the moderate level in Table 6. Compared with Focals Conv-F, our method yields a small standard deviation (i.e., 0.13). Notably, even our least favorable run outperforms the best-performing run of Focals Conv-F. We report the average performance of our method in Table 1.

Impact of gradient stopping on 3D branch The practice of gradient stopping is a important trick for effectively regulating the corresponding parameters of the path consistency loss. This importance stems from two key reasons: 1) Avoiding trivial solutions: Excluding gradient stopping would allow the path-consistency alone to generate trivial solutions, where both the 2D and 3D branches yield zero activations. 2/ Task focus: As our primary concern is 3D detection, it's logical to solely regulate the 2D branch to facilitate the 3D task, all while not interfering with the 3D branch. To validate this,

we conducted an experiment where we removed gradient stopping from the 3D backbone and assessed performance on the $\frac{1}{4}$ subset of the nuScenes dataset. Remarkably, we observed a significant drop in both mAP and NDS, from 62.4% and 67.8% to 56.7% and 63.0%, respectively. This substantiates the efficacy of employing gradient stopping on the 3D branch.

Consistency loss design We conduct experiments using both the cosine and ℓ_1 loss as our consistency loss measures. And in the meantime, we study the impact of our consistency coefficient α , presenting our findings in Table 7 using the 1/4 nuScenes dataset. As depicted in Table 7, our method outperforms the baseline (mAP 61.7% and NDS 67.2%) across all settings. The best performance is achieved when employing the cosine loss with a coefficient of $\alpha = 0.01$.

Loss Type	Loss weight (α)	mAP	NDS
	0.1	62.1	67.5
Cosine	0.01	62.4	67.8
	0.001	62.3	67.7
	0.1	61.8	67.3
ℓ_1	0.01	62.0	67.5
	0.001	62.0	67.4

Table 7. Ablation study on the impact of various path-consistent loss designs and the effect of the loss coefficient α . The results are derived from training on the $\frac{1}{4}$ subset of the nuScenes dataset and evaluating on the validation set.

7. Conclusion

In this work, we proposed a path consistency loss to improve the feature fusion between LiDAR features and camera features at deeper layers. Our method works by encouraging the 2D branch to follow the transformations learned in the 3D branch. This, in turn, generates complementary information that aligns semantically with the 3D features. We applied our method to improve prior-art Focals Conv. As a result, our method leads to a large improvement on both the KITTI and nuScenes datasets. Notably, our PathFusion achieves a mAP of 71.3% on the nuScenes test set, surpassing the Focals Conv-F by 1.2%.

²https://github.com/dvlab-research/FocalsConv

References

- Xuyang Bai, Zeyu Hu, Xinge Zhu, Qingqiu Huang, Yilun Chen, Hongbo Fu, and Chiew-Lan Tai. Transfusion: Robust lidar-camera fusion for 3d object detection with transformers. In *Proceedings of the IEEE/CVF Conference on Computer Vision and Pattern Recognition*, pages 1090–1099, 2022. 2, 4
- [2] Prarthana Bhattacharyya and Krzysztof Czarnecki. Deformable PV-RCNN: improving 3d object detection with learned deformations. In *ECCV Workshop*, 2020. 2
- [3] Holger Caesar, Varun Bankiti, Alex H. Lang, Sourabh Vora, Venice Erin Liong, Qiang Xu, Anush Krishnan, Yu Pan, Giancarlo Baldan, and Oscar Beijbom. nuscenes: A multimodal dataset for autonomous driving. In *CVPR*, pages 11618– 11628, 2020. 1, 5, 6
- [4] Liang-Chieh Chen, George Papandreou, Florian Schroff, and Hartwig Adam. Rethinking atrous convolution for semantic image segmentation. *arXiv preprint arXiv:1706.05587*, 2017.
- [5] Qi Chen, Lin Sun, Ernest Cheung, and Alan L. Yuille. Every view counts: Cross-view consistency in 3d object detection with hybrid-cylindrical-spherical voxelization. In *NeurIPS*, 2020. 7
- [6] Qi Chen, Lin Sun, Zhixin Wang, Kui Jia, and Alan L. Yuille. Object as hotspots: An anchor-free 3d object detection approach via firing of hotspots. In *ECCV*, pages 68–84, 2020.
 7
- [7] Yukang Chen, Yanwei Li, Xiangyu Zhang, Jian Sun, and Jiaya Jia. Focal sparse convolutional networks for 3d object detection. In *Proceedings of the IEEE Conference on Computer Vision and Pattern Recognition*, 2022. 1, 2, 4, 5, 6, 7
- [8] Yukang Chen, Jianhui Liu, Xiaojuan Qi, Xiangyu Zhang, Jian Sun, and Jiaya Jia. Scaling up kernels in 3d cnns. arXiv preprint arXiv:2206.10555, 2022. 2, 4, 6, 7
- [9] Zehui Chen, Zhenyu Li, Shiquan Zhang, Liangji Fang, Qinhong Jiang, and Feng Zhao. Autoalignv2: Deformable feature aggregation for dynamic multi-modal 3d object detection. arXiv preprint arXiv:2207.10316, 2022. 1
- [10] Zehui Chen, Zhenyu Li, Shiquan Zhang, Liangji Fang, Qinghong Jiang, Feng Zhao, Bolei Zhou, and Hang Zhao. Autoalign: Pixel-instance feature aggregation for multi-modal 3d object detection. arXiv preprint arXiv:2201.06493, 2022. 1, 2
- [11] Jiajun Deng, Shaoshuai Shi, Peiwei Li, Wengang Zhou, Yanyong Zhang, and Houqiang Li. Voxel R-CNN: towards high performance voxel-based 3d object detection. In *AAAI*, pages 1201–1209, 2021. 2, 3, 6
- [12] Debidatta Dwibedi, Yusuf Aytar, Jonathan Tompson, Pierre Sermanet, and Andrew Zisserman. Temporal cycleconsistency learning. In *Proceedings of the IEEE/CVF conference on computer vision and pattern recognition*, pages 1801–1810, 2019. 2
- [13] Andreas Geiger, Philip Lenz, Christoph Stiller, and Raquel Urtasun. Vision meets robotics: The KITTI dataset. *Int. J. Robotics Res.*, 32(11):1231–1237, 2013. 1, 4, 5, 6
- [14] Chenhang He, Hui Zeng, Jianqiang Huang, Xian-Sheng Hua, and Lei Zhang. Structure aware single-stage 3d object detec-

tion from point cloud. In *CVPR*, pages 11870–11879, 2020. 2, 6

- [15] Kaiming He, Xiangyu Zhang, Shaoqing Ren, and Jian Sun. Deep residual learning for image recognition. In *CVPR*, pages 770–778, 2016. 2, 4, 6
- [16] Judy Hoffman, Eric Tzeng, Taesung Park, Jun-Yan Zhu, Phillip Isola, Kate Saenko, Alexei Efros, and Trevor Darrell. Cycada: Cycle-consistent adversarial domain adaptation. In *International conference on machine learning*, pages 1989– 1998. Pmlr, 2018. 2
- [17] Junjie Huang and Guan Huang. Bevdet4d: Exploit temporal cues in multi-camera 3d object detection. arXiv preprint arXiv:2203.17054, 2022. 2
- [18] Junjie Huang, Guan Huang, Zheng Zhu, and Dalong Du. Bevdet: High-performance multi-camera 3d object detection in bird-eye-view. arXiv preprint arXiv:2112.11790, 2021. 2
- [19] Tengteng Huang, Zhe Liu, Xiwu Chen, and Xiang Bai. Epnet: Enhancing point features with image semantics for 3d object detection. In *ECCV*, pages 35–52, 2020. 2
- [20] Alex H. Lang, Sourabh Vora, Holger Caesar, Lubing Zhou, Jiong Yang, and Oscar Beijbom. Pointpillars: Fast encoders for object detection from point clouds. In *CVPR*, pages 12697– 12705, 2019. 2, 3
- [21] Yanwei Li, Xiaojuan Qi, Yukang Chen, Liwei Wang, Zeming Li, Jian Sun, and Jiaya Jia. Voxel field fusion for 3d object detection. In *Proceedings of the IEEE/CVF Conference on Computer Vision and Pattern Recognition (CVPR)*, pages 1120–1129, 2022. 2
- [22] Yingwei Li, Adams Wei Yu, Tianjian Meng, Ben Caine, Jiquan Ngiam, Daiyi Peng, Junyang Shen, Yifeng Lu, Denny Zhou, Quoc V Le, et al. Deepfusion: Lidar-camera deep fusion for multi-modal 3d object detection. In *Proceedings of the IEEE/CVF Conference on Computer Vision and Pattern Recognition*, pages 17182–17191, 2022. 1, 2, 4
- [23] Zhiqi Li, Wenhai Wang, Hongyang Li, Enze Xie, Chonghao Sima, Tong Lu, Qiao Yu, and Jifeng Dai. Bevformer: Learning bird's-eye-view representation from multi-camera images via spatiotemporal transformers. arXiv preprint arXiv:2203.17270, 2022. 1, 2
- [24] Ming Liang, Bin Yang, Shenlong Wang, and Raquel Urtasun. Deep continuous fusion for multi-sensor 3d object detection. In ECCV, pages 663–678, 2018. 2
- [25] Ming Liang, Bin Yang, Shenlong Wang, and Raquel Urtasun. Deep continuous fusion for multi-sensor 3d object detection. In Proceedings of the European conference on computer vision (ECCV), pages 641–656, 2018. 2
- [26] Tingting Liang, Hongwei Xie, Kaicheng Yu, Zhongyu Xia, Zhiwei Lin, Yongtao Wang, Tao Tang, Bing Wang, and Zhi Tang. Bevfusion: A simple and robust lidar-camera fusion framework. arXiv preprint arXiv:2205.13790, 2022. 1, 7
- [27] Tsung-Yi Lin, Michael Maire, Serge Belongie, James Hays, Pietro Perona, Deva Ramanan, Piotr Dollár, and C Lawrence Zitnick. Microsoft coco: Common objects in context. In *European conference on computer vision*, pages 740–755. Springer, 2014. 6
- [28] Tsung-Yi Lin, Piotr Dollár, Ross Girshick, Kaiming He, Bharath Hariharan, and Serge Belongie. Feature pyramid

networks for object detection. In *Proceedings of the IEEE* conference on computer vision and pattern recognition, pages 2117–2125, 2017. 4

- [29] Yingfei Liu, Tiancai Wang, Xiangyu Zhang, and Jian Sun. Petr: Position embedding transformation for multi-view 3d object detection. arXiv preprint arXiv:2203.05625, 2022. 2
- [30] Yingfei Liu, Junjie Yan, Fan Jia, Shuailin Li, Qi Gao, Tiancai Wang, Xiangyu Zhang, and Jian Sun. Petrv2: A unified framework for 3d perception from multi-camera images. arXiv preprint arXiv:2206.01256, 2022. 2
- [31] Zhijian Liu, Haotian Tang, Alexander Amini, Xingyu Yang, Huizi Mao, Daniela Rus, and Song Han. Bevfusion: Multitask multi-sensor fusion with unified bird's-eye view representation. arXiv, 2022. 1, 2, 7
- [32] Jiageng Mao, Minzhe Niu, Haoyue Bai, Xiaodan Liang, Hang Xu, and Chunjing Xu. Pyramid R-CNN: towards better performance and adaptability for 3d object detection. In *ICCV*, 2021. 6
- [33] Jiageng Mao, Yujing Xue, Minzhe Niu, Haoyue Bai, Jiashi Feng, Xiaodan Liang, Hang Xu, and Chunjing Xu. Voxel transformer for 3d object detection. In *ICCV*, 2021. 3, 6
- [34] Charles Ruizhongtai Qi, Hao Su, Kaichun Mo, and Leonidas J. Guibas. Pointnet: Deep learning on point sets for 3d classification and segmentation. In *CVPR*, pages 77–85, 2017.
 2
- [35] Charles Ruizhongtai Qi, Li Yi, Hao Su, and Leonidas J. Guibas. Pointnet++: Deep hierarchical feature learning on point sets in a metric space. In *NeurIPS*, pages 5099–5108, 2017. 2, 3
- [36] Charles R. Qi, Wei Liu, Chenxia Wu, Hao Su, and Leonidas J. Guibas. Frustum pointnets for 3d object detection from RGB-D data. In *CVPR*, pages 918–927, 2018. 6
- [37] Cody Reading, Ali Harakeh, Julia Chae, and Steven L Waslander. Categorical depth distribution network for monocular 3d object detection. In *Proceedings of the IEEE/CVF Conference on Computer Vision and Pattern Recognition*, pages 8555–8564, 2021. 2
- [38] Shaoshuai Shi, Xiaogang Wang, and Hongsheng Li. Pointrcnn: 3d object proposal generation and detection from point cloud. In *CVPR*, pages 770–779, 2019. 2
- [39] Shaoshuai Shi, Chaoxu Guo, Li Jiang, Zhe Wang, Jianping Shi, Xiaogang Wang, and Hongsheng Li. PV-RCNN: pointvoxel feature set abstraction for 3d object detection. In *CVPR*, pages 10526–10535, 2020. 3, 6
- [40] Shaoshuai Shi, Zhe Wang, Jianping Shi, Xiaogang Wang, and Hongsheng Li. From points to parts: 3d object detection from point cloud with part-aware and part-aggregation network. *T-PAMI*, 43(8):2647–2664, 2021. 2
- [41] Pei Sun, Henrik Kretzschmar, Xerxes Dotiwalla, Aurelien Chouard, Vijaysai Patnaik, Paul Tsui, James Guo, Yin Zhou, Yuning Chai, Benjamin Caine, Vijay Vasudevan, Wei Han, Jiquan Ngiam, Hang Zhao, Aleksei Timofeev, Scott Ettinger, Maxim Krivokon, Amy Gao, Aditya Joshi, Yu Zhang, Jonathon Shlens, Zhifeng Chen, and Dragomir Anguelov. Scalability in perception for autonomous driving: Waymo open dataset. In *CVPR*, pages 2443–2451, 2020. 1

- [42] Sourabh Vora, Alex H. Lang, Bassam Helou, and Oscar Beijbom. Pointpainting: Sequential fusion for 3d object detection. In *CVPR*, pages 4603–4611, 2020. 1, 2, 4, 7
- [43] Chunwei Wang, Chao Ma, Ming Zhu, and Xiaokang Yang. Pointaugmenting: Cross-modal augmentation for 3d object detection. In *CVPR*, pages 11794–11803, 2021. 1, 7
- [44] Fan Wang, Qixing Huang, and Leonidas J Guibas. Image cosegmentation via consistent functional maps. In *Proceedings* of the IEEE international conference on computer vision, pages 849–856, 2013. 2
- [45] Fan Wang, Qixing Huang, Maks Ovsjanikov, and Leonidas J Guibas. Unsupervised multi-class joint image segmentation. In Proceedings of the IEEE conference on computer vision and pattern recognition, pages 3142–3149, 2014. 2
- [46] Tai Wang, Xinge Zhu, Jiangmiao Pang, and Dahua Lin. Fcos3d: Fully convolutional one-stage monocular 3d object detection. In *Proceedings of the IEEE/CVF International Conference on Computer Vision*, pages 913–922, 2021. 2
- [47] Yue Wang, Alireza Fathi, Abhijit Kundu, David A. Ross, Caroline Pantofaru, Thomas A. Funkhouser, and Justin Solomon. Pillar-based object detection for autonomous driving. In *ECCV*, pages 18–34, 2020. 2
- [48] Yue Wang, Vitor Guizilini, Tianyuan Zhang, Yilun Wang, Hang Zhao, and Justin M. Solomon. Detr3d: 3d object detection from multi-view images via 3d-to-2d queries. In *The Conference on Robot Learning (CoRL)*, 2021. 2
- [49] Xiaopei Wu, Liang Peng, Honghui Yang, Liang Xie, Chenxi Huang, Chengqi Deng, Haifeng Liu, and Deng Cai. Sparse fuse dense: Towards high quality 3d detection with depth completion. In *Proceedings of the IEEE/CVF Conference on Computer Vision and Pattern Recognition*, pages 5418–5427, 2022. 2
- [50] Enze Xie, Zhiding Yu, Daquan Zhou, Jonah Philion, Anima Anandkumar, Sanja Fidler, Ping Luo, and Jose M Alvarez. M[^] 2bev: Multi-camera joint 3d detection and segmentation with unified birds-eye view representation. *arXiv preprint arXiv:2204.05088*, 2022. 2
- [51] Shaoqing Xu, Dingfu Zhou, Jin Fang, Junbo Yin, Zhou Bin, and Liangjun Zhang. Fusionpainting: Multimodal fusion with adaptive attention for 3d object detection. In 2021 IEEE International Intelligent Transportation Systems Conference (ITSC), pages 3047–3054. IEEE, 2021. 2
- [52] Shaoqing Xu, Dingfu Zhou, Jin Fang, Junbo Yin, Bin Zhou, and Liangjun Zhang. Fusionpainting: Multimodal fusion with adaptive attention for 3d object detection. In *ITSC*, pages 3047–3054, 2021. 1, 7
- [53] Yan Yan, Yuxing Mao, and Bo Li. SECOND: sparsely embedded convolutional detection. *Sensors*, 18(10):3337, 2018.
 2
- [54] Zetong Yang, Yanan Sun, Shu Liu, Xiaoyong Shen, and Jiaya Jia. STD: sparse-to-dense 3d object detector for point cloud. In *ICCV*, pages 1951–1960, 2019. 6
- [55] Zetong Yang, Yanan Sun, Shu Liu, and Jiaya Jia. 3dssd: Point-based 3d single stage object detector. In CVPR, pages 11037–11045, 2020. 2, 6, 7
- [56] Zeyu Yang, Jiaqi Chen, Zhenwei Miao, Wei Li, Xiatian Zhu, and Li Zhang. Deepinteraction: 3d object detection via modality interaction. arXiv preprint arXiv:2208.11112, 2022. 2

- [57] Zili Yi, Hao Zhang, Ping Tan, and Minglun Gong. Dualgan: Unsupervised dual learning for image-to-image translation. In Proceedings of the IEEE international conference on computer vision, pages 2849–2857, 2017. 2
- [58] Tianwei Yin, Xingyi Zhou, and Philipp Krähenbühl. Centerbased 3d object detection and tracking. In *CVPR*, pages 11784–11793, 2021. 2, 3, 7
- [59] Tianwei Yin, Xingyi Zhou, and Philipp Krähenbühl. Multimodal virtual point 3d detection. Advances in Neural Information Processing Systems, 34:16494–16507, 2021. 2
- [60] Tianwei Yin, Xingyi Zhou, and Philipp Krähenbühl. Multimodal virtual point 3d detection. In *NeurIPS*, 2021. 7
- [61] Jin Hyeok Yoo, Yecheol Kim, Ji Song Kim, and Jun Won Choi. 3d-cvf: Generating joint camera and lidar features using cross-view spatial feature fusion for 3d object detection. In *ECCV*, pages 720–736, 2020. 6, 7
- [62] Zaiwei Zhang, Zhenxiao Liang, Lemeng Wu, Xiaowei Zhou, and Qixing Huang. Path-invariant map networks. In Proceedings of the IEEE/CVF Conference on Computer Vision and Pattern Recognition, pages 11084–11094, 2019. 2
- [63] Xin Zhao, Zhe Liu, Ruolan Hu, and Kaiqi Huang. 3d object detection using scale invariant and feature reweighting networks. In AAAI, pages 9267–9274, 2019. 6
- [64] Wu Zheng, Weiliang Tang, Sijin Chen, Li Jiang, and Chi-Wing Fu. CIA-SSD: confident iou-aware single-stage object detector from point cloud. In AAAI, pages 3555–3562, 2021.
 2
- [65] Tinghui Zhou, Yong Jae Lee, Stella X Yu, and Alyosha A Efros. Flowweb: Joint image set alignment by weaving consistent, pixel-wise correspondences. In *Proceedings of the IEEE Conference on Computer Vision and Pattern Recognition*, pages 1191–1200, 2015. 2
- [66] Tinghui Zhou, Philipp Krahenbuhl, Mathieu Aubry, Qixing Huang, and Alexei A Efros. Learning dense correspondence via 3d-guided cycle consistency. In *Proceedings of the IEEE Conference on Computer Vision and Pattern Recognition*, pages 117–126, 2016.
- [67] Xiaowei Zhou, Menglong Zhu, and Kostas Daniilidis. Multiimage matching via fast alternating minimization. In *Proceedings of the IEEE international conference on computer vision*, pages 4032–4040, 2015. 2
- [68] Yin Zhou and Oncel Tuzel. Voxelnet: End-to-end learning for point cloud based 3d object detection. In *CVPR*, pages 4490–4499, 2018. 2, 3, 4, 6
- [69] Benjin Zhu, Zhengkai Jiang, Xiangxin Zhou, Zeming Li, and Gang Yu. Class-balanced grouping and sampling for point cloud 3d object detection. *CoRR*, abs/1908.09492, 2019. 7
- [70] Jun-Yan Zhu, Taesung Park, Phillip Isola, and Alexei A Efros. Unpaired image-to-image translation using cycle-consistent adversarial networks. In *Proceedings of the IEEE international conference on computer vision*, pages 2223–2232, 2017.
 2