# **SLAM for Visually Impaired People: a Survey**

Marziyeh Bamdad<sup>1,2</sup>, Davide Scaramuzza<sup>1</sup>, and Alireza Darvishy<sup>2</sup>

<sup>1</sup>Department of Informatics, University of Zurich, 8050 Zurich, Switzerland <sup>2</sup>Institute of Applied Information Technology, Zurich University of Applied Sciences, 88400 Winterthur, Switzerland Corresponding author: Marziyeh Bamdad (e-mail: bamdad@ifi.uzh.ch).

ABSTRACT In recent decades, several assistive technologies have been developed to improve the ability of blind and visually impaired individuals to navigate independently and safely. At the same time, simultaneous localization and mapping (SLAM) techniques have become sufficiently robust and efficient to be adopted in developing these assistive technologies. We present the first systematic literature review of 54 recent studies on SLAM-based solutions for blind and visually impaired people, focusing on literature published from 2017 onward. This review explores various localization and mapping techniques employed in this context. We discuss the advantages and limitations of these techniques for blind and visually impaired navigation. Moreover, we examine the major challenges described across studies. We explain how SLAM technology offers the potential to improve the ability of visually impaired individuals to navigate effectively. Finally, we present future opportunities and challenges in this domain.

**INDEX TERMS** Navigation, SLAM, systematic literature review, visually impaired

ABSTRACT In reblind and visually localization and n developing these on SLAM-based 2017 onward. The We discuss the ad Moreover, we exa offers the potentia present future opping in the potential present future opping.
INDEX TERMS
INDEX TERMS
INTRODUCTION In recent decades est in developing navigation for blind in most cases, the min in navigating safely help of a sighted as requires finding an perceiving the surrocially, all of these fit the BVI user in the est in thest in the N recent decades, there has been increasing research interest in developing assistive technologies to enhance spatial navigation for blind and visually impaired (BVI) individuals. In most cases, the main goal is to guide and assist BVI people in navigating safely in unknown environments without the help of a sighted assistant. Navigation is a complex task; it requires finding an optimal path to the desired destination, perceiving the surroundings, and avoiding obstacles. Crucially, all of these functionalities need to accurately localize the BVI user in the environment. There are several approaches for localization, such as the global positioning system (GPS), radio frequency identification (RFID), and simultaneous localization and mapping (SLAM) [1], [2]. Each has advantages and challenges and is used in different applications.

GPS is a localization technique employed in outdoor scenarios owing to its affordability to the end user, wide coverage of the Earth, and ease of integration with other technologies. However, this technique suffers from limitations like satellite signal blockage, inaccuracy, and signal loss caused by weather conditions, walls, and other obstacles [2]. Approaches based on RFID utilize small, low-cost tags for localization. To localize an agent, a set of RFID tags must be installed in the environment [1]. Although localization can be accurately performed using an RFID scheme, taking advantage of this technique requires a pre-installed infrastructure.

A SLAM approach can offer a reliable alternative to RFID and GPS. SLAM is an innovative technique that involves simultaneously constructing an environment model (map) and estimating the state of an agent moving within it [3]. The SLAM architecture (Figure 1) consists of two fundamental components: the front-end and the back-end. The front-end receives environmental information from the sensors, abstracts it into amenable models for estimation, and sends it to the back-end [3]. The back-end is responsible for optimizing the mapping, localization, and data fusion processes, which collectively contribute to the accuracy and reliability of the SLAM systems.

SLAM uses diverse types of sensors to determine an agent's position, location, and velocity and detect and avoid obstacles, even in a dynamically changing unknown environment. This technique uses infrared (IR) sensors, acoustic sensors, RGB cameras, inertial measurement units (IMUs), ultrawide-band (UWB), LiDAR, RADAR, and RGB-D sensors [4].

The collaborative effort between the front- and back-ends empowers SLAM to provide a robust and real-time spatial understanding, making it a valuable tool for various applications. The SLAM community has made tremendous strides over the past 35 years, developing large-scale practical applications and seeing a steady transition of this technology into the industry [3]. Cadena et al. [3] divided the life cycle of SLAM into three periods: classical age (1986-2004), algorithmic analysis age (2004-2015), and robust-perception age (2015-present). The evolution of portable computation and

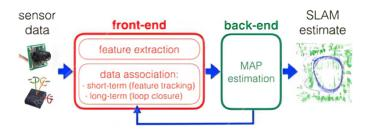


FIGURE 1. Front- and back-end in a typical SLAM system [3]

the availability of low-cost, highly accurate, and lightweight sensors such as cameras and IMUs make them appropriate for pedestrian navigation. By exploiting these advances, many researchers have recently adopted SLAM to develop assistive technology demonstrators to help BVI people navigate unknown environments.

Since the first electronic travel aids (ETAs) emerged approximately 70 years ago, the development of navigation devices to guide BVI people through indoor and/or outdoor environments has remained a challenge and a key concern for researchers [5]. From traditional to deep-learning-based navigation approaches, researchers have always faced challenges ranging from technical issues to the limitations of user capabilities. As BVI navigation approaches must improve real-time performance while reducing the size, weight, energy cost, and overall price of the assistive system, these studies have put a lot of effort into coping with constraints in computational issues, sensory equipment, and portable devices. They also need to provide solutions to calculate the precise position and orientation of the user in a real-time manner. However, the challenges of different scenarios, including complex and cluttered environments, noisy environments, and large spaces, must be considered.

Furthermore, efficient and reliable obstacle detection in both indoor and outdoor environments has always been a concern. In this regard, other challenges include identifying static and dynamic obstacles, predicting the risk of collision, understanding moving objects' motion and estimating their speed, detecting small objects, and identifying obstacles at different levels of the user's body, from drops in terrain to head level. In addition, an intuitive, user-friendly, lowcognitive-load method to provide accurate and sufficient environmental information to the user is also considered an important research target. These methods should be improved to provide adjustable and customized feedback on demand for different users.

Moreover, assistive technology should provide user safety and independence, hands-free operations, decreased effort, and backup in the case of system failure. In addition to the aforementioned challenges, deep-learning-based solutions also have special issues, such as designing lightweight neural network architectures to reduce computational expense and provide sufficient data for the training and validation of the models.

### A. RELATED WORK

Thus far, many reviews have been conducted on assistive technologies developed for BVI navigation. Several studies reviewed walking assistance systems [5], [7]-[14] provided a detailed classification of the developed approaches. [12] categorized walking assistants into three groups: sensor-based, computer vision-based, and smartphone-based. The authors explained the technologies used and inspected each approach, and evaluated some important parameters of each approach, such as the type of capturing device, type of feedback, working area, cost, and weight. The work by [14] introduced techniques and technologies designed to assist visually impaired individuals in their mobility and daily lives. This comprehensive review analyzes multiple mobility-assistive technologies that are suitable for indoor and outdoor environments. It offers insights into the various feedback methods employed by assistive tools based on recent technologies. In addition, [7] reviewed wayfinding devices used by visually impaired individuals in real-world scenarios. This review aimed to provide a comprehensive exploration of the various aids employed for navigation while assessing their perceived efficacy.

Some studies focused on indoor navigation for BVI users [15]–[22] and some focused on computer visionbased navigation systems [15], [23]–[27]. Among these studies, [15] conducted a systematic literature review of stateof-the-art computer vision-based methods used for indoor navigation. The authors described the advantages and limitations of each solution under review, and included a brief description of each method. Furthermore, [21] comprehensively examined existing methods and systems developed within the domain of assistive technology, with a specific focus on addressing the unique needs and challenges faced by the visually impaired. This study places strong emphasis on evaluating methods that have practical applications in enhancing the lives of visually impaired individuals.

Several review papers on wearable navigation systems have also been published [28]–[33]. [28] have conducted a systematic review with the primary objectives of analyzing wearable obstacle avoidance electronic travel aids. Their work delves into the strengths and weaknesses of existing ETAs, providing a thorough evaluation of hardware functionality, cost-effectiveness, and the overall user experience. [29] provided a comprehensive understanding of wearable travel aids by focusing on their designs and usability. Their objectives included surveying the current landscape of travel aid design, investigating key design issues, and identifying limitations and future research directions. Furthermore, [30] conducted a systematic review of the literature on wearable technologies designed to enhance the orientation and mobility of the visually impaired. This review provides valuable insights into the technological characteristics of wearables, identifies feedback interfaces, emphasizes the importance of involving visually impaired individuals in prototype evaluations, and highlights the critical need for safety evaluations. A review by [31] provides a comprehensive review of computer vision and machine-learning-based assistive methods. Existing ETAs are divided into two groups: active systems providing subject localization and object identification, and passive systems providing information about the users' surroundings using a stereo camera, monocular camera, or RGB-D camera.

Focusing on guide robots, [34] reviewed the multifaceted objectives. Their work included a comparative analysis of the existing robotic mobility aids and state-of-the-art technologies. This review highlights the potential of guide robots to enhance the mobility and independence of the visually impaired.

[35] and [36] reviewed studies with the focus on object detection and recognition. [36] performed a review on object recognition tailored to the needs of visually impaired individuals. This review examines state-of-the-art object detection and recognition techniques, focuses on standard datasets, and emphasizes on the latest advancements. [35] reviewed studies specific for staircase detection systems, primarily designed to facilitate the navigation of visually impaired individuals. The goal of this review is to provide a comprehensive comparative analysis of these systems considering their suitability and effectiveness.

Other similar studies include a survey of inertial measurement units (IMUs) in assistive technologies for visually impaired people [37], a review of urban navigation for BVI people [38], a survey paper that reviewed assistive tools based on white canes [39], and review papers exploring smartphonebased navigation devices [40]–[42]. [40] reviewed the multifaceted objectives in the domain of smartphone-based navigation devices. They aimed to provide a comprehensive overview of smartphone use among people with vision impairment, identify research gaps for future exploration, and delve into the use of smartphones by individuals with vision impairment and the accessibility challenges they encounter. To the best of our knowledge, there is no survey paper on SLAM-based navigation systems for BVI people. Our study aims to bridge this gap in literature.

### **B. CONTRIBUTION**

This paper presents a systematic literature review (SLR) addressing fundamental questions regarding SLAM-based approaches for BVI navigation. This review provides insights into technological diversity, advantages, limitations, and the potential to address real-world challenges. While recognizing the broad range of potential research questions, such as sensors employed in studies, evaluation techniques, and human–computer interaction for feedback, we narrowed our focus to the four questions outlined in Table 2. The primary contributions of this study are as follows:

- Identification of SLAM Approaches: We systematically identify and categorize the diverse SLAM approaches adopted in the development of assistive systems tailored for visually impaired navigation.
- Advantages and limitations synthesis: Our study synthesizes the advantages and limitations of these SLAM techniques when applied to BVI navigation.
- Classification of challenges: We identify and categorize studies that address challenging conditions relevant to SLAM-based navigation systems for the visually impaired.
- Exploration of the potential for enhancing BVI navigation: We show that SLAM-based solutions have the potential to enhance the mobility and navigation capabilities of individuals with visual impairment.

### C. PAPER STRUCTURE

The remainder of this paper is organized as follows. In Section II, we explain the protocol, methodology, tools, and techniques used to conduct SLR. The findings of our SLR and answers to the SLR research questions are summarized in Section III. Section IV presents the future opportunities and potential advancements in this domain. Finally, Section V concludes the paper.

### **II. SLR METHODOLOGY**

A systematic literature review is one of the most common types of literature review used to collect, review, appraise, and report research studies on a specific topic, adhering to predefined rules for conducting the review [43]. Compared with traditional literature reviews, it provides a wider and more precise understanding of the topic under review [44]. Various guidelines exist for conducting SLR in different research fields such as software engineering [45]–[47], computer science [48], information systems [49], planning education and research [50], and health sciences [44], [51]. To conduct this review, we followed the guidelines for conducting systematic reviews proposed by [52]. Figure 2 illustrates our SLR process.

SLR consists of three key phases: planning, conducting, and reporting the review. We defined our research questions and motivation, keywords, and search string, as well as selection criteria in the planning phase of the SLR. In the conducting phase, we executed searches on digital sources using predefined search strings that were established during the planning stage. We evaluated the quality of the selected papers and extracted relevant data aligned with SLR research questions.

We used the PICOC criteria to identify the key elements that needed to be considered and frame our research questions. PICOC represents Population, Intervention, Comparison, Outcome, and Context [53]. Table 1 lists the PICOC

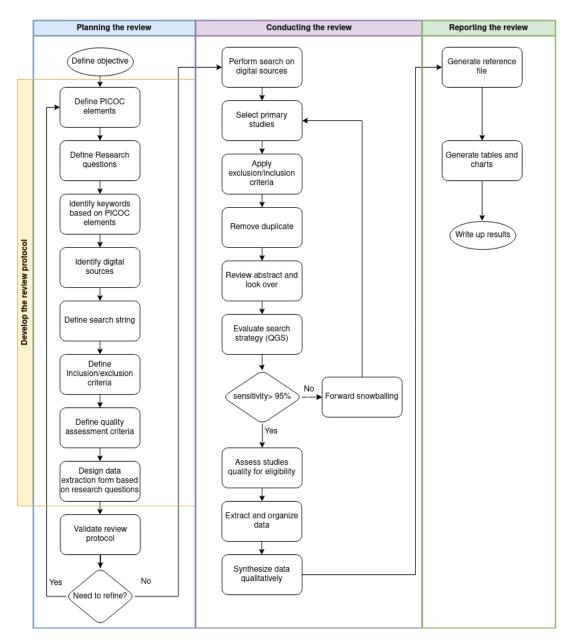


FIGURE 2. The process of SLR

elements, relevant values, and descriptions of these elements in our study.

In this section, we first introduce the tool we used to manage our SLR process and then detail our methodology for conducting our systematic literature review in planning and conducting the review subsections.

## A. SLR TOOL

Various tools have been used to conduct systematic literature reviews. Some of them are commercial such as Covidence<sup>1</sup>, DistillerSR<sup>2</sup>, and EPPI-Reviewer<sup>3</sup>; and some are free such as Cadima<sup>4</sup>, Rayyan<sup>5</sup>, RevMan<sup>6</sup>, and Parsifal<sup>7</sup>. We used the Parsifal platform to manage the SLR phases. It is an online tool developed to support the process of performing SLR. Parsifal provides researchers with an interface to invite coauthors to collaborate in a shared workspace on the SLR.

- 4https://www.cadima.info/
- <sup>5</sup>https://rayyan.qcri.org/welcome
- <sup>6</sup>https://training.cochrane.org/online-learning/core-software-cochranereviews/revman

<sup>&</sup>lt;sup>1</sup>https://www.covidence.org/home

<sup>&</sup>lt;sup>2</sup>https://www.evidencepartners.com/products/distillersr-systematicreview-software/

<sup>&</sup>lt;sup>3</sup>https://eppi.ioe.ac.uk/CMS/Default.aspx

#### TABLE 1. Elements of PICOC

Element	Description [53]	Value
Population	The problem or situation	Visually impaired navigation
Intervention	The technology, tool or method under study	SLAM
Comparison	The technology, tool or method with which the intervention is com-	-
(optional)	pared	
Outcome	Results that Intervention could produce	Lightweight, affordable, accurate, efficient assistive technology
Context	The specific context of the study	Autonomous mobility of visually impaired people

During the planning phase, this tool assists the authors by addressing the objectives, PICOC, research questions, search strings, keywords and synonyms, selection of sources, and inclusion and exclusion criteria. Parsifal offers tools for creating a quality assessment checklist and data extraction forms. In the conducting phase, this tool helps the authors import the bibtex files and select studies. It assists in identifying and eliminating duplicates among various sources, performing quality assessments, and facilitating data extraction from papers. Finally, it provides a method to document the entire SLR process.

### **B. PLANNING THE REVIEW**

The first step in conducting SLR is to establish a protocol. The protocol outlines the review procedures and ensures replicability. Within the protocol, we formulated our research questions, designed a search strategy, and defined the specific criteria for selecting relevant studies. In addition, we defined a set of criteria presented in Table 6 to evaluate the quality of the selected literature. Furthermore, to facilitate the extraction of data in alignment with our research questions, we designed a data-extraction form.

### 1) Research Questions and Motivation

The SLAM technique is widely used for the navigation of robots, autonomous drones, and self-driving cars, owing to its performance, reliability, and efficiency. Therefore, we reviewed the literature on visually impaired navigation, which was designed based on the SLAM technique. Our aim was to determine the advantages and limitations of employing this technique for visually impaired navigation as well as to identify opportunities for future research. Furthermore, we aimed to explore how extensively this method has been used in this specific area of research. Table 2 presents the research questions that guided this review, and a description of the questions.

#### Search strategy

A key step in performing SLR is to design an effective search strategy. This strategy should be executed with reasonable effort to retrieve relevant studies from digital libraries [54]. The exhaustive search process in systematic reviews is a critical factor distinguishing them from traditional literature reviews [54], leading to a wider and more precise understanding of the topic under review. To design the search string presented in Figure 3 we first extracted keywords from the PICOC elements, including population, intervention, and outcomes.

We then determined synonyms for each keyword to broaden the search string. The list of keywords and their synonyms related to each PICOC element is listed in Table 3.

**IEEE** Access

The first part of the search string (i.e. 'visual\* impair\*' OR 'blind' OR 'visually disabled' OR 'sight impaired') is relevant to the population element of the PICOC framework. The addition of an asterisk to the terms 'visual' and 'impair' allows us to include various expressions, including 'visually impaired' and 'visual impairment.' The following segment of the query, consisting of 'navigation\*' OR 'mobility' OR 'wayfinding,' also places emphasis on the population aspect within the context of the systematic review. The inclusion of an asterisk in 'navigation\*' ensures comprehensive coverage, accounting for variations such as 'navigational.' Regarding the Intervention component defined in the PICOC framework, we employed the term 'SLAM' in conjunction with synonyms identified in the literature from diverse domains where SLAM is applied, such as robotics, autonomous driving cars, and underwater SLAM. The last segment of the search string is connected to the outcome element of the PICOC. Adding keywords such as "localization" alone or the specific names of SLAM techniques did not increase the number of related papers. The search strings were employed on ten large citation databases, as listed in Table 4, to carry out an exhaustive search. We modified the base search string according to the Search Tip in each library to satisfy specific requirements.

We utilized the Advanced Search feature in digital libraries to gain more control over our search parameters. The title, abstract, and keyword fields were selected to retrieve the search results. Searching on Google Scholar is somewhat different from searching for other digital libraries. Unlike other platforms, Google Scholar does not suggest various filters, requiring the manual incorporation of filters into the search string. Additionally, to identify English-written studies, we adjusted the language preference settings within our Google Scholar account to filter the search results in English. Upon receiving the "Use fewer boolean connectors (max 8 per field)" message on Sciencedirect, we divided search string into separate queries to keep the number of boolean connectors within the limit. We then executed these queries separately, and merged the results to obtain a set of relevant studies.

#### 3) Selection criteria

Table 5 presents the selection criteria used to identify the eligible studies during the selection process. The Availability criterion included studies accessible in full text from digital

#### TABLE 2. Research questions for the SLR process

No.	Research question	Description
RQ1	What localization and mapping approaches are used for the navigation of	The target is to identify different localization and mapping techniques
	the visually impaired?	adopted for the development of assistive devices for visually impaired
		navigation.
RQ2	What are the advantages and limitations of SLAM techniques for BVI	The objective is to summarize the advantages and constraints of SLAM-
	navigation?	based approaches for visually impaired navigation.
RQ3	What challenging situations have been addressed?	The purpose of this question is to know which of the challenging condi-
		tions (e.g. crowded environment, changing view point, challenging light
		conditions, dynamic objects, etc.) relevant to navigation systems have been
		considered.
RQ4	How does the proposed solution improve navigation using SLAM for	The research question seeks to understand how SLAM techniques can
	individuals with impaired vision?	enhance mobility and navigation in individuals with visual impairments.

,	pair*" OR blind OR "visually disabled" OR "Sight impaired")
AND	
	* OR mobility OR wayfinding)
AND	
	"Simultaneous Localization and Mapping" OR "Real-time mapping and positioning" OR "Simultaneou nd position tracking" OR "mapping and localization")
AND	
(technology	( OR aid OR support OR assist*)

#### FIGURE 3. Search string

#### TABLE 3. Keywords used to design search string

Keywords	Synonyms	PICOC element
Visually impaired naviga-	Blind navigation, Navigation assistance for the visually impaired, Navigational guidance for individ-	Population
tion	uals with visual impairments, Navigational support for the visually disabled, Orientation and mobility	
	for the visually impaired, Sight-impaired navigation, Visual impairment navigation aid, low vision	
	navigation, partially sighted navigation	
SLAM	Real-time mapping and positioning, Simultaneous Localization and Mapping, Simultaneous mapping	Intervention
	and position tracking, mapping and localization	
Accurate, efficient, reliable	high-performance, precise, effective, trustworthy assistive technology	Outcome
assistive technology		

#### TABLE 4. Databases selected for the search procedure

Digital source	Web address	# of papers	Last access date
ACM Digital Library	http://portal.acm.org	4	22 Jul 2023
Google Scholar	https://scholar.google.com	0	23 Jul 2023
IEEE Xplore	http://ieeexplore.ieee.org	11	22 Jul 2023
MDPI	https://www.mdpi.com	2	23 Jul 2023
PubMed	https://www.ncbi.nlm.nih.gov/pubr	ned 3	22 Jul 2023
Science Direct	http://www.sciencedirect.com	2	22 Jul 2023
Scopus	http://www.scopus.com	22	23 Jul 2023
Springer Link	http://link.springer.com	2	22 Jul 2023
Taley & Francis	https://www.tandfonline.com	0	22 Jul 2023
Wiley Online Library	https://onlinelibrary.wiley.com	1	22 Jul 2023

databases. In addition, the Language criterion ensured the inclusion of publications written only in English. Furthermore, the Publication Period criterion restricted the inclusion of studies published between January 2017 and July 2023. This timeframe allowed us to prioritize the most current and state-of-the-art approaches. The Type of Source criterion included conference and journal papers, which were considered peer-reviewed and academically recognized sources. Books, dissertations, newsletters, speeches, technical reports, and white papers were excluded. Finally, the Relevance criterion played an important role in the exclusion process; therefore, publications outside the scope of our study were excluded based on a review of their titles and abstracts.

### C. CONDUCTING THE REVIEW

As shown in Figure 2, the review process began after the review protocol was finalized. The conducting phase is a multi-stage process that includes research identification, study selection, data extraction, and data synthesis. In the research identification step, digital libraries were searched

#### TABLE 5. Selection criteria



Criteria	Inclusion	Exclusion
Availability	Available in full text	Not accessible in specific databases
Language	English	Not written in English
Publication period	From 2017 to July 2023	Prior 2017
Type of source	Conferences and journals papers	Books, dissertation, newsletters, speeches, techni- cal reports, white papers
Relevance	Papers relevant to at least two research questions	Outside the scope of our research

using adapted search strings that were specific to each library. This search aimed to collect a pool of potentially relevant primary studies. The next step involved the selection of studies for which the relevance of each study to the review was evaluated. The steps involved in this process are illustrated in Figure. 4. During the data extraction phase, the data required from the studies were collected and analyzed. We employed the data extraction form established during the development phase of the review protocol to ensure accurate extraction of information that addresses our research questions.

### 1) Identification

During the initial phase of our review, we conducted searches across the digital libraries using custom-formulated queries for each library. The initial searches yielded a large number of papers irrelevant to our research questions, resulting in 6,809 records. As explained in Section II-B2, we employed a single query in all libraries, except ScienceDirect and Google Scholar, to retrieve relevant records. The results obtained from these searches were exported in the BibTex format, a process facilitated by the export citation features available in the libraries. The BibTex data were then imported into the Parsifal framework for subsequent stages of our review. Springer and Google Scholar do not provide direct options for exporting data in BibTex format. To address this issue, we used Zotero and its browser plugin, Zotero Connector, to streamline the process. With these tools, we added paper information from webpage views to Zotero and subsequently retrieved BibTex data.

For Springer Link, which provides only CSV files with search results, we opened the CSV in Excel and extracted the DOIs. These DOIs were then pasted into Zotero's "Add item(s) by identifier" feature. After importing the DOIs into Zotero, we selected the appropriate folder containing the imported papers and exported the collection to the BibTex format using a simple right-click. As Scholar Google does not provide easy export of a large number of records, we adopted a similar approach: creating a library, saving search results to that library, and exporting paper data in BibTex format from that library. This process ensured that we obtained the necessary data for the subsequent stages of our systematic review.

### 2) Study selection

After conducting searches in the digital libraries, we applied our selection criteria, as defined in our review protocol, to filter out irrelevant studies. Initially, records published before

#### TABLE 6. Quality assessment criteria and weights

Criteria	Weight
Is there an adequate description of the context in	0.0, 0.5, 1.0
which the research was carried out?	
Does the methodology take into account both local-	0.0, 0.1, 2.0
ization and mapping issues?	
Is the solution proposed well presented?	0.0, 0.5, 1.0
Is there a clear statement of findings?	0.0, 0.5, 1.0
Is the research design appropriate to address the aims	0.0, 0.5, 1.0
of the research?	
Does the study add value to the research community?	0.0, 0.5, 1.0

2017 were excluded. Further exclusions involved filtering out publications that were not written in English or had not been published in peer-reviewed venues. Following these steps, of the initial 6809 records found in the initial search, 5431 were excluded.

We imported the study data into the Parsifal platform in BibTeX format, as explained in Section II-C1, which helped remove duplicate studies. A total of 116 duplicate papers were excluded. We then reviewed the titles and abstracts of the remaining studies, excluding those irrelevant to our research topic. In this step, 779 studies were excluded.

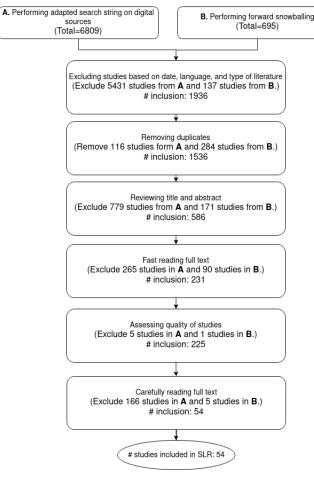
In the next step, we performed a fast reading of the full text of the remaining papers, excluding 265 studies that were outside the scope of our research. We then evaluated the quality of the studies based on the quality assessment criteria defined in the SLR protocol. Five studies were removed during the assessment of study quality. Table 6 lists the quality assessment criteria for our SLR.

We carefully read 213 full-text articles to address the research questions. As 166 articles were not relevant to at least two of our research questions, they were removed, leaving 47 articles for the final stage.

To objectively assess the performance of our search strategy, we employed the quasi-gold standard (QGS) technique, as described by [54]. Using this method, a set of articles related to the research topic is manually selected. Digital libraries are then searched based on the research strategy to identify related studies. Finally, the retrieved articles are compared with QGS, and the sensitivity of the search strategy is calculated using the following formula:

Sensitivity = 
$$\frac{\text{Number of relevant studies retrieved}}{\text{Total number of relevant studies}} \times 100$$

In our SLR, with 30 manually selected relevant studies and 48 studies retrieved using the SLR search strategy, of which



IEEE Access

FIGURE 4. Studies selection process

26 were among the manually selected studies, the resulting sensitivity was approximately 86.67%.

To provide a broader range of relevant studies, we included papers on the forward snowballing process [55]. This process involves identifying and accessing references in a paper and reviewing cited papers. We used "Cited by" feature of Google Scholar to identify these additional papers. In this stage, 695 articles were identified. After removing duplicates and applying selection criteria similar to those used for the articles obtained from digital libraries, we added seven more articles to the final collection. Consequently, 54 articles were included in this review. Figure 4 shows a diagram of the studyselection process.

It is important to note that the last search conducted in digital libraries was on July 23, 2023, and that for forward snowballing was on August 12, 2023. These dates should be considered as the starting points for future reviews. The publications included in our review are listed in Tables 7–9 and categorized based on their publication venues. These tables provide an overview of the literature, including the paper title, author names, publication year, location, and source through which the studies were discovered. Among the 54 studies included in our SLR, 27 were sourced from journals, as

presented in Table 7. The remaining 27 studies were presented at conferences, as shown in Tables 8 and 9.

### 3) Data extraction

Data extraction is a critical phase in the systematic literature review process in which relevant data from selected studies are systematically collected. To achieve this objective, we employed the data-extraction form defined in the SLR protocol. This form consists of various fields designed to retrieve answers to our research questions from each of the included articles. Within the scope of this SLR, we defined the following essential elements, each contributing to a comprehensive understanding of the reviewed literature:

- Short summary of the paper: A concise overview of the main points and findings of the study
- Localization and mapping technique: Identification of specific techniques applied for localization and mapping.
- Advantages of the presented method: The strengths associated with the localization method presented in each paper for visually impaired navigation.
- Limitations of the presented method: Identification of weaknesses or constraints associated with the localization technique.
- Types of obstacles addressed: Categorization of obstacles, static and dynamic, as a challenge during navigation.
- Challenging conditions: Explanation of other challenging scenarios that the methods are designed to handle.
- Types of sensors: Identification of sensors employed to receive data from the surroundings.
- Improvement in navigation: Identification of how SLAM-based methods enhance navigation for individuals with impaired vision.
- Possible future opportunities and directions: Exploration of potential future research areas and directions stemming from these findings.
- The research questions addressed: Identification of specific SLR research questions addressed by each study.
- Working area: Whether the method is intended for indoor, outdoor, or both indoor and outdoor environments.

### TABLE 7. List of journal publications included in SLR

Ref.	Title	Authors	Published	Year	Source
[56]	Sonification of navigation instructions for people with visual impairment	Dragan Ahmetovic and Federico Avanzini and Adriano Baratè and Cristian Bernareggi and Marco Ciardullo and Gabriele Galimberti and Luca A. Ludovico and Sergio Ma- scetti and Giorgio Presti	International Journal of Human-Computer Studies	2023	Science@Direc
[57]	Sensing and Navigation of Wearable Assistance Cognitive Systems for the Visually Impaired	Li, Guoxin and Xu, Jiaqi and Li, Zhijun and Chen, Chao and Kan, Zhen	IEEE Transactions on Cognitive and Developmental Systems	2023	IEEE Digital Library
[58]	Mixture reality-based assistive system for visually impaired people	Jucheng Song and Jixu Wang and Shuliang Zhu and Haidong Hu and Mingliang Zhai and Jiucheng Xie and Hao Gao		2023	Science@Direc
[59]	Research on Design and Motion Control of a Considerate Guide Mobile Robot for Visually Impaired People	Zhang, Bin and Okutsu, Mikiya and Ochiai, Rin and Tayama, Megumi and Lim, Hun-Ok		2023	Scopus
[60]	UNav: An Infrastructure-Independent Vision-Based Naviga- tion System for People with Blindness and Low Vision	Yang, Anbang and Beheshti, Mahya and Hudson, Todd E and Vedanthan, Rajesh and Riewpaiboon, Wachara and Mongkol- wat, Pattanasak and Feng, Chen and Rizzo, John-Ross	Sensors	2022	PubMed
[61]	Multi-Floor Indoor Localization Based on Multi-Modal Sensors	Zhou, Guangbing and Xu, Shugong and Zhang, Shunqing and Wang, Yu and Xiang, Chenlu	Sensors	2022	Scopus
[62]	Knowledge driven indoor object-goal navigation aid for visually impaired people	Hou, Xuan and Zhao, Huailin and Wang, Chenxu and Liu, Huaping	Cognitive Computa- tion and Systems	2022	Wiley Online Library
[63]	Indoor-Guided Navigation for People Who Are Blind: Crowdsourcing for Route Mapping and Assistance	Plikynas, Darius and Indriulionis, Audrius and Laukaitis, Algirdas and Sakalauskas, Leonidas	Applied Sciences (Switzerland)	2022	Scopus
[64]	A Multi-Sensory Guidance System for the Visually Impaired Using YOLO and ORB-SLAM	Jianan and Liu, Fangming and Chen, Wei	Information	2022	
[65]	Egocentric Human Trajectory Forecasting with a Wearable Camera and Multi-Modal Fusion	Qiu, Jianing and Chen, Lipeng and Gu, Xiao and Lo, Frank PW. and Tsai, Ya-Yen and Sun, Jiankai and Liu, Jiaqi and Lo, Benny		2022	Scopus
[66]	A wearable navigation device for visually impaired people based on the real-time semantic visual slam system	Chen, Zhuo and Liu, Xiaoming and Kojima, Masaru and Huang, Qiang and Arai, Tatsuo		2021	PubMed
[67]	Multimodal sensing and intuitive steering assistance improve navigation and mobility for people with impaired vision	Slade, Patrick and Tambe, Arjun and Kochenderfer, Mykel J.	I.J. Science Robotics		Scopus
[68]	Assistive Navigation Using Deep Reinforcement Learning Guiding Robot With UWB/Voice Beacons and Semantic Feedbacks for Blind and Visually Impaired People	Lu, Chen-Lung and Liu, Zi-Yan and Huang, Jui-Te and Huang, Ching-I and Wang, Bo-Hui and Chen, Yi and Wu, Nien-Hsin and Wang, Hsueh-Cheng and Giarré, Laura and Kuo, Pei-Yi		2021	Scopus
[69]	Indoor Wearable Navigation System Using 2D SLAM Based on RGB-D Camera for Visually Impaired People		Advances in Intelligent Systems and Computing	2021	Scopus
[70]	An RGB-D Camera Based Visual Positioning System for Assistive Navigation by a Robotic Navigation Aid	Zhang, He and Jin, Lingqiu and Ye, Cang	IEEE/CAA Journal of Automatica Sinica	2021	IEEE Digital Library
[71]	Hierarchical visual localization for visually impaired people using multimodal images	Yicheng and Wang, Kaiwei and Xu, Zhijie and Bai, Jian	Expert Systems with Applications	2021	Scopus
[72]	Indoor Topological Localization Based on a Novel Deep Learning Technique	bing	Cognitive Computa- tion	2020	Scopus
[73]	Combining Obstacle Avoidance and Visual Simultaneous Lo- calization and Mapping for Indoor Navigation	Jin, SongGuo and Ahmed, Minhaz Uddin and Kim, Jin Woo and Kim, Yeong Hyeon and Rhee, Phill Kyu	Symmetry	2020	MDPI
[74]	Wearable travel aid for environment perception and naviga- tion of visually impaired people	Bai, Jinqiang and Liu, Zhaoxiang and Lin, Yimin and Li, Ye and Lian, Shiguo and Liu, Dijun	land)		Scopus
[75]	An ARCore based user centric assistive navigation system for visually impaired people		Applied Sciences (Switzerland)		
[76]	Virtual-Blind-Road Following-Based Wearable Navigation Device for Blind People	Bai, Jinqiang and Lian, Shiguo and Liu, Zhaoxiang and Wang, Kai and Liu, Dijun	IEEE Transactions on Consumer Electronics	2018	IEEE Digital Library
[77]	An indoor wayfinding system based on geometric features aided graph SLAM for the visually impaired	Zhang, He and Ye, Cang	IEEE Transactions on Neural Systems and Rehabilitation Engineering	2017	PubMed
[78]	Plane-Aided Visual-Inertial Odometry for 6-DOF Pose Esti- mation of a Robotic Navigation Aid	Zhang, He and Ye, Cang	IEEE Access	2020	Scopus
[79]	SRAVIP: Smart Robot Assistant for Visually Impaired Per- sons	Albogamy, Fahad and Alotaibi, Turk and Alhawdan, Ghalib and Mohammed, Faisal	International Journal of Advanced Computer Science and Applications	2021	Forward Snowballing
[80]	A Lightweight Approach to Localization for Blind and Visually Impaired Travelers	М	Sensors	2023	Forward Snowballing
[82]	Wearable system to guide crosswalk navigation for people with visual impairment	, <u> </u>	Frontiers in Electron- ics	2022	Forward Snowballing
[83]	Indoor Low Cost Assistive Device using 2D SLAM Based on LiDAR for Visually Impaired People	Hakim, Heba and Fadhil, Ali	Iraqi Journal for Electrical & Electronic Engineering	2019	Forward Snowballing

IEEE Access

### TABLE 8. List of conference papers included in SLR (part 1)

Ref.	Title	Authors	Published		Source
	Efficient Real-Time Localization in Prior Indoor Maps Using Semantic SLAM	Goswami, R. G. and Amith, P. V. and Hari, J. and Dhaygude, A. and Krishnamurthy, P. and Rizzo, J. and Tzes, A. and Khorrami, F.	9th Inter. Conf. on Automation, Robotics and Applications (ICARA)	2023	IEEE Digi- tal Library
	Detect and Approach: Close-Range Navigation Sup- port for People with Blindness and Low Vision	Hao, Yu and Feng, Junchi and Rizzo, John-Ross and Wang, Yao and Fang, Yi	Computer Vision		Link
[87]	PathFinder: Designing a Map-Less Navigation Sys- tem for Blind People in Unfamiliar Buildings	Kuribayashi, Masaki and Ishihara, Tatsuya and Sato, Daisuke and Vongkulbhisal, Jayakorn and Ram, Karnik and Kayukawa, Seita and Takagi, Hironobu and Morishima, Shigeo and Asakawa, Chieko	Human Factors	2023	ACM Digi- tal Library
[88]	A Novel Perceptive Robotic Cane with Haptic Navi- gation for Enabling Vision-Independent Participation in the Social Dynamics of Seat Choice	Agrawal, Shivendra and West, Mary Etta and Hayes, Bradley	IEEE Inter. Conf. on Intelligent Robots and Systems	2022	Scopus
[89]	A Multi-Sensory Blind Guidance System Based on YOLO and ORB-SLAM	Rui, Chufan and Liu, Yichen and Shen, Junru and Li, Zhaobin and Xie, Zaipeng		2021	IEEE Digi- tal Library
[90]	Indoor Navigation Assistance for Visually Impaired People via Dynamic SLAM and Panoptic Segmenta- tion with an RGB-D Sensor	Ou, Wenyan and Zhang, Jiaming and Peng, Kunyu and Yang, Kailun and Jaworek, Gerhard and Müller, Karin and Stiefelhagen, Rainer	Inter. Conf.	2022	Scopus
[91]	A Wearable Robotic Device for Assistive Navigation and Object Manipulation	Jin, Lingqiu and Zhang, He and Ye, Cang	IEEE Inter. Conf. on Intelligent Robots and Systems	2021	Scopus
[92]	Multi-functional smart E-glasses for vision-based in- door navigation	Xu, Jiaqi and Xia, Haisheng and Liu, Yueyue and Li, Zhijun	Inter. Conf. on Advanced Robotics and Mechatronics (ICARM)	2021	Scopus
[93]		Lu, Jun-Li and Osone, Hiroyuki and Shitara, Akihisa and Iijima, Ryo and Ryskeldiev, Bektur and Sarcar, Sayan and Ochiai, Yoichi	Inter. Conf. on	2021	Springer Link
[95]	Guiding Blind Pedestrians in Public Spaces by Un- derstanding Walking Behavior of Nearby Pedestrians	Kayukawa, Seita and Ishihara, Tatsuya and Tak- agi, Hironobu and Morishima, Shigeo and Asakawa, Chieko		2020	ACM Digi- tal Library
[96]	A Navigation Aid for Blind People Based on Visual Simultaneous Localization and Mapping	Chen, Cing-Han and Wang, Chien-Chun and Lin, Sian-Fong		2020	IEEE Digi- tal Library
[97]		Chen, Haoye and Zhang, Yingzhi and Yang, Kailun and Martinez, Manuel and Müller, Karin and Stiefel- hagen, Rainer		2020	Scopus
	Indoor Localization for Visually Impaired Travelers Using Computer Vision on a Smartphone	-	17th Inter. web for all Conf.		tal Library
[99]	Human-Robot Interaction for Assisted Wayfinding of a Robotic Navigation Aid for the Blind	Zhang, He and Ye, Cang	Inter. Conf. on Hu- man System Inter- action, HSI	2019	Scopus
[100]	A Multi-Sensor Fusion System for Improving Indoor Mobility of the Visually Impaired	Zhao, Yu and Huang, Ran and Hu, Biao	Chinese Automation Congress (CAC)	2019	IEEE Digi- tal Library
[101]	walk Simulator and Experiments	Cohen, Joseph P. and Nowrouzezahrai, Derek and Precup, Doina and Golemo, Florian and Pal, Chris	Proceedings of Machine Learning Research		Scopus
[102]	Real-time localization and navigation in an indoor environment using monocular camera for visually im- paired	Ramesh, Kruthika and Nagananda, S. N. and Ra- masangu, Hariharan and Deshpande, Rohini	5th Inter. Conf. on Industrial Engineering and Applications (ICIEA)	2018	IEEE Digi- tal Library

### TABLE 9. List of conference papers included in SLR (part 2)

Ref.	Title	Authors	Published	Year	Source
[103]	Indoor Navigation using Text Extraction	Eden, Jake and Kawchak, Thomas and Narayanan, Vijaykr- ishnan	IEEEInter.Workshop on SignalProcessingSystems(SiPS)	2018	IEEE Digital Library
[104]	Autonomous Scooter Navigation for People with Mobility Challenges	Mulky, Rajath Swaroop and Koganti, Supradeep and Shahi, Sneha and Liu, Kaikai	IEEE Inter. Conf. on Cognitive Computing (ICCC)	2018	IEEE Digital Library
[105]	Localizing people in crosswalks using visual odometry: Pre- liminary results	Lalonde, Marc and St-Charles, Pierre-Luc and Loupias, Délia and Chapdelaine, Claude and Foucher, Samuel	Inter. Conf. on Pat- tern Recognition Ap- plications and Meth- ods (ICPRAM)	2018	Scopus
[106]	Plane-aided visual-inertial odometry for pose estimation of a 3D camera based indoor blind navigation	Zhang, He and Ye, Cang	British Machine Vi- sion Conf. (BMVC)	2017	Scopus
[107]	CCNY Smart Cane	Chen, Qingtian and Khan, Muhammad and Tsangouri, Christina and Yang, Christopher and Li, Bing and Xiao, Jizhong and Zhu, Zhigang	IEEE 7th Annual Inter. Conf. on CYBER Technology in Automation, Control, and Intelligent Systems (CYBER)	2017	IEEE Digital Library
[108]	A Cloud and Vision-Based Navigation System Used for Blind People	Bai, Jinqiang and Liu, Dijun and Su, Guobin and Fu, Zhongliang	Inter. Conf. on artifi- cial intelligence, au- tomation and control technologies	2017	ACM Digital Library
[109]	Indoor positioning and obstacle detection for visually im- paired navigation system based on LSD-SLAM	Endo, Yuki and Sato, Kei and Yamashita, Akihiro and Matsubayashi, Katsushi	Inter. Conf. on Biometrics and Kansei Engineering (ICBAKE)	2017	Scopus
[110]	SeeWay: Vision-Language Assistive Navigation for the Visually Impaired	Yang, Zongming and Yang, Liang and Kong, Liren and Wei, Ailin and Leaman, Jesse and Brooks, Johnell and Li, Bing	IEEE Inter. Conf. on Systems, Man, and Cybernetics (SMC)	2022	Forward Snowballing
[111]	The Methods of Visually Impaired Navigating and Obstacle Avoidance	Shahani, Siddharth and Gupta, Nitin	Inter. Conf. on Applied Intelligence and Sustainable Comput- ing (ICAISC)	2023	Forward Snowballing
[112]	The Design of Person Carrier Robot using SLAM and Robust Salient Detection	Yun, Youngjae and Gwon, Taeyang and Kim, Donghan	18th Inter. Conf. on Control, Automation and Systems (ICCAS)	2018	Forward Snowballing

### III. RESULT

In this section, the findings of SLR are presented. Figure 5 shows the number of studies included in this review, which focused on BVI navigation using SLAM techniques. As shown in the figure, although only papers published in the first half of 2023 are included in this review, they constitute a substantial portion of the total. The growth in the number of studies in this domain suggests an advancement in SLAM techniques and an increase in their usage for developing navigation technologies for visually impaired individuals. This section is divided into four parts to answer the research questions. It discusses the types of SLAM techniques used to develop assistive technologies for visually impaired navigation, delves into the advantages and limitations of these techniques, highlights the challenging scenarios addressed, and presents the attributes of the SLAM technology that contribute to the enhancement of visually impaired navigation.

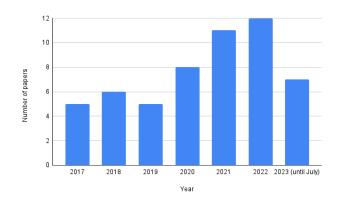


FIGURE 5. Publications included in this review on SLAM-based BVI navigation, by year

### A. RQ1. WHAT LOCALIZATION AND MAPPING APPROACHES ARE USED FOR THE NAVIGATION OF THE VISUALLY IMPAIRED?

Since there are many different types of SLAMs designed with different types of sensors, for different applications, and for different scenarios, in this section, we focus on reviewing the types of SLAM that have been used for navigation of visually impaired people. It is a key technology in robotics and computer vision and has the potential to assist visually impaired individuals with navigation. This can help visually impaired individuals by providing real-time location information, maps, and spatial awareness. Among the 54 papers surveyed, three strategies were common, as shown in Table 10. In this table, we use the exact terms mentioned in the literature for the localization and mapping techniques.

The majority of studies have leveraged established SLAM techniques, such as ORB-SLAM, while some studies have developed new solutions tailored to their needs. For example, [73] proposed visual simultaneous localization and mapping for the moving-person tracking (VSLAMMPT) method. The proposed method was designed to assist people with disabili-

ties, particularly visually impaired individuals, in navigating indoor environments. Additionally, various studies have used the SLAM components of existing frameworks, such as AR-Core and ZED camera SLAM.

It is worth noting that several studies have employed VIO and SLAM as the core components in their proposed systems, whereas others have employed them to enhance the robustness of localization [71], for comparison with alternative localization approaches [68], or to develop new localization methods [80]. For example, [80] presented a novel localization approach specifically designed for individuals with visual impairment. This method combines visual landmark identification, VIO, and spatial constraints derived from a two-dimensional (2D) floor plan.

SLAM methodologies can be categorized into featurebased, direct, and optical-flow techniques. Feature-based methods extract and describe feature points in an image, which are then matched across different images for tracking and mapping. On the other hand, direct methods directly calculate the luminosity changes of pixel blocks. Optical flow methods utilize the optical flow changes in feature points, pixel gradient points, or the entire image to track and map the environment [66].

SLAM algorithms are further categorized into optimizationand filtering-based methods, each with distinct approaches to map creation and agent localization. Optimization-based, often referred to as Graph SLAM, treats the problem as a large optimization task, where the goal is to find the set of poses and landmark positions that best explain the observed sensor measurements. This is typically achieved by constructing a graph in which nodes represent agent poses or landmarks and edges represent constraints or observations between them. The solution is determined by minimizing the global cost function, which represents the error between the predicted and actual measurements, using nonlinear optimization techniques. On the other hand, filtering-based SLAM uses recursive Bayesian filters, such as the Extended Kalman Filter (EKF) or Particle Filter, to incrementally update the map and the agent's position as new sensor data arrive.

Systems such as ORB-SLAM and RTAB-Map are featureand optimization-based, employing features and graph optimization for mapping and localization. Conversely, LSD-SLAM and DSO are examples of direct and optimizationbased SLAM. Some systems, such as Semantic SLAM, may adopt either approach, depending on their implementation. It is important to note that the method and type of SLAMs are not directly mentioned in all papers, so the information provided here is a general categorization based on common practices within each category.

The reviewed studies demonstrate the versatility of SLAM in various navigation scenarios. The specific implementation and aspects addressed in each study varied depending on the application. SLAM can be employed in environments that lack a map and can dynamically create it while navigating. This involves simultaneous map creation and localization within an environment. Alternatively, SLAM can be employed to generate maps for subsequent navigation. In this case, SLAM first builds a map of the environment and then the map is utilized during navigation. Studies have also used SLAM odometry for navigational tracking. Odometry provides a continuous estimate of the position and orientation of an agent based on the sensor readings.

Our analysis, underscored by the classifications in Table 10, indicates a strong preference for feature-based and optimization-based SLAM approaches for visually impaired navigation. This preference is likely due to the robustness and efficiency of these methods in processing visual data, which is key for real-time assistive navigation. The common use of visual sensors in SLAM techniques can be attributed to advances in computer vision and image processing, which enhance navigation capabilities by providing rich environmental information. This makes visual-sensor-based SLAM techniques the most used in the implementation of assistive technologies for the blind, offering a cost-effective, versatile, and accurate solution for real-time navigation and spatial awareness.

Figure 6 provides insight into the use of various SLAM techniques for visually impaired navigation from 2017 to the date when SLR was conducted (July 2023). This figure illustrates that visual SLAM has consistently been used across all years. Although many other techniques also operate based on visual data, we mentioned each of these techniques, as indicated in the referenced studies.

The utilization of semantic SLAM and Cartographer SLAM signifies a recent trend towards leveraging advanced spatial understanding and mapping capabilities for visually impaired navigation. Semantic SLAM incorporates higherlevel scene interpretation and enhances users' contextual awareness. On the other hand, Cartographer SLAM provides SLAM in 2D and 3D across various platforms and sensor configurations, offering innovative solutions to tackle the diverse challenges associated with BVI navigation.

ORB-SLAM algorithms, including ORB-SLAM (published in 2015), ORB-SLAM2 (published in 2017), and ORB-SLAM3 (published in 2021), have gained popularity because of their robustness and performance. This can be attributed to its efficient feature extraction and matching techniques, making it well suited for real-time navigation applications.

Customized techniques have been developed to meet specific needs. This trend indicates that researchers have adjusted the SLAM techniques to better match the specific requirements of their intended applications. This suggests closer integration of SLAM with domain-specific needs.

### B. RQ2. WHAT ARE THE ADVANTAGES AND LIMITATIONS OF SLAM TECHNIQUES FOR BVI NAVIGATION?

### 1) Advantages

Unlike many localization approaches, such as RFID- or GPSbased methods, which require infrastructure setup, SLAM does not depend on pre-existing infrastructure. It operates autonomously by creating maps and understanding the surroundings in real-time. SLAM relies on data captured by sensors already present on many mobile devices, such as smartphones, and offers a cost-effective solution for accurate localization and mapping without the need for additional hardware or subscription services.

One of the most important advantages of SLAM is its potential for real-time positioning, which determines the agent's current location and orientation. Systems leveraging ORB-SLAM, for instance, excel in pose estimation by integrating various data types, including visual, inertial, and depth information, thus enhancing accuracy beyond conventional methods [64]. This feature is pivotal not only for effective navigation but also for obstacle detection and avoidance, ensuring the safety and confidence of visually impaired users as they navigate through immediate environments [64], [89].

SLAM's ability to reuse and update maps incrementally allows for a high degree of environmental adaptation. Its capacity to relocalize within prebuilt maps or expand them as necessary ensures that users can rely on updated information for navigation [75], [76]. This adaptability is further enhanced by the capability of the system to handle dynamic environments, making it invaluable for visually impaired users who require real-time path adjustments in response to moving obstacles [73], [90].

Detailed environmental mapping facilitated by SLAM, ranging from two-dimensional layouts to complex 3D geometric and semantic maps, provides comprehensive spatial understanding [59], [67], [72]. Environmental awareness is critical for path planning and collision avoidance. Furthermore, the integration of semantic mapping enriches spatial understanding by adding contextually rich information to maps, thereby facilitating more informed decision-making and interaction with the environment [66], [100].

The integration of different types of sensors and technologies with SLAM significantly expands the scope of its application. By integrating techniques such as object detection algorithms or combining RGB-D and IMU sensor data, SLAM systems achieve a multilayered perception of the environment [64], [84]. Sensor fusion enhances a system's ability to detect and classify objects, accurately navigate, and handle dynamic elements within the environment, thereby offering a more holistic assistive solution [83], [89].

The cost-effectiveness of SLAM-based solutions attributed to their reliance on widely available low-cost sensors makes this technology particularly interesting. Systems employing monocular cameras or wearable RGB-D cameras exemplify how SLAM can be implemented in a cost-effective manner without compromising functionality, thus making advanced navigational aids accessible to more users [69], [85]. The advantages of SLAM, derived from the literature, are listed in Table 11.

#### 2) Limitations

Although SLAM technologies show great potential for improving navigation aids for the visually impaired, they are not without their limitations. These limitations can significantly

		Widely applicable techniques		
Technique	Туре	Method	Sensor type	Reference(s)
Cartographer	Scan matching	Optimization-based	LiDAR	[59], [61], [87], [95]
Hector SLAM	Scan matching	Optimization-based	LiDAR	[69], [83], [112]
LiDAR SLAM	Scan matching	Rao-Blackwellized particle filter	LiDAR	[67], [68], [79]
Dynamic-SLAM	Feature-based	Optimization-based	Visual	[90]
LSD-SLAM	Direct	Optimization-based	Visual	[109], [111]
OpenVSLAM	Feature-based	Optimization-based	Visual	[60], [93], [97]
ORB-SLAM	Feature-based	Optimization-based	Visual	[64], [89]
ORB-SLAM2	Feature-based	Optimization-based	Visual	[57], [62], [76], [82], [92], [96],
				[101]
ORB-SLAM3	Feature-based	Optimization-based	Visual	[63], [65]
Pose-graph SLAM	Feature-based	Optimization-based	Visual	[77]
RTAB-Map	Feature-based	Optimization-based	Visual	[104]
Semantic SLAM	NA	NA	Visual	[66], [84], [100]
Visual SLAM	Feature-based	Optimization-based	Visual	[58], [71], [72], [74], [85], [102],
		-		[107], [108]
DSO	Direct	Optimization-based	Visual	[105]
VIO (Visual Inertial	Feature-based	Optimization-based	Visual	[56], [98], [99]
Odometry)				
		Customized solution		
DVIO	Feature-based	Optimization-based	Visual	[70]
PAVIO	Feature-based	Optimization-based	Visual	[78], [106]
RGBD-VIO	Feature-based	Optimization-based	Visual	[91]
VSLAMMPT	Feature-based	Optimization-based	Visual	[73]
		Spatial tracking frameworks		
ARCore	Likely feature-based	Likely optimization-based	Visual	[75]
ZED camera's SLAM	Likely feature-based	Not explicitly stated	Visual	[103]
ARKit	Likely feature-based	Not explicitly stated	Visual	[80], [110]
Intel RealSense SLAM	Likely feature-based	Not explicitly stated	Visual	[88]

#### TABLE 10. Localization and mapping approaches used for visually impaired navigation, with "NA" denoting data not available.

impact the effectiveness and reliability of SLAM-based assistive systems.

A notable challenge is the computational complexity and the associated demand for system resources. The implementation of advanced SLAM algorithms and the integration of deep learning frameworks for semantic understanding introduce significant computational overhead [57], [72]. This complexity can compromise the real-time performance, which is crucial for assistive navigation. The need for appropriate hardware to process high-resolution data further underscores this limitation, potentially restricting the deployment of SLAM-based systems [88], [89].

The effectiveness of SLAM is dependent on its environmental characteristics. Accurate mapping and localization depend on the presence of distinct geometric features. In environments lacking such features or dynamically changing settings, SLAM systems may struggle to maintain accurate localization, thereby leading to navigation errors [77], [91]. This limitation is particularly evident in feature-poor areas such as long corridors or spaces with uniform surfaces, where loss of localization can occur [62].

Another critical limitation is the dependency on initial data or pre-existing maps. Some SLAM systems require sighted individuals to pre-map the environment, which can limit the flexibility and immediate usability of unmapped or altered spaces [75], [76]. This reliance on prior mapping can be a significant hurdle for deploying SLAM-based navigation aids in diverse and changing environments [82], [96].

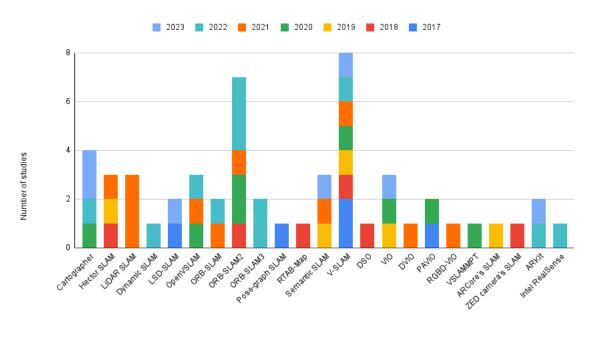
Drifting errors present a substantial challenge for maintaining the long-term accuracy of SLAM systems. Over time, small inaccuracies can accumulate, leading to significant deviations from the true trajectory, which can disorient users and compromise the navigation safety [56]. In addition, the ineffectiveness of some SLAM systems for generating dense navigation maps limits their utility in providing the detailed guidance required for visually impaired navigation, necessitating further algorithmic enhancements [64].

The performance of SLAM in dynamic environments, characterized by moving obstacles and changing conditions, remains a critical concern. Systems may fail to adapt quickly to such changes, leading to potential navigation errors and safety risks for visually impaired users [68].

Some SLAM applications require external calibration or setup, such as placement of calibration boards in specific environments. This requirement can limit the spontaneity and ease of use of SLAM-based navigation aids because it imposes additional constraints [105]. Table 12 outlines the overall limitations of SLAM, derived from the publications under review.

### C. RQ3. WHAT CHALLENGING SITUATIONS HAVE BEEN ADDRESSED?

Optimal pathfinding, perception of the surroundings, and obstacle avoidance are crucial for navigation. The precise localization of a visually impaired user within the environment is essential for these functions to operate effectively. Our surveyed papers addressed the localization and mapping problems using various techniques. Some of these studies explored other navigation-related challenges. We categorized these challenges into two groups: those relevant to environmental complexities, and those related to the sensors used to receive environmental data. Dynamic obstacles and crowded spaces constitute the challenges in the first group, whereas challenges related to changing lighting conditions and the



Techniques (as per literature terminology)

#### FIGURE 6. Evolution and adoption of SLAM techniques in BVI navigation systems over time.

rapid motion of users that results in motion blur fall into the second group. Table 13 lists studies that investigated these challenges through the integration of SLAM with other approaches. In the following section, we discuss the studies that address these challenges.

#### 1) Environmental complexities

**Crowded scenarios** Navigating crowded environments presents significant challenges for the visually impaired, leading to increased collision risks and difficulties in maintaining personal space. The absence of visual information makes it difficult to measure the distance, perceive crowd density, and locate landmarks or places of interest.

Navigation in crowded environments also poses challenges for assistive technology. For example, in assistive systems that operate based on SLAM, the presence of numerous dynamic elements, such as moving individuals and objects, introduces ambiguity into feature detection and tracking, leading to difficulties in accurately estimating the pose of the user and structure of the environment. The dynamic nature of crowds also hinders loop closure detection, disrupts map consistency, and contributes to drifts. Moreover, the lack of distinct visual landmarks in crowded scenes represents a reliable localization challenge that potentially reduces the robustness and accuracy of the overall SLAM system. Addressing these challenges requires the development of new approaches to address the complexity of such environments effectively. Several studies have examined this issue.

[59] presented a guide mobile robot engineered for the

complexities of navigating different environments while considering dynamic objects and human presence. The robot could handle crowded environments with multiple dynamic objects. To accomplish this, the robot leveraged a spatial risk map, a tool that evaluates potential object-occupied spaces, to chart a path that effectively minimizes disruptions. This paper presents experiments in which a robot successfully guided a user through the passage of multiple objects and people.

In another study, [65] introduced an egocentric human trajectory forecasting model designed for navigation in crowded environments. By leveraging a wearable camera, the model captures detailed surroundings and the user's past trajectory to predict their future. The trajectories obtained using ORB-SLAM3 were used to train the egocentric human trajectory forecasting model, which predicted the wearer's future trajectory based on the contextual cues captured by the wearable camera and the wearer's past trajectory.

Additionally, [68] addressed challenges in crowded environments using a combination of SLAM and Ultra-Wideband (UWB) positioning. However, the SLAM algorithm was found to be less effective in environments with dynamic obstacles such as pedestrians. The algorithm finds features of dynamic obstacles moving along with the robot as the assistive device, and thus it was misled that the robot did not move at all. However, using UWB positioning mitigates this issue.

In [95], the method addressed crowded environments by recognizing and predicting people's behavior while anticipating the collision risk. The system advises users to adjust their

#### TABLE 11. Key features of SLAM that benefit visually impaired navigation.

Advantages	Description	Ref.
Accurate localization	SLAM provides precise positioning within an envi-	[56]–[58], [62], [64], [67]–[70], [73]–[78], [80],
	ronment, essential for effective navigation and obsta-	[82], [83], [85], [88]–[93], [95], [97]–[99], [102],
	cle avoidance.	[105]–[110], [112]
Environmental mapping		[57]–[61], [64], [67], [69], [70], [72]–[77], [79], [83],
	spatial awareness for navigation.	[84], [87]–[90], [92], [93], [96], [97], [100], [104],
M	Durado a la consta do consta do consta do contra d	[107]–[109], [111], [112]
Map reuse	Previously created maps can be reused to enhance the efficiency and reduce the need for constant remap-	[57], [75], [76], [89], [93], [109]
	ping.	
Loop closing	SLAM corrects trajectory drifts by recognizing previ-	[57], [63], [84]
Loop closing	ously visited locations, thereby improving long-term	[57], [05], [04]
	accuracy.	
Semantic mapping	SLAM integrates contextual information into maps,	[66], [84], [100]
11 0	thereby enhancing the understanding of the environ-	
	ment and its elements.	
Object localization	SLAM identifies and positions objects within the	[72], [85], [88], [91]
	environment, facilitating interaction and navigation	
	around the obstacles.	
Dense navigation maps	SLAM generates detailed maps that provide rich en-	[64], [66], [89]
	vironmental data that are crucial for complex naviga-	
Incremental map updating	tion tasks. SLAM continuously updates maps with new informa-	[64], [69], [89]
incremental map updating	tion, ensuring that they remain accurate and current.	[04], [09], [89]
Integration with other technologies	SLAM can be combined with other technologies and	[64], [68], [72], [83]–[85], [89], [92], [96], [98]
integration with other technologies	algorithms to enhance functionality and performance.	[01], [00], [72], [03], [03], [07], [72], [70], [70]
Integration of sensors	SLAM utilizes a variety of sensors to enrich the	[58], [79], [84], [91]
	environmental perception and mapping accuracy.	
Cost-effectiveness and accessibility	SLAM's reliance on commonly available sensors	[66], [69], [76], [83], [85]
	makes it an affordable solution for widespread use.	
Ground-truth trajectory		[63], [65], [76]
Integration with 2D map		[63], [70], [75], [77], [80], [98]
		[72] [00] [100]
Dynamic environment handling		[73], [90], [109]
Re-localization		[57]
NC-IOCALIZATION		[57]
c	environmental perception and mapping accuracy. SLAM's reliance on commonly available sensors	[66], [69], [76], [83], [85]

walking speed (on-path mode) or to choose alternative routes (off-path mode). This involves comparing the 3D point cloud map to the real-time LiDAR and IMU sensor data. The system then predicts the future position and velocity of the user in order to avoid collisions.

Dynamic objects Several publications have not directly addressed the challenge of crowded environments, and have only focused on dealing with the presence of dynamic objects within the scene. In the system proposed by [90], dynamic objects can be identified, and average depth information can be provided to the user. When a dynamic object belongs to a predefined class such as a person, it can also be tracked between frames in the SLAM pipeline. The system is capable of identifying and tracking dynamic objects after ego-motion estimation to obtain average depth information. Subsequently, it can estimate the poses and speeds of these tracked dynamic objects and relay this information to the users through acoustic feedback. Depth information helps users maintain social distancing in public indoor environments such as shopping malls. To address the challenge of dynamic objects, [73] proposed a new method called visual simultaneous localization and mapping for moving person

tracking (VSLAMMPT). This method was designed to handle dynamic environments in which objects constantly move. The system also uses the expected error reduction with activesemi-supervised learning (EER–ASSL)-based person detection to eliminate noisy samples in dynamic environments. This aids in accurate detection and avoidance of dynamic obstacles.

### 2) Sensor-related

**Changes in lighting condition** Lighting changes pose a hurdle to visual SLAM systems. Illumination variations alter the visual features, interfere with accurate detection and matching across frames, impact pose estimation, and mapbuilding robustness. SLAM relies on distinctive features for operation; however, lighting changes introduce ambiguities, noise, and errors, which affect accuracy. Overcoming this challenge requires robust algorithms for dynamic lighting to ensure stable and precise localization and mapping.

The method proposed in [71] tackles the challenge of illumination changes using a deep descriptor network called a Dual Desc, which is designed to be robust against various appearance variations including illuminance changes.

#### TABLE 12. Limitations of SLAM for visually impaired navigation.

Limitations	Description	Ref.
Complexity and computational	SLAM's advanced algorithms can demand significant computational power, impacting real-time	[57], [72], [79], [88],
requirements	performance and efficiency.	[89], [91]
Dependency on environmental	The accuracy of SLAM depends on the presence of distinct environmental features, which limits	[77], [91], [111]
features	its effectiveness in feature-poor or dynamically changing environments.	
Dependence on initial	Some SLAM systems require pre-mapped environments or initial data setups by sighted individu-	[75], [76], [82], [89],
data/prior maps	als, thereby reducing the flexibility in unmapped or altered spaces.	[96]
Loss of localization in feature-		[62]
poor areas	as blank corridors or plain walls, thereby compromising navigation reliability.	
Dependency on external cali-		[105]
bration	practicality in unprepared environments.	
Drifting error	Accumulating drifting errors in SLAM can reduce the long-term accuracy, leading to potential	[56]
	navigation inaccuracies and user disorientation.	
Lack of dense navigation maps	The inability of certain SLAM systems to generate detailed dense maps can restrict their effective-	[64]
	ness in providing a comprehensive navigation guidance.	
Vulnerability in dynamic envi-	SLAM systems may struggle to adapt to dynamic environments with moving obstacles, thereby	[68]
ronments	posing navigation challenges and safety risks.	

 TABLE 13. Challenges addressed in reviewed studies using SLAM techniques

Related to	Challenges	Reference(s)
Environment	Crowded places	[59], [65], [68], [95]
Environment	Dynamic object	[59], [68], [73], [90], [109], [111]
Sensor	Fast motion	[72]
Sensor	Illumination	[61], [71], [72], [74], [81]

The network uses multimodal images (RGB, Infrared, and Depth) to generate robust attentive global descriptors and local features. These descriptors were used to retrieve coarse candidates of query images, and 2D local features, along with a 3D sparse point cloud, were used for geometric verification to select the optimal results from the retrieved candidates. The authors mentioned that their dataset included images captured at different times of the day, resulting in illumination changes between the query and database images. Despite these changes, the proposed method achieved satisfactory localization results.

The authors of [72] evaluated the influence of lighting conditions on the performance of their novel localization method. The authors captured training images during the day and test images at night, and simulated changes in lighting conditions by switching some of the lights off in locations without windows. The results showed that changes in the lighting conditions had a minor impact on the proposed method. [61] mentioned that the proposed localization scheme was verified in a typical office building environment with dramatically changing lighting conditions throughout the day; however, it does not provide detailed results or discussion on how changing lighting conditions affect the performance of the system.

The method proposed in [81] addressed changes in illumination as a challenge using the COLD and IDOL datasets, which were recorded under different weather and illumination conditions (cloudy, night, and sunny) using different mobile platforms and camera setups. These datasets were used to evaluate the strength of the localization and recognition algorithms with respect to the variations caused by human activities and changes in illumination conditions. The study also mentioned the use of Histogram of Oriented Gradients (HOG) for feature extraction, which provides preferable invariant results for lighting or shadowing.

Motion blur Blurred images in visual SLAM can lead to inaccuracies in feature detection and matching, causing issues with pose estimation, map-building, loop closure, and visual odometry. These inaccuracies can also impact depth measurements and map quality. To address this issue, strategies such as using high-frame-rate sensors, incorporating IMUs, and employing motion deblurring techniques can be employed to improve the accuracy of localization and mapping in SLAM systems. Motion blur can be caused by fast or sudden movements of the user during navigation, which can affect localization performance. [72] studied this challenge and evaluated the robustness of the localization methods. They captured 2316 blurred images on the testing day. The results showed that the proposed method performed poorly in this experiment, indicating that fast motion or sudden changes in user movement can pose a challenge to the system. The reason for this poor performance was that the object detection scores did not exceed the threshold during the experiment.

### D. RQ4. HOW THE PROPOSED SOLUTION IS EXPECTED TO ENHANCE MOBILITY AND NAVIGATION FOR VISUALLY IMPAIRED?

This section discusses how the approaches proposed by the studies included in our SLR have the potential to improve navigation for BVI people. These studies focused on diverse attributes, such as accurate pose estimation, semantic mapping, sensor fusion, and algorithmic innovations, to improve the quality of BVI navigation. Table 14 presents the categorization of attributes that contribute to enhancing the mobility and navigation of visually impaired individuals.

SLAM technology is primarily used to provide precise localization, which is critical for assistive navigation systems. Precise localization provides accurate information regarding a user's position in the environment in which the user navigates. This accuracy enables the system to offer feedback on obstacles, pathways, and points of interest, thereby allowing BVI to navigate safely and confidently. Real-time assistance has also emerged as the key feature. Providing immediate feedback on the environment enables users to travel efficiently and safely, which leads to increased mobility and independence. Semantic mapping generates maps beyond geometric data. Such representations contain not only spatial information but also the semantic meanings of objects and features within the environment. This semantic understanding offers a deeper insight into the environment. This contextual awareness is particularly beneficial for enhancing navigation accuracy, as it enables navigation systems to make decisions based on semantic context, improving obstacle avoidance, path planning, and overall navigation efficiency.

By employing robotic systems such as small robots, smart canes, and sensor-equipped suitcases, some studies have provided guidance, obstacle avoidance capabilities, and increased spatial awareness, thereby effectively providing independent navigation for visually impaired individuals. Smartphone-based solutions harness the ubiquitous nature of smartphones that are equipped with cameras and sensors. These solutions offer navigation assistance by using widely available and familiar devices. Both indoor and outdoor navigation capabilities offer a seamless transition between environments, ensuring that users receive consistent support, regardless of the scene in which they navigate. Innovative localization and mapping algorithms enhance navigation efficiency and effectiveness through tailored modifications of existing SLAM frameworks or through the creation of novel solutions. Ultimately, these advancements have led to an improved overall experience for individuals with visual impairment. Although these studies focused on different features and attributes, they all aimed to enhance mobility, independence, and overall quality of life for BVI people.

### **IV. FUTURE OPPORTUNITIES**

An effective navigation system for BVI people needs to meet mobility metrics, such as decreasing navigation time, decreasing navigation distance, decreasing contact with the environment, and increasing walking speed. These systems must be highly accurate and efficient in complex situations, such as crowded places and changing light and weather conditions. At the same time, assistive aids should be comfortable, easy to use, unobtrusive, cost-effective, lightweight, and reduce cognitive load.

In this review, we examined publications that employed SLAM techniques in their navigation approaches. One of the distinct advantages of SLAM is its applicability in diverse locations without the need for pre-built maps or additional infrastructure such as Bluetooth beacons or RFID tags. However, there is still room for improvement in various aspects of these systems, including their ability to handle complex scenarios, provide accurate obstacle information, and seamlessly transition between indoor and outdoor environments. This section discusses the open problems and research directions identified during the SLR.

Challenge scenarios and real-world studies Navigating crowded environments is a significant challenge for the visually impaired. However, studies included in the SLR that address this issue are limited. Among the studies that considered this challenge, evaluations were conducted in controlled settings, rather than addressing the complexities of real-world scenarios. It is essential to note that the applicability of these solutions to real-world scenarios such as train stations is crucial. Therefore, there is a pressing need for future studies focusing on the complexities of navigation in high-traffic public places. Similarly, confronting challenging conditions, such as changes in illumination, low-light scenarios, highspeed dynamic objects, and complex backgrounds, can enhance the robustness and versatility of navigation systems. To overcome these challenges in the field of visually impaired navigation, we can draw inspiration from other domains and adapt the proposed solutions. For instance, [116] introduced a system that utilized an image enhancement technique for ORB points and LSD line feature recovery. This approach enables the system to perform effectively in a broader range of scenarios, providing extensive spatial information, even in low-light and hazy agricultural environments.

**Long-term navigation** The development of solutions that are effective over extended navigation periods is critical for achieving autonomous navigation. These solutions must ensure accurate mapping and localization even when the maps are updated over a longer navigation duration. To address this challenge, researchers can leverage the proposed solutions in robotics, such as that presented in [117], which introduced a novel long-term SLAM system with map prediction and dynamic removal, allowing wheelchair robots to maintain precise navigation capabilities over extended periods.

**Deep learning integration** The integration of deep learning with the SLAM algorithms, adopted for BVI navigation, deserves further attention. Deep learning offers a versatile approach for enhancing various aspects of SLAM, such as precise pose estimation under challenging conditions, relocalization, and loop-closure detection. Despite challenges, such as the need for large, accurately labeled datasets, the blackbox nature of deep-learning models, and the computational intensity of SLAM systems, the association between deep learning and SLAM holds promise for advancing navigation solutions for the visually impaired, particularly in challenging scenarios.

**Indoor and outdoor navigation integration** The need for navigation systems capable of seamless transitions in both indoor and outdoor environments is crucial for enhancing the independence and mobility of BVI individuals. However, most of the reviewed papers in our SLR have primarily concentrated on indoor environments. Future research could address this challenge by developing solutions that offer unified and consistent navigation experience.

**Obstacle detection** Achieving detailed knowledge of obstacles and their characteristics is essential for BVI people. Although some papers included in the SLR addressed obstacle detection, the depth and accuracy of the obstacle informa-

Features	Description	Reference(s)
Precise Localization	Using SLAM algorithms, these solutions accurately estimate the position and orientation of visually	[64], [67], [69], [70],
	impaired users. Precise localization is essential for visually impaired navigation systems in order to	[73], [75]–[78], [82],
	ensure accurate real-time guidance, obstacle avoidance, and spatial awareness, ultimately enhancing	[89], [90], [93], [95],
	independent and safe mobility.	[97], [109]
Real-time assistance	This feature ensures that BVI users receive immediate feedback about their environment. Therefore,	[57], [66], [67], [69],
	they can be guided to navigate safely and efficiently, thereby enhancing their overall mobility and	[77], [82], [85], [88],
	independence.	[92]
Semantic mapping	Semantic mapping involves creating detailed environmental representations that go beyond geometric	[66], [72], [84], [97],
	data and enables visually impaired users to navigate with a deeper understanding of their surroundings.	[100]
Both indoor and outdoor	Systems that serve both indoor and outdoor settings allow users to transition seamlessly between	[67], [74], [85], [108],
navigation	different environments while receiving consistent support.	[111]
Innovative algorithms	Innovative algorithms lead to advancements in navigation techniques. These approaches contribute to	[66], [73], [77], [78],
	a more efficient and effective navigation, ultimately improving the overall experience of the visually	[91], [106]
	impaired.	
Robotic navigation	These solutions employ robotic systems, such as robots, smart canes, and suitcases, which are equipped	[59], [64], [67], [68],
	with sensors to assist BVI in navigating their environment.	[70], [78], [87], [89],
		[107], [112]
Smartphone based	Equipped with cameras and sensors, smartphones can be considered versatile navigation tools. These	[63], [74], [75], [77],
	solutions offer assistance through devices that are widely available and familiar.	[80], [98], [102],
		[107]–[110]

TABLE 14. Attributes of SLAM-based navigation systems that contribute to enhancing BVI navigation, along with referenced papers emphasizing each feature.

tion provided may still be limited. Future research opportunities lie in enhancing the SLAM algorithms to provide contextaware obstacle information. Researchers can draw inspiration from approaches adopted in robotics and autonomous drones such as real-time metric-semantic SLAM, as demonstrated in [118].

Semantic information integration Integrating semantic information into SLAM algorithms can significantly enhance the performance and robustness of navigation systems for BVI individuals. This information can be used to refine the mapping and localization processes and enhance the overall reliability of navigation in complex environments. For instance, semantic information can help reject outliers in loop closure detection, which is a crucial step in SLAM that involves identifying and matching previously visited locations.

**Product development and collaboration** Notably, all the reviewed approaches were prototypes in the early stages of research and are not yet practical products. This might be due to the absence of a unified community or group dedicated to solving the BVI navigation challenges. Much of the work in this domain is carried out by academic groups or small companies that often fail to produce feasible final products. This underscores a significant future opportunity to develop collaboration and to bridge the gap between research and practical implementation.

In conclusion, the future of SLAM for the visually impaired navigation is promising. Continued research efforts have the potential to develop SLAM algorithms tailored for BVI navigation, empowering visually impaired individuals with a safe and independent means of navigating their surroundings.

### **V. CONCLUSION**

This study presents a systematic literature review of recent studies on SLAM-based solutions for BVI navigation. Excluding papers published before 2017, this review focused on the latest advancements, innovations, and considerations, resulting in a more relevant and comprehensive understanding of the current state of research. Relevant data were extracted from 54 selected studies that adhered to the SLR selection criteria to address the research questions. By analyzing the selected papers based on their SLAM techniques, we observed that the majority of the studies utilized visual SLAM techniques, such as ORB-SLAM3, owing to their advantages for visual sensors.

Several studies have introduced novel strategies for addressing localization and mapping challenges tailored to the specific requirements of their research, whereas certain studies have employed existing spatial tracking frameworks to develop navigation solutions. We also investigated the advantages and limitations of the SLAM techniques, as highlighted in the studies under review. Notably, most studies have leveraged accurate localization features of SLAM.

We also investigated the challenging scenarios encountered by SLAM-based navigation systems, which have been addressed in the literature. Furthermore, we discuss how the proposed SLAM-based solutions are expected to improve the mobility and navigation of the visually impaired. Finally, we identified gaps, opportunities, and areas of interest that could be explored further in future research, such as addressing challenges in crowded environments, improving real-world applicability, integrating deep learning, and ensuring longterm navigation effectiveness in SLAM-based solutions for visually impaired navigations.

Given the widespread application of SLAM in robotic, autonomous drones, and auto-driving car navigation, these techniques can be adapted to ensure safe and independent BVI navigation. This is particularly important in dynamic and challenging environments, including those with varying lighting conditions where research opportunities remain abundant. The potential of integrating these techniques into the navigation of visually impaired individuals continues to be an open and promising avenue.



### ACKNOWLEDGMENT

We would like to extend our sincere gratitude to Giovanni Cioffi, whose insightful feedback and thorough review significantly contributed to the refinement of this manuscript.

#### REFERENCES

- P. K. Panigrahi and S. K. Bisoy, "Localization strategies for autonomous mobile robots: A review," \*Journal of King Saud University-Computer and Information Sciences\*, 2021.
- [2] Y. Alkendi, L. Seneviratne, and Y. Zweiri, "State of the art in vision-based localization techniques for autonomous navigation systems," IEEE Access, vol. 9, pp. 76847-76874, 2021.
- [3] C. Cadena, L. Carlone, H. Carrillo, Y. Latif, D. Scaramuzza, J. Neira, I. Reid, and J. J. Leonard, "Past, present, and future of simultaneous localization and mapping: Toward the robust-perception age," *IEEE Transactions on Robotics*, vol. 32, no. 6, pp. 1309–1332, 2016.
- [4] M. S. A. Khan, D. Hussain, K. Naveed, U. S. Khan, I. Q. Mundial, and A. B. Aqeel, "Investigation of Widely Used SLAM Sensors Using Analytical Hierarchy Process," Journal of Sensors, vol. 2022, 2022.
- [5] S. Real and A. Araujo, "Navigation systems for the blind and visually impaired: Past work, challenges, and open problems," Sensors, vol. 19, no. 15, p. 3404, 2019.
- [6] M. D. Messaoudi, B.-A. J. Menelas, and H. Mcheick, "Review of Navigation Assistive Tools and Technologies for the Visually Impaired," Sensors, vol. 22, no. 20, p. 7888, 2022.
- [7] A. T. Parker, M. Swobodzinski, J. D. Wright, K. Hansen, B. Morton, and E. Schaller, "Wayfinding tools for people with visual impairments in real-world settings: a literature review of recent studies," in Frontiers in Education, vol. 6, p. 723816, 2021.
- [8] S. Khan, S. Nazir, and H. U. Khan, "Analysis of navigation assistants for blind and visually impaired people: A systematic review," IEEE Access, vol. 9, pp. 26712-26734, 2021.
- [9] M. R. M. Romlay, S. F. Toha, A. M. Ibrahim, and I. Venkat, "Methodologies and evaluation of electronic travel aids for the visually impaired people: a review," Bulletin of Electrical Engineering and Informatics, vol. 10, no. 3, pp. 1747-1758, 2021.
- [10] X. Zhang, X. Yao, L. Hui, F. Song, and F. Hu, "A Bibliometric Narrative Review on Modern Navigation Aids for People with Visual Impairment," Sustainability, vol. 13, no. 16, p. 8795, 2021.
- [11] K. Manjari, M. Verma, and G. Singal, "A survey on assistive technology for visually impaired," Internet of Things, vol. 11, p. 100188, 2020.
- [12] Md M. Islam, M. S. Sadi, K. Z. Zamli, and M. M. Ahmed, "Developing walking assistants for visually impaired people: A review," IEEE Sensors Journal, vol. 19, no. 8, pp. 2814-2828, 2019.
- [13] H. Fernandes, P. Costa, V. Filipe, H. Paredes, and J. Barroso, "A review of assistive spatial orientation and navigation technologies for the visually impaired," Universal Access in the Information Society, vol. 18, no. 1, pp. 155-168, 2019.
- [14] M. D. Messaoudi, B.-A. J. Menelas, and H. Mcheick, "Review of Navigation Assistive Tools and Technologies for the Visually Impaired," Sensors, vol. 22, no. 20, pp. 7888, 2022.
- [15] D. Khan, Z. Cheng, H. Uchiyama, S. Ali, M. Asshad, and K. Kiyokawa, "Recent advances in vision-based indoor navigation: A systematic literature review," Computers & Graphics, 2022.
- [16] J. Wang, E. Liu, Y. Geng, X. Qu, and R. Wang, "A Survey of 17 Indoor Travel Assistance Systems for Blind and Visually Impaired People," IEEE Transactions on Human-Machine Systems, vol. 52, no. 1, pp. 134-148, 2021.
- [17] D. Plikynas, A. Žvironas, M. Gudauskis, A. Budrionis, P. Daniušis, and I. Sliesoraitytė, "Research advances of indoor navigation for blind people: A brief review of technological instrumentation," IEEE Instrumentation & Measurement Magazine, vol. 23, no. 4, pp. 22-32, 2020.
- [18] A. R. Façanha, T. Darin, W. Viana, and J. Sánchez, "O&M indoor virtual environments for people who are blind: A systematic literature review," ACM Transactions on Accessible Computing (TACCESS), vol. 13, no. 2, pp. 1-42, 2020.
- [19] W. C. S. Simões, G. S. Machado, A. Sales, M. M. de Lucena, N. Jazdi, and V. F. de Lucena, "A review of technologies and techniques for indoor navigation systems for the visually impaired," Sensors, vol. 20, no. 14, p. 3935, 2020.

- [20] D. Plikynas, A. Žvironas, A. Budrionis, and M. Gudauskis, "Indoor navigation systems for visually impaired persons: Mapping the features of existing technologies to user needs," Sensors, vol. 20, no. 3, p. 636, 2020.
- [21] R. N. Kandalan and K. Namuduri, "Techniques for constructing indoor navigation systems for the visually impaired: A review," IEEE Transactions on Human-Machine Systems, vol. 50, no. 6, pp. 492-506, 2020.
- [22] A. Zvironas, M. Gudauskis, and D. Plikynas, "Indoor electronic traveling aids for visually impaired: systemic review," in 2019 International Conference on Computational Science and Computational Intelligence (CSCI), pp. 936-942, IEEE, 2019.
- [23] H. Walle, C. De Runz, B. Serres, and G. Venturini, "A Survey on Recent Advances in AI and Vision-Based Methods for Helping and Guiding Visually Impaired People," Applied Sciences, vol. 12, no. 5, p. 2308, 2022.
- [24] M. M. Valipoor and A. de Antonio, "Recent trends in computer visiondriven scene understanding for VI/blind users: a systematic mapping," Universal Access in the Information Society, pp. 1-23, 2022.
- [25] Z. Fei, E. Yang, H. Hu, and H. Zhou, "Review of machine vision-based electronic travel aids," in 2017 23rd International Conference on Automation and Computing (ICAC), pp. 1-7, IEEE, 2017.
- [26] S. Sivan and G. Darsan, "Computer vision-based assistive technology for blind and visually impaired people," in Proceedings of the 7th International Conference on Computing Communication and Networking Technologies, pp. 1-8, 2016.
- [27] R. Jafri, S. A. Ali, H. R. Arabnia, and S. Fatima, "Computer vision-based object recognition for the visually impaired in an indoors environment: a survey," The Visual Computer, vol. 30, no. 11, pp. 1197-1222, 2014.
- [28] P. Xu, G. A. Kennedy, F.-Y. Zhao, W.-J. Zhang, and R. Van Schyndel, "Wearable obstacle avoidance electronic travel aids for blind and visually impaired individuals: A systematic review," IEEE Access, 2023.
- [29] M. Hersh, "Wearable travel aids for blind and partially sighted people: A review with a focus on design issues," Sensors, vol. 22, no. 14, p. 5454, 2022.
- [30] A. D. P. Dos Santos, A. H. G. Suzuki, F. O. Medola, and A. Vaezipour, "A systematic review of wearable devices for orientation and mobility of adults with visual impairment and blindness," IEEE Access, vol. 9, pp. 162306-162324, 2021.
- [31] R. Tapu, B. Mocanu, and T. Zaharia, "Wearable assistive devices for visually impaired: A state of the art survey," Pattern Recognition Letters, vol. 137, pp. 37-52, 2020.
- [32] A. Chaudhary, Dr Verma, and others, "State of Art on Wearable Device to Assist Visually Impaired Person Navigation in Outdoor Environment," in Proceedings of 2nd International Conference on Advanced Computing and Software Engineering (ICACSE), 2019.
- [33] D. Dakopoulos and N. G. Bourbakis, "Wearable obstacle avoidance electronic travel aids for the blind: a survey," IEEE Transactions on Systems, Man, and Cybernetics, Part C (Applications and Reviews), vol. 40, no. 1, pp. 25-35, 2009.
- [34] K. Thiyagarajan, S. Kodagoda, M. Luu, T. Duggan-Harper, D. Ritchie, K. Prentice, and J. Martin, "Intelligent Guide Robots for People who are Blind or have Low Vision: A Review," Vision Rehabilitation International, vol. 13, no. 1, pp. 1-15, 2022.
- [35] Md N. Alam, Md M. Islam, Md A. Habib, and M. B. Mredul, "Staircase detection systems for the visually impaired people: a review," International Journal of Computer Science and Information Security (IJCSIS), vol. 16, no. 12, pp. 13-18, 2018.
- [36] A. Kinra, W. Walia, and S. Sharanya, "A Comprehensive and Systematic Review of Deep Learning Based Object Recognition Techniques for the Visually Impaired," in 2023 2nd International Conference on Computational Systems and Communication (ICCSC), pp. 1-6, IEEE, 2023.
- [37] K. M. Reyes Leiva, M. Jaén-Vargas, B. Codina, and J. J. Serrano Olmedo, "Inertial measurement unit sensors in assistive technologies for visually impaired people, a review," Sensors, vol. 21, no. 14, p. 4767, 2021.
- [38] F. E.-Z. El-Taher, A. Taha, J. Courtney, and S. Mckeever, "A systematic review of urban navigation systems for visually impaired people," Sensors, vol. 21, no. 9, p. 3103, 2021.
- [39] G. Motta et al., "Overview of smart white canes: connected smart cane from front end to back end," in Mobility of Visually Impaired People, pp. 469-535, Springer, 2018.
- [40] H. L. Tan, T. Aplin, T. McAuliffe, and H. Gullo, "An exploration of smartphone use by, and support for people with vision impairment: a scoping review," Disability and Rehabilitation: Assistive Technology, pp. 1-26, 2022.
- [41] A. Budrionis, D. Plikynas, P. Daniušis, and A. Indrulionis, "Smartphonebased computer vision travelling aids for blind and visually impaired

individuals: A systematic review," Assistive Technology, vol. 34, no. 2, pp. 178-194, 2022.

- [42] A. Khan and S. Khusro, "An insight into smartphone-based assistive solutions for visually impaired and blind people: issues, challenges and opportunities," Universal Access in the Information Society, vol. 20, no. 2, pp. 265-298, 2021.
- [43] M. J. Grant and A. Booth, "A typology of reviews: an analysis of 14 review types and associated methodologies," Health Information & Libraries Journal, vol. 26, no. 2, pp. 91-108, 2009.
- [44] D. Pati and L. N. Lorusso, "How to write a systematic review of the literature," HERD: Health Environments Research & Design Journal, vol. 11, no. 1, pp. 15-30, 2018.
- [45] Staffs Keele and others, "Guidelines for performing systematic literature reviews in software engineering," Technical report, ver. 2.3 ebse technical report, ebse, 2007.
- [46] B. Kitchenham, O. P. Brereton, D. Budgen, M. Turner, J. Bailey, and S. Linkman, "Systematic literature reviews in software engineering–a systematic literature review," Information and Software Technology, vol. 51, no. 1, pp. 7-15, 2009.
- [47] K. Petersen, S. Vakkalanka, and L. Kuzniarz, "Guidelines for conducting systematic mapping studies in software engineering: An update," Information and Software Technology, vol. 64, pp. 1-18, 2015.
- [48] A. Carrera-Rivera, W. Ochoa-Agurto, F. Larrinaga, and G. Lasa, "How-to conduct a systematic literature review: A quick guide for computer science research," MethodsX, p. 101895, 2022.
- [49] C. Okoli and K. Schabram, "A guide to conducting a systematic literature review of information systems research," 2010.
- [50] Y. Xiao and M. Watson, "Guidance on conducting a systematic literature review," Journal of Planning Education and Research, vol. 39, no. 1, pp. 93-112, 2019.
- [51] A. Fink, Conducting Research Literature Reviews: From the Internet to Paper, Sage publications, 2019.
- [52] B. Kitchenham et al., "Guidelines for performing systematic literature reviews in software engineering version 2.3," Engineering, vol. 45, no. 4ve, pp. 1051, 2007.
- [53] D. Papaioannou, A. Sutton, and A. Booth, "Systematic approaches to a successful literature review," Systematic approaches to a successful literature review, pp. 1-336, 2016, SAGE Publications Ltd.
- [54] H. Zhang, M. A. Babar, and P. Tell, "Identifying relevant studies in software engineering," Information and Software Technology, vol. 53, no. 6, pp. 625-637, 2011.
- [55] C. Wohlin, "Guidelines for snowballing in systematic literature studies and a replication in software engineering," in Proceedings of the 18th International Conference on Evaluation and Assessment in Software Engineering, pp. 1-10, 2014.
- [56] D. Ahmetovic, F. Avanzini, A. Baratè, C. Bernareggi, M. Ciardullo, G. Galimberti, L. A. Ludovico, S. Mascetti, and G. Presti, "Sonification of navigation instructions for people with visual impairment," International Journal of Human-Computer Studies, vol. 177, p. 103057, 2023.
- [57] G. Li, J. Xu, Z. Li, C. Chen, and Z. Kan, "Sensing and Navigation of Wearable Assistance Cognitive Systems for the Visually Impaired," IEEE Transactions on Cognitive and Developmental Systems, 2022.
- [58] J. Song, J. Wang, S. Zhu, H. Hu, M. Zhai, J. Xie, and H. Gao, "Mixture reality-based assistive system for visually impaired people," Displays, vol. 78, p. 102449, 2023.
- [59] B. Zhang, M. Okutsu, R. Ochiai, M. Tayama, and H. Lim, "Research on Design and Motion Control of a Considerate Guide Mobile Robot for Visually Impaired People," IEEE Access, 2023.
- [60] A. Yang, M. Beheshti, T. E. Hudson, R. Vedanthan, W. Riewpaiboon, P. Mongkolwat, C. Feng, and J.-R. Rizzo, "UNav: An Infrastructure-Independent Vision-Based Navigation System for People with Blindness and Low Vision," Sensors, vol. 22, no. 22, p. 8894, 2022.
- [61] G. Zhou, S. Xu, S. Zhang, Y. Wang, and C. Xiang, "Multi-Floor Indoor Localization Based on Multi-Modal Sensors," Sensors, vol. 22, no. 11, p. 4162, 2022.
- [62] X. Hou, H. Zhao, C. Wang, and H. Liu, "Knowledge-driven indoor objectgoal navigation aid for visually impaired people," Cognitive Computation and Systems, vol. 4, no. 4, pp. 329-339, 2022.
- [63] D. Plikynas, A. Indriulionis, A. Laukaitis, and L. Sakalauskas, "Indoorguided navigation for people who are blind: Crowdsourcing for route mapping and assistance," Applied Sciences, vol. 12, no. 1, p. 523, 2022.
- [64] Z. Xie, Z. Li, Y. Zhang, J. Zhang, F. Liu, and W. Chen, "A multi-sensory guidance system for the visually impaired using YOLO and ORB-SLAM," Information, vol. 13, no. 7, p. 343, 2022.

- [65] J. Qiu, L. Chen, X. Gu, F. P-W Lo, Y.-Y. Tsai, J. Sun, J. Liu, and B. Lo, "Egocentric human trajectory forecasting with a wearable camera and multi-modal fusion," IEEE Robotics and Automation Letters, vol. 7, no. 4, pp. 8799-8806, 2022.
- [66] Z. Chen, X. Liu, M. Kojima, Q. Huang, and T. Arai, "A wearable navigation device for visually impaired people based on the real-time semantic visual SLAM system," Sensors, vol. 21, no. 4, p. 1536, 2021.
- [67] P. Slade, A. Tambe, and M. J. Kochenderfer, "Multimodal sensing and intuitive steering assistance improve navigation and mobility for people with impaired vision," Science Robotics, vol. 6, no. 59, p. eabg6594, 2021.
- [68] C.-L. Lu, Z.-Y. Liu, J.-T. Huang, C.-I. Huang, B.-H. Wang, Y. Chen, N. Wu, H.-C. Wang, L. Giarré, and P.-Y. Kuo, "Assistive navigation using deep reinforcement learning guiding robot with UWB/voice beacons and semantic feedbacks for blind and visually impaired people," Frontiers in Robotics and AI, p. 176, 2021.
- [69] H. Hakim and A. Fadhil, "Indoor Wearable Navigation System Using 2D SLAM Based on RGB-D Camera for Visually Impaired People," in Proceedings of First International Conference on Mathematical Modeling and Computational Science, pp. 661-672, 2021.
- [70] H. Zhang, L. Jin, and C. Ye, "An RGB-D Camera Based Visual Positioning System for Assistive Navigation by a Robotic Navigation Aid," IEEE/CAA Journal of Automatica Sinica, vol. 8, no. 8, pp. 1389-1400, 2021.
- [71] R. Cheng, W. Hu, H. Chen, Y. Fang, K. Wang, Z. Xu, and J. Bai, "Hierarchical visual localization for visually impaired people using multimodal images," Expert Systems with Applications, vol. 165, p. 113743, 2021.
- [72] Q. Liu, R. Li, H. Huosheng, and D. Gu, "Indoor topological localization based on a novel deep learning technique," Cognitive Computation, vol. 12, pp. 528-541, 2020.
- [73] S. Jin, M. U. Ahmed, J. W. Kim, Y. H. Kim, and P. K. Rhee, "Combining obstacle avoidance and visual simultaneous localization and mapping for indoor navigation," Symmetry, vol. 12, no. 1, p. 119, 2020.
- [74] J. Bai, Z. Liu, Y. Lin, Y. Li, S. Lian, and D. Liu, "Wearable travel aid for environment perception and navigation of visually impaired people," Electronics, vol. 8, no. 6, p. 697, 2019.
- [75] X. Zhang, X. Yao, Y. Zhu, and F. Hu, "An ARCore based user-centric assistive navigation system for visually impaired people," Applied Sciences, vol. 9, no. 5, p. 989, 2019.
- [76] J. Bai, S. Lian, Z. Liu, K. Wang, and D. Liu, "Virtual-blind-road followingbased wearable navigation device for blind people," IEEE Transactions on Consumer Electronics, vol. 64, no. 1, pp. 136-143, 2018.
- [77] H. Zhang and C. Ye, "An indoor wayfinding system based on geometric features aided graph SLAM for the visually impaired," IEEE Transactions on Neural Systems and Rehabilitation Engineering, vol. 25, no. 9, pp. 1592-1604, 2017.
- [78] H. Zhang and C. Ye, "Plane-aided visual-inertial odometry for 6-DOF pose estimation of a robotic navigation aid," IEEE Access, vol. 8, pp. 90042-90051, 2020.
- [79] F. Albogamy, T. Alotaibi, G. Alhawdan, and F. Mohammed, "SRAVIP: Smart Robot Assistant for Visually Impaired Persons," International Journal of Advanced Computer Science and Applications, vol. 12, no. 7, 2021.
- [80] R. Crabb, S. A. Cheraghi, and J. M. Coughlan, "A Lightweight Approach to Localization for Blind and Visually Impaired Travelers," Sensors, vol. 23, no. 5, p. 2701, 2023.
- [81] D. S. Salih and A. M. Ali, "Appearance-based indoor place recognition for localization of the visually impaired person," ZANCO Journal of Pure and Applied Sciences, vol. 31, no. 4, p. 2412, 2019.
- [82] H. Son and J. Weiland, "Wearable System to Guide Crosswalk Navigation for People With Visual Impairment," Frontiers in Electronics, vol. 2, article 790081, 2022.
- [83] H. Hakim and A. Fadhil, "Indoor Low Cost Assistive Device using 2D SLAM Based on LiDAR for Visually Impaired People," Iraqi Journal for Electrical & Electronic Engineering, vol. 15, no. 2, 2019.
- [84] RG Goswami, PV Amith, J Hari, A Dhaygude, P Krishnamurthy, J Rizzo, A Tzes, and F Khorrami, "Efficient Real-Time Localization in Prior Indoor Maps Using Semantic SLAM," in 2023 9th International Conference on Automation, Robotics and Applications (ICARA), pp. 299-303, 2023.
- [85] Y. Hao, J. Feng, J.-R. Rizzo, Y. Wang, and Y. Fang, "Detect and Approach: Close-Range Navigation Support for People with Blindness and Low Vision," in European Conference on Computer Vision, pp. 607-622, 2022.
- [86] S. Kayukawa, K. Higuchi, S. Morishima, and K. Sakurada, "3DMovieMap: an Interactive Route Viewer for Multi-Level Buildings," in Extended Abstracts of the 2023 CHI Conference on Human Factors in Computing Systems, pp. 1-11, 2023.

- [87] M. Kuribayashi, T. Ishihara, D. Sato, J. Vongkulbhisal, K. Ram, S. Kayukawa, H. Takagi, S. Morishima, and C. Asakawa, "PathFinder: Designing a Map-less Navigation System for Blind People in Unfamiliar Buildings," in Proceedings of the 2023 CHI Conference on Human Factors in Computing Systems, pp. 1-16, 2023.
- [88] S. Agrawal, M. E. West, and B. Hayes, "A novel perceptive robotic cane with haptic navigation for enabling vision-independent participation in the social dynamics of seat choice," in 2022 IEEE/RSJ International Conference on Intelligent Robots and Systems (IROS), pp. 9156-9163, 2022.
- [89] C. Rui, Y. Liu, J. Shen, Z. Li, and Z. Xie, "A multi-sensory blind guidance system based on YOLO and ORB-SLAM," in 2021 IEEE International Conference on Progress in Informatics and Computing (PIC), pp. 409-414, 2021.
- [90] W. Ou, J. Zhang, K. Peng, K. Yang, G. Jaworek, K. Müller, and R. Stiefelhagen, "Indoor Navigation Assistance for Visually Impaired People via Dynamic SLAM and Panoptic Segmentation with an RGB-D Sensor," arXiv preprint arXiv:2204.01154, 2022.
- [91] L. Jin, H. Zhang, and C. Ye, "A Wearable Robotic Device for Assistive Navigation and Object Manipulation," in 2021 IEEE/RSJ International Conference on Intelligent Robots and Systems (IROS), pp. 765-770, 2021.
- [92] J. Xu, H. Xia, Y. Liu, and Z. Li, "Multi-functional Smart E-Glasses for Vision-Based Indoor Navigation," in 2021 6th IEEE International Conference on Advanced Robotics and Mechatronics (ICARM), pp. 267-272, 2021.
- [93] J.-L. Lu, H. Osone, A. Shitara, R. Iijima, B. Ryskeldiev, S. Sarcar, and Y. Ochiai, "Personalized Navigation that Links Speaker's Ambiguous Descriptions to Indoor Objects for Low Vision People," in International Conference on Human-Computer Interaction, pp. 412-423, 2021.
- [94] G. Liu, T. Yu, C. Yu, H. Xu, S. Xu, C. Yang, F. Wang, H. Mi, and Y. Shi, "Tactile Compass: Enabling Visually Impaired People to Follow a Path with Continuous Directional Feedback," in Proceedings of the 2021 CHI Conference on Human Factors in Computing Systems, pp. 1-13, 2021.
- [95] S. Kayukawa, T. Ishihara, H. Takagi, S. Morishima, and C. Asakawa, "Guiding Blind Pedestrians in Public Spaces by Understanding Walking Behavior of Nearby Pedestrians," in Proceedings of the ACM on Interactive, Mobile, Wearable and Ubiquitous Technologies, vol. 4, no. 3, pp. 1-22, 2020.
- [96] C.-H. Chen, C.-C. Wang, and S.-F. Lin, "A Navigation Aid for Blind People Based on Visual Simultaneous Localization and Mapping," in 2020 IEEE International Conference on Consumer Electronics-Taiwan (ICCE-Taiwan), pp. 1-2, 2020.
- [97] H. Chen, Y. Zhang, K. Yang, M. Martinez, K. Müller, and R. Stiefelhagen, "Can We Unify Perception and Localization in Assisted Navigation? An Indoor Semantic Visual Positioning System for Visually Impaired People," in Computers Helping People with Special Needs: 17th International Conference, ICCHP 2020, Lecco, Italy, September 9–11, 2020, Proceedings, Part I 17, pp. 97-104, 2020.
- [98] G. Fusco and J. M. Coughlan, "Indoor Localization for Visually Impaired Travelers Using Computer Vision on a Smartphone," in Proceedings of the 17th International Web for All Conference, pp. 1-11, 2020.
- [99] H. Zhang and C. Ye, "Human-Robot Interaction for Assisted Wayfinding of a Robotic Navigation Aid for the Blind," in 2019 12th International Conference on Human System Interaction (HSI), pp. 137-142, 2019.
- [100] Y. Zhao, R. Huang, and B. Hu, "A Multi-Sensor Fusion System for Improving Indoor Mobility of the Visually Impaired," in 2019 Chinese Automation Congress (CAC), pp. 2950-2955, 2019.
- [101] M. Weiss, S. Chamorro, R. Girgis, M. Luck, S. E. Kahou, J. P. Cohen, D. Nowrouzezahrai, D. Precup, F. Golemo, and C. Pal, "Navigation Agents for the Visually Impaired: A Sidewalk Simulator and Experiments," in Conference on Robot Learning, pp. 1314-1327, 2020.
- [102] K. Ramesh, S. N. Nagananda, H. Ramasangu, and R. Deshpande, "Realtime Localization and Navigation in an Indoor Environment Using Monocular Camera for Visually Impaired," in 2018 5th International Conference on Industrial Engineering and Applications (ICIEA), pp. 122-128, 2018.
- [103] J. Eden, T. Kawchak, and V. Narayanan, "Indoor Navigation Using Text Extraction," in 2018 IEEE International Workshop on Signal Processing Systems (SiPS), pp. 112-117, 2018.
- [104] R. S. Mulky, S. Koganti, S. Shahi, and K. Liu, "Autonomous Scooter Navigation for People with Mobility Challenges," in 2018 IEEE International Conference on Cognitive Computing (ICCC), pp. 87-90, 2018.
- [105] M. Lalonde, P.-L. St-Charles, D. Loupias, C. Chapdelaine, and S. Foucher, "Localizing People in Crosswalks using Visual Odometry: Preliminary Results," in ICPRAM, pp. 482-487, 2018.

- [106] H. Zhang and C. Ye, "Plane-aided visual-inertial odometry for pose estimation of a 3D camera based indoor blind navigation," in 28th British Machine Vision Conference, 2017.
- [107] Q. Chen, M. Khan, C. Tsangouri, C. Yang, B. Li, J. Xiao, and Z. Zhu, "CCNY smart cane," in 2017 IEEE 7th Annual International Conference on CYBER Technology in Automation, Control, and Intelligent Systems (CYBER), pp. 1246-1251, 2017.
- [108] J. Bai, D. Liu, G. Su, and Z. Fu, "A cloud and vision-based navigation system used for blind people," in Proceedings of the 2017 International Conference on Artificial Intelligence, Automation and Control Technologies, pp. 1-6, 2017.
- [109] Y. Endo, K. Sato, A. Yamashita, and K. Matsubayashi, "Indoor positioning and obstacle detection for visually impaired navigation system based on LSD-SLAM," in 2017 International Conference on Biometrics and Kansei Engineering (ICBAKE), pp. 158-162, 2017.
- [110] Z. Yang, L. Yang, L. Kong, A. Wei, J. Leaman, J. Brooks, and B. Li, "See-Way: Vision-Language Assistive Navigation for the Visually Impaired," in 2022 IEEE International Conference on Systems, Man, and Cybernetics (SMC), pp. 52-58, 2022.
- [111] S. Shahani and N. Gupta, "The Methods of Visually Impaired Navigating and Obstacle Avoidance," in 2023 International Conference on Applied Intelligence and Sustainable Computing (ICAISC), pp. 1-6, 2023.
- [112] Y. Yun, T. Gwon, and D. Kim, "The Design of Person Carrier Robot using SLAM and Robust Salient Detection," in 2018 18th International Conference on Control, Automation and Systems (ICCAS), pp. 196-201, 2018.
- [113] S. Sumikura, M. Shibuya, and K. Sakurada, "OpenVSLAM: A versatile visual SLAM framework," in Proceedings of the 27th ACM International Conference on Multimedia, pp. 2292-2295, 2019.
- [114] R. Mur-Artal, J. M. M. Montiel, and J. D. Tardos, "ORB-SLAM: a versatile and accurate monocular SLAM system," in IEEE Transactions on Robotics, vol. 31, no. 5, pp. 1147-1163, 2015.
- [115] R. Mur-Artal and J. D. Tardós, "ORB-SLAM2: An open-source SLAM system for monocular, stereo, and RGB-D cameras," in IEEE Transactions on Robotics, vol. 33, no. 5, pp. 1255-1262, 2017.
- [116] R. Islam, H. Habibullah, and T. Hossain, "AGRI-SLAM: A Real-Time Stereo Visual SLAM for Agricultural Environment," in Autonomous Robots, pp. 1-20, 2023, Springer.
- [117] T. Deng, H. Xie, J. Wang, and W. Chen, "Long-Term Visual Simultaneous Localization and Mapping: Using a Bayesian Persistence Filter-Based Global Map Prediction," in IEEE Robotics & Automation Magazine, vol. 30, no. 1, pp. 36-49, 2023, IEEE.
- [118] A. Rosinol, M. Abate, Y. Chang, and L. Carlone, "Kimera: an open-source library for real-time metric-semantic localization and mapping," in 2020 IEEE International Conference on Robotics and Automation (ICRA), pp. 1689-1696, 2020, IEEE.



**MARZIYEH BAMDAD** is currently pursuing her Ph.D. in computer science at the University of Zurich, supervised by Prof. Davide Scaramuzza, and serves as a research assistant at the Zurich University of Applied Sciences in Switzerland. Her Ph.D. research is dedicated to developing innovative solutions for visually impaired navigation, harnessing the potential of Visual Simultaneous Localization and Mapping (Visual SLAM) technologies.



**DAVIDE SCARAMUZZA** is a Professor of Robotics and Perception at the University of Zurich. He did his Ph.D. at ETH Zurich, a postdoc at the University of Pennsylvania, and was a visiting professor at Stanford University. His research focuses on autonomous, agile microdrone navigation using standard and event-based cameras. He pioneered autonomous, vision-based navigation of drones, which inspired the navigation algorithm of the NASA Mars helicopter and many drone

companies. He contributed significantly to visual-inertial state estimation, vision-based agile navigation of micro-drones, and low-latency, robust perception with event cameras, which were transferred to many products, from drones to automobiles, cameras, AR/VR headsets, and mobile devices. In 2022, his team demonstrated that an AI-controlled, vision-based drone could outperform the world champions of drone racing, a result that was published in Nature. He is a consultant for the United Nations on disaster response and disarmament. He has won many awards, including an IEEE Technical Field Award, the IEEE Robotics and Automation Society Early Career Award, a European Research Council Consolidator Grant, a Google Research Award, two NASA TechBrief Awards, and many paper awards. In 2015, he co-founded Zurich-Eye, today Meta Zurich, which developed the world-leading virtual-reality headset Meta Quest. In 2020, he co-founded SUIND, which builds autonomous drones for precision agriculture. Many aspects of his research have been featured in the media, such as The New York Times, The Economist, and Forbes.



**ALIREZA DARVISHY** is professor for ICT Accessibility and head of the ICT Accessibility Lab at Zurich University of Applied Sciences in Switzerland. He serves an independent reviewer for European research projects such as the Active Assisted Living (AAL) program, and is principle investigator of the "Accessible Scientific PDFs for All" project, funded by the Swiss National Science Foundation.

...