GLAD: Grounded Layered Autonomous Driving for Complex Service Tasks

Yan Ding, Cheng Cui, Xiaohan Zhang, and Shiqi Zhang

Abstract-Given the current point-to-point navigation capabilities of autonomous vehicles, researchers are looking into complex service requests that require the vehicles to visit multiple points of interest. In this paper, we develop a layered planning framework, called GLAD, for complex service requests in autonomous urban driving. There are three layers for service-level, behavior-level, and motion-level planning. The layered framework is unique in its tight coupling, where the different layers communicate user preferences, safety estimates, and motion costs for system optimization. GLAD is visually grounded by perceptual learning from a dataset of 13.8kinstances collected from driving behaviors. GLAD enables autonomous vehicles to efficiently and safely fulfill complex service requests. Experimental results from abstract and full simulation show that our system outperforms a few competitive baselines from the literature.

I. INTRODUCTION

Self-driving cars are changing people's everyday lives. Narrowly defined autonomous driving technology is concerned with point-to-point navigation and obstacle avoidance [1], where recent advances in perception and machine learning have made significant achievements. In this paper, we are concerned with urban driving scenarios, where vehicles must follow traffic rules and social norms to perform driving behaviors, such as merging lanes and parking on the right. At the same time, the vehicles need to fulfill service requests from end users. Consider the following scenario:

Emma asks her autonomous car to drive her home after work. On her way home, Emma needs to pick up her kid Lucas from school, stop at a gas station, and visit a grocery store. In rush hour, driving in some areas can be difficult. Lucas does not like the gas smell, but he likes shopping with Emma.

The goal of Emma's autonomous car is to efficiently and safely fulfill her requests while respecting the preferences of Emma (and her family). We say a service request is *complex*, if fulfilling it requires the vehicle to visit two or more points of interest (POIs), such as a gas station and a grocery store, each corresponding to a driving task. Facing such a service request, a straightforward idea is to first sequence the driving tasks of visiting different POIs, and then perform behavioral and motion planning to complete those tasks. However, this idea is less effective in practice, because of the unforeseen execution-time dynamism of traffic conditions. For instance, the vehicle might find it difficult to merge right and park at a gas station because of unanticipated heavy traffic. This observation motivates this work that leverages visual perception to bridge the communication gap between different decision-making layers for urban driving.

In this paper, we develop Grounded Layered Autonomous Driving (GLAD), a planning framework for urban driving that includes three decision-making layers for service, behavior, and motion respectively. The service (top) layer is for sequencing POIs to be visited in order to fulfill users' service requests. User preferences, such as "Lucas likes shopping with Emma", can be incorporated into this layer. The behavior (middle) layer plans driving behaviors, such as "merge left" and "drive straight". The motion (bottom) layer aims to compute trajectories and follow them to realize the middle-layer behaviors. GLAD is novel in its bidirectional communication mechanism between different layers. For example, the bottom layer reports motion cost estimates up to the top two layers for plan optimization. The safety estimates of different driving behaviors (middle layer) are reported to the top layer, and the safety estimation is conditioned on the motion trajectories in the bottom layer. An overview of GLAD is presented in Fig. 1.

"Grounding" is a concept that was initially developed in the literature of symbolic reasoning [2]. In this work, the vehicle's behavioral planner (middle layer) relies on symbolic rules, such as "If the current situation is safe, a merge left behavior will move a vehicle to the lane on its left." While classical planning methods assume perfect information about "X is safe," an autonomous vehicle needs its perception algorithms to visually ground such symbols in the real world. We used the CARLA simulator [3] to collect a dataset of 13.8k instances, each including 16 images, for evaluating the safety levels of driving behaviors. Learning from our gathered dataset enables GLAD to visually ground symbolic predicates for planning driving behaviors. We have compared GLAD with baseline methods [4], [5] that support decisionmaking at behavioral and motion levels. Results show that GLAD produced the highest overall utility compared to the baseline methods.

II. BACKGROUND AND RELATED WORK

Service agents sometimes need more than one action to fulfill service requests. *Task planning* methods aim to sequence symbolic actions to complete such complex tasks. There are at least two types of task planning, namely automated planning [6], [7] and planning under uncertainty [8], that can be distinguished based on their assumptions about the determinism of action outcomes. *Automated planning*

The authors are with the Department of Computer Science, SUNY Binghamton, Binghamton NY 13902. {yding25, ccui7, xzhan244, zhangs}@binghamton.edu

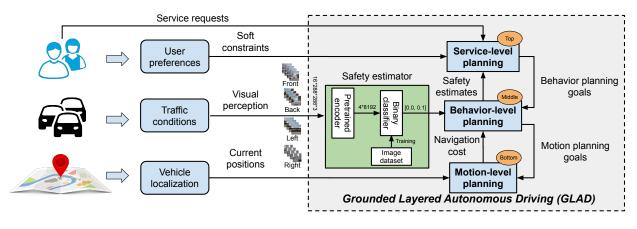


Fig. 1. An overview of the GLAD planning framework for complex driving tasks in urban scenarios. GLAD consists of three decision-making layers about fulfilling service requests, sequencing driving behaviors, and computing motion trajectories respectively. GLAD is a visually grounded planning framework, because the safety levels of driving behaviors are evaluated using computer vision.

systems compute a sequence of actions that lead transitions to a goal state. Assuming non-deterministic action outcomes, *planning under uncertainty* algorithms model state transitions using Markov decision processes (MDPs) and compute a policy that maps the current state to action. Other than task planning, autonomous vehicles need *motion planning* algorithms [9], [10] to compute motion trajectories and generate control signals to follow those trajectories. This work involves both task planning and motion planning.

Next, we discuss how those different planning paradigms have been used in driving and robotics literature.

A. Planning for Autonomous Driving

Within the context of planning in autonomous driving, the majority of research has been focusing on computing trajectories connecting a vehicle's current position to its desired goal [11]–[15]. For instance, Hu et al. (2018) developed an approach that generates an optimal path in real time as well as the appropriate acceleration and speed for the autonomous vehicle in order to avoid both static and moving obstacles [11]. Those works concentrated on the motion planning and control problems in autonomous driving, whereas we further include task-level planning for driving behaviors and fulfilling service requests.

Driving behaviors, such as merging lanes and turning, have been modeled as a set of symbolic actions [16]–[19]. Those works focused on task-level, discrete-space behavioral planning, and did not consider safety, cost, or both at the motion level. Another difference is that those works did not consider user preferences, whereas we do in this work.

Recent research has incorporated state estimation into behavioral planning in autonomous urban driving. For instance, the work of Phiquepal and Toussaint (2019) modeled urban driving as a partially observable Markov decision process to enable active information gathering for decisionmaking [20]. Another example is the work of Ding et al. (2020) that quantitatively estimated safety levels for behavioral planning [5]. In line with those methods, we consider partially observable worlds, and compute plans under uncertainty. Beyond that, GLAD has a perception component, and leverages egocentric vision for safety evaluation, which improves the real-world applicability of our approach compared with those methods.

B. Task and Motion Planning in Robotics

Researchers in robotics have developed a variety of task and motion planning (TAMP) algorithms to enable robots to plan to fulfill task-level goals while maintaining motion-level feasibility, as summarized in review articles [21], [22]. The majority of TAMP research concentrated on manipulation domains, where ensuring plan feasibility is key, and efficiency in task completion is secondary [23]–[26]. Urban driving tasks tend to be time-consuming, and sub-optimal plans might result in a very long execution time. Different from most TAMP methods, our work incorporates task-completion efficiency in addition to plan feasibility.

There are a few TAMP works that incorporated efficiency into plan optimization [27]–[29]. For instance, the work of Zhang et al. (2022) leveraged computer vision towards computing efficient and feasible task-motion plans for a mobile manipulator in indoor environments [29]. In line with those methods, we consider both task-completion efficiency, and plan feasibility. Different from those TAMP methods for indoor scenarios, GLAD focuses on urban driving, and further considers user preferences and road safety.

III. PROBLEM STATEMENT

Planning-time Input: A service request is specified as hard constraints that can be satisfied using multiple driving behaviors, denoted as *cst*^{hard}. User preferences are formulated using soft constraints, denoted as *cst*^{soft}. Violating such a soft constraint introduces a penalty. In our domains, service task specifications and user preferences are provided as part of the problem definition. The hard and soft constraints can be encoded in different ways depending on the syntax of planning languages and systems.

Execution-time sensory Input: The vehicle is provided with a 2D map, and can obtain its current position with respect to the map. In addition, the vehicle is equipped with four monocular cameras mounted on its front, back, left, and right sides. Each observation IM is in the form of a sequence of four frames, and each frame includes four images captured from the four cameras installed on the four sides of the vehicle. The size of *IM* is $4 \times 4 \times 288 \times 288 \times 3$, where $288 \times 288 \times 3$ is the image size.

Requirements: The driving agent is given a *task planning* system, denoted as $Plnr^{t}$, that can be used for sequencing driving behaviors to complete a driving task (e.g., visiting a grocery store). *Plnr^t* includes seven symbolic driving behaviors, including mergeleft, mergeright, turnleft, turnright, gostraight, park, and stop. Each action (corresponding to a driving behavior) is defined by a description of its preconditions and effects. In this work, $Plnr^{t}$ is constructed in Answer Set Programming (ASP) [30].

The driving agent is also given a 2D motion planning system, denoted as $Plnr^m$. The motion planning system can be used for computing collision-free, shortest trajectories that connect the vehicle's current and goal positions. The provided 2D map contains a set of POIs. Each POI is comprised of its name and a 2D position that can be visited by the vehicle.

Utility: Given a task-motion plan, the utility function considers motion costs, safety of driving behaviors, and user preferences, which are denoted as *Cost()*, *Safe()*, and *Pref()*, respectively. Specifically, Cost() is calculated based on the vehicle's traveling time. Safe() evaluates the safety levels of driving behaviors, and its value is the sum of the safety level μ of each driving behavior in a task plan. In this work, we separately compute the safety level of each driving behavior, and do not consider their interactions. A breach of user preferences *cst^{soft}* incurs a violation cost to *Pref()*. *Cost()*, *Pref*(), and *Safe*() generate positive real numbers or zeros.

$$Utility(p) = \mathbb{E}(\alpha_0 \cdot Cost(p) + \alpha_1 \cdot Pref(p) + \alpha_2 \cdot Safe(p))$$
(1)

where p denotes the generated task plan which is implemented by the computed motion trajectories. Each trajectory corresponds to one driving behavior, and the trajectories together form one continuous path. α_0 and α_1 are negative constants, and α_2 is a positive constant.

Format of Algorithm Output: The driving agent computes a task-motion plan that includes a sequence of N driving behaviors, and a sequence of N motion trajectories that are head-to-tail connected, where each trajectory corresponds to one driving behavior. The driving agent's goal is to compute task-motion plans towards maximizing the overall expected utility presented in Eqn. (1).

Next, we present our grounded layered planning algorithm for complex urban driving tasks.

Algorithm 1 Grounded Layered Autonomous Driving

- Function OptimalPlan(cst^{hard}, cst^{soft}, μ, loc)
 Sequence POIs to fulfill cst^{hard}, where each feasible sequence is denoted as seq.
- Generate all feasible sequences of driving behaviors for each 3: seq using $Plnr^t$, where each plan is denoted as p.
- 4: Generate a motion plan for plan p using $Plnr^m$ with loc.
- 5: Calculate Cost(p), Pref(p), and Safe(p).
- Compute an optimal plan p^* from all p's based on Eqn. (1). 6:

7: EndFunction

Require: $Plnr^t$ and $Plnr^m$

Input: cst^{hard}, cst^{soft}, IM, and loc

- 8: Train a vision-based safety estimator (Section IV-B).
- Initialize μ of each behavior as 1.0.
- 10: Call function *OptimalPlan* to compute an optimal plan p^*
- 11: while *cst*^{hard} still has driving tasks do
- Extract the first driving behavior in p^* . 12:
- 13: Estimate μ of the behavior using the trained estimator with IM based on Eqn. (2).
- 14: Call function *OptimalPlan* to compute an optimal plan p'with the updated cst^{hard} , μ , and loc.
- if $p^* == p'$ then 15:
- Execute the motion trajectories of plan p^* . 16:

 - if an POI in p^* is visited **then** Update *cst^{hard}* by removing completed the driving task. end if
 - Update *loc* and remove the first driving behavior in p^* .
- 21: else

17:

18:

19:

20:

22. Update the optimal plan p^* with p'.

23: end if

24: end while

IV. Algorithm

In this section, we describe Grounded Layered Autonomous Driving (GLAD), a novel planning algorithm to address the problem of "planning to complete complex urban driving tasks", as defined in Section III, as well as its visionbased safety estimation component.

A. GLAD Algorithm

Algorithm 1 presents our GLAD algorithm - the main contribution of this work. The input of GLAD includes a task planning system $Plnr^t$, a motion planning system $Plnr^m$, a service request cst^{hard}, user preferences cst^{soft}, observation IM, and the current location loc of our vehicle.

GLAD begins with training our vision-based safety estimator. The estimator predicts the safety level $\mu \in [0.0, 1.0]$ of each driving behavior using observation IM (Line 8). GLAD initializes the safety level μ of each driving behavior as 1.0 (Line 9), which indicates the vehicle optimistically believes all driving behaviors in a plan are absolutely safe. GLAD then calls the function OptimalPlan to compute an optimal task-motion plan p^* (Line 10).

In the *while-loop*, the vehicle completes driving tasks in plan p^* , while at the same time plan p^* will be continually updated (Lines 11~24). The outer if-else iteratively executes the motion trajectory for the vehicle to visit POIs in plan p^* (Lines 15 \sim 23). The inner if is used to check if an POI in plan p^* is visited (Lines 17~19). At each iteration in the while-loop, the safety level μ of an driving behavior in

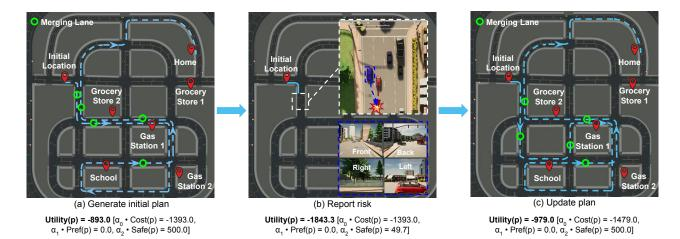


Fig. 2. An illustrative example of GLAD for grounded layered autonomous urban driving. The vehicle's **service task** was to take Emma home after work. On the way home, Emma needed to pick up kid from school, stop at a gas station, and visit a grocery store. To fulfill the service request, our vehicle needed to visit at least four POIs, including School, Grocery Store, Gas Station, and Home. (a) GLAD computed a task-motion plan as shown in **blue dashed line**, where at the service level the vehicle planned to visit the following POIs in order: *Gas Station 1, School, Grocery Store 2,* and *Home.* All POIs are marked with **red pins**. The planned "merge lane" positions are marked with **green circles**. (b) Our vehicle (a **blue car**) was preparing to **merge left** in the highlighted area, and observed that there was **a red car** making it unsafe to merge left. (c) Based on the computed safety value, GLAD generated a new task-motion plan that helped avoid merging lane in the highlighted area. Although the new plan required a longer traveling distance, it significantly improved driving safety, while considering user preferences. Following the updated plan, the vehicle was able to fulfill the service request.

plan p^* is estimated using the trained safety estimator with given *IM* based on Eqn. (2) (Line 13). A new optimal plan p' is then computed with the updated μ and *loc* (Line 14). If *Plnr^t* suggests the same plan (Line 15), the vehicle will continue to perform the driving behavior at the motion level (Line 16). Otherwise, the *currently optimal* p' will replace plan p^* (Line 22). After a driving behavior is executed at the motion level, *loc* will be updated (Line 20).

Next, we discuss how to compute safety level μ using the developed safety estimator (Line 13).

B. Vision-based Safety Estimator

Safety level μ of driving behavior is computed using a binary classifier Θ and an encoder Ψ , where the two are separately considered to accommodate different implementations of Θ in our system.

$$\mu = \Theta(\Psi(IM)) \tag{2}$$

where $\Theta()$ generates probability $\mu \in [0.0, 1.0]$ – the safety level of the current driving behavior. $\Psi()$ generates abstract features of road conditions, such as states of surrounding cars and distance to the center of the lane, at the time before executing the driving behavior. Here, we used an off-theshelf pre-trained encoder from the literature [31], which was implemented using ResNet-18 [32]. $\Psi()$ can output a feature vector of the size 32768.

Fig. 2 illustrates GLAD, where the vehicle found it difficult to execute its current plan due to the traffic (visually perceived). Accordingly, GLAD updated the plan to ensure safety and efficiency while respecting user preferences.

V. Algorithm Instantiation

Task planning system $Plnr^t$: We model seven driving behaviors in ASP [30], such as mergeleft. For instance,

action mergeleft (L1, L2) navigates a vehicle from lane L1 to lane L2, whose description is shown below:

where the right side of :- describes the action and its *preconditions*, and the left side is the *effect*. Specifically, its precondition is that the vehicle locates in the lane L1 at step I (i.e., inlane(L1,I)), and lane L2 is on the left of L1 (i.e., leftof(L2,L1)). The corresponding effect is that the vehicle locates in lane L2 at step I+1, i.e., inlane(L2,I+1). The lanes and their spatial relationships, e.g., leftof(), could be easily extracted from a given map. More details about other behaviors are provided in the supplementary materials.

Motion planning system *Plnr*^m: *Plnr*^m was implemented using the "BasicAgent" function provided by CARLA, which navigates our vehicle to a given target destination from its current position, and also enables our vehicle to follow traffic rules and respect other vehicles. Specifically, *Plnr*^m is composed of a path planner and a tracking controller. The A^* algorithm is used to compute optimal motion trajectories. A proportional-integral-derivative (PID) controller is applied to generate control signals, e.g., for steering, throttle, and brake.

Safety Estimator was implemented in two ways. One is based on Artificial Neural Networks (ANNs) [33] using PyTorch [34], and the other is based on Support-vector machine (SVM) [35] using Scikit-Learn [36]. The ANN model contains one fully connected hidden layer with 1024 nodes, and the output layer containing 2 nodes is connected to the Softmax function. The negative log-likelihood loss

(i.e., NLLLOSS) was applied. We also implemented SVM for binary classification. In this work, we selected Support Vector Classification (SVC), where the parameter "gamma" was set as "auto" and the function "predict_proba" was enabled to get the probability of two classes labels. Given $\Psi(IM)$, the implemented ANN (or SVM) could generate the probability of the current driving behavior being safe (i.e., the safety level $\mu \in [0.0, 1.0]$).

We used the following parameters of Eqn. (1) for plan optimization: $\alpha_0 = -1.0$, $\alpha_1 = -1.0$, and $\alpha_2 = 500.0$.

VI. EXPERIMENTS

We use CARLA [3], an open-source 3D urban driving simulator, for demonstration and evaluation in this work. CARLA has been widely used for autonomous driving research [37]. In particular, we selected Town05 for our experiments, which is featured by its multi-lane roads, and is particularly useful for evaluating complex driving behaviors.

IM Dataset Collection: We built an image dataset to train the safety estimator, where the dataset contains 13.8k instances. Each instance is referred to as IM, which includes the 1st, 2nd, 4th, and 10th frames, as marked in blue box in Fig. 3. Right after taking an IM, the vehicle was forced to merge left (or right) using a predefined motion trajectory. In each trial, the vehicle was given ten seconds to complete the behavior. By the end of the ten seconds, the IM was labeled positive, if there was a collision with a surrounding vehicle, or there existed another vehicle that was very close to our vehicle (the threshold was 1.0 meter). Otherwise, the instance was labeled *negative*. Fig. 3 shows two instances (positive on the left, and negative on the right), where we also present bird views of the two trials. Our dataset is also well balanced, as 46.5% of instances are labeled positive, and the remaining ones are labeled negative. To ensure the diversity of driving scenarios, instances were sampled from 24 different roads. The dataset has been open-sourced, where the link for downloading and additional information are provided in the supplementary materials.

Experimental Setup: The NumPy random seed was fixed as 42. Seventy percent of instances in dataset *IM* were used for training, and the remaining instances were used for testing. The training dataset is denoted as D_{train} . There are two training settings, where the non-default is more challenging. leftmargin=12pt

- Default: We used the same roads for training and
- Non-default (marked with # in figures): We used different roads for training and testing.
- A. Evaluation Metrics and Three Baselines

The main measure for evaluation is utility, which considers traveling cost, driving safety, and user preference. The cost was evaluated using traveling distance in meter. Each collision or unsafe behavior incurred a penalty cost of 15000.0. The violation cost in Pref() is 300.0.

Three baselines were used in our experiments including:

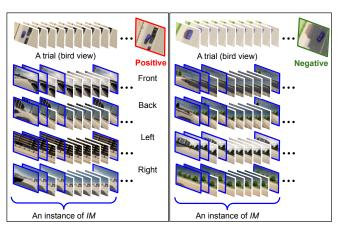


Fig. 3. Two instances of IM with different positive (**Left**) and negative (**Right**) labels in the IM dataset, where positive and negative indicate merging lane is unsafe and safe, respectively.

- TPAD: It forced all task-level actions to be executed by the vehicle at the motion level while driving behaviors' safety values are ignored [17].
- TMPUD: It considers motion costs and safety in taskmotion planning, but does not model user preferences or visual perceptio [5].
- MINI (weakest): It considers safety and user preferences, and minimizes plan length, but it does not compute motion costs.

We use GLAD to refer to the default implementation whose safety estimator was realized using ANN (see Section V). By comparison, we use GLAD-SVM to refer to the version that used SVM (for replacing ANN). The safety estimator implemented by ANN is the default denoted as SE-ANN, and the other is denoted as SE-SVM.

B. Full Simulation

Experiments conducted in CARLA are referred to as being in **full simulation**. We first spawned $\sigma = 120$ vehicles with random models and colors in random positions on the map. All of them were in autopilot mode, where their speed is less than 30km/h. Then our ego vehicle was spawned at the initial location, as shown in Fig. 2. Each reported value corresponds to an average of 100 trials, where on average, each trial took more than 10 minutes to complete. Experiments were performed using a desktop machine (i7 CPU, 32GB memory, and GeForce RTX 3070 GPU).

Results: Table I summarizes the performances of GLAD (ours) and three baselines. GLAD achieved the highest overall utility, while at the same time performing the best in respecting user preferences ("*Pref*") and maintaining safety ("*Safe*"). In "*Cost*," baseline TPAD produced the best performance, because it does not evaluate execution-time safety and frequently runs into accidents.

Results from Safety Estimator: Fig. 4 shows the performances of SE-ANN and SE-SVM in F1-score under two settings (default and non-default). From the results, we

TABLE I Utility, cost, penalty caused by violating user preferences and risky behaviors for four algorithms

Approaches	Utility	Cost	Pref	Safe
GLAD (ours)	-2415.7	-2265.7	0.0	-150.0
TMPUD	-2569.2	-1936.2	-333.0	-300.0
TPAD	-2834.0	-1334.0	0.0	-1500.0
MINI	-2993.0	-2543.0	-300.0	-150.0

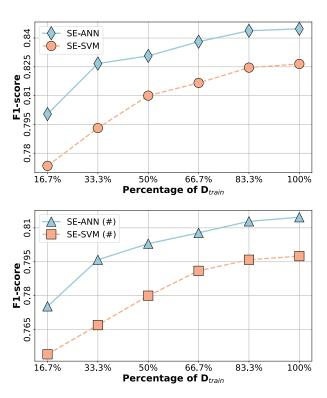


Fig. 4. Performance of safety estimators SE-ANN and SE-SVM under two training settings: Default (**Top**), and Non-default (**Bottom**). *x*-axis represents the percentage of D_{Train} used in training, and *y*-axis represents the F1-score.

observe that SE-ANN consistently performed better than SE-SVM. Another observation is that safety estimation is more difficult under the non-default setting, where the vehicle used different roads for training and testing. Finally, we could see that the performances of both methods increase with more training data.

C. Abstract Simulation

It is computationally expensive to run experiments in full simulation with CARLA, e.g., running the experiments reported in Section VI-B took more than 72 hours on a modern desktop machine. For extensive evaluations, we developed an **abstract simulation** platform, where the perception component is abstracted. Based on the performance reported in Fig. 4, we modeled the vision-based safety estimator using a 2-by-2 confusion matrix. In the simulation, we first sampled from the confusion matrix, and then accordingly sampled a

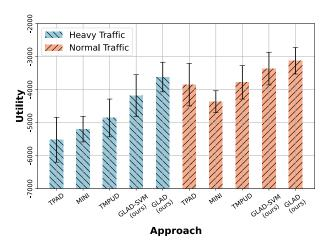


Fig. 5. Overall performances of GLAD and three baselines, where the x-axis represents different methods, and the y-axis represents the average utility value. We also reported the standard deviations on top of each bar.

safety value μ based on our safety estimator's performance on our dataset. Further, we created two traffic conditions in abstract simulation, heavy traffic and normal traffic, that are associated with different λ values, where λ is the probability of collisions (or unsafe behaviors). In experiments, $\lambda = 0.05$ (or 0.08) under normal (or heavy) traffic. Each data point in abstract simulation corresponds to an average of 6400 trials, where we also evaluated their standard deviations.

Results from Abstract Simulation: Fig. 5 shows the overall performances of GLAD and the baselines under normal and heavy traffic conditions. We see that GLAD produced the highest utility under both traffic conditions. The experimental results demonstrate that GLAD performed the best in maximizing overall utility, which considers task-completion efficiency, road safety, and user preferences. We also observe that GLAD outperformed the baselines by a larger margin under heavy traffic, because GLAD is good at evaluating execution-time safety to adjust task plans.

VII. CONCLUSION AND FUTURE WORK

In this paper, focusing on urban driving scenarios, we develop a vision-based safety estimator and a grounded layered planning algorithm, called GLAD. Different from existing urban driving methods, GLAD considers user preference, road safety, and task-completion efficiency – all at the same time. We have extensively evaluated GLAD using a 3D urban driving simulator (CARLA). Results suggest that GLAD produced the best performance in overall utility, while maximizing task-completion efficiency, satisfying user preferences, and ensuring the safety of driving behaviors.

There is room to improve the vision-based safety estimator, where researchers can try other encoders that better capture abstract visual features. Another direction for future work is to evaluate the GLAD in challenging road conditions, such as weather, traffic, time, and driving behaviors of surrounding vehicles. The contextual information can potentially further improve the overall performance.

REFERENCES

- [1] M. Buehler, K. Iagnemma, and S. Singh, *The 2005 DARPA grand challenge: the great robot race.* Springer, 2007, vol. 36.
- [2] S. Harnad, "The symbol grounding problem," *Physica D: Nonlinear Phenomena*, vol. 42, no. 1-3, pp. 335–346, 1990.
- [3] A. Dosovitskiy, G. Ros, F. Codevilla, A. Lopez, and V. Koltun, "Carla: An open urban driving simulator," in *Conference on Robot Learning*, 2017, pp. 1–16.
- [4] C. Chen, M. Rickert, and A. Knoll, "Combining task and motion planning for intersection assistance systems," in 2016 IEEE Intelligent Vehicles Symposium (IV). IEEE, 2016, pp. 1242–1247.
- [5] Y. Ding, X. Zhang, X. Zhan, and S. Zhang, "Task-motion planning for safe and efficient urban driving," in *IEEE/RSJ International Conference on Intelligent Robots and Systems (IROS)*, 2020.
- [6] M. Ghallab, D. Nau, and P. Traverso, Automated planning and acting. Cambridge University Press, 2016.
- [7] P. Haslum, N. Lipovetzky, D. Magazzeni, and C. Muise, "An introduction to the planning domain definition language," *Synthesis Lectures* on Artificial Intelligence and Machine Learning, vol. 13, no. 2, pp. 1–187, 2019.
- [8] M. L. Puterman, *Markov decision processes: discrete stochastic dynamic programming*. John Wiley & Sons, 2014.
- [9] L. E. Kavraki, P. Svestka, J.-C. Latombe, and M. H. Overmars, "Probabilistic roadmaps for path planning in high-dimensional configuration spaces," *IEEE transactions on Robotics and Automation*, vol. 12, no. 4, pp. 566–580, 1996.
- [10] S. M. LaValle and J. J. Kuffner, "Rapidly-exploring random trees: Progress and prospects," *Algorithmic and Computational Robotics*, pp. 303–307, 2001.
- [11] X. Hu, L. Chen, B. Tang, D. Cao, and H. He, "Dynamic path planning for autonomous driving on various roads with avoidance of static and moving obstacles," *Mechanical systems and signal processing*, vol. 100, pp. 482–500, 2018.
- [12] W. Lim, S. Lee, M. Sunwoo, and K. Jo, "Hierarchical trajectory planning of an autonomous car based on the integration of a sampling and an optimization method," *IEEE Transactions on Intelligent Transportation Systems*, vol. 19, no. 2, pp. 613–626, 2018.
- [13] J. Chen, W. Zhan, and M. Tomizuka, "Autonomous driving motion planning with constrained iterative lqr," *IEEE Transactions on Intelligent Vehicles*, vol. 4, no. 2, pp. 244–254, 2019.
- [14] X. Huang, S. Hong, A. Hofmann, and B. C. Williams, "Online risk-bounded motion planning for autonomous vehicles in dynamic environments," in *Proceedings of the International Conference on Automated Planning and Scheduling*, vol. 29, 2019, pp. 214–222.
- [15] Y. Zhang, J. Zhang, J. Zhang, J. Wang, K. Lu, and J. Hong, "A novel learning framework for sampling-based motion planning in autonomous driving," in *Proceedings of the AAAI Conference on Artificial Intelligence*, vol. 34, no. 01, 2020, pp. 1202–1209.
- [16] J. Wei, J. M. Snider, T. Gu, J. M. Dolan, and B. Litkouhi, "A behavioral planning framework for autonomous driving," in 2014 IEEE Intelligent Vehicles Symposium Proceedings. IEEE, 2014, pp. 458–464.
- [17] C. Chen, A. Gaschler, M. Rickert, and A. Knoll, "Task planning for highly automated driving," in 2015 IEEE Intelligent Vehicles Symposium (IV). IEEE, 2015, pp. 940–945.
- [18] P. Hang, C. Lv, Y. Xing, C. Huang, and Z. Hu, "Human-like decision making for autonomous driving: A noncooperative game theoretic approach," *IEEE Transactions on Intelligent Transportation Systems*, vol. 22, no. 4, pp. 2076–2087, 2020.
- [19] A. J. M. Muzahid, M. A. Rahim, S. A. Murad, S. F. Kamarulzaman, and M. A. Rahman, "Optimal safety planning and driving decisionmaking for multiple autonomous vehicles: A learning based approach," in 2021 Emerging Technology in Computing, Communication and Electronics (ETCCE). IEEE, 2021, pp. 1–6.
- [20] C. Phiquepal and M. Toussaint, "Combined task and motion planning under partial observability: An optimization-based approach," in *IEEE International Conference on Robotics and Automation (ICRA)*, 2019.
- [21] C. R. Garrett, R. Chitnis, R. Holladay, B. Kim, T. Silver, L. P. Kaelbling, and T. Lozano-Pérez, "Integrated task and motion planning," *Annual review of control, robotics, and autonomous systems*, 2021.
- [22] F. Lagriffoul, N. T. Dantam, C. Garrett, A. Akbari, S. Srivastava, and L. E. Kavraki, "Platform-independent benchmarks for task and motion planning," *IEEE Robotics and Automation Letters*, vol. 3, no. 4, pp. 3765–3772, 2018.

- [23] M. Toussaint, "Logic-geometric programming: an optimization-based approach to combined task and motion planning," in *The 24th International Conference on Artificial Intelligence*, 2015.
- [24] C. R. Garrett, T. Lozano-Perez, and L. P. Kaelbling, "Ffrob: Leveraging symbolic planning for efficient task and motion planning," *The International Journal of Robotics Research*, 2018.
- [25] C. R. Garrett, C. Paxton, T. Lozano-Pérez, L. P. Kaelbling, and D. Fox, "Online replanning in belief space for partially observable task and motion problems," in *IEEE Int. Conf. on Robotics and Automation* (*ICRA*), 2020.
- [26] N. T. Dantam, Z. K. Kingston, S. Chaudhuri, and L. E. Kavraki, "An incremental constraint-based framework for task and motion planning," *The International Journal of Robotics Research*, 2018.
- [27] C. Zhang and J. A. Shah, "Co-optimizing task and motion planning," in IEEE/RSJ Int. Conf. on Intelligent Robots and Systems (IROS), 2016.
- [28] S.-Y. Lo, S. Zhang, and P. Stone, "The petion algorithm to plan efficiently for task-level-optimal navigation," *Journal of Artificial Intelligence Research*, vol. 69, pp. 471–500, 2020.
- [29] X. Zhang, Y. Zhu, Y. Ding, Y. Zhu, P. Stone, and S. Zhang, "Visually grounded task and motion planning for mobile manipulation," in *IEEE International Conference on Robotics and Automation (ICRA)*, 2022.
- [30] V. Lifschitz, "Answer set programming and plan generation," Artificial Intelligence, vol. 138, no. 1-2, pp. 39–54, 2002.
- [31] M. Toromanoff, E. Wirbel, and F. Moutarde, "End-to-end model-free reinforcement learning for urban driving using implicit affordances," in *IEEE conference on computer vision and pattern recognition*, 2020.
- [32] K. He, X. Zhang, S. Ren, and J. Sun, "Deep residual learning for image recognition," in *Proceedings of the IEEE conference on computer* vision and pattern recognition, 2016, pp. 770–778.
- [33] W. S. McCulloch and W. Pitts, "A logical calculus of the ideas immanent in nervous activity," *The bulletin of mathematical biophysics*, vol. 5, no. 4, pp. 115–133, 1943.
- [34] A. Paszke, S. Gross, S. Chintala, G. Chanan, E. Yang, Z. DeVito, Z. Lin, A. Desmaison, L. Antiga, and A. Lerer, "Automatic differentiation in pytorch," 2017.
- [35] C. Cortes and V. Vapnik, "Support-vector networks," Machine learning, vol. 20, no. 3, pp. 273–297, 1995.
- [36] F. Pedregosa, G. Varoquaux, A. Gramfort, V. Michel, B. Thirion, O. Grisel, M. Blondel, P. Prettenhofer, R. Weiss, V. Dubourg *et al.*, "Scikit-learn: Machine learning in python," *the Journal of machine Learning research*, vol. 12, pp. 2825–2830, 2011.
- [37] "Carla autonomous driving challenge." [Online]. Available: https: //leaderboard.carla.org/challenge/