Deep Sensor Fusion with Pyramid Fusion Networks for 3D Semantic Segmentation

Hannah Schieber*,1, Fabian Duerr*,2, Torsten Schoen³ and Jürgen Beyerer^{2,4}

Abstract-Robust environment perception for autonomous vehicles is a tremendous challenge, which makes a diverse sensor set with e.g. camera, lidar and radar crucial. In the process of understanding the recorded sensor data, 3D semantic segmentation plays an important role. Therefore, this work presents a pyramid-based deep fusion architecture for lidar and camera to improve 3D semantic segmentation of traffic scenes. Individual sensor backbones extract feature maps of camera images and lidar point clouds. A novel Pyramid Fusion Backbone fuses these feature maps at different scales and combines the multimodal features in a feature pyramid to compute valuable multimodal, multi-scale features. The Pyramid Fusion Head aggregates these pyramid features and further refines them in a late fusion step, incorporating the final features of the sensor backbones. The approach is evaluated on two challenging outdoor datasets and different fusion strategies and setups are investigated. It outperforms recent range view based lidar approaches as well as all so far proposed fusion strategies and architectures.

I. INTRODUCTION

Semantic scene understanding plays a vital role in many robotic tasks. For a comprehensive understanding of complex 3D scenes it is crucial to exploit and combine different sensor modalities. A promising and complementary combination is the fusion of camera and lidar sensors. While cameras provide high resolution images but no geometric information, lidar point clouds provide valuable but sparse 3D geometric information, which gets even sparser with increasing distance. As a result, the fusion of camera images and 3D point clouds offers great potential.

One important aspect of 3D scene understanding is 3D semantic segmentation, which assigns a class label to every individual 3D point. While many approaches exist, which improve image semantic segmentation with depth information, the exploitation of camera information to improve 3D semantic segmentation is much less investigated. In general, various different representations for point clouds have been proposed, to allow the usage of a Convolutional Neural

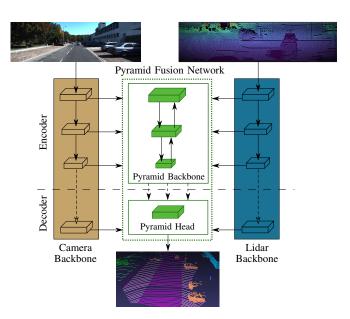


Fig. 1. Modular deep fusion architecture with a novel Pyramid Fusion Network, which fuses camera and lidar features at multiple scales for improved 3D semantic segmentation.

Network (CNN), e.g. projection-based [1], [2] or pointbased [3], [4]. One promising projection-based representation is the range view, based on a spherical projection, as it allows an intuitive fusion with camera images.

Commonly used strategies [5] are the fusion of raw input data (early fusion), of feature maps (deep fusion) and the fusion of predictions (late fusion). While early and late fusion only fuse once and at one scale, deep fusion offers the possibility to fuse at multiple location and scales. Feature pyramids are frequently used in image processing to recognize multi-scale content. Therefore, they are a great starting point for multi-scale deep feature fusion.

Motivated by these findings, we present a novel pyramidbased deep fusion approach, see Fig. 1, to exploit multiscale fusion of lidar and camera for improved 3D semantic segmentation. Lidar features in range view space are fused with transformed camera features at different scales inside a feature pyramid by a novel *Pyramid Fusion Backbone*. The proposed *Pyramid Fusion Head* aggregates the multimodal, multi-scale features and refines them in a late fusion step. The overall *Pyramid Fusion Network* improves the results significantly. To summarize, our contributions are:

• A modular multi-scale deep fusion architecture, consisting of exchangeable sensor backbones and a novel Pyramid Fusion Network.

^{*}Equal contribution

¹Hannah Schieber is with Human-Centered Computing and Extended Reality, Friedrich-Alexander University (FAU) Erlangen-Nürnberg, Erlangen, Germany hannah.schieber@fau.de

²Fabian Duerr and Jürgen Beyerer are with Vision and Fusion Laboratory, Karlsruhe Institute of Technology, Karlsruhe, Germany fabian.duerr@partner.kit.edu

³Torsten Schoen is with Research Institute AImotion Bavaria, Technische Hochschule Ingolstadt, Ingolstadt, Germany torsten.schoen@thi.de

⁴Jürgen Beyerer is with Fraunhofer Institute of Optronics, System Technologies and Image Exploitation (IOSB), Fraunhofer Center of Machine Learning, Karlsruhe, Germany juergen.beyerer@iosb.fraunhofer.de

- A Pyramid Fusion Backbone for multi-scale feature fusion of lidar and camera in range view space.
- A Pyramid Fusion Head for aggregation and refinement of multimodel, multi-scale pyramid features.

II. RELATED WORK

A. 2D Semantic Segmentation

A pioneer network architecture for the task of semantic segmentation were Fully Convolutional Networks (FCNs) [6]. Fully convolutional architectures are designed for end-to-end pixel-level predictions as they replace the fully connected layers from CNNs with convolutions. Since the original FCN struggles to capture the global context of a scene [7], new architectures arised [7]–[9], building upon pyramid features for multi-scale context aggregation, gathering the global context while preserving fine details.

PSPNet [7] applies a Pyramid Pooling Module (PPM) that combines different scales of the last feature maps. As a result, the network is able to capture context as well as fine details of a scene. Further approaches like HRNetV2 [9] exploit pyramid features already in the backbone for feature extraction. For the related task of panoptic segmentation, EfficientPS [8] combines features at various scales bottomup as well top-down by applying a two-way Feature Pyramid Network (FPN) [10]. Afterwards, a semantic head is applied, containing the modules Large Scale Feature Extractor (LSFE), Dense Prediction Cells (DPC) [11] and Mismatch Correction Module (MC) to capture large and small scale features for semantic segmentation.

B. 3D Semantic Segmentation

In contrast to applying CNNs on image data arranged in regular grids, they cannot be applied to 3D point clouds directly. Therefore, several representations and specialized architectures have been developed.

The pioneer approach directly working on the unstructured raw data is PointNet [3], which applies a shared multilayer perceptron to extract features for every input point. As it has to be invariant to any input permutations, a symmetric operation is used to aggregate features. Its successor Point-Net++ [4] exploits spatial relationships between features by a recursive hierarchical grouping of the points.

Approaches, which do not process the raw point clouds transform them into a discrete space, like 2D or 3D grid. One efficient and promising 2D grid representation, based on a spherical projection, is the so-called range view. SqueezeSeg [12] was one of the first approaches utilizing this representation for road object segmentation. The latest approach, SqueezeSegV3 [13] uses Spatially-Adaptive Convolutions to counteract the varying feature distribution of the range view. RangeNet++ [1] proposes an efficient kNN-based post-processing step to overcome some of the drawbacks induced by the spherical projection. Compared to previous approaches, SalsaNext [2] improves individual aspects of the network architecture, e.g. pixel-shuffle layer for decoding and the usage of Lovász-Softmax-Loss [14]. Another adaption of convolutions is used in [15]. This

approach applies light-weight harmonic dense convolutions to process the range view in real-time and shows promising results. Furthermore, hybrid methods exploiting multiple representations emerged [16], [17].

C. 3D Multi-Sensor Fusion

Multi-sensor fusion continuously gains attention for different tasks of computer vision. The combination of camera and lidar features is mainly tackled for 3D object detection. The dense fusion of features required for dense predictions like semantic segmentation is only investigated by a few works [18]–[21].

In [18], a dense and region of interest based fusion is applied for multiple tasks, including 3D object detection. Another 3D object detection approach [19] applies continuous convolutions to combine dense camera and lidar bird's eye view features. The continuous fusion layers fuse multi-scale image features with lidar feature maps at various scales in their network.

LaserNet++ [20] was proposed for the task of object detection and semantic segmentation. It first processes the camera images by a residual network. Applying a projection mapping, the camera features are transformed into the range view. Afterwards, the concatenated feature maps are fed into LaserNet [22]. Fusion3DSeg [21] applies an iterative fusion strategy for camera and lidar features. Within Fusion3DSeg, camera and range view features are fused following an iterative deep aggregation strategy for an iterative multiscale feature fusion. The final features are further combined with point-based features from a 3D branch, instead of the commonly used kNN-based post-processing [1].

In contrast to [18], [19] the presented approach is modular and the individual sensor backbones are independent from each other, because no image features are fed to the lidar backbone. Additionally, a novel two-way pyramid fusion strategy is proposed. LaserNet++ [22] on the other side only fuses once and does not apply multi-scale fusion. Fusion3DSeg [21] is the most related work and applies an iterative fusion strategy, which considerably differs from our parallel bottom-up and top-down pyramid strategy.

III. PYRAMID FUSION NETWORKS FOR 3D SEMANTIC SEGMENTATION

The proposed approach for deep sensor fusion PyFu consists of four main components, which are presented in the following section. Starting with lidar and camera backbone, which compute features for the individual sensor data, followed by a novel *Pyramid Fusion Backbone* fusing the encoder features of both modalities at different scales in a top-down and bottom-up fashion. The *Pyramid Fusion Head* combines these features and fuses them with the final output of both sensor backbone decoders in a late fusion step. The overall architecture is illustrated in Fig. 2a. The modularity and chosen training strategy allows the approach to handle camera unavailability, switch backbone or sensor without affecting the other and to jointly predict camera and lidar semantic segmentation. Therefore, both backbones are

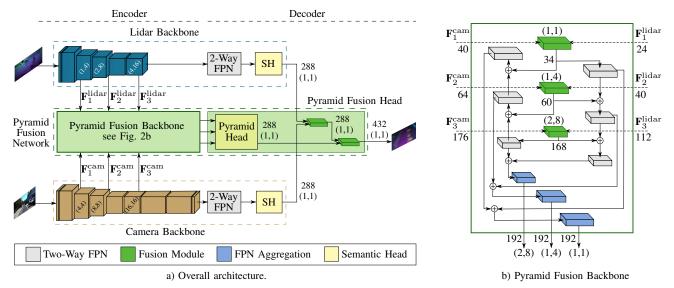


Fig. 2. Overall architecture (a) with the Pyramid Fusion Network and both sensor backbones. The edges are labeled with the number of feature channels and the downsampling rate. Details of the Pyramid Fusion Backbone and its two-way pyramid structure is shown in (b).

pretrained on their sensor data and frozen during training of the overall fusion architecture. As a result, the backbones are still able to predict single sensor semantics, as fallback for camera unavailability or additional camera segmentation.

A. Lidar Backbone

The lidar backbone computes features for the input point clouds, which are represented in range view, based on the spherical projection of [21], [23]. Its architecture is motivated by EfficientPS [8] and adapted to the range view. Because of the smaller resolution of range images compared to camera images, especially vertically, the downsampling step in the first two stages is only performed horizontally. Additionally, we use EfficientNet-B1 [24] as encoder and remove the last three stages. As a result, the two-way FPN has only three stages instead of four and the output channels are reduced to 128, because EfficientNet-B1 uses less feature channels than EfficientNet-B5. As depicted in Fig. 2a, the computed feature maps of stages three, four and six are provided to the Pyramid Fusion Backbone for the fusion with camera features. As a result of the removed FPN stage, the corresponding DPC module [8] is removed from the semantic head too. The head provides its output features to the late fusion of the Pyramid Fusion Head.

B. Camera Backbone

The first backbone we investigate is again EfficientPS, but with the original Efficient-B5 as encoder. In contrast to the lidar backbone, EfficientPS is used nearly unchanged as camera backbone. Again, the output of stages three, four and six are provided to the Pyramid Fusion Backbone. For the late fusion step in the Pyramid Fusion Head, the output of the semantic head is used.

Additionally, PSPNet with underlying ResNet101 [25] is chosen as another backbone. The three feature maps from layers conv3_4, conv4_23 and conv5_3 of the ResNet101

are provided as input to the Pyramid Fusion Backbone. The output of the PPM is provided to the late fusion step.

C. Pyramid Fusion Network

The key component of the fusion architecture is the Pyramid Fusion Network, which fuses lidar and camera features. A fusion module transforms the features into a common space, followed by a fusion step to combine both modalities. The Pyramid Fusion Backbone applies these modules at different scales and the resulting fused features are aggregated and combined in a top-down and bottom-up fashion, depicted in Fig. 2b. These multimodal, multi-scale features are combined and further refined in a late fusion step by the Pyramid Fusion Head.

Feature Transformation To enable the fusion of lidar and camera, a common space is required. Therefore, a feature projection from camera image to range view space is needed. Additionally, the projection must be applicable at different feature map scales. To solve this task, we apply the scalable projection from Fusion3DSeg [21], [26]. The general idea is to create a mapping from camera image to range view coordinates based on the 3D points of the point cloud. Every point can be projected into the range view as well as into the camera image, creating the required link between camera image and range view coordinates.

Fusion Module The feature transformation and fusion is performed by a fusion module, illustrated in Fig. 3. First, both sensor feature maps are cropped to the overlapping field of view, as fusion is only possible in this area. Camera features are spatially transformed into the range view space by the mentioned feature transformation, followed by a learned feature projection to align lidar and camera feature space, implemented by one Inverted Residual Block (IRB) [8]. Lidar features are bilinearly upsampled, because their feature map resolution is smaller compared to the camera, which allows to fuse distinct features from both sensors. The aligned lidar and camera features in range view space are

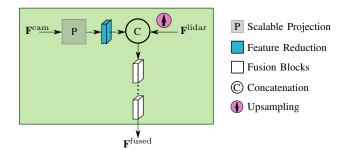


Fig. 3. The fusion module transforms camera features into the lidar feature space and fuses them with lidar features.

then concatenated, followed by one or more residual blocks for the learned fusion. The module is designed to exploit different types and numbers of blocks to apply different fusion strategies. We investigate a bottleneck fusion strategy, based on a Bottleneck Residual Block (BRB) [27], and an inverted residual fusion strategy, using IRBs.

Pyramid Fusion Backbone The presented fusion module is incorporated into a two-way FPN to fuse both modalities at different scales, followed by a bottom-up and top-down aggregation to compute multimodal, multi-scale features. From the lidar backbone, feature maps of three different scales, depicted in Fig. 2b, are passed to their corresponding fusion modules. There, the feature maps are upsampled to the targeted output resolution and fused with the feature maps from the camera backbone, which are also from three different scales. The three resulting feature maps are then aggregated in a bottom-up as well as top-down feature pyramid to compute multi-scale features. This way, the aggregation of multimodal features of different scale starts, on one side, with fine details and incorporates more and more context, and on the other side, with context and adds more and more details. Both pyramid outputs are finally combined and the resulting multimodal, multi-scale pyramid features are passed to the Pyramid Fusion Head.

Pyramid Fusion Head The first step of the head is similar to the semantic head of the lidar backbone, which combines the three feature maps from the two-way FPN and in this case from the Pyramid Fusion Backbone. While the latter fuses features from both encoders, an additional late fusion step, fuses the final features from lidar and camera decoder to further improve the features of the Pyramid Fusion Network. Therefore, the last feature maps from camera and lidar backbone are fused with the aggregated features of the Pyramid Fusion modules, depicted in Fig. 2a.

The final feature map is fed to a 1x1 convolution followed by a softmax activation function for the pixel-wise classification of the range view input. Applying the kNN-based postprocessing [1] yields to the 3D semantic segmentation.

IV. EVALUATION

The following evaluation is conducted on two challenging and large-scale outdoor datatsets, SemanticKITTI [28] and PandaSet [29], and in both cases the mean Intersection overUnion (mIoU) of the overlapping field of view of both sensors is reported to investigate our approach and compare it to other state-of-the-art approaches.

SemanticKITTI is a point-wise annotated dataset and based on 360° lidar scans of a Velodyne-HDL64E from the odometry task of the KITTI Vision Benchmark [30]. It includes approximately 43,000 scans in 22 annotated sequences with 19 classes. From theses sequences, only the first eleven have publicly available ground truth. We report our results on the official validation sequence 08. Because no semantically labeled images for the odometry task exist, the data from the semantic segmentation challenge [31] is used to pretrain the camera backbone. It contains 200 annotated images and we use 0 - 149 for training and the remaining for validation.

PandaSet [29] provides 6080 point-wise annotated lidar scans of a Pandar64, with corresponding camera images from the front center camera. For comparability with other approaches [23] we group the labeled classes into a subset of 14 classes and follow the data split proposed in [23].

A. Implementation Details

The presented approach is trained in mixed precision mode using distributed data parallel training on up to four Tesla V100 GPUs. During training, networks are optimized using weighted cross entropy loss, with weights $w_c = \log (n_c/n)$, where *n* defines the total amount of points or pixel and n_c per class *c*. Further, the poly learning rate scheduler is applied to decay the learning rate by $1 - (i/i_{max})^{0.9}$, where *i* denotes the iteration. If not stated otherwise, SGD optimizer with weight decay of 0.0001 is used.

Lidar backbone A batch size of 16 is used for both datasets and the initial learning rate is set to 0.07 for SemanticKITTI and 0.001 for PandaSet. The latter was optimized with Adam. To reduce overfitting, random horizontal flipping with a probability of 0.5 and random cropping, with a crop size of 64×1024 are applied on both datasets.

Camera Backbone Both networks use pretrained weights from Cityscapes [32] and are further trained with a batch size of four. For EfficientPS an initial learning rate of 0.0007 is applied, while for PSPNet 0.0001 is used. Random horizontal flipping and gaussian blur with a probability of 0.5 are applied as well as random crops of size 300×600 and random rotation with an angle uniformly drawn from $[-5^\circ, 5^\circ]$. If not stated otherwise EfficientPS is used as camera backbone.

Deep Fusion After both backbones have been pretrained and were frozen, the fusion approach on SemanticKITTI is trained with a batch size of 16 and a learning rate of 0.07. On PandaSet the batch size is set to 8, the initial learning rate to 0.001 and Adam optimizer is used. For data augmentation, random horizontal flipping is applied with a probability of 0.5. The resolution of the overlapping field of view in range view is 45×485 and 61×266 respectively. Due to the small size of the sensor overlap no random cropping is applied.

Since no semantically labeled camera images for PandaSet exist, the camera backbone is not frozen for the corresponding experiments. To account for the pretraining, we set the learning rate to 0.0001 for EfficientPS and 0.001 for PSPNet.

B. Pyramid Fusion Networks

The first experiment of our evaluation investigates the impact of the proposed approach and its components on SemanticKITTI. The results are denoted in Table I. Two important baselines are the lidar backbone as single sensor baseline and a late fusion strategy as fusion baseline, which fuses the final feature maps of both backbones with the presented fusion module. Adding our fusion backbone PFB improves the results significantly, which emphasises the value of the multimodal features, and additionally, emphasises the benefits of our multi-scale fusion strategy, which outperforms the late fusion. So far, the semantic head of the lidar backbone was used as pyramid head to aggregate the pyramid features. Deploying our fusion head PFH, which includes an additional late fusion step, further improves the results. Overall, PyFu outperforms both baselines by +3.9%and +2.7% respectively, with an inference time of 48 ms.

In the next step, different fusion strategies inside the fusion module are investigated, with the results shown in Table II. First, the influence of varying strategies is evaluated for the pyramid backbone PFB. The bottleneck fusion strategy using a BRB followed by a Residual Basic Block (BB) [27] outperforms the inverted strategy relying on IRBs. This holds also for the entire Pyramid Fusion Network.

Another experiment is performed on PandaSet to investigate different camera backbones. Like previously mentioned, the camera backbone is trained with the overall architecture on PandaSet because no semantically labeled image data exists. While no joint lidar and camera segmentation is possible in this case, it however shows that our approach is also trainable without semantically labeled images. Table III reveals that EfficientPS as camera backbone considerably outperforms PSPNet and achieves a remarkable improvement of +8.8% over the baseline. Nevertheless, the lidar baseline is significantly outperformed in both cases confirming that the presented architecture works well with different camera backbones. EfficientPS offers another advantage by requiring less memory, making it possible to process camera images in original resolution. Otherwise, an initial downsampling by a factor of two is performed, which reduces performance. On SemanticKITTI, PSPNet works best as backbone, with an mIoU of 61.9%. For the latter and on SemanticKITTI the LF step does not provide any improvements.

Finally, Fig. 4 shows qualitative results for both datasets in three different scenes.

TABLE I

ANALYSIS OF THE FUSION COMPONENTS LATE FUSION (LF), PYRAMID FUSION BACKBONE (PFB) AND PYRAMID FUSION HEAD (PFH) ON THE VALIDATION SEQUENCE OF SEMANTICKITTI.

Backbone	LF	PFB	PFH	mIoU in %
\checkmark				56.7
\checkmark	\checkmark			57.9
\checkmark		\checkmark		59.1
\checkmark		\checkmark	\checkmark	60.6

TABLE II Evaluation of different fusion strategies on the validation set of SemanticKTTI.

Approach	Fusion Strategy	mIoU in %
Lidar Backbone		56.7
PFB	1x IRB	58.5
PFB	2x IRB	58.8
PFB	BRB + BB	59.1
PFB + PFH	2x IRB	60.2
PFB + PFH	BRB + BB	60.6

TABLE III Results for different camera backbones on the validation sequences of PandaSet.

Approach	Camera Backbone	Add. Down.	mIoU in %
Lidar Backbone			59.0
PFB	EfficientPS		63.1
PFB + PFH	EfficientPS		67.8
PFB + PFH	EfficientPS	\checkmark	65.3
PFB	PSPNet	\checkmark	60.0
PFB + PFH	PSPNet	\checkmark	64.4

C. Quantitative Results

In the next step, our approach is further compared with state-of-the art range view based approaches to evaluate the benefits of camera and lidar fusion, with the results for SemanticKITTI shown in Table IV. It outperforms all lidar approaches in general and also for the majority of the individual classes. It is worth mentioning that the dominating part of the improvements results from the fusion and not from an already superior baseline. This underlines again the value of camera features to improve 3D semantic segmentation. Next, the comparison to other deep fusion approaches investigates our fusion architecture and strategy, see Table IV. The pyramid fusion strategy outperforms all other fusion approaches and the superior performance of PyFu and Fusion3DSeg [21] underlines the benefits of multiscale sensor fusion. Compared to the latter, especially for the classes motorcycle, other-vehicle and fence significantly better results are achieved. The other approaches have been evaluated on the overlapping field of view with KNN-based post-processing in [21]. Razani et al. [15] could not be evaluated because no code is available.

Finally, PyFu is compared to other fusion approaches on PandaSet. Once more, our approach performs best and considerably outperforms all other approaches by an even higher margin. Looking at the individual classes, especially for truck (+22.4%), other-vehicle (+10.9%) and road_barriers (+9.1%) PyFu works significantly best. In these cases, also our lidar backbone performs better than the lidar backbone of Fusion3DSeg. However, it shows that the presented fusion strategy is capable of improving already strong classes even further. For the classes car, person, building and background our approach achieves the best results despite the better performance of Fusion3DSeg's lidar backbone. If our approach does not accomplish the best

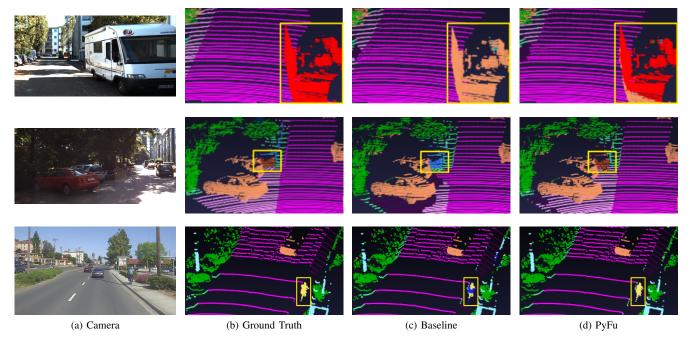


Fig. 4. Qualitative results on SemanticKITTI and PandaSet. In the first scene of SemanticKITTI (top), the lidar backbone predicts the class car while PyFu correctly predicts the campervan, which belongs to the class other-vehicle . In the second scene of SemanticKITTI (center), the lidar backbone confuses the class fence and motorcycle , while our fusion approach predicts the motorcycle correctly. In the third scene (bottom) and on PandaSet, PyFu does not confuse parts of the bicyclist with person .

TABLE IV Comparison of PyFu with state-of-the-art range view and multi-modal fusion approaches on sequence 08 of SemanticKITTI. Values are given as IoU in %.

Approach	modalities	mloU	car	bicycle	motorcycle	truck	other-vehicle	person	bicyclist	motorcyclist	road	parking	sidewalk	other-ground	building	fence	vegetation	trunk	terrain	pole	traffic-sign
RangeNet++ [1]	li	52.5	90.3	27.8	48.6	34.3	26.6	55.3	69.2	0.0	94.6	39.5	76.4	0.0	84.6	52.9	84.0	55.9	70.3	52.6	34.4
SqueezeSegV3 [13]	li	55.6	91.6	37.9	53.4	47.6	48.4	63.1	57.9	0.0	94.8	42.0	77.6	0.0	86.0	55.8	85.0	58.7	70.3	52.2	34.4
SalsaNext [2]	li	61.4	91.5	51.8	50.7	86.9	54.9	76.6	81.5	0.0	95.3	43.7	76.0	0.0	86.0	55.5	84.5	66.1	66.5	58.7	40.3
Backbone (Ours)	li	56.7	90.4	37.8	50.4	73.0	32.1	59.2	68.2	0.0	95.1	49.6	79.1	0.0	82.4	56.8	84.8	59.8	74.3	49.4	35.4
LaserNet++ [20]	li+c	56.2	92.7	37.6	41.1	55.8	50.0	61.4	60.8	0.0	95.0	34.8	77.9	0.0	86.4	55.0	86.3	65.1	71.5	59.7	36.6
Fusion3DSeg [21]	li+c	61.8	94.3	52.1	48.4	75.6	56.9	72.1	82.6	0.0	96.0	45.0	79.2	0.0	86.9	56.6	86.7	67.3	72.2	60.6	42.3
PyFu (Ours)	li+c	61.9	93.3	47.0	55.7	73.6	62.2	72.9	76.9	0.0	95.3	48.3	78.2	0.0	87.4	63.9	86.3	65.2	71.7	59.4	38.8

results for a class, the other backbone also works better than ours. However, the pyramid fusion strategy reduces the gaps significantly. Overall, this shows the great potential of our fusion strategy and architecture.

V. CONCLUSION

In this work, we presented a novel pyramid based fusion architecture PyFu, which fuses lidar and camera features at multiple scales to improve 3D semantic segmentation. A Pyramid Fusion Backbone fuses the multi-scale features with a top-down and bottom-up strategy for an enhanced exploitation of multimodal information. It utilizes flexible fusion modules with interchangeable strategies. A Pyramid Fusion Head aggregates the pyramid features and refines them in a late fusion step. PyFu outperforms other lidar range view and fusion approaches on two challenging outdoor datasets. The results underline the importance of sensor fusion in general and especially the benefits of the presented fusion architecture. It also emphasises, that the presented pyramid architecture exploits the sensor fusion best. To summarize, the proposed approach shows great potential in exploiting camera images to improve semantic segmentation of 3D point clouds.

ACKNOWLEDGMENT

This work was supported by AUDI AG, Ingolstadt, Germany.

TABLE V

COMPARISON OF PYFU WITH STATE-OF-THE-ART MULTI-MODAL FUSION APPROACHES ON PANDASET. VALUES ARE GIVEN AS IOU IN %.

Approach	modalities	mIoU	car	bicycle	motorcycle	truck	other-vehicle	person	road	road_barriers	sidewalk	building	vegetation	terrain	background	traffic-sign
Backbone (Ours)	li	59.0	94.6	28.3	22.9	68.7	77.4	45.5	95.6	29.0	67.5	81.8	83.0	59.0	56.9	16.0
Lidar3DSeg [21]	li	63.1	95.8	41.9	45.8	55.2	61.3	65.5	96.2	25.4	72.5	86.8	88.8	64.4	68.6	15.6
LaserNet++ [20]	li+c	59.7	94.4	23.6	38.5	27.3	72.1	61.2	95.2	26.6	72.3	85.5	90.6	62.7	67.7	18.1
Fusion3DSeg [21]	li+c	65.2	96.4	46.8	49.1	52.9	71.3	65.6	97.1	30.5	73.0	87.2	90.8	64.3	69.0	19.4
PyFu (Ours)	li+c	67.8	96.5	39.6	49.0	75.3	82.2	67.2	96.3	39.6	71.4	87.7	90.8	60.6	70.5	22.7

REFERENCES

- A. Milioto, I. Vizzo, J. Behley, and C. Stachniss, "RangeNet++: Fast and Accurate LiDAR Semantic Segmentation," 2019 IEEE/RSJ International Conference on Intelligent Robots and Systems (IROS), pp. 4213–4220, 2019.
- [2] T. Cortinhal, G. Tzelepis, and E. Erdal Aksoy, "SalsaNext: Fast, Uncertainty-Aware Semantic Segmentation of LiDAR Point Clouds," in Advances in Visual Computing, 2020, pp. 207–222.
- [3] C. R. Qi, H. Su, K. Mo, and L. J. Guibas, "PointNet: Deep Learning on Point Sets for 3D Classification and Segmentation," in 2017 IEEE Conference on Computer Vision and Pattern Recognition (CVPR), 2017.
- [4] C. R. Qi, L. Yi, H. Su, and L. J. Guibas, "PointNet++: Deep Hierarchical Feature Learning on Point Sets in a Metric Space," in *Proceedings* of the 31st International Conference on Neural Information Processing Systems, ser. NIPS'17, 2017, p. 5105–5114.
- [5] X. Chen, H. Ma, J. Wan, B. Li, and T. Xia, "Multi-view 3D Object Detection Network for Autonomous Driving," in 2017 IEEE Conference on Computer Vision and Pattern Recognition (CVPR), 2017, pp. 1907–1915.
- [6] J. Long, E. Shelhamer, and T. Darrell, "Fully Convolutional Networks for Semantic Segmentation," in 2015 IEEE Conference on Computer Vision and Pattern Recognition (CVPR), 2015.
- [7] H. Zhao, J. Shi, X. Qi, X. Wang, and J. Jia, "Pyramid Scene Parsing Network," in 2017 IEEE Conference on Computer Vision and Pattern Recognition (CVPR), 2017.
- [8] R. Mohan and A. Valada, "EfficientPS: Efficient Panoptic Segmentation," *International Journal of Computer Vision*, vol. 129, no. 5, pp. 1551–1579, 2021.
- [9] J. Wang, K. Sun, T. Cheng, B. Jiang, C. Deng, Y. Zhao, D. Liu, Y. Mu, M. Tan, X. Wang, W. Liu, and B. Xiao, "Deep High-Resolution Representation Learning for Visual Recognition," *IEEE Transactions* on Pattern Analysis and Machine Intelligence, vol. 43, no. 10, pp. 3349–3364, 2020.
- [10] T.-Y. Lin, P. Dollar, R. Girshick, K. He, B. Hariharan, and S. Belongie, "Feature Pyramid Networks for Object Detection," in 2017 IEEE Conference on Computer Vision and Pattern Recognition (CVPR), 2017.
- [11] L.-C. Chen, M. D. Collins, Y. Zhu, G. Papandreou, B. Zoph, F. Schroff, H. Adam, and J. Shlens, "Searching for Efficient Multi-Scale Architectures for Dense Image Prediction," 2018.
- [12] B. Wu, A. Wan, X. Yue, and K. Keutzer, "SqueezeSeg: Convolutional Neural Nets with Recurrent CRF for Real-Time Road-Object Segmentation from 3D LiDAR Point Cloud," in 2018 IEEE International Conference on Robotics and Automation (ICRA), 2018, pp. 1887– 1893.
- [13] C. Xu, B. Wu, Z. Wang, W. Zhan, P. Vajda, K. Keutzer, and M. Tomizuka, "SqueezeSegV3: Spatially-Adaptive Convolution for Efficient Point-Cloud Segmentation," in *The European Conference on Computer Vision (ECCV)*, 2020, pp. 1–19.
- [14] M. Berman, A. Rannen, and M. Blaschko, "The Lovasz-Softmax Loss: A Tractable Surrogate for the Optimization of the Intersection-Over-Union Measure in Neural Networks," 2018, pp. 4413–4421.
- [15] R. Razani, R. Cheng, E. M. Taghavi, and B. Liu, "Lite-HDSeg: LiDAR Semantic Segmentation Using Lite Harmonic Dense Convolutions," 2021 IEEE International Conference on Robotics and Automation (ICRA), pp. 9550–9556, 2021.

- [16] H. Tang, Z. Liu, S. Zhao, Y. Lin, J. Lin, H. Wang, and S. Han, "Searching Efficient 3D Architectures with Sparse Point-Voxel Convolution," in *The European Conference on Computer Vision (ECCV)*, 2020, pp. 685–702.
- [17] J. Xu, R. Zhang, J. Dou, Y. Zhu, J. Sun, and S. Pu, "RPVNet: A Deep and Efficient Range-Point-Voxel Fusion Network for Lidar Point Cloud Segmentation," in 2021 IEEE Conference on Computer Vision and Pattern Recognition (CVPR), 2021, pp. 16 024–16 033.
- [18] M. Liang, B. Yang, Y. Chen, R. Hu, and R. Urtasun, "Multi-Task Multi-Sensor Fusion for 3D Object Detection," in 2019 IEEE Conference on Computer Vision and Pattern Recognition (CVPR), 2019.
- [19] M. Liang, B. Yang, S. Wang, and R. Urtasun, "Deep Continuous Fusion for Multi-Sensor 3D Object Detection," in *Proceedings of the European Conference on Computer Vision (ECCV)*, 2018.
- [20] G. P. Meyer, J. Charland, D. Hegde, A. Laddha, and C. Vallespi-Gonzalez, "Sensor Fusion for Joint 3D Object Detection and Semantic Segmentation," in 2019 IEEE Conference on Computer Vision and Pattern Recognition (CVPR) Workshops, 2019.
- [21] F. Duerr, H. Weigel, and J. Beyerer, "Decoupled Iterative Deep Sensor Fusion for 3D Semantic Segmentation," *International Journal* of Semantic Computing, vol. 15, no. 03, pp. 293–312, 2021.
- [22] G. P. Meyer, A. Laddha, E. Kee, C. Vallespi-Gonzalez, and C. K. Wellington, "LaserNet: An Efficient Probabilistic 3D Object Detector for Autonomous Driving," in 2019 IEEE Conference on Computer Vision and Pattern Recognition (CVPR), 2019.
- [23] F. Duerr, M. Pfaller, H. Weigel, and J. Beyerer, "LiDAR-based Recurrent 3D Semantic Segmentation with Temporal Memory Alignment," in *International Conference on 3D Vision (3DV)*, 2020, pp. 781–790.
- [24] M. Tan and Q. Le, "EfficientNet: Rethinking Model Scaling for Convolutional Neural Network," in *International Conference on Machine Learning*, 2019, pp. 6105–6114.
- [25] F. Yu, V. Koltun, and T. Funkhouser, "Dilated Residual Networks," in 2017 IEEE Conference on Computer Vision and Pattern Recognition (CVPR), 2017, pp. 472–480.
- [26] F. Duerr, H. Weigel, M. Maehlisch, and J. Beyerer, "Iterative Deep Fusion for 3D Semantic Segmentation," in 2020 Fourth IEEE International Conference on Robotic Computing (IRC), 2020, pp. 391–397.
- [27] K. He, X. Zhang, S. Ren, and J. Sun, "Deep Residual Learning for Image Recognition," in *Proceedings of the IEEE Conference on Computer Vision and Pattern Recognition (CVPR)*, 2016.
- [28] J. Behley, M. Garbade, A. Milioto, J. Quenzel, S. Behnke, C. Stachniss, and J. Gall, "SemanticKitti: A Dataset for Semantic Scene Understanding of LiDAR Sequences," in 2019 IEEE International Conference on Computer Vision (ICCV), 2019, pp. 9297–9307.
- [29] P. Xiao, Z. Shao, S. Hao, Z. Zhang, X. Chai, J. Jiao, Z. Li, J. Wu, K. Sun, K. Jiang, et al., "PandaSet: Advanced Sensor Suite Dataset for Autonomous Driving," in 2021 IEEE International Intelligent Transportation Systems Conference (ITSC), 2021, pp. 3095–3101.
- [30] A. Geiger, P. Lenz, and R. Urtasun, "Are we ready for Autonomous Driving? The KITTI Vision Benchmark Suite," in *Conference on Computer Vision and Pattern Recognition (CVPR)*, 2012.
- [31] H. Abu Alhaija, S. K. Mustikovela, L. Mescheder, A. Geiger, and C. Rother, "Augmented Reality Meets Computer Vision: Efficient Data Generation for Urban Driving Scenes," *International Journal of Computer Vision*, vol. 126, no. 9, pp. 961–972, 2018.
- [32] M. Cordts, M. Omran, S. Ramos, T. Rehfeld, M. Enzweiler, R. Benenson, U. Franke, S. Roth, and B. Schiele, "The Cityscapes Dataset for Semantic Urban Scene Understanding," in 2016 IEEE Conference on Computer Vision and Pattern Recognition (CVPR), 2016.