Using Ontologies for the Formalization and Recognition of Criticality for Automated Driving

Lukas Westhofen, Christian Neurohr, Martin Butz, Maike Scholtes, and Michael Schuldes

Knowledge representation and reasoning has a long history of examining how knowledge can be formalized, interpreted, and semantically analyzed by machines. In the area of automated vehicles, recent advances suggest the ability to formalize and leverage relevant knowledge as a key enabler in handling the inherently open and complex context of the traffic world. This paper demonstrates ontologies to be a powerful tool for a) modeling and formalization of and b) reasoning about factors associated with criticality in the environment of automated vehicles. For this, we leverage the well-known 6-Layer Model to create a formal representation of the environmental context. Within this representation, an ontology models domain knowledge as logical axioms, enabling deduction on the presence of critical factors within traffic scenes and scenarios. For executing automated analyses, a joint description logic and rule reasoner is used in combination with an a-priori predicate augmentation. We elaborate on the modular approach, present a publicly available implementation, and evaluate the method by means of a large-scale drone data set of urban traffic scenarios.

Index Terms-Intelligent vehicles, Safety, Knowledge representation, Inference mechanisms

I. INTRODUCTION

Pursuing the feat of automated driving – i.e. taking human operators out of the control loop – has sparked scientific interest for several decades. Pushed by pioneers like Ernst Dickmanns as early as the 1980s, it peaked in prestigious research projects such as PROMETHEUS [1]. Despite focused industry efforts and assertive claims, the dream of full driving automation on urban roads has not been realized ever since.

As recognizable by the development of systems at SAE Level 3 [2] – e.g. traffic jam assists – only for highly restricted operational design domains (ODDs), a key barrier lies within both the complexity and openness of less restricted driving contexts as well as its truly semantic understanding derived from a robust perception thereof. Consequentially, the development of a system of systems mature enough to overcome the challenges of involved urban traffic scenarios can only be mastered by including stakeholders of a diverse set of disciplines.

It is hence imperative to identify a common conceptualization of the ODD across all parties involved in the system's development and operation. Furthermore, this conceptualization must also be comprehensible for machines, as it forms the basis of the interaction for all subsystems of the automated driving system (ADS) with the real world. While for restricted and highly regulated domains such as highways, a model may be feasibly constructed in a comparatively short time, an urban context has two properties impeding this approach: firstly, it is highly *complex*, meaning that individuals in such scenarios can be of a vast amount of possible types, each of them possessing

The research leading to these results is funded by the German Federal Ministry for Economic Affairs and Climate Action within the project 'Verification & Validation Methods for Automated Vehicles in Urban Environments'. The authors would like to thank the consortium for the successful cooperation.

Lukas Westhofen and Christian Neurohr are with the German Aerospace Center (DLR) e.V., Institute of Systems Engineering for Future Mobility, Oldenburg, Germany (e-mail: firstname.lastname@dlr.de).

Martin Butz is with the Robert Bosch GmbH, Renningen, Germany (e-mail: martin.butz@de.bosch.com).

Maike Scholtes is with the RWTH Aachen, Germany (e-mail: maike.scholtes@rwth-aachen.de).

Michael Schuldes is with the ika, Aachen, Germany (e-mail michael.schuldes@ika.rwth-aachen.de).

a multitude of potentially relevant properties possibly with possibly uncountably large value ranges. Secondly, the urban context is *open*, meaning that new classes, properties, and behaviors of individuals can emerge rapidly without prior notice or time to respond. Therefore, a central question arises: how to construct a machine-comprehensible model of open and complex driving contexts?

Earlier work suggests that such operational domains (ODs) can be structured through the identification and subsequent explanation of safety-relevant factors, called criticality phenomena [3]. This knowledge can then be constituted to a context model, in turn enabling semantic reasoning about these well-understood factors.

For example, such reasoning enables an automated assessment of the situational risk. In the area of automated driving, risk evaluations are often performed using so-called criticality metrics [4], e.g. to guide decisions of the driving automation towards states of minimal risk or to derive relevant test cases within a safety case. Essentially, such metrics are measuring 'late' factors that closely precede traffic conflicts, e.g. (predicted) small temporal and spatial distances and high decelerations. Naturally, the question arises: can the previously derived criticality phenomena be simultaneously used to approximate the actual risk earlier?

Figure 1 sketches an example of how various criticality phenomena and metrics can interact.

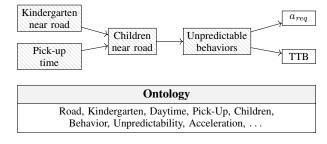


Fig. 1. An exemplary interaction of criticality phenomena and metrics that may be observable in traffic conflicts. These factors are based on an underlying ontology. Criticality phenomena are hatched, criticality metrics are white.

Here, the presence of kindergartens often goes along with

the presence of children alongside the driving area at pickup times. The resulting possibility of traffic participants with unpredictable behaviors can be, statistically speaking, antecedent to an increased maximum required deceleration (a_{req}) or decreased time to brake (TTB). In total, the recognition and analysis of combinations of factors like the presence of kindergartens, children, and certain daytimes, can lead to a

more timely and robust comprehension of the situational risk.

The work at hand addresses the two challenges directly visible in Figure 1: firstly, building an underlying ontology and secondly, leveraging it to reason on criticality phenomena within their contexts. The core of our work bases on the family of well-understood description logics (DLs) as a formalism to construct an ontology. This ontology is iteratively refined by expressing the criticality phenomena using DL axioms as well as rules. Finally, the approach enables us to analyze these factors using a statistical evaluation of their association with traffic conflicts as measured by criticality metrics.

To summarize, the main contributions of this work are

- 1) to provide a method that enables the
 - construction of an ontology based on a set of criticality phenomena,
 - formalization of such factors based on the ontology,
 inference of their presence in traffic scenarios, as
 - inference of their presence in traffic scenarios, as well as
- a publicly available implementation of the method consisting of
 - the Automotive Urban Traffic Ontology, and
 - an ontology-based tooling that recognizes criticality phenomena in traffic scenario data.

After presenting related work in section II, section III introduces the foundations of the our approach, namely the methodical criticality analysis and the formalisms of description logics and rules. The method to both construct an ontology as well as to infer the presence of criticality phenomena (contribution one) is the topic of section IV. The implemented ontology (contribution two) is portrayed in section V, followed by an example on its iterative construction based on the formalization process in section VI. To conclude contribution two, section VII presents our publicly available tooling. An initial evaluation on a drone data set is provided in section VIII, depicting some use cases of this method for an in-depth semantical analysis of data.

II. RELATED WORK

For road traffic, conceptualizations of knowledge have been collected, aggregated, consolidated, and described ever since the existence of regulations of the traffic domain. For example, in Germany, there exist harmonized taxonomies and guidelines on the type of objects occurring in road traffic¹ as well as how they shall be constructed [5]. Therefore, it is consequential to think of formal extensions of such harmonized catalogs and guidelines by means of ontologies, ranging from concepts of road traffic management over road accidents up to transportation networks [6].

When pursuing the development of automated systems sufficiently intelligent to navigate complex traffic scenarios, the subsequent step is making this aggregated knowledge accessible and harvestable for these automations.

2

Firstly, knowledge is often collected informally in form of transcripts or otherwise structured formats, but without an assigned logical semantics. As an overarching framework, a unified terminology of the basic models - scene, situation, scenario – was defined by Ulbrich et al. [7]. Within those scenarios, it was found that classes of entities could be structured along the so-called 6-Layer Model, a deliberately informal but comprehensive framework [8]. Going into more detail on these layers, Czarnecki et al. collected large amounts of structured albeit informal domain knowledge regarding the environment of automated vehicles [9] [10]. Furthermore, several domain standards present a structured domain model alongside, e.g. ASAM OpenSCENARIO [11] and ASAM OpenDRIVE [12], as well as directly presenting domain models for different applications, e.g. ASAM OpenLABEL [13], ASAM OpenODD [14], and BSI PAS 1883 [15].

An ontology with formal semantics can be constructed from structured knowledge. For example, MobiVoc² is an ontology for mobility-related concepts aligned along multiple industrial stakeholders. For automated driving, several groups have formalized their domain conceptualizations by means of ontologies as frameworks to represent both knowledge and data. This includes the RONNY ontology for intersection situations by Hummel [16], the Automotive Global Ontology by Urbieta et al. [17], an Object-Oriented Framework by de Gelder et al. [18], and an approach of Core Ontologies by Zhao et al. [19] [20]. Recently, the community initiated standardization efforts for the simulation domain [21].

Besides formalizing (shared) conceptualizations, research has leveraged the capabilities by means of logic reasoning on formalized ontologies to facilitate artificial intelligence functionality in ADSs. For a general semantic interpretation of perceived scenes, approaches have been presented as early as 2006 [22], based on the foundations of prior research in logics for artificial intelligence, including expert systems [23] as well as spatial and temporal logics for robotics [24], [25] in the 1970s to 1990s. Applications for automated driving can be traced back to using RONNY on the 2007 DARPA Urban Challenge vehicle AnnieWAY [16]. Subsequently, various ontology-based approaches for situation comprehension and planning components of automated vehicles were proposed. This includes a turning assistant for urban intersections [26] and context-aware speed adaption systems [27], [28], Furthermore, ontological formalisms were profoundly leveraged by Hülsen et al. in order to interpret the driving context at urban intersections using a combined DL-rule approach. [29].

Whereas those use cases relate to the situation comprehension of an ADS, ontologies have been additionally identified as a cornerstone of a safety case which is in turn required for homologation. As an example for such a consistent and unified ontological basis, Jatzkowski et al. demonstrated how system skills required for the dynamic driving task can be speci-

¹https://www.okstra.de/

²https://www.mobivoc.org/

fied using a scene and skill ontology [30]. To methodically support a safety case, Bagschik and Menzel examined how a knowledge base can be leveraged for an automated scene creation [31] that in turn can be used to derive test scenarios from keywords [32]. In such a scenario-based approach, it is essential to assign observed concrete scenarios to scenario classes, an approach coined as tagging in prior work [33]. Finally, when moving from risk assessment at design time to dynamic risk assessment, early work shows that a small ontology can be employed to quantify risk in urban traffic scenes at run time [34].

III. PRELIMINARIES

A. Criticality and its Phenomena within the Open Context

a) The Open Context Problem: The inherently open context of the traffic world poses great challenges when aiming to safely deploy automated vehicles to public roads [35], [3]. For example, the ISO/DIS 21448 instructs to reduce the set of unknown hazardous scenarios. Such scenarios can lead to unsafe situations if they are not considered early on in the design process [36]. This requirement becomes harder to fulfill as the context grows in both its openness and complexity: the combination of previously unknown entities with unexpected behavior and intentions which may enter the operational domain at any time as well as the extremely large number of known entities and their properties lead to difficulties in identifying and managing the set of hazardous scenarios in the operational domain.

b) Criticality Analysis: It is therefore imperative to analyze and structure the environment in which automated vehicles are supposed to operate in prior to system design, which was coined under the term criticality analysis in previous work [3] and is briefly described in the upcoming paragraphs. A criticality analysis is to be performed prior to a system's design phase as specified by the ISO 26262 [37]. Its goal is to identify and understand the elements of the operational domain that are – independent of the system's realization – of special relevance for the safety of the driving task. Hence, it uncovers both potential unknown unknowns as well as increases the understanding of known unknowns [36]. For a safety argumentation, a criticality analysis delivers important evidences for a coverage and decomposition of the operational domain by

- the creation of a finite catalog of abstract scenarios that can be used to identify both target behavior and relevant test cases
- argumentation about the coverage of such a catalog w.r.t. the operational domain, and
- reduction of the efforts for implementation, verification and validation by providing generic statements about the safety-relevant elements of the operational domain.

To this end, one is specifically concerned with identifying situations of high accident risk of the present actors. Therefore, criticality can roughly be understood as a function of the probability and severity of the occurrence of *any* accident given a traffic situation.

Definition III.1 (Criticality). Criticality is the combined risk of the involved actors when the situation is continued.

3

The main artifacts along which the emergence of criticality is analyzed are called criticality phenomena.

Definition III.2 (Criticality Phenomenon). A criticality phenomenon is a single influencing factor, or a combination thereof, that is associated with increased criticality in a scene or scenario.

This work builds upon these definitions and examines how a formalization of such phenomena can be leveraged for the analysis of criticality in traffic scenarios. Such an analysis contributes to a safety case in manifold ways, as illustrated in subsection IV-B.

B. Knowledge Representation and Reasoning

Knowledge representation and reasoning concerns formalisms that model expert knowledge as well as methods thereon that enable machines to reason about conceptualizations of the real world. We base our approach on those foundations, which are concisely introduced in the following.

a) Ontologies and Description Logics: The term ontology originates from philosophy, denoting the discipline of studying things, their existence, and human conceptualizations thereof. Based on this, the fields of formal logic and computer science specify an ontology as a formalization of a conceptualization of a shared mental model of a certain aspect of the real world (often called the *domain of discourse*).

Such a shared formal model of the domain of discourse enables multiple stakeholder to agree on a common and consistent terminological basis based on their domain knowledge. This is specifically important considering the multiple points of failure in information exchange as indicated by the semiotic triangle which, in its core, addresses the relation of symbols, concepts, and things: different symbols can stand for the same real-world things, and different real-world things can be referred to by the same symbols. Furthermore, a layer of indirection is introduced by the interpreter through first resolving symbols to certain concepts, which is eventually resolved to a (potentially unintendedly different) real-world object. Ontologies make those relations explicit: they clearly assign semantics to concepts which are unambiguously denoted by a set of symbols. They can also aid in making the ambiguities of natural language visible and therefore explicit. Having a consistent and commonly understood ontology therefore mitigates mismatches in the semantics of used symbols and concepts among all parties.

DLs is a family of formal logics to represent such ontologies as a fragment of first order logic. This fragment mainly serves as an enabler of decidability and efficiency in decision procedures. At the core of DLs are so-called *concepts* (or classes), which are semantically defined as sets of individuals, and *roles* (or relations), which are analogously represented as set of tuples of individuals. Individuals are concrete, existing instances within the domain of interest [38]. All three can be referred to by their names, i.e. symbols.

Definition III.3 (Vocabulary). A vocabulary is a triple $N = (N_R, N_C, N_I)$ of sets of *role names* N_R , *concept names* N_C , and *individual names* N_I .

Definition III.4 (Ontology). An ontology over a vocabulary N is a tuple $\mathcal{O} = (\mathcal{T}, \mathcal{A})$, where

- T is a finite set of terminological assertions (called T-Box), namely general concepts inclusions (GCIs) such as C ⊆ C' for two concept names C, C' ∈ N_C as well as role inclusion axioms (RIAs) such as r ⊆ r' for two role names r, r' ∈ N_R, and
- \mathcal{A} is a finite set of *concept and role assertions* (CAs and RAs) (called A-Box), such as C(x) and r(x, x') for $x, x' \in N_I$, $C \in N_C$, and $r \in N_R$.

Note that the possible logical operators that can be used to define the right- and left-hand sides of the GCIs and RIAs in \mathcal{T} are determined by the given DL fragment, consisting e.g. of negation (\neg), intersection (\sqcap), union (\sqcup), and universal ($\forall r.C$) and existential ($\exists r.C$) role quantification. Semantically, the operators are defined in terms of an interpretation $\mathcal{I} = (\Delta^{\mathcal{I}}, \mathcal{I})$, where $\Delta^{\mathcal{I}}$ is the interpretation domain and \mathcal{I} an interpretation function assigning each operator a subset of $\Delta^{\mathcal{I}}$ or $\Delta^{\mathcal{I}} \times \Delta^{\mathcal{I}}$. For example, we say that $C \sqsubseteq C'$ iff for all interpretations \mathcal{I} it holds that $C^{\mathcal{I}} \subseteq C'^{\mathcal{I}}$. $\top, \bot \in \mathsf{N}_C$ are unique names for the top (universally true) and bottom (universally false) concept with $\top^{\mathcal{I}} = \Delta^{\mathcal{I}}$ and $\bot^{\mathcal{I}} = \emptyset$ for all \mathcal{I} . The work omits further details and assumes some familiarity with DLs [38].

For our purposes, we additionally define the special functions $con: \mathcal{T} \to 2^{\mathsf{N}_{\mathcal{C}}}, \ rol: \mathcal{T} \to 2^{\mathsf{N}_{R}}, \ \text{and} \ ind: \mathcal{A} \to 2^{\mathsf{N}_{I}}$ which retrieve the set of employed roles, concepts, and individual names from the given GCI, RIA, CA, and RA respectively. In conjunction, we say $nms \coloneqq rol \cup con \cup ind$. Furthermore, the set of T-Box axioms that involve a concept or a role X is defined as $axs(\mathsf{X}) \coloneqq \{\alpha \in \mathcal{T} \mid \mathsf{X} \in nms(\alpha)\}.$

b) Rules: The modeled axioms of a DL ontology are often enhanced by means of rules in form of a set of Horn clauses [39]. Rule-based formalization has been found to both ease with modeling of complex relations and increase expressiveness of the axiomatic system (potentially at the expense of decidability) [40].

Definition III.5 (Rule Atom). For a given ontology \mathcal{O} over a vocabulary N, a rule atom over a set of variables names V is an expression of the form

- C(v),
- r(v, v'),
- $v = v' \circ v''$ or $v \sim v''$ for $o \in \{+, -, \cdot, \div\}$ and $\sim \in \{<, \leq, =, \neq, \geq, >\},$

where $C \in N_C$, $r \in N_R$, and $v, v' \in V$, $v'' \in V \cup \mathbb{Q}$.

Definition III.6 (Rule). For a given ontology \mathcal{O} over a vocabulary N, a rule over variables V is a Horn clause of a set of antecedent rule atoms R_A over V and precedent rule atoms R_P over $V' \subseteq V$, i.e. of the form $\bigwedge_{r_a \in R_A} r_a \implies \bigwedge_{r_p \in R_P} r_p$. Semantically, they are defined by universal quantification over the variables of V.

Such rule bases can enhance the modeling of T-Boxes with logic programming, but also require built-in support from the reasoning engine.

- c) Reasoning: A reasoner can then deduct new assertions from the given ontology, and is therefore able to check propositions and answer queries. For example, it can deduce the axiom C'(x) from the previously sketched axioms in Definition III.4, which is a fact derived within the A-Box. Generally, we denote the entailment of an axiom α from an ontology \mathcal{O} by $\mathcal{O} \models \alpha$. Reasoners are able to infer entailed axioms that have not been explicitly modeled as knowledge in \mathcal{O} . Based on this, a subset of relevant decision problems is:
 - a concept is inconsistent, i.e. $C \sqsubseteq \bot$,
 - a concept subsumes another, i.e. $C \sqsubseteq C'$,
 - two concepts are equivalent, i.e. $C \subseteq C' \wedge C' \subseteq C$ (concisely, $C \subseteq C'$), and
 - membership of a given individual to a concept, i.e. C(x).

Furthermore, knowledge bases can be queried, i.e. retrieving all individuals x : C(x). These reasoning inquiries are leveraged and substantiated to our domain of discourse in subsection IV-B.

IV. REASONING ABOUT CRITICALITY FOR OPEN CONTEXT SYSTEMS

A. Ontologies for Structuring an Open and Complex Context

The necessity of tackling the open context problem has been introduced in subsection III-A, for which we propose to use ontologies as introduced in subsection III-B. In its core, ontologies are based on the so-called open-world assumption, stating that if $\mathcal{O} \not\models \alpha$ then $\mathcal{O} \models \neg \alpha$ does not necessarily hold. Therefore, ontologies distinguish between the actual truth value of a statement and the information about it that can be inferred from the current knowledge. This property is a natural fit to partially mitigate the problem of incomplete knowledge about the open context. Here, the openness refers to the inherent existence of things possibly unknown at design time, e.g. a traffic participant may not be detected by a machine learning perception system due it is anomalistic shape (such as costumes during carnivals). Although a reasoner may find that, based on the knowledge retrieved from the perception system, $\mathcal{O} \not\models (\exists \text{has traffic entity.Traffic Participant})(s_i)$ holds, it will not conclude that no traffic participant is present in the current scene s_i. This can be then propagated to the inference of criticality phenomena, e.g. when querying the ontology whether it knows about the absence of vulnerable road users close to the road.

On a more general note, Figure 2 schematically depicts how an ontology functions as a central interface between the real world and the various entities that relate to the world.

In the life cycle of a complex system, those entities are manifold in appearance, ranging from persons, such as developers, engineers, and testers, up to artifacts, such as the safety case, data schemes, and even the system itself. Furthermore, all of those entities may possess implicit and vastly diverse models of the world. A mismatch in the understanding of the context between one of those entities can be fatal. For example, a safety case may demonstrate that a machine learning-based

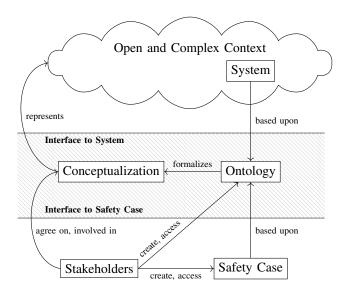


Fig. 2. Schematical representation of the role of an ontology in developing and safeguarding complex systems in open contexts. The ontology acts as an explicit, unified layer between all parties – e.g., the system or stakeholders – accessing the context during both development and operation.

pedestrian perception has an acceptable False Negative Rate w.r.t. to the positive risk balance of the system. The rest of the safety case should then relate to precisely the same understanding of a pedestrian that was used for labeling the test data and hence for calculating the False Negative Rate, e.g. when considering the distribution of pedestrian behavior on walkways. The ontology is therefore a unified, formal access point to a shared, multi-stakeholder conceptualization of the context, and a necessity in any well-founded safety case. Note that ontologies represent not an absolute truth, but rather the result of a consensus reached after involving all relevant stakeholders, including parties interacting with the final system during deployment.

Naturally, the questions arise how to reach an agreement on a common conceptualization as well as how to construct a formalization thereof. We propose to guide the creation of such a model along the identification of criticality phenomena. Recall that they can take the form any thing, or combination of things, that are associated with increased criticality. By iteratively collecting such criticality phenomena, one converges to a completeness of the factors within the operational domain influencing the system's safety and therefore those that are relevant in the safety case [3, Sec. IV c]. This convergence rests upon two assumptions:

- 1) there exist finitely many criticality phenomena, and
- 2) their traces are recognizable within data.

Concurrently to this converging process, a shared ontology can be created from the relevant factors, closing the gap in handling the open context at design time. Obviously, the ontology needs to be iteratively refined and maintained at deployment time, e.g. if new classes of individuals are introduced to the operational domain [3, Sec. IV d]. Furthermore, entities irrelevant for safety, e.g. those regarding mobility or performance goals of the system, may be added.

B. Competency Questions

We now derive a set of competency questions that will aid in developing an ontology ready to tackle said challenge of structuring the open context.

First, to formally understand the competencies, we introduce some high-level DL notations on the representation of criticality phenomena and scenarios. Those high-level classes and their relations are depicted in Figure 3. They mainly hinge on the concepts 'scenario' and 'criticality phenomenon', as introduced in section III.

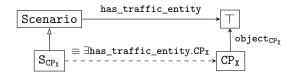


Fig. 3. Model of the relevant concepts and relations of the competency questions that were identified for the developed ontology. A solid edge with solid tip represents a custom relation, a solid edge with open tip represents the subsumption relation, and a dashed edge represents a definition.

We start with the concept of all scenarios, Scenario. Scenarios can have various member individuals i, denoted by the relation has_traffic_entity. Criticality phenomena are modeled as sets of such scenario entities. For each criticality phenomenon X, we denote its corresponding concept $CP_X \sqsubseteq \exists has_traffic_entity^{-1}$. For example, the class of all fast vehicles can be defined as $CP_{fast} \equiv Vehicle \sqcap Fast_Object$. Whereas this example solely refers to one subject w.r.t. criticality, such phenomena can generally address one or more objects in addition to the subject. Occlusion, for example, has the occluded entity as its subject but also relates to the occluding entity as well as the entity for which the occlusion happens. Therefore, objects are referred to by the relation object CP_X , mapping from CP_X to a number of objects.

Eventually, as to master the open context, we are interested in decomposing the scenario space into a set of abstract scenarios covering (combinations of) identified criticality phenomena. For a given criticality phenomenon CP_X , we therefore denote a corresponding scenario class by $S_{CP_X} \equiv \exists has_traffic_entity.CP_X$.

Table I presents the seven competency questions the proposed ontology was implemented against. Note that there also exist a variety of other possible competency questions, such as model finding – algorithmically generating a witness for the satisfiability of $\top \sqsubseteq \neg C$, e.g. a concrete scenario s for a given abstract scenario class S_{CP_x} . Such competency questions require different architectures and approaches in ontology design and were thus excluded.

This work primarily analyzes the first three competency questions for A-Box reasoning, namely A1 to A3, with a special focus on A1. As demonstrated in the following paragraph, inferring the satisfaction of $S_{CP_x}(s)$ is of high practical relevance in the design, implementation, and operation of ADSs.

Starting early in the design phase of ADSs, clustering the scenario space into abstract scenario classes can be supported by a counterexample-guided abstraction refinement as proposed by Neurohr et al. [3, Sec. V A 5)]. Reasoning services

TABLE I
COMPETENCY QUESTIONS OF THE PROPOSED ONTOLOGY. QUESTIONS WITH BOLD-FACED IDENTIFIERS ARE FOCUSED ON IN THIS WORK.

Reasoning	DL notation	Explanation	Example	ID
	$S_{\mathtt{CP}_{\mathtt{X}}}(\mathtt{s})$	Membership of a scenario s within a scenario class S_{CP_X}	Does the scenario have an occluded pedestrian?	A1
	$\mathtt{CP}_{\mathtt{X}}(\mathtt{i})$	Membership of an individual \mathtt{i} within a criticality phenomenon $\mathtt{CP}_\mathtt{X}$	Is the pedestrian occluded?	A2
A-Box	$\exists \mathtt{object}_{\mathtt{CP}_{\mathtt{X}}}^{-1}.\top(\mathtt{i})$	Membership of an individual \mathtt{i} as an object of a criticality phenomenon $\mathtt{CP}_\mathtt{X}$	In the given scenario, is the ego vehicle causing an occlusion?	A3
	$\mathcal{O} \models \texttt{Scenario}(\texttt{s})$	Consistency of an observed scenario s with the modeled knowledge	Is the perceived pedestrian with 40km/h consistent with the modeled knowledge?	A4
	$S_{CP_1}\sqcap\cdots\sqcap S_{CP_n}\sqsubseteq\bot$	Compatibility of a set of criticality phenomena	Can the criticality phenomena Foggy Night and Sun Glare be satisfied by one scenario?	T1
T-Box	$S_{\mathtt{CP}_1} \sqsubseteq S_{\mathtt{CP}_2}$	Abstraction relation of criticality phenomena Is the concretize nomena nomenon Occluded Vehicle correct?		T2
	Scenario $\sqsubseteq S_{\mathtt{CP}_1} \sqcup \cdots \sqcup S_{\mathtt{CP}_n}$	Completeness of a set of scenario classes	Is the scenario space decomposition into right and left turn maneuvers complete?	Т3

on the ontology can support answering such questions – i.e., $\neg S_{CP_x}(s)$ – formally by delivering so-called explanations (i.e. counterexamples) as to why this membership does not hold. Furthermore, data recording and subsequent scenario mining is commonly viewed as key enabler for the identification of relevant test scenarios. Given such large data sets of real world traffic recordings, we can find representative instances for our previously defined abstract scenario classes. Finally, during system testing, we can now check whether a concrete simulation or test run is an instance of a given test case. After testing, once the system has been deployed successfully, constant monitoring of the ODD is required. The ontology can be used to formalize an ODD definition along sets of certain criticality phenomena. An ontology-based monitor can then decide whether the observed or predicted future scenario is still within the ODD. Especially after incidents but also in joint operation with humans, e.g. for Level 3 functions, the system's behavior needs to be explainable at runtime. If a vehicle chooses a behavior based on specific circumstances in its environment (e.g. the presence of CPx), it is advisable to investigate why this behavior was chosen. We can query a reasoner to derive a logical explanation as to why SCPx was deemed to be present. Therefore, comprehension of situations becomes both explainable and traceable in live operation.

C. Methodical Formalization and Recognition Criticality

We have introduced the working hypothesis that by creating an ontology via a set of identified criticality phenomena we are able to achieve an iterative completeness of the model regarding the safety relevant factors. Furthermore, we established the clear practical relevance of the guiding competency questions regarding the development and safety assurance of ADSs within a thereby created model. In particular, we demonstrated the importance of answering competency question A1 – scenario membership. Based on these foundations, this subsection proposes a general method that

- formalizes criticality phenomena within an iteratively refined ontology,
- transforms data from various sources into the language of the ontology, and
- 3) utilizes DL & rule reasoners to infer the presence of criticality phenomena in such traffic scenarios

The process is depicted in Figure 4 where these steps are respectively marked by (1), (2), and (3).

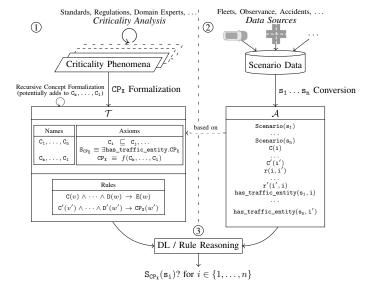


Fig. 4. The general method of formalizing a natural language phenomenon and reasoning about its presence in data.

In step (1), the T-Box \mathcal{T} is iteratively constructed by formalizing a list of criticality phenomena. This list is constantly growing by continuous conduction of a criticality analysis [3]. We therefore pick a criticality phenomenon CP_x and create a formalization of its semantics using appropriate rules or DL axioms. This semantics can be based on both existing concepts $-C_1, \ldots, C_n$ - as well as newly introduced concepts $-C_k, \ldots, C_1$. This necessitates the addition of C_k, \ldots, C_1 to \mathcal{T} , in turn recursively formalizing them until the valid assumption can be made that certain concepts can not be further specified. Such basic concepts are then assumed to be either directly quantifiable or computationally derivable from the data. In that case, they shall have a definition in natural language. Hinging on the assumption of convergence of the criticality analysis, this process leads to an iterative completion of the ontology towards an exhaustive representation of all concepts that are deemed essential for identifying safety-relevant factors. This step is elaborated on in detail in the upcoming section V concerning the basic ontological framework – and section VI - concerning the formalization of criticality phenomena within this ontological framework.

Step ② unifies the various scenario data sources by conversion into a \mathcal{T} -compliant A-Box \mathcal{A} . This creates scenarios s_1 to s_n with traffic entities i to i' that are represented using the concepts C, C', \ldots and roles r, r', \ldots of \mathcal{T} . If the data is given in a structured format, this process reduces to the problem of ontology mapping [41]. A realization of this step, based on a conversion of the so-called OMEGA-format used within the VVMethods project³, is given in subsection VII-A and subsection VII-B.

Once the manifold data sources are convertible from their native data schemes, new facts can be inferred by performing reasoning on the ontology $\mathcal{O}=(\mathcal{T},\mathcal{A})$, as indicated by 3. Such a reasoning pipeline has been prototypically implemented for the work at hand whilst taking into account various practical concerns, e.g. temporal reasoning performance and concrete domain abstraction. This finally answers competency question A1, i.e. for which $i \in \{1,\ldots,n\}$ $S_{CP_x}(s_i)$ holds, and, per definition, also A2 to A3. Details on this are given in subsection VII-C.

V. THE AUTOMOTIVE URBAN TRAFFIC ONTOLOGY

Starting with step (1) of the sketched method of Figure 4, this section presents the employed T-Box. It describes the conceptual foundations, general structure, idea, modeling, and implementation of a an integrated set of suitable ontologies.

A. The 6-Layer Model as a Conceptual Foundation

As a tool for structured environment description, the well-known 6-Layer Model (6LM) can be utilized to create a formal model of the context [8]. The 6LM categorizes the environment, its entities, and their properties in six individual layers: Road Network and Traffic Guidance Objects (L1), Roadside Structures (L2), Temporary Modifications of the former (L3), Dynamic Objects (L4), Environmental Conditions (L5), and

Digital Information (L6). It thereby provides a generally usable, unbiased, and objective environment description, i.e. it functions as a clearly structured basis for scenario descriptions and their ontologies. While the 6LM provides a unique top-level structuring for the environment, an ontology details and formalizes the different entities, properties, and relations in a more comprehensive way.

B. Architecture

In order to address the issue of integrating the 6LM into a formal ontology as necessitated by the process of Figure 4, we present the Automotive Urban Traffic Ontology (A.U.T.O.). In its core, it is an integrated set of ontologies specifically developed to represent the 6LM as well as various other domains necessary to reason about criticality in traffic. We begin with the general structure and architecture of the ontology. The subsequent part details the actual implementation of this architecture in the Web Ontology Language (OWL) [42], which is in turn leveraged for the prototypical evaluation presented in section VII.

Architecturally, we separate each layer into a *core* and an *implementation*. Cores represent an ontological interface which other layers and applications of the ontology can access without being concerned with detailed domain knowledge, which in turn is given in a set of implementations. For example, the concept Lane is part of the Layer 1 core, but concrete specializations of lanes, e.g. German_Bicycle_Lane and Dutch_Cycleway_Lane, can be given in a separate implementation for German and Dutch traffic, respectively, all being described in terms of the core concept Lane. This enables us to rely on the Lane as a stable interface, and to interchange implementations according to the context.

Furthermore, previous work has assumed that every concept required to represent happenings in traffic is represented in one of the six layers [31]. This work extends this idea by detaching conceptually separated parts which semantically span over multiple layers or might even be completely independent of the traffic domain. This modularity enables separation of concerns and re-use of concepts, therefore mitigating dependency and complexity issues. For example, concepts such as spatial properties (heights, distances, etc.) are prerequisite for entities among almost all layers of the 6LM. Moreover, as shown in the following subsection, standardized ontologies for spatial concepts already exist and can therefore be re-used.

Note that often, so-called Upper Level Ontologies are employed for the purpose of unification. We deliberately omit the use of such ontologies as we were not able to identify an ontology that satisfied the needs imposed by the competency questions. Namely, this concerns issues of suitable formalization to enable (useful) inferences by DL reasoners, documentation, implementation, comprehensibility, and modularity. This problem is currently addressed in the standardization project ASAM OpenXOntology [21], where an Upper Level Ontology was laboriously integrated into a traffic domain ontology. For the scope of this research prototype, we refrained from such an undertaking and focused on addressing the competency questions.

³https://github.com/ika-rwth-aachen/omega_format

We hence opt for a lean approach, where single, re-usable domain ontologies are imported, as displayed in Table II.

TABLE II DETACHED, RELATED ONTOLOGIES OF THE 6LM USED WITHIN A.U.T.O.

Ontology	Competency	Example Concepts	Example Roles
Time	Temporal concepts	Intervals, Time Points	After, Before
Geometry	Geometries & shapes	Geometry, Rectangle	Contain, Disjoint
Physics	Physical properties	Dynamical object	Speed, Acceleration
Act	Activities over time	Actor, Event, Activity	Conduct, Participate
Communication	Message exchange	Sender, Receiver	Transmit, Receive
Perception	Perceiving Entities	Observer, Occlusion	Is Occluded For

Among others, we specifically found the need to detach geometrical, physical, and temporal from the 6LM, as those concepts are often used across multiple layers.

On top of the related ontologies, we introduce a common framework in which traffic entities of the 6LM 'come to life', i.e. are integrated into traffic models such as scenes and scenarios, containing the previously introduced concept Scenario and its role has_traffic_entity. Collectively, this conglomerate of ontologies yields the A.U.T.O., as presented in Figure 5.

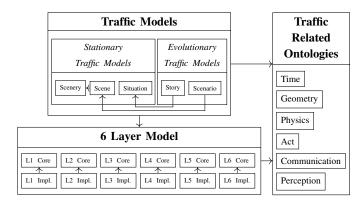


Fig. 5. The modular architecture of the Automotive Urban Traffic Ontology.

The diagram indicates the direction of the dependencies of the modules through arrows. Therefore, both the traffic models as well as the 6LM rely on the set of related ontologies. The former uses e.g. temporal concepts to specify scenarios, the latter uses e.g. physical properties for traffic participants.

C. Implementation

We provide a publicly available implementation⁴ of the previously introduced ontology in OWL2, i.e. based on the DL $\mathcal{SROIQ}^{(D)}$. At this point, let us mention that

- geometrical concepts are represented using OGC's GeoSPARQL ontology⁵, which gives access to DE-9IM and RCC8 vocabularies [43], and
- temporal concepts are represented using W3C's OWL Time ontology⁶, which itself relies on an adapted version of Allen's 13 temporal relations [25].

This enables compatibility of A.U.T.O. to a wide range of available tooling. For example, GraphDB⁷ is compatible to the GeoSPARQL ontology and can therefore provide spatial inferences on A.U.T.O. A-Boxes loaded into a GraphDB instance.

A special note should be taken considering temporal identity. Some ontological approaches, including ASAM OpenX-Ontology [21], assume a perdurantistic dogma, i.e. things are inherently four dimensional entities in space-time. On the contrary, A.U.T.O. takes an endurantistic view: it specifies an individual in three dimensional space and tracks temporal identity slices of individuals using the role identical_to.

Further details of the implementation are out of scope for this work and can be comprehended using the repository.

VI. ONTOLOGY-BASED FORMALIZATION OF CRITICALITY PHENOMENA

In general, criticality phenomena are not fixed to the combined DL-rule approach proposed in this work. Their formalizations are often performed using various languages based on logical, mathematical or technical foundations, such as first-order temporal logics (including Traffic Sequence Charts) [44], criticality metrics [4], and logical programming [45]. These specification languages exhibit differences in ease and specificity of the modeling process, computational efficiency of decidability problems, and availability of industrial expertise. However, a common feature among them is their formalization being based on on an implicit or explicit ontology. The following section depicts the formalization process for our DL-rule approach as well as how the formalization can be leveraged for the construction of such an ontology.

A. The Formalization Process

Recall that the general method of subsection IV-C started the formalization process, i.e. step ①, where a criticality phenomenon CP_X is selected for formalization. We now explain this process in more detail, which is performed within the previously introduced framework of Automotive Urban Traffic Ontology (A.U.T.O.), starting with the exemplary criticality phenomenon 'Bicyclist Illegitimately Riding Over Pedestrian Crossing' (CP 69) as a special case of Misconduct (CP 143).

The first step involves the collection and assembly of knowledge regarding the semantics of the criticality phenomenon. This can be derived from the information strand of the criticality analysis, which relies on standards, laws, and domain experts [3]. For our example, we deem as necessary the semantics of

- 1) the relevant regulatory aspects,
- 2) bicyclists, and
- 3) pedestrian crossings, and
- 4) riding over.

During the process, the stakeholders agree on

1) the relevant regulatory aspects being given by the German traffic regulations (StVO) stating that a bicyclist can

⁴http://github.com/lu-w/auto

⁵https://www.ogc.org/standards/geosparql

⁶https://www.w3.org/TR/owl-time

⁷https://www.ontotext.com/products/graphdb/

not exercise the right of way indicated by a pedestrian crossing if the bicyclist is mounted,

- 2) a definition of a bicyclist as a traffic participant who is mounted on a bicycle, and
- 3) a pedestrian crossing as a an area that is officially marked with corresponding white stripes.
- 4) riding over as the (spatio-temporal) movement of an actor across an area

A suggestion of an (aspectual) semantics of this criticality phenomenon is given by:

"A bicyclist that in one scene is not on a drivable lane, and in a directly succeeding scene on a pedestrian crossing where she is exercising a right of way is using this pedestrian crossing illegitimately."

As temporal identities of traffic entities need to be tracked through different scenes, we express this using a rule-based approach such that specific individuals can be bound to variables. Formally, a rule for CP_{69} can be stated as:

```
\begin{split} & \operatorname{Scene}(s_1) \wedge \operatorname{Scene}(s_2) \wedge \operatorname{has\_traffic\_entity}(s_1,b_1) \\ & \wedge \operatorname{has\_traffic\_entity}(s_2,b_2) \wedge \operatorname{identical\_to}(b_2,b_1) \\ & \wedge \operatorname{\underline{Bicyclist}}(b_1) \wedge \operatorname{\underline{Bicyclist}}(b_2) \wedge \operatorname{directly\_after}(s_2,s_1) \\ & \wedge \operatorname{\underline{Non\_Driveable\_Lane}}(w) \wedge \operatorname{has\_traffic\_entity}(s_1,w) \\ & \wedge \operatorname{intersects}(b_1,w) \wedge \operatorname{\underline{Pedestrian\_Crossing}}(c) \\ & \wedge \operatorname{has\_traffic\_entity}(s_2,c) \wedge \operatorname{intersects}(b_2,c) \\ & \wedge \operatorname{\underline{Driveable\_Lane}}(l) \wedge \operatorname{in\_scene}(l,s_2) \wedge \operatorname{intersects}(c,l) \\ & \wedge \operatorname{\underline{Driver}}(d) \wedge \operatorname{\underline{drives}}(d,v) \wedge \operatorname{in\_scene}(d,s_2) \\ & \wedge \operatorname{intersects}(d,l) \wedge \operatorname{has\_intersecting\_path}(v,b_2) \\ & \to \operatorname{CP}_{69}(b_2) \end{split}
```

Intuitively, this rule states that if a bicyclist is driving on a non-drivable lane (e.g., sidewalk) in one scene and on a pedestrian crossing in a subsequent scene in which also a traffic participant on an intersecting lane with an intersecting path, then CP_{69} holds for that bicyclist.

The formalization relies on a set of concepts from A.U.T.O. that are assumed to be already existent as well as suitably defined and axiomatized in the ontology, e.g. for temporal and spatial concepts as introduced in section V. On the other hand, Bicyclist, Pedestrian_Crossing, and Non_Driveable_Lane (underlined) are, for the scope of the example, not present at the time of formalization and therefore need to be added to \mathcal{T} by means of the following axioms:

- Bicyclist \equiv Human $\sqcap \exists$ rides.Bicycle
 - Human, Bicycle are basic concepts
 - rides \equiv mounted
 - * mounted is a basic concept (something physically and stably touches another spatial object)
- Pedestrian_Crossing

 ∃has_geometry.

(Rectangle $\sqcap \exists is_signed_by.StV0_350$)

- has_geometry (geometries of spatial objects),
 Rectangle (a two-dimensional shape),
 is_signed_by (which traffic signs apply to an individual), and StVO_350 (marker for pedestrian crossing) are basic concepts
- Non_Driveable_Lane, a basic concept (a lane that is not intended to be driven on by any vehicle, e.g. a walkway)

Finally, this leads to the concepts and subsumption hierarchy displayed in Figure 6, where the newly created concepts are integrated into the existing T-Box.

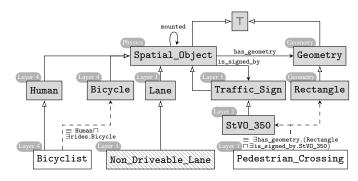


Fig. 6. Derived concepts for the criticality phenomenon 'Bicyclist Illegitimately Riding Over Pedestrian Crossing' including their subsumption into relevant parts of the existing T-Box (gray). New basic concepts are hatched. A solid edge with solid tip represents a custom relation, a solid edge with open tip represents the subsumption relation, and a dashed edge represents a definition. Ontological classifications are printed at the top left of the concepts.

Assuming that the necessary basic concepts can either be directly observed in the analyzed data or at least be derived therefrom, e.g. by means of machine learning algorithms such as image segmentation for Non_Driveable_Lane, we now have the ability to (aspectually) infer the presence of CP₆₉.

B. Approaching Formalizability

In practice, many of the natural language specifications are not representable by DL or rules, which, to the advantage of decidability and complexity, have reduced expressiveness. Furthermore, as seen in the previous example, concepts and phenomena themselves can be inherently unformalizable due to their vague nature, leaving space for subjective interpretation as well as context-dependent case-by-case decisions. To mitigate such problems, CP_X (and its employed concepts), as indicated in Figure 4, can by specified in terms of:

- 1) An exact representation (equivalence condition): if possible, we can give an exact representation of a criticality phenomenon using an equivalence, i.e. $CP_X \equiv f(C_k, ..., C_1)$ where f is a logical concept expression according to the chosen DL fragment, being itself in turn dependent on the concepts $C_k, ..., C_1$.
- 2) An under approximation (sufficient condition): if an exact representation is not possible e.g. due to terminological vagueness of employed concepts we can use an approximation. In DL, an under approximation can be specified as a GCI of the form $CP_X \supseteq f(C_k, \ldots, C_1)$. On top of DL, sufficient conditions for CP_X can be stated as a rule, i.e. $\bigwedge_{r_\alpha \in R_A} r_\alpha \to CP_X(v)$, since they can ease formalization compared to sometimes highly nested and therefore complex DL axioms.
- 3) An *over approximation (necessary condition)*: likewise, an over approximation is specified by a GCI $CP_X \sqsubseteq f(C_k, \ldots, C_1)$. In combination with an under approximation, it allows two-sided bound of a formalization.

An example for each of these possibilities is given in Table III. Here, the phenomenon 'Occluded Pedestrian' can

TABLE III
Three examples of criticality phenomena formalizations, assuming all underlying concepts are either base concepts or formalized by an equivalence condition. VRU abbreviates Vulnerable Road User.

Criticality Phenomenon	ID	Formalization Type	Description Logic Formula / Rule
Occluded Pedestrian	157	Exact representation	$\mathtt{CP}_{\mathtt{157}} \equiv \mathtt{Is_Occlusion} \sqcap \exists \mathtt{is_occluded.Pedestrian}$
Misconduct	143	Under approximation	$ ext{CP}_{143} \supseteq (ext{Off_Light_Vehicle} \sqcap \\ \exists ext{in_traffic_model.Night_Scenario}) \sqcup ext{CP}_{69}$
VRU with Road Access	114	Over approximation	$\mathtt{CP}_{114} \sqsubseteq \mathtt{Vulnerable_Road_User} \sqcap \exists \mathtt{is_near.Driveable_Lane}$

be exactly formalized under the assumption that the concepts Pedestrian and Is_Occlusion as well as the role is_occluded are also exactly formalized or base concepts. The phenomenon 'Misconduct' on the other hand has a very broad scope. Depending on the current situation, misconducts are manifold and often subject to interpretation by legal and domain experts as well as society's demands. We therefore chose to model certain aspects of it, such as driving without vehicle lights turned on in night scenarios. Similarly, the third example Vulnerable Road User with Road Access contains the vague concept Road Access, which was decided to be over approximated in terms of the role is_near. Such approximations are iteratively refined during a formalization process.

Besides those three formalizations, our prototype for evaluation contains the definitions of in total 16 criticality phenomena, depicted along their classifications within the 6LM and related ontologies in Table IV. They were selected from a catalog of roughly 300 criticality phenomena described in natural language which originated during an initial iteration of the criticality analysis by Neurohr et al. [3]. Due to brevity, their formalization is detailedly presented in the Appendix.

VII. IMPLEMENTING THE CRITICALITY RECOGNITION

We present a Python implementation⁸ of the process of section IV that is based on the ontology introduced in section V and Owlready2, a Python library to access and manipulate OWL2 ontologies [46]. While the realization of step ① has already been unveiled, this section focuses on the data and reasoning steps, i.e. ② and ③. Recall that, in the end, this implementation shall yield an answer as to whether a criticality phenomenon, according to section VI, exists in the data.

A. The OMEGA-Format

To programmatically fill the ontology with concrete scenarios as recorded by e.g. drones or measurement vehicles, data in a fixed format compatible to the concepts of the ontology have to be provided. For the implementation, the OMEGA-format was chosen [47]. The data format is HDF5-based and designed to store reference data of urban automotive settings in an object-list structure together with map and weather information.

B. Ontology Mapping

In order for A.U.T.O. to harness the information provided by OMEGA-compliant data sets, we need to map the OMEGA-

⁸https://github.com/lu-w/criticality-recognition

format onto the concepts provided by A.U.T.O., i.e. a realization of step \bigcirc of the method sketched in Figure 4. As the development of the OMEGA-format was performed in conjunction with the development of A.U.T.O., the format is naturally mappable to the concepts of the ontology. For the evaluation, this preparatory step is performed automatically by a converter script, creating a suitable A-Box \mathcal{A} .

For example, we translate each object of the OMEGA-type reflector_guigingLamps into a corresponding axiom within the ABox. The following specification of the OMEGA-format defines reflector guiding lamps as

"6.1 Type: reflector_guidingLamps: Any reflectors or lamps along the lane (reflectors and guiding lamps are assumed to be regularly placed, their exact position is not known.)".

We create a new individual i as well as a corresponding boundary geometry i_{geom} and map the definition to i by adding the following axiom to A:

$$(System \sqcap \forall consists_of.(Reflector_Guiding_Lamp \\ \sqcap \exists within.\{i_{geom}\}))(i)$$

Note that the OMEGA-format has a *closed world assumption*, whereas the ontology is based on the *open world assumption*. For example, the field UNKNOWN will often be present in OMEGA, e.g. when modeling the color of a lane marker. In A.U.T.O., the color can be left unspecified, semantically implying that we do not know the lane's color.

C. Automated Recognition of Criticality Phenomena

After creating an A-Box \mathcal{A} based on \mathcal{T} containing a set of n scenarios, the naïve option would be to run the reasoner directly on $\mathcal{O} = (\mathcal{T}, \mathcal{A})$. With this, two problems arise:

- deriving abstract facts from concrete domains, such as performing complex trigonometrical calculations to check whether one geometry occludes another, and
- 2) exploding state spaces for large A-Boxes, especially when analyzing real world scenarios.

We address resolve both issues within our implementation.

a) Deriving Abstract Facts from Concrete Domains: Here, we propose an iterative augmentation approach to lift A-Boxes from concrete to abstract domains. We provide a library where the user can easily specify definitions for arbitrary concepts C and (reified) roles r using Python code⁹. This enables us to derive whether those concepts or roles are present by means of classical imperative programming.

⁹https://github.com/lu-w/owlready2-augmentator

TABLE IV EXACTLY (\equiv) OR OVER (\sqsubseteq) RESP. UNDER (\sqsupset) APPROXIMATELY FORMALIZED CRITICALITY PHENOMENA FOR THE PROTOTYPICAL EVALUATION.

(L1) Road Network	(L2) Roadside Structures	(L4) Dynamic Objects	(L5) Environmental Conditions	Physics	Perception	Policy
Pedestrian Crossing / Ford [≡]	Building for Unpredictable Road Users near Road □	Pedestrian on Roadway [≡] Vulnerable Road User with Road Access [□] Passing of Parking Vehicle [≡] Intersecting Planned Paths [□]	Heavy Rain [≡] Freezing Temperatures [≡]	Small Distance [□] Strong Braking Maneuver [≡] High Relative Speed [≡]	Occlusion [≡] Occluded Pedestrian [≡] Occluded Traffic Infrastructur	Crossing [□] Misconduct [□]

For example, defining the concrete semantics of within – a role defined in the GeoSPARQL ontology – can be based on Python's Shapely library¹⁰:

```
1 from shapely import wkt
2 with physics:
3   class Spatial_Object:
4   @augment (AugmentationType.OBJECT_PROPERTY, "within")
5   def within(self, other: physics.Spatial_Object):
6     return wkt.loads(self.hasGeometry[0].asWKT[0]).
7   within(wkt.loads(other.hasGeometry[0].asWKT[0]))
```

The library provides a high level interface that performs such an augmentation for each individual within \mathcal{A} of an ontology \mathcal{O} , denoted by DO_AUGMENTATION(\mathcal{O}), changing \mathcal{O} inplace and returning the number of performed augmentations.

Finally, the lifting of concrete to abstract domains needs to be integrated with the reasoner, whose high level interface is referred to as DO_REASONING(\mathcal{O}). For this, we use an iterative process as sketched by Algorithm 1.

Algorithm 1 Inference by lifting concrete to abstract domains

```
Input: an ontology \mathcal{O}
Output: \mathcal{O} including all inferred facts

1: procedure Do_Inference

2: a = 1

3: while a > 0 do

4: a = \text{Do}_A\text{UGMENTATION}(\mathcal{O})

5: Do_Reasoning(\mathcal{O})

6: end while

7: return \mathcal{O}

8: end procedure
```

This simple yet correct procedure yields an iterative detection of all possible inferences on \mathcal{O} . Note that efficiency can be improved by directly integrating the augmentation into the reasoning engine, which was left for future work.

b) Exploding State Spaces: The second issue concerns the failure of the naïve approach for real world scenarios due to the sheer size of their A-Boxes and the thereby induced demands on the reasoner. As an example, an inD scene can contain roughly 80 individuals on Layer 4 and 200 individuals on Layers 1 and 2. Even at a sampling rate of 3 Hertz, this amounts to over $2.5 \cdot 10^5$ individuals in 30 seconds. When examining binary and ternary relations, the possible state space quickly explodes with a combinatorial size of $6.25 \cdot 10^{10}$ (binary) and $1.5625 \cdot 10^{16}$ (ternary).

Upon closer inspection, many of those relations may not be logically possible. For example, spatial relations between a lane in scene one and a vehicle in scene two are irrelevant. Therefore, we safely use successive examination of the single scenes to correctly infer all non-temporal facts.

This still leaves open the question of handling temporality. For example, the previously introduced rule for criticality phenomenon CP₆₉ argues over two directly succeeding scenes. When only inferring on a scene level, such criticality phenomena can not be recognized. However, running the reasoner directly on the scenario-level A-Box leads to the discussed scalability issues. Analogously to program slicing in static software analysis [48], we suggest a temporal slicing approach.

Algorithm 2 Temporal inference

Input: an ontology $\mathcal{O} = (\mathcal{T}, \mathcal{A})$ with exactly one scenario s and scenes $s_1 \dots s_n$ in \mathcal{A}

Output: \mathcal{O} including inferred facts for s

```
1: procedure Do_Temporal_Reasoning
          for i \in \{1, ..., n\} do
 2:
                \mathcal{A}_{s_i} = SCENE(\mathcal{A}, i)
3:
                Do_Inference((\mathcal{T}, \mathcal{A}_{s_i}))
 4:
 5:
          \mathcal{A}_{merged} = MERGE(\mathcal{A}_{s_1}, \dots, \mathcal{A}_{s_n})
 6:
 7:
                       = Temporal_Concepts(\mathcal{T})
          \mathcal{A}_{sliced} = \text{SLICE}(\mathcal{A}_{merged}, C)
 8:
          Do_Inference((\mathcal{T}, \mathcal{A}_{sliced}))
 9:
                       = MERGE(A_{merged}, A_{sliced})
10:
          return (\mathcal{T}, \mathcal{A}_{res})
11:
12: end procedure
```

Here, entities not relevant for temporal inference are sliced from the A-Box and re-added after finishing the temporal reasoning on the whole scenario, as shown in Algorithm 2. The algorithm relies on the following operators:

- SCENE(\mathcal{A}, i), which reduces \mathcal{A} to an A-Box $\mathcal{A}_{\mathbf{s_i}}$ with only individuals of scene $\mathbf{s_i}$, i.e. $\mathcal{A}_{\mathbf{s_i}} \coloneqq \{\alpha \in \mathcal{A} \mid \exists \mathbf{n} \in ind(\alpha) : (\exists \mathtt{has_traffic_entity}^{-1}.\{\mathbf{s_i}\})(\mathbf{n})\}.$
- MERGE (A_1,\ldots,A_n) , whose result is roughly equal to $\bigcup_{i\in\{1,\ldots,n\}} A_i$, but special temporally constant individuals (e.g. lanes) are not merged as to avoid duplicates. Temporal identity is added by the MERGE (\cdot) algorithm using the previously introduced role identical_to.
- TEMPORAL_CONCEPTS(T), which identifies a set N_T
 of concepts and roles that are (possibly indirectly) used

¹⁰ https://shapely.readthedocs.io

in an axiom involving a concept from a set of temporal concepts T, e.g. $T = \{ \text{Interval}, \text{Point} \}$. Formally, $N_T = \{ \texttt{C} \in \mathsf{N}_C \cup \mathsf{N}_R \mid \texttt{D} \in T, k \geq 0, \exists \alpha_0 \in axs(\texttt{C}), \exists \alpha_2, \dots, \alpha_{k-1} \in \mathcal{T}, \alpha_k \in axs(\texttt{D}) : \bigwedge_{i=0}^{k-1} (nms(\alpha_i) \cap nms(\alpha_{i+1}) \neq \emptyset) \}$. In the case that \mathcal{O} contains rules, N_T can be defined analogously.

• SLICE(\mathcal{A} , T), which creates an A-Box \mathcal{A}_{sliced} with only individuals that relate to concepts in T, i.e. $\mathcal{A}_{sliced} := \{\alpha \in \mathcal{A} \mid \exists i \in ind(\alpha) : \exists C \in T : C(i)\}.$

Further details are omitted at this point but can be comprehended by means of the supplemented code.

Since criticality phenomena have been modeled as axioms within \mathcal{T} , Algorithm 2 eventually yields an inferred A-Box \mathcal{A} in which the presence of criticality phenomena is documented. These inferences can then be subjected to further analyses.

VIII. EVALUATION AND RESULTS

We evaluate the previously introduced implementation on the inD data set [49], showing how the reasoner can answer the identified competency questions A1 to A3 within the inD scenarios based on the exemplary set of formalized phenomena and our implementation of Algorithm 1 and Algorithm 2. Albeit the main contribution of this work being the development of the method and tooling, we present a first evaluation hinting towards a semantical data analysis use case. The contribution of this section is hence to showcase the general applicability of our approach to answering highly relevant questions required for the homologation of ADSs. It is limited in scope to a set of exemplary analyses, which can act as a precursor to a rigorous investigation of a variety of data sources.

A. The inD data set

The inD data set consists of naturalistic trajectories of more than 11500 road users, including vehicles, bicyclists, and pedestrians, at four urban intersections in Aachen, Germany. Figure 3 displays an exemplary scene of one of the crossings of the inD data set.

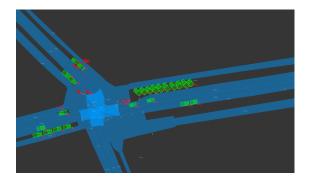


Fig. 7. Urban intersection scene at the Frankenberger Park, Aachen, Germany, visualized from the inD data set using the OMEGA library.

The utilization of drones in the creation of the data set retains naturalistic driving behavior by being inconspicuous and aids the accuracy of positioning and object dimensions by its distinctive perspective.

B. Reasoning Results

In order to demonstrate the practicality and utility of an ontology-based approach to data analysis, we unfold the evaluation of our method on inD in three steps:

- Firstly, we present an intuitive example depicting the inference results for a single, representative traffic conflict.
- Secondly, for each of the four intersections, we analyze four scenarios, leading to an evaluation on a total of 16 scenarios.
- Lastly, we compare the inferences of our tooling against two criticality metrics as determined by prior work [50].

1) An Exemplary Traffic Conflict

By means of a manual investigation we identified a simple yet representative traffic conflict within the inD data set, namely scenario number 94 in recording number 18. Here, a passenger car approaches the intersection at the Frankenberger Park in Aachen, Germany, from the east while a pedestrian is occluded behind parking vehicles. This conflict has a duration of roughly 6.6 seconds, with the passenger car being forced to a substantial braking maneuver by the appearance of the pedestrian, coming to a stop right before the intersection. The criticality phenomena within this conflict were inferred automatically by our tooling and are represented visually in Figure 8.

The inferences show that the pedestrian and vehicle are indeed bilaterally occluded by parking vehicles while having a high relative speed during the first seconds of the scenario. Furthermore, the driver passes these parking vehicles while the pedestrian has access to the road. This leads to the occurrence of the more concrete criticality phenomenon Small Distance. Note that, albeit a harsh braking, the criticality phenomenon Strong Braking Maneuver was not detected, as the vehicle has been decelerated just below the threshold of 4.61 m/s². This showcases an inherent limitation of the binary approach to identifying criticality phenomena, where values just below thresholds are deemed irrelevant albeit possibly still having an influence on the overall criticality. Moreover, a situationdependent selection of target values can lead to a more valid detection - e.g. choosing different values for intersection and highway scenarios.

As to incorporate a holistic view on traffic conflicts, our approach is not limited to participant-participant interactions but rather assumes a global perspective by inferring the relations between all individuals. This allows us to e.g. analyze whether certain behaviors were transitively influenced by other behaviors, i.e. a chain of events. As an illustration of this holistic view on traffic scenarios, Figure 9 shows a stacked bar chart of the amount of criticality phenomena per scene for the exemplary scenario.

It is evident that occluded traffic infrastructures – such as lane markings – make up a large amount of the overall criticality phenomena. Furthermore, we find a considerable number of small distances and intersecting planned paths, as is to be expected in urban intersection scenarios. Overall, the amount of inferred criticality phenomena per scene is quite high, raising the issue of the specificity of the formalized criticality phenomena. For example, only traffic infrastruc-

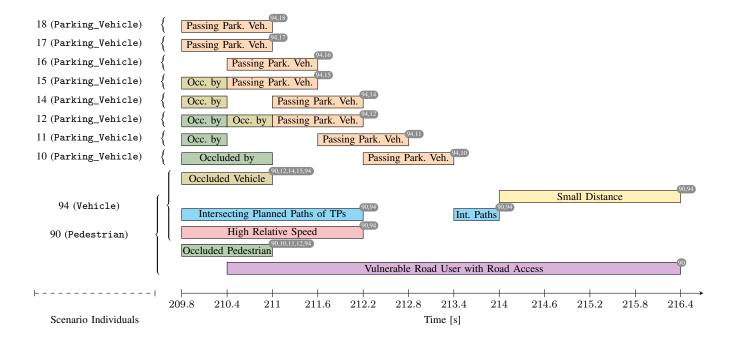


Fig. 8. The inferred criticality phenomena over time of a 6.6 second scenario with one moving vehicle, one pedestrian, and eight parking vehicles. The subject and (if applicable) objects are annotated by gray boxes on each criticality phenomenon. Occ. by = Occluded by and Passing Park. Veh. = Passing of Parking Vehicles.

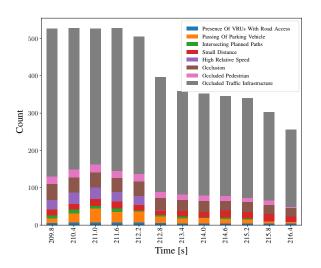


Fig. 9. All identified criticality phenomena over all individuals within the exemplary scenario of 6.6 seconds duration.

ture that has to be perceived for a correct execution of the dynamic driving task can be deemed relevant and therefore shall be considered as a criticality phenomenon. Occluded lane markings behind vehicles play, at best, a minor role in criticality. In contrast, the criticality phenomenon Small Distance is quite specific: it is formalized such that only the reachable area of traffic participants is considered. A similar approach can be employed to increase specificity of the other criticality phenomena as well. During a criticality analysis, such an increase of specificity can also be achieved by a

targeted concretization of criticality phenomena, as described by Neurohr et al. [3].

2) Evaluation of Multiple Scenarios

We present an evaluation of in total 16 scenarios – four scenarios for each of the four inD intersections – with a mean duration of 11.27 ± 3.68 seconds covering a total span of 180.28 seconds with 361 unique traffic participants. The scenarios were converted into A.U.T.O. A-Boxes at a rate of 1 Hertz, leading to 183 scenes. Due to the large scale of the data set, we reduced the evaluation to scene-level criticality phenomena, i.e. performing only Algorithm 1. The overall number of inferred criticality phenomena amounts to $114\,922$, resp. 628 per scene. If this number is again taken relative to the involved traffic participants, we find that there exist roughly 1.74 criticality phenomena per scene per traffic participant.

A detailed break-down of the inferred criticality phenomena per scene per traffic participant into the single phenomena classes for each of the four intersections is presented in Table V.

TABLE V
INFERRED CRITICALITY PHENOMENA (CP) RELATIVE TO THE NUMBER OF
TRAFFIC PARTICIPANTS (TP) AND SCENES OVER THE SELECTED 16
SCENARIOS, ARRANGED BY INTERSECTION (INT.).

CP per TP per Scene	Int. 1	Int. 2	Int. 3	Int. 4
High Relative Speed	0.380	0.438	0.584	1.99
Intersecting Planned Paths	0.058	0.066	0.050	0.047
Occluded Pedestrian	0.811	1.332	0.377	0.291
Occluded Traffic Infrastructure	21.781	13.127	47.658	32.076
Occlusion	1.629	1.628	1.076	0.978
Presence of VRUs With Road Access	0.257	0.180	0.094	0.191
Small Distance	0.278	0.513	0.338	0.271
Strong Braking Maneuver	0.003	0	0	0

For example, on intersection two (Frankenberger Park), there exist 1.332 occluded pedestrians per traffic participant in each scene. This value is considerably lower for the other intersections, indicating that the intersection has likely a higher occurrence of pedestrians or more potential for occlusions through e.g. parking vehicles.

To further demonstrate the potential of a semantical understanding of data, we demonstrate how a naïve associational analysis of the temporal relation of two criticality phenomena can be performed – namely Intersecting Planned Paths and Occlusion – on passenger car-pedestrian constellations. For this, we first formulate two hypotheses:

- H_1 occlusions and intersecting paths are, independent of their temporal constellation, associated between passenger cars and pedestrians, and
- H_2 in the cases where both occur, it is more likely to observe intersecting paths after occlusions than before.

We test H_1 by means of a simple contingency table as depicted in Table VI. This table displays the amount of cases of all four combinations of the occurrence of the two criticality phenomena between passenger cars and pedestrians.

TABLE VI
CONTINGENCY TABLE OF THE AMOUNT OF THE CRITICALITY
PHENOMENA INTERSECTING PLANNED PATHS AND OCCLUSION FOR ALL
PAIRWISE COMBINATIONS OF PASSENGER CARS AND PEDESTRIANS
WITHIN THE ANALYZED 16 SCENARIOS.

	Occlusion	No Occlusion
Intersecting Paths	7	1
No Intersecting Paths	846	532

From this table, we compute the phi coefficient as

$$\Phi = \frac{n_{11}n_{00} - n_{10}n_{01}}{\sqrt{(n_{10} + n_{11}) \cdot (n_{00} + n_{01}) \cdot (n_{00} + n_{01}) \cdot (n_{01} + n_{11})}}$$

where n_{ij} indicates the number n in the i-th row and j-th column of the contingency table. For the analyzed criticality phenomena, this yields $\Phi=0.04$. With the phi coefficient taking values from [-1,1] in the dichotomous case, we find a minor yet positive correlation between the variables, providing subtle evidence for H_1 .

As to test H_2 , we first perform a simple analysis of the differences of the starting times of the intervals in which the criticality phenomena occur, taking into account all combinations of traffic participants. Since the association of both criticality phenomena has been examined by Φ , we can now focus on only the cases in which both small distances and occlusions occur. Our results indicate that, on average, small distances start 0.87 seconds after occlusions, with a standard deviation of 5.83 seconds. Note that, due to the sampling rate of 1 Hertz, temporal differences of less than a second may not observable, leading to imprecision in the mean and standard deviation. Therefore, a future, in-depth analysis of temporal aspects of criticality phenomena has to incorporate higher sampling rates.

In the end, a thorough evaluation of the temporal relations between criticality phenomena can be a first step towards gathering indicators of causalities between such factors [51]. For causal modeling and inference within a criticality analysis, these indicators can be of tremendous value [3].

3) Comparison against Criticality Metrics

Besides comparing the relations between criticality phenomena themselves, one can also identify their relation to measured criticality as computed by so-called criticality metrics. These metrics identify late factors present in the causal chain of traffic conflicts, such as a small temporal proximity or high deceleration [4]. In contrast, criticality phenomena can represent earlier factors within those chains, as visualized also in Figure 1. Naturally, an analysis of the relation between criticality metrics and formalized criticality phenomena can be fruitful – the basic hypothesis being that an increase of a criticality metric is often preceded by a set of relevant criticality phenomena. This methodical approach obviously rests upon the assumption of a specific and sound formalization of criticality phenomena as well as upon employing valid criticality metrics and prediction models.

Prior work has already examined various criticality metrics for 22 traffic scenarios of inD [50]. The metrics were computed for left-turn and passing maneuvers for pairs of vehicles. For the scope of this work and to showcase the general idea behind the approach of contrasting phenomena against metrics, we restrict the comparison to the analysis of one out of those 22 scenarios. For this purpose, we pick the scenario number 449 in recording number 28 of the inD data set, for which the criticality metrics Time To Collision (TTC) and Required Acceleration (a_{req}) have been computed by Schneider et al. [50]. Similar to Figure 8, the plot of this scenario is presented in Figure 10 but now includes the metrics' values over time.

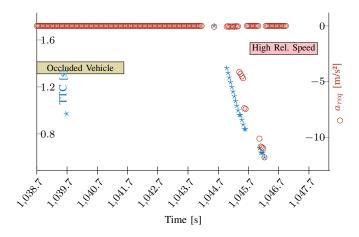


Fig. 10. The computed criticality metrics and inferred criticality phenomena for the exemplary scenario between both traffic participants over time.

Within this example, a minimum TTC of 0.6 s and a_{req} of -11.8 m/s^2 is given, with the metrics starting a linear approach of their minimum values at second 1044.7. After second 1046.7, the passing maneuver is finished. Our tooling observes that before this critical encounter, an occlusion took place between both traffic participants, which stopped at second 1041.56. Furthermore, we also identified high relative speeds during the passing phase of both vehicles. In general,

those factors may have played a role in the emergence of criticality within this scenario. The measurability of criticality phenomena is hence a key enabler for a subsequent causal analysis of individual critical situations, e.g. in an a-posteriori analysis of failed tests of ADSs. Moreover, it can enable a comparative data analysis to derive relevancy statements on abstract test classes.

IX. CONCLUSION AND FUTURE WORK

We presented a first step towards a structured method to obtain a formalized definition of an OD, incorporated into the framework provided by the criticality analysis. This ontological OD definition has shown to be well-suited for reasoning over formalized criticality phenomena, thereby contributing value to an ADS safety case.

Obviously, future work can address the extension of the knowledge base – formalizing a wider variety of criticality phenomena –, the data sources – analyzing data generated by test vehicles or simulation runs – as well as data analysis – studying the presence of (conjunctions of) criticality phenomena and their relation to traffic conflicts. An in-depth semantical analysis of large-scale intersection scenarios over a variety of criticality phenomena enables insights into the complex operating contexts of urban ADSs prior to system design. Furthermore, it has to be examined how the reasoning process is transferable to live settings under real-time constraints, hence extending our approach to monitoring of e.g. ODD boundaries defined via criticality phenomena.

Theoretically, we based the presented approach on DLs as well as rules and identified them as a suitable formalism to represent and reason on abstract knowledge about road traffic.

For this theoretical aspect of the work, it remains an open question how to formalize knowledge about concrete domains directly in DLs. For example, such a formalization is required to model the knowledge on identified water layers on a roads having a certain minimum height, e.g. Water_Layer □ \exists has_height.(≥ 0.1). This challenge is exacerbated by the finding that reasoning on concrete domains under the presence of general DL T-Boxes is undecidable, albeit two central calculi for the traffic domain, RCC8 and Allen's temporal calculus, fall into a certain subclass of systems for which decidability results do exist [52]. For the examined application of A-Box reasoning, we have tackled this challenge by means of augmentations that annotate existing spatio-temporal relations, but methodically, an integration into the logical framework is preferable. In the case of more abstract T-Box reasoning, it is not only preferable, but also mandatory to incorporate spatiotemporal semantics. For example, Allen's calculus states that meets \circ during \square overlaps \sqcup during \sqcup starts, which is not a valid RIA in $SROIQ^{(D)}$. In general, $SROIQ^{(D)}$ has been shown not to be able to represent the semantics of such calculi [43], i.e. relational composition tables, due to the lack of e.g. role negations and complex RIAs. At least for RCC8, an alternative formalization using GCIs was proposed [53] and prototypically implemented [54], although the prototype is not publicly available and the work seems to be abandoned. Therefore, theoretical advances need to

address the computationally efficient incorporation of spatiotemporal semantics directly into the reasoning process, either by adapting DL reasoners or integrating qualitative reasoning frameworks.

We furthermore presented an implementation of the proposed method and evaluated a prototype on the large and multi-faceted A-Boxes of the inD drone data set.

Practically, we found that reasoners, albeit mature, currently diminish in viability, leaving many of the available tools unmaintained or moved into proprietary closed-source products. Another practical aspect concerns the extensive space and time consumption of the PELLET reasoner when running on the large A-Boxes of the inD data set, and hence potential performance improvements by e.g. extending the idea of A-Box slicing. Alternatively, one can move away from using DL reasoners for temporal reasoning and use DL reasoners only to infer on the scenes. Scenarios can then still be sliced, but analyzed with e.g. a solver for specialized temporal scenario language such as OpenSCENARIO2.0, therefore allowing a more suitable logic for temporal criticality phenomena specification.

Lastly, we based our method on two assumptions: First, we assumed crisp terminological concepts within the T-Box. Second, data within the A-Box was considered perfectly representing the ground truth.

The first issue ignores that the OD model represents knowledge of humans, which is inherently fuzzy – e.g. 'heavy rain' may not have a crisp boundary. Representations of knowledge need to acknowledge vagueness within the T-Box and incorporate it into the reasoning process, therefore inferring statements over vague criticality phenomena. The second issue concerns the applicability when presented with uncertain inputs for e.g. ODD monitoring in vehicles. Here, one has to propagate those perception uncertainties along the inferences made by the reasoner. For criticality reasoning to be contributing to safety cases in a meaningful way, it is therefore imperative to both regard vagueness at design time and uncertainties at run time.

APPENDIX EVALUATED CRITICALITY PHENOMENA

As to increase the comprehension of the evaluation, we display the formalization of the examined criticality phenomena as introduced in Table IV in depth. Note that the phenomena are referred to by their identifiers, such as CP₆₉. For brevity, employed concepts used within the criticality phenomena formalizations are only traced one layer down their recursive formalization. Basic concepts are marked by b. For those, A.U.T.O. provides a natural language definition. Concepts that are not defined in DL but are augmented by means of an algebraic or first order logic formalization are indicated by := instead of the DL operators \equiv , \sqsubseteq , or \supseteq . Note that for such definitions, we mix first-order predicate logic with description logic and algebraic operations. Semantically, this is to be understood as a first order logic formula over the corresponding algebraic or geometric theory where the DL fragments such as \exists has_traffic_entity. $\{A_i\}$ represent sets of individuals from which we quantify or use set operators on. For

example, we write $\exists e \in (\exists \texttt{has_traffic_entity}.\{A_i\}).\varphi$ to check whether there exists some element from the set $\exists \texttt{has_traffic_entity}.\{A_i\}$ satisfying φ . This approach, albeit comprehensive, is only semi-formal and therefore serves the purpose of increasing the reproducibility and transparency of the presented evaluation. Practically, these formulae are implemented using the previously introduced augmentation library and can be found in the repository referenced in section VII.

We rely on some geometrical notation and functions as listed in Table VII for the formalization of criticality phenomena involving concrete geometrical calculations. For concrete geometries, we restrict the approach to two dimension in Euclidean space and assume a single coordinate systems for all given points and angles.

TABLE VII
GEOMETRICAL NOTATION AND FUNCTIONS USED WITHIN THE DEFINITIONS.

Notation	Semantics
p	A point in two-dimensional Euclidean space
p_i	The centroid's position of the geometry g_i
d_i	The diameter of the geometry g_i (m)
$p_i^{fl}, p_i^{fr}, p_i^{br}, p_i^{bl}$	The front left, right and back left, right points of
p_i^{br}, p_i^{bl}	the geometry g_i (assuming a given yaw θ_i)
$\operatorname{dist}(p_1,p_2)$	The euclidean distance between two points (m)
$area(g_i)$	The area of the geometry g_i (m ²)
$points(g_i)$	The set of points of the geometry g_i
$\operatorname{ray}(p, \theta)$	A ray (half-line) starting from p with angle θ
circle(p, r)	A circle around p with radius r
$centroid(g_i)$	The centroid point of the geometry g_i
polygon(P)	The polygon spanned by a tuple of points P

Overall, the algebraic and geometric formalizations are based on the notation depicted in Table VIII. This is mainly for conciseness in the displayed formulae, as corresponding symbols exist within A.U.T.O. as well, but have more verbose names.

For an additional overview, Table IX presents a listing of all employed target values for criticality phenomena where thresholds have been applied or used within their concepts.

a) Pedestrian Crossing / Ford (CP 117): CP 117 is defined as the disjunction of pedestrian crossings and fords, both being basic concepts.

 $\mathtt{CP_{117}} \equiv \mathtt{Pedestrian_Crossing}^b \sqcup \mathtt{Pedestrian_Ford}^b$

b) Building for Unpredictable Road Users near Road (CP 181): CP 181 is under-approximated by the union of retirement homes, schools, and kindergartens. Note that this enumeration is not exhaustive.

 $\mathtt{Kindergarten}^b \sqcup \mathtt{Retirement} \ \mathtt{Home}^b \sqcup \mathtt{School}^b \sqsubseteq \mathtt{CP}_{\mathtt{181}}$

c) Pedestrian on Roadway (CP 82): CP 82 is defined as a pedestrian that geometrically intersects – i.e. has a common geometrical point – with a driveable lane.

 $ext{CP}_{82} \equiv ext{Pedestrian} \sqcap \exists ext{intersects.Driveable_Lane}^b$..

Pedestrian ≡ Human □ ∄drives. Vehicle, and

intersects $(a,b) := \exists g_1 \in (\exists \mathtt{hasGeometry}^{-1}.\{a\}) \land \exists g_2 \in (\exists \mathtt{hasGeometry}^{-1}.\{b\}).\mathtt{points}(g_1) \cap \mathtt{points}(g_2) \neq \emptyset.$

d) Vulnerable Road User with Road Access (CP 113): CP 113 is given iff a vulnerable road user is near some driveable lane.

$$\mathtt{CP_{113}} \equiv \mathtt{VRU} \sqcap \exists \mathtt{is_near.Driveable_Lane}^b$$

with

VRU \equiv Bicyclist \sqcup Pedestrian, and is_near $(a,b) := \operatorname{dist}(a,b) < 4$ m.

e) Passing of Parking Vehicle (CP 91): CP 91 is a temporal CP and therefore defined as a passing activity that is conducted by a driver overtaking parking vehicles.

$$CP_{91} \equiv Pass \sqcap \exists conducted_by^b.Driver \sqcap \\ \exists has_participant^b.Parking_Vehicle$$

with Driver $\equiv \exists$ drives.Vehicle and

 $\label{lem:parking_Vehicle} $$\operatorname{Non_Moving_Dynamical_Object} $$\exists \operatorname{intersects}(\operatorname{Parking_Lane} \sqcup \operatorname{Parking_Space}).$

The passing activity itself is formalized in first order logic and and its value is therefore determined by the augmentation. During this process, a temporal analysis is performed by a finite look back from the current scene s_i to previous scenes. This look back searches for a scene s_j and scenes s_k in between s_i and s_j that satisfy the passing constraint.

$$\operatorname{Pass}(A_i,O) \coloneqq O \in (\operatorname{is_in_proximity}.\{A_i\}) \land O \in (\operatorname{behind}.\{A_i\}) \land \exists s_i \in (\exists \operatorname{has_traffic_entity}.\{A_i\}).$$

$$O \in (\exists \operatorname{in_traffic_model}.\{s_i\}) \land \exists s_j \in (\exists \operatorname{before}.\{s_i\}).$$

$$\exists A_j \in (\exists \operatorname{in_traffic_model}.\{s_j\} \sqcap \exists \operatorname{identical_to}.\{A_i\}).$$

$$\exists O_j \in (\exists \operatorname{in_traffic_model}.\{s_j\} \sqcap \exists \operatorname{identical_to}.\{O\}).$$

$$O_j \in (\exists \operatorname{in_proximity}.\{A_j\}) \land O_j \in (\exists \operatorname{in_front_of}.\{A_j\})$$

$$\forall s_k \in (\exists \operatorname{after}.\{s_j\} \sqcap \exists \operatorname{before}.\{s_i\}).$$

$$\exists A_k \in (\exists \operatorname{in_traffic_model}.\{s_k\} \sqcap \exists \operatorname{identical_to}.\{A_i\}).$$

$$\exists O_k \in (\exists \operatorname{in_traffic_model}.\{s_k\} \sqcap \exists \operatorname{identical_to}.\{O\}).$$

$$O_k \in (\exists \operatorname{in_proximity}.\{A_k\}) \land O_k \in (\nexists \operatorname{behind}.\{A_k\}).$$

$$O_k \in (\nexists \operatorname{in_front_of}.\{A_k\}). \land O_k \in (\nexists \operatorname{behind}.\{A_k\}).$$

Due to mixing of universal, existential, and negated existential quantification over scenes between s_i and s_j , this formalization can not be depicted as a rule (which rely solely on non-negated universal quantifications over the individuals referenced in the premise).

f) Intersecting Planned Paths (CP 293): The paths of dynamical objects are represented as rays and derived from their current yaw. The relevant parts of these rays are determined based on the dynamics at a given point in time, i.e. we check whether both objects are able to reach the rays' intersection in a given threshold (τ_1 in seconds) as well as how close their planned temporal encounter would be under a constant

TABLE VIII

A LISTING OF EMPLOYED MATHEMATICAL IDENTIFIERS WITHIN THIS SECTION. SINCE WE USE ABBREVIATED MATHEMATICAL SYMBOLS (E.G. θ_i INSTEAD OF has_yaw), IT ADDITIONALLY DISPLAYS THEIR CORRESPONDING DL REPRESENTATION IN A.U.T.O..

Notation	Semantics	A.U.T.O. representation
$\overline{A_i}$	A traffic participant with identifier no. i	Traffic_Participant(A), $(\exists identifier^{-1}.\{A\})(i)$
O	A spatial object	${ t Spatial_Object}(O)$
g_i	The geometry of A_i described as a polygon (tuple of points)	hasGeometry
$rac{g_i}{ heta_i}$	The yaw angle (°) of A_i	has_yaw
$ heta_i^{max}$	The assumed maximum yaw angle (°) of A_i	has_maximum_yaw
ω_i^{max}	The assumed maximum yaw rate ($^{\circ}$ /s) of A_i	has_maximum_yaw_rate
s_i	The speed (scalar, m/s) of A_i	has_speed
a_i	The acceleration (scalar, m/s ²) of A_i	has_acceleration

TABLE IX
AN OVERVIEW OF THE EMPLOYED TARGET VALUES FOR EACH
CRITICALITY PHENOMENON (CP).

CP ID	Concept	Target Value(s)	Unit
113	is_near	4	m
295	Heavy_Rain	10	mm/h
295	Extremely_Heavy_Rain	50	mm/h
294	Freezing_Air	0	°C
91	has_intersecting_path	$8 (\tau_1)$	S
91	has_intersecting_path	$3(\tau_2)$	S
150	relevant_area	1	S
103	has_acceleration	-4.61, -3.3	m/s^2
163	high_relative_speed	0.25	-

velocity prediction model (τ_2 in seconds).

$$\mathtt{CP_{91}} \equiv \mathtt{Dynamical_Object}^b \sqcap$$

 \exists has_intersecting_path.Dynamical_Object b

with

$$\begin{split} \text{has_intersecting_path}(A_1,A_2) &\coloneqq \exists p \in \mathbb{R}^2. \\ p \in \text{ray}(p_1,\theta_1) \cap \text{ray}(p_2,\theta_2) \wedge \\ \frac{\text{dist}(p_1,p)}{s_1} + \frac{\text{dist}(p_2,p)}{s_2} < \tau_1 \wedge \\ \left| \frac{\text{dist}(p_1,p)}{s_1} - \frac{\text{dist}(p_2,p)}{s_2} \right| < \tau_2 \end{split}$$

where $\tau_1 := 8s$ and $\tau_2 := 3s$.

g) Heavy Rain (CP 295): CP 295 is defined as a rain with a precipitation intensity of at least 10 mm/h.

$$\mathtt{CP}_\mathtt{295} \equiv \mathtt{Extremely_Heavy_Rain} \sqcup \mathtt{Heavy_Rain}$$

with rules modeled within the ontology as
$$\begin{split} \operatorname{Rain}(r) \ \wedge \ \operatorname{has_precipitation_intensity}(r,x) \ \wedge \ x \\ > 50 \to \operatorname{Extremely_Heavy_Rain}(r) \ \operatorname{and} \\ \operatorname{Rain}(r) \wedge \operatorname{has_precipitation_intensity}(r,x) \wedge x \geq 10 \wedge x \\ < 50 \to \operatorname{Heavy_Rain}(r). \end{split}$$

h) Freezing Temperatures (CP 294): We define CP 294 as an air individual that has a temperature of below 0 °C.

$$CP_{294} \equiv Freezing_Air$$

with ${\tt Air}(a) \land {\tt has_temperature}(a,t) \land t < 0 \rightarrow {\tt Freezing_Air}(a)$

i) Small Distance (CP 83): We identify any individual that has a small distance to some spatial object as CP 83.

$$\mathtt{CP_{150}} \equiv \exists \mathtt{object}_{\mathtt{CP_{150}}}.\mathtt{Spatial_Object}$$

with

$$\mathtt{object}_{\mathtt{CP}_{\mathtt{150}}}(A_1,A_2) \coloneqq$$
 $\mathtt{relevant_area}(A_1) \cap \mathtt{relevant_area}(A_2) \neq \emptyset$

The relevant area is defined as a set of points which can be realistically reached by the given dynamical object. Formally, it is defined as:

relevant_area
$$(A_i) := \{x \in \mathbb{R}^2 \mid \exists \omega \in [-\omega_i^{max}, \dots, \omega_i^{max}].$$

$$\exists t < t_H. \exists p \in \{p_i^{fl}, p_i^{fr}\}. pos_{\omega}(p, s_i, \theta_i, t) = x\}$$

where
$$pos_{\omega}(p_i, s_i, \theta_i, t) \coloneqq p_i + s_i \cdot t \cdot (\cos(\theta_i^t), \sin(\theta_i^t))$$
 and $\theta_i^t \coloneqq \begin{cases} (\theta_i + \operatorname{sgn}(\omega) \cdot \theta_i^{max} \cdot t - \frac{\theta_i^{max}^2}{2 \cdot \omega}) & \text{if } |\omega \cdot t| > \theta_i^{max} \\ (\theta_i + \frac{\omega \cdot t^2}{2}) & \text{else} \end{cases}$

A visualization of the relevant areas of two vehicle as well as their intersection – pictured red – is shown in Figure 11.

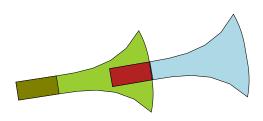


Fig. 11. Visualization of the relevant areas of two vehicles in a following scenario including their bounding boxes, which is then used to determine the presence of the criticality phenomenon Small Distance.

j) Strong Braking Maneuver (CP 103): Strong braking maneuvers are inferred based on the driven vehicle and therefore split up into two rules.

$$\label{eq:motorized_Road_Vehicle} {\tt Motorized_Road_Vehicle}^b(v) \wedge {\tt has_acceleration}^b(v,a) \\ \wedge a < -4.61 \to {\tt CP_{103}}(v)$$

$$\label{eq:bicycle} \begin{split} \operatorname{Bicycle}^b(v) \wedge \operatorname{has_acceleration}^b(v,a) \wedge a < -3.3 \\ &\to \operatorname{CP}_{103}(v) \end{split}$$

k) High Relative Speed (CP 163): We identify any individual that has a high relative speed in comparison to some object as CP 163.

$$CP_{163} \equiv \exists object_{CP_{163}}. \top$$

with

$$\begin{split} \text{high_relative_speed}(A_1, A_2) \coloneqq \\ \frac{||v_1 - v_2||_2}{\min(s_{max}^{rule}, s_{max}^{A_{1a}})} \geq 0.25 \end{split}$$

where s_{max}^{rule} is the maximum allowed speed and $s_{max}^{A_1}$ is the estimated maximum speed capability of A_1 . Assumptions on the maximum speeds are documented within the ontology.

l) Occlusion (CP 25): Occlusions are modeled as nary relations, allowing arbitrary many occluding objects to be stored. Therefore, the phenomenon itself is the reified occlusion relation.

$$\mathtt{CP}_{25} \equiv \mathtt{Is_Occlusion}$$

Our formal semantics of occlusion is concerned with a simplistic two-dimensional view and does not consider e.g. staggered heights or three dimensional shapes of the objects. The approach is visualized in Figure 12, depicting the occluded parts of spatial objects as orange segments and potentially occluding objects as blue ones. The observer is at the eastern arm, represented by a green dot.

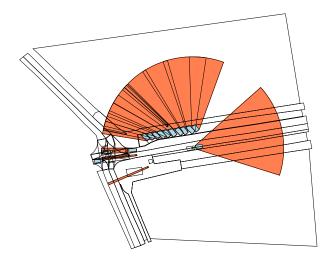


Fig. 12. Visualization of the criticality phenomenon occlusion on an inD scene. Occluded areas are marked in orange, occluding objects in blue, and the observer by a green dot.

We over approximate occlusion events by assuming a circu-

lar field of view with some visibility range r for an analyzed subject, i.e. fov $(A_i) := \{x \in \mathbb{R}^2 \mid ||c_i - x|| \le r\}$. c_i is the point where the sensing of A_i is assumed to be located, e.g. the driver's seat or a front camera. For simplicity, we define

$$c_i := \operatorname{centroid}(g_i) + (\cos(\theta_i), \sin(\theta_i)) \cdot \frac{||p_i^{bl} - p_i^{fl}||_2}{4}$$

For a given opaque entity of non-zero height with its polygon exterior described as $g = (p_1, \dots, p_n)$ and a subject A_i , we define the left- and rightmost points and relative angles from the viewpoint of c_i by:

- $\begin{array}{l} \bullet \ \ p_{g,i}^l \coloneqq \mathrm{argmin}_{p \in g} \theta_{rel}(c_i,p) \\ \bullet \ \ p_{g,i}^r \coloneqq \mathrm{argmax}_{p \in g} \theta_{rel}(c_i,p) \\ \bullet \ \ \theta_{g,i}^l \coloneqq \mathrm{min}_{p \in g} \theta_{rel}(c_i,p) \\ \bullet \ \ \theta_{g,i}^r \coloneqq \mathrm{max}_{p \in g} \theta_{rel}(c_i,p) \end{array}$

where $\theta_{rel}(c_i, p) := \arctan 2(p_{i,1} - c_{i,1}, p_{i,0} - c_{i,0})$. For the edge case that $c_{i,1} \in [\min_{p_i \in g} p_{i,1}, \max_{p_i \in g} p_{i,1}]$ and $\exists p \in g$ $g.\theta_{rel}(c_i, p) \in [270, 360)$ and $\exists p \in g.\theta_{rel}(c_i, p) \in [0, 90),$ we note that min and max need to be switched in the above definitions.

We define the circular segment that is spanned by the occluding object g onto the circular boundary of the field of view as

$$\begin{aligned} & \text{circular_segment}(c_i, r, \theta_{g,i}^l, \theta_{g,i}^r) \coloneqq \\ & \{r \cdot (\cos(\theta), \sin(\theta)) + c_i \mid \theta \in [\theta_{g,i}^l, \theta_{g,i}^r] \}. \end{aligned}$$

We then calculate the exterior of g's occluded area for the subject A_i 's viewpoint by

occluded
$$(A_i, g) := \text{polygon}(\text{circular_segment}(c_i, r, \theta_{g,i}^l, \theta_{g,i}^r))$$

 $(p_{g,i}^r, p_{g,i}^l)) \cup \text{polygon}(g),$

with \frown denoting tuple concatenation. For a geometry g_O of a spatial object O and the subject actor A_i , we denote the rate of occlusion of O through some geometries g_1, \ldots, g_n by 11

$$\frac{\delta(A_i, g_O, g_1, \dots, g_n) \coloneqq}{\operatorname{area}(g_O) \cap \bigcup_{j=1}^n \operatorname{area}(\operatorname{occluded}(A_i, g_j))}{\operatorname{area}(g_O \cap \operatorname{fov}(A_i))}.$$

Finally, if for some Observer(A) and $Spatial_Object(O)$ it holds that there exist $\{O_1,\ldots,O_n\}\sqsubseteq ({\tt Spatial_Object}\,\sqcap\,$ $\neg \{A, O\}$) with

$$\delta(A,O,O_1,\dots,O_n)=d>0\land$$

$$\bigwedge_{k=1}^n\exists h\in (\exists \mathtt{has_height}^{-1}.\{O_k\}).h>0$$

then it holds that there exists an individual N with a membership assertion Is Occlusion(N) with

- is_occluded_for(N, A),
- is_occluded_by $(N, O_1), \ldots$, is_occluded_by (N, O_n) ,
- is_occluded(N, O),
- has occlusion rate(N,d).

¹¹Note that this is not perfectly accurate, as a projection of the visible twodimensional geometry on one dimension has to be made. For our case, this approximation suffices.

m) Occluded Pedestrian (CP 160): Based on this formalization, an occluded pedestrian is defined as an occlusion that occludes some pedestrian.

 $\mathtt{CP_{160}} \equiv \mathtt{Is_Occlusion} \sqcap \exists \mathtt{is_occluded.Pedestrian}$

n) Occluded Traffic Infrastructure (CP 265): Similarly, we define an occluded traffic infrastructure.

$$\label{eq:cp265} \begin{split} \text{CP}_{265} & \equiv \text{Is_Occlusion} \\ \exists \text{is_occluded.Traffic_Infrastrcture} \end{split}$$

A traffic infrastructure is defined as any entity on Layer 1 of the previously introduced 6-Layer Model.

- o) Illegitimate Use of Pedestrian Crossing (CP 69): The formalizing rule is detailedly presented in subsection VI-A.
- p) Misconduct (CP 143): We based CP 143 on the already introduced CP 69 as well as the aspectual formalization of not turning on the vehicle lights in night scenarios. Note that this is a vast under approximation by means of an enumeration of concrete cases of misconduct.

 $ext{CP}_{143} \sqsupseteq \left(ext{Off_Light_Vehicle} \sqcap \right. \\ \exists ext{in_traffic_model}^b. ext{Night_Scenario} \right) \sqcup ext{CP}_{69}$

$$\label{eq:formula} \begin{split} & \texttt{Off_Light_Vehicle} \equiv \texttt{Vehicle} \sqcap \\ & \texttt{\#consists_of}(\texttt{Headlight} \sqcap \texttt{Active_Lamp}) \end{split}$$

and

with

REFERENCES

- E. D. Dickmanns, R. Behringer, D. Dickmanns, T. Hildebrandt, M. Maurer, F. Thomanek, and J. Schiehlen, "The seeing passenger car' VaMoRs-P'," in *Proceedings of the Intelligent Vehicles' 94 Symposium*, pp. 68–73, IEEE, 1994.
- [2] T. SAE, "Taxonomy and definitions for terms related to driving automation systems for on-road motor vehicles," *J3016, SAE International Standard*, 2021.
- [3] C. Neurohr, L. Westhofen, M. Butz, M. H. Bollmann, U. Eberle, and R. Galbas, "Criticality analysis for the verification and validation of automated vehicles," *IEEE Access*, vol. 9, pp. 18016–18041, 2021.
- [4] L. Westhofen, C. Neurohr, T. Koopmann, M. Butz, B. Schütt, F. Utesch, B. Kramer, C. Gutenkunst, and E. Böde, "Criticality metrics for automated driving: A review and suitability analysis of the state of the art," arXiv preprint arXiv:2108.02403, 2021.
- [5] R. Baier, Richtlinien für die Anlage von Stadtstraβen: RASt 06. FGSV Verlag, 2007.
- [6] M. Katsumi and M. Fox, "Ontologies for transportation research: A survey," *Transportation Research Part C: Emerging Technologies*, vol. 89, pp. 53–82, 2018.
- [7] S. Ulbrich, T. Menzel, A. Reschka, F. Schuldt, and M. Maurer, "Defining and Substantiating the Terms Scene, Situation, and Scenario for Automated Driving," in 2015 IEEE 18th International Conference on Intelligent Transportation Systems, vol. 2015-Octob, pp. 982–988, IEEE, Sept. 2015.
- [8] M. Scholtes, L. Westhofen, L. R. Turner, K. Lotto, M. Schuldes, H. Weber, N. Wagener, C. Neurohr, M. H. Bollmann, F. Körtke, et al., "6-layer model for a structured description and categorization of urban traffic and environment," *IEEE Access*, vol. 9, pp. 59131–59147, 2021.
- [9] K. Czarnecki, "Operational World Model Ontology for Automated Driving Systems - Part 1: Road Structure," tech. rep., 2018. Issue: July.
- [10] K. Czarnecki, "Operational World Model Ontology for Automated Driving Systems - Part 2: Road Users, Animals, Other Obstacles, and Environmental Conditions," tech. rep., 2018. Issue: July.

- [11] "OpenSCENARIO 2.0.0," Public Release Candidate, Association for Standardisation of Automation and Measuring Systems, Hoehenkirchen, Germany, Dec. 2021.
- [12] "OpenDRIVE 1.7.0," Standard, Association for Standardisation of Automation and Measuring Systems, Hoehenkirchen, Germany, Dec. 2021.
- [13] "OpenLABEL 1.0.0," Standard, Association for Standardisation of Automation and Measuring Systems, Hoehenkirchen, Germany, Nov. 2021.
- [14] "OpenODD 1.0.0," Standard, Association for Standardisation of Automation and Measuring Systems, Hoehenkirchen, Germany, Oct. 2021.
- [15] "Operational design domain taxonomy for an automated driving system," Publicly Available Specification 1883, British Standards Institution, London, United Kingdom, Aug. 2020.
- [16] B. Hummel, Description Logic for Scene Understanding at the Example of Urban Road Intersections. PhD thesis, 2009.
- [17] I. Urbieta, M. Nieto, M. García, and O. Otaegui, "Design and implementation of an ontology for semantic labeling and testing: Automotive global ontology (ago)," *Applied Sciences*, vol. 11, no. 17, p. 7782, 2021.
- [18] E. De Gelder, J.-P. Paardekooper, A. K. Saberi, H. Elrofai, O. op den Camp, S. Kraines, J. Ploeg, and B. De Schutter, "Towards an ontology for scenario definition for the assessment of automated vehicles: An object-oriented framework," *IEEE Transactions on Intelligent Vehicles*, 2022
- [19] L. Zhao, R. Ichise, S. Mita, and Y. Sasaki, "Core ontologies for safe autonomous driving," CEUR Workshop Proceedings, vol. 1486, pp. 2–5, 2015
- [20] L. Zhao, R. Ichise, S. Mita, and Y. Sasaki, "Ontologies for Advanced Driver Assistance Systems," *The 35th Semantic Web & Ontology Work-shop (SWO)*, pp. 1–6, 2015.
- [21] "OpenODD 1.0.0," Proposed Standard (Public Review), Association for Standardisation of Automation and Measuring Systems, Hoehenkirchen, Germany, Dec. 2021.
- [22] B. Neumann and R. Möller, "On scene interpretation with description logics," in *Cognitive Vision Systems*, pp. 247–275, Springer, 2006.
- [23] S. Russell and P. Norvig, "Artificial intelligence: a modern approach," 2002.
- [24] A. G. Cohn, B. Bennett, J. Gooday, and N. M. Gotts, "Qualitative spatial representation and reasoning with the region connection calculus," *GeoInformatica*, vol. 1, no. 3, pp. 275–316, 1997.
- [25] J. F. Allen, "An interval-based representation of temporal knowledge.," in *IJCAI*, vol. 81, pp. 221–226, Citeseer, 1981.
- [26] M. Boudra, M. D. Hina, A. Ramdane-Cherif, and C. Tadj, "Architecture and Ontological Modelling for Assisted Driving and Interaction," ACCENTS, 2015.
- [27] A. Armand, D. Filliat, and J. Ibañez-Guzman, "Ontology-Based Context Awareness for Driving Assistance Systems," in *IEEE Intelligent Vehicles Symposium*, (Dearborn, United States), pp. 1–6, 2014.
- [28] L. Zhao, R. Ichise, S. Mita, and Y. Sasaki, "An Ontology-Based Intelligent Speed Adaptation System for Autonomous Cars," in *Lecture Notes in Computer Science (including subseries Lecture Notes in Artificial Intelligence and Lecture Notes in Bioinformatics)*, pp. 397–413, 2015. ISSN: 16113349.
- [29] M. Hülsen, J. M. Zöllner, and C. Weiss, "Traffic intersection situation description ontology for advanced driver assistance," in *IEEE Intelligent Vehicles Symposium, Proceedings*, pp. 993–999, 2011.
- [30] I. Jatzkowski, T. Menzel, A. Bock, and M. Maurer, "A knowledge-based approach for the automatic construction of skill graphs for online monitoring," in 2021 IEEE Intelligent Vehicles Symposium (IV), pp. 142–149, IEEE, 2021.
- [31] G. Bagschik, T. Menzel, and M. Maurer, "Ontology based Scene Creation for the Development of Automated Vehicles," in 2018 IEEE Intelligent Vehicles Symposium (IV), vol. 2018-June, pp. 1813–1820, IEEE, June 2018.
- [32] T. Menzel, G. Bagschik, L. Isensee, A. Schomburg, and M. Maurer, "From functional to logical scenarios: Detailing a keyword-based scenario description for execution in a simulation environment," in 2019 IEEE Intelligent Vehicles Symposium (IV), pp. 2383–2390, IEEE, 2019.
- [33] E. de Gelder and O. O. d. Camp, "Tagging real-world scenarios for the assessment of autonomous vehicles," arXiv preprint arXiv:2012.01081, 2020.
- [34] M. A. Mohammad, I. Kaloskampis, Y. Hicks, and R. Setchi, "Ontology-based Framework for Risk Assessment in Road Scenes Using Videos," *Procedia Computer Science*, vol. 60, no. 1, pp. 1532–1541, 2015. Publisher: Elsevier B.V.
- [35] A. Poddey, T. Brade, J. E. Stellet, and W. Branz, "On the validation of complex systems operating in open contexts," arXiv preprint arXiv:1902.10517, 2019.

- [36] "ISO/DIS 21448: Road vehicles Safety of the intended functionality," Standard, ISO, Geneva, Switzerland, Dec. 2021.
- [37] "ISO 26262:2018: Road vehicles Functional safety," Standard, ISO, Geneva, Switzerland, Dec. 2018.
- [38] F. Baader, D. Calvanese, D. McGuinness, P. Patel-Schneider, D. Nardi, et al., The description logic handbook: Theory, implementation and applications. Cambridge university press, 2003.
- [39] M. Krötzsch, Description logic rules, vol. 8. IOS Press, 2010.
- [40] B. N. Grosof, I. Horrocks, R. Volz, and S. Decker, "Description logic programs: Combining logic programs with description logic," in Proceedings of the 12th international conference on World Wide Web, pp. 48–57, 2003.
- [41] Y. Kalfoglou and M. Schorlemmer, "Ontology mapping: the state of the art," *The knowledge engineering review*, vol. 18, no. 1, pp. 1–31, 2003.
- [42] P. Hitzler, M. Krötzsch, B. Parsia, P. F. Patel-Schneider, S. Rudolph, et al., "Owl 2 web ontology language primer (second edition)," W3C recommendation, p. 65, 2012.
- [43] F. Hogenboom, B. Borgman, F. Frasincar, and U. Kaymak, "Spatial knowledge representation on the semantic web," in 2010 IEEE Fourth International Conference on Semantic Computing, pp. 252–259, IEEE, 2010.
- [44] W. Damm, S. Kemper, E. Möhlmann, T. Peikenkamp, and A. Rakow, "Using traffic sequence charts for the development of havs," in *ERTS* 2018, 2018.
- [45] H. N. Beck, N. F. Salem, V. Haber, M. Rauschenbach, and J. Reich, "Phaenomen-signal-modell: Formalismus, graph und anwendung," arXiv preprint arXiv:2108.00252, 2021.
- [46] J.-B. Lamy, "Owlready: Ontology-oriented programming in python with automatic classification and high level constructs for biomedical ontologies," *Artificial intelligence in medicine*, vol. 80, pp. 11–28, 2017.
- [47] M. Scholtes, M. Schuldes, H. Weber, N. Wagener, M. Hoss, and L. Eckstein, "Omegaformat: A comprehensive format of traffic recordings for scenario extraction," in FAS-Workshop 2022, 2022.
- [48] M. Weiser, "Program slicing," IEEE Transactions on software engineering, no. 4, pp. 352–357, 1984.
- [49] J. Bock, R. Krajewski, T. Moers, S. Runde, L. Vater, and L. Eckstein, "The ind dataset: A drone dataset of naturalistic road user trajectories at german intersections," in 2020 IEEE Intelligent Vehicles Symposium (IV), pp. 1929–1934, IEEE, 2019.
- [50] P. Schneider, M. Butz, C. Heinzemann, J. Oehlerking, and M. Woehrle, "Towards threat metric evaluation in complex urban scenarios," in 2021 IEEE International Intelligent Transportation Systems Conference (ITSC), pp. 1192–1198, IEEE, 2021.
- [51] A. B. Hill, "The environment and disease: association or causation?," 1965.
- [52] C. Lutz and M. Miličić, "A tableau algorithm for description logics with concrete domains and general tboxes," *Journal of Automated Reasoning*, vol. 38, no. 1, pp. 227–259, 2007.
- [53] Y. Katz and B. C. Grau, "Representing qualitative spatial information in owl dl," 2005.
- [54] M. Stocker and E. Sirin, "Pelletspatial: A hybrid rcc-8 and rdf/owl reasoning and query engine.," in OWLED, vol. 529, Citeseer, 2009.

Lukas Westhofen received the degrees of B.Sc. and M.Sc. (with honors) in computer science by the RWTH Aachen University in 2015 and 2019, specializing on the topics of probabilistic programs and software verification. He currently works at the German Aerospace Center (DLR e.V.) Institute of Systems Engineering for Future Mobility, where his research focuses on developing methods to establish confidence in the safety of automated vehicles. More specifically, his interests include the formalization of knowledge as well as its exploitation for safeguarding automated driving functions.

Christian Neurohr received the B.Sc. and M.Sc. degrees in mathematics in 2011 and 2013 respectively, both from Technische Universität Kaiserslautern, Germany and the Ph.D. degree (Dr. rer. nat.) from Carl von Ossietzky Universität Oldenburg, Germany in 2018. After a short period as a visiting researcher with the MAGMA group at the University of Sydney, he started his occupation as a postdoctoral researcher at the German Aerospace Center (DLR e.V.) Institute of Systems Engineering for Future Mobility where he is working in the area of scenario-based verification and validation of automated vehicles. Specifically, he is the scientific coordinator of the sub-project 'Criticality Analysis' within the project VVMethods.

Martin Butz received the Ph.D. degree (Dr. rer. nat) in mathematics from the University of Regensburg in 2012. Since then he is working as a research engineer in the field of formal methods and software architecture at corporate research of Robert Bosch GmbH in Renningen, Germany. The main focus of his current research is verification and validation of autonomous driving functions, in particular, the application of formal modeling techniques for open context problems.

Maike Scholtes received the B.Sc. and M.Sc. degrees in computational engineering science from RWTH Aachen University, Germany, in 2015 and 2017, respectively, and the Ph.D. degree from the Institute for Automotive Engineering (ika), RWTH Aachen University. During semesters abroad she, inter alia, studied at the University of California, San Diego. After working one year in the area of driving simulation at fka SV Inc. in the Silicon Valley, she started her Ph.D. degree. She works on the assessment of automated driving and ADAS with a focus on machine perception. She received the Dean's List Award for her M.Sc. degree.

Michael Schuldes received the B.Sc. and M.Sc. degrees in electrical engineering from RWTH Aachen University, Germany, in 2016 and 2019, respectively. He is currently a Research Assistant with the Institute for Automotive Engineering, RWTH Aachen University. His research interests include assessment of autonomous driving functions with a focus on data-driven scenario-based approaches.