Meta-RangeSeg: LiDAR Sequence Semantic Segmentation Using Multiple Feature Aggregation

Song Wang¹, Jianke Zhu¹, Senior Member, IEEE, and Ruixiang Zhang²

Abstract-LiDAR sensor is essential to the perception system in autonomous vehicles and intelligent robots. To fulfill the realtime requirements in real-world applications, it is necessary to efficiently segment the LiDAR scans. Most of previous approaches directly project 3D point cloud onto the 2D spherical range image so that they can make use of the efficient 2D convolutional operations for image segmentation. Although having achieved the encouraging results, the neighborhood information is not wellpreserved in the spherical projection. Moreover, the temporal information is not taken into consideration in the single scan segmentation task. To tackle these problems, we propose a novel approach to semantic segmentation for LiDAR sequences named Meta-RangeSeg, where a new range residual image representation is introduced to capture the spatial-temporal information. Specifically, Meta-Kernel is employed to extract the meta features, which reduces the inconsistency between the 2D range image coordinates input and 3D Cartesian coordinates output. An efficient U-Net backbone is used to obtain the multiscale features. Furthermore, Feature Aggregation Module (FAM) strengthens the role of range channel and aggregates features at different levels. We have conducted extensive experiments for performance evaluation on SemanticKITTI and Semantic-POSS. The promising results show that our proposed Meta-RangeSeg method is more efficient and effective than the existing approaches. Our full implementation is publicly available at https://github.com/songw-zju/Meta-RangeSeg.

Index Terms—3D semantic segmentation, LiDAR perception, autonomous vehicle

I. INTRODUCTION

L IDAR can accurately measure the range by taking advantage of its active sensor, which plays an increasingly important role in the perception system of modern autonomous vehicles and robotics. Due to the characteristics of disorder and irregularity in point cloud, it is challenging to perform scene understanding on LiDAR sequences.

LiDAR semantic segmentation aims to estimate the labels for each point, which is the key to understand the surroundings for the perception system. During past decade, extensive research efforts have been devoted to this task. Point-based methods [1]–[3] directly extract features from the raw output of LiDAR sensor. However, point convolution is usually computational intensive. To address this issue, projectionbased methods [4]–[6] and voxel-based approaches [7]–[9] convert the irregular raw point cloud data into regular grid

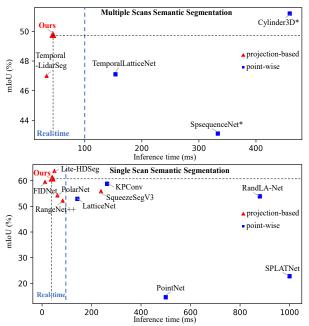


Fig. 1. Accuracy vs. inference time. * denotes the results reproduced from the original implementation. Our presented Meta-RangeSeg method obtains the promising results on both multiple scans and single scan semantic segmentation in SemanticKITTI benchmark [13] and runs at real-time.

representations so that the conventional convolutional layer for image can be employed. Nevertheless, they fail to preserve the original neighborhood relationship. In practice, the hybrid methods [10]–[12] fuse two or more of the above feature representations, which can obtain better results. Unfortunately, this incurs the extra computational load.

Generally, scene analysis for autonomous driving is conducted within a sequence of LiDAR scans. Most of previous approaches only take into account of single frame, where the important temporal information is usually ignored. Moreover, some methods [9], [14], [15] aim to deal with multiple scans simultaneously. This may lead to information redundancy and slow inference speed, as shown in Fig. 1.

To tackle the above challenges, we propose a novel approach to semantic segmentation on LiDAR sequences named Meta-RangeSeg. To this end, a new range residual image representation is introduced to capture the spatial-temporal information. In contrast to the direct fusion methods, our proposed range residual image efficiently represents multi-frame point cloud information, which can improve the accuracy and the speed of training and inference under the limited computing resources. Since the range residual image obtained from spherical projection may not effectively capture the local geometric structures, we take advantage of the Meta-Kernel operator [16] to extract

¹Song Wang and Jianke Zhu are with the College of Computer Science, Zhejiang University, Hangzhou 310027, China, and also with the Alibaba-Zhejiang University Joint Research Institute of Frontier Technologies, Hangzhou, China. Jianke Zhu is the corresponding author. (email: songw@zju.edu.cn; jkzhu@zju.edu.cn).

²Ruixiang Zhang is with Hikvision Research Institute, Hangzhou 310051, China. (email: zrxisgood@gmail.com).

the meta features by dynamically learning the weights from the relative Cartesian coordinates and range values. Thus, it reduces the inconsistency between the 2D range image coordinates input and Cartesian coordinates output. Moreover, an efficient U-Net backbone [17] is used to obtain the multiscale features. Feature Aggregation Module (FAM) aggregates the meta features and multi-scale features with range guided information. We have conducted extensive experiments for performance evaluation on SemanticKITTI [13] and SemanticPOSS [18] datasets. The promising results show that our proposed method is more efficient and effective than the existing approaches.

In summary, the main contributions of this paper are: 1) a novel framework for semantic segmentation on LiDAR sequences by taking advantage of range residual image, which is able to capture the spatial-temporal information efficiently; 2) an effective Meta-Kernel based feature extraction method for LiDAR semantic segmentation; 3) a Feature Aggregation Module (FAM) to aggregate features at various scales and levels for range-based object segmentation; 4) experiments on SemanticKITTI and SemanticPOSS benchmark show that our proposed approach is promising.

II. RELATED WORK

With the prevalence of autonomous driving, a surge of research efforts have been spent on semantic scene understanding [13], [18], [19]. In this work, we focus on the task of semantic segmentation using LiDAR scans [13], [18]. Generally, most of existing studies on LiDAR semantic segmentation can be categorized into four groups according to the different feature representations, including point, projectionbased image, voxel and hybird.

Point-based methods directly extract features from the raw point cloud data, which are able to preserve the 3D spatial structure information. Due to irregularity of point cloud data, it is challenging to design the efficient neural network layer for it. Qi et al. [1] extract the deep features on point cloud by the shared Multi-Layer Perceptrons (MLP) for classification and segmentation. The subsequent series of works [2], [20] try to address the limitation in extracting local features, which obtain the encouraging results on the indoor semantic segmentation. The main showstopper for these approaches is their high computational cost and memory consumption, which hinders them from the large-scale outdoor driving scenarios. One remedy is to reduce their time complexity and information loss by randomly sampling and local feature aggregation [3]. Despite of its efficiency on the large scenes, there is noticeable performance drop due to sub-sampling.

Voxel representation is able to make use of the 3D convolution neural network that can effectively solve the irregularity problem of point cloud. The regular 3D dense convolution for semantic segmentation requires the huge memory and heavy computational power for the fine resolution, which limit their capability of processing the large scale outdoor LiDAR scans. To this end, the sparse convolution [7], [8] is employed to reduce the computational cost. Zhu *et al.* [9] propose a cylindrical voxel division method with asymmetric convolution based on LiDAR point cloud distribution. By projecting 3D point cloud onto 2D space, range image is a promising representation, which can take advantage of a large amount of advanced layers for image feature extraction with fast training and inference. To account for the mechanism of LiDAR scanning, most of existing LiDAR semantic segmentation approaches [5], [6], [21], [22] make use of spherical projection to obtain range images. Besides range view (RV), Zhang *et al.* [23] and Wen *et al.* [24] employ a bird's-eye view (BEV) for semantic segmentation. Some studies [25], [26] combine these two projection methods in order to achieve more accurate segmentation results. However, this will lead to the extra memory consumption and computational overhead. Moreover, directly fusing two different projections ignores the underlying geometric structure of LiDAR scan.

The hybrid approaches intend to fuse the different feature representations for better LiDAR semantic segmentation. Zhang *et al.* [10] propose a point-voxel feature aggregation module that aggregates features among neighborhood voxels and produces point-wise prediction. Thereby, it is able to avoid the time-consuming neighborhood search while achieving the encouraging results on outdoor LiDAR data. Tang *et al.* [11] present an efficient point-voxel fusion pipeline. Voxels provide the coarse-grained local features, and points preserve the finegrained geometric features through a simple MLP. Xu *et al.* [12] fuse three different feature representations, including point, range image and voxel, which achieve the promising fusion results by interacting features at various stages. Besides, Zhuang *et al.* [27] try to fuse the multiple modalities like image and point cloud.

Most of existing approaches perform the LiDAR semantic segmentation on single scan, where the temporal information is usually neglected. There are only few methods focusing on the multiple scans task. Shi et al. [15] employ a voxel-based 3D sparse convolutional network to fuse local information from the previous and current frames through local interpolation, which only make use of the two consecutive scans. Duerr et al. [28] propose a novel recurrent segmentation framework using range images, which recursively aggregate the features of previous scans in order to exploit the short term temporal dependencies. Schütt et al. [29] extend the original LatticeNet [30] with a novel abstract flow module for temporal semantic segmentation. In [9], accumulating point clouds in 3D space is adopted for multiple scans segmentation, whose memory consumption and computational time increase linearly with the total number of scans per input model. In this paper, we introduce an efficient range residual image representation, where the effective features can be extracted by Meta-Kernel and U-Net backbone.

III. META-RANGESEG FOR LIDAR SEMANTIC SEGMENTATION

In this section, we present an efficient neural network Meta-RangeSeg for LiDAR semantic segmentation on multiple scans.

A. Overview

In this paper, we aim to predict the semantic labels from the consecutive LiDAR sequences. Unlike the conventional

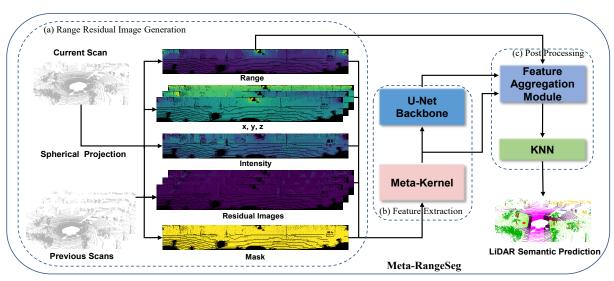


Fig. 2. Our proposed Meta-RangeSeg framework. (a) Calculate range residual image with nine channels capturing spatial and motion information of raw data. (b) Extract meta features by Meta-Kernel and obtain multi-scale features via U-Net backbone. (c) Aggregate features and get semantic labels in 3D space.

approaches transforming the sequential point cloud into global coordinates [9], [15] in 3D space, we suggest a novel approach named Meta-RangeSeg to efficiently process multiple scans in range view for the subsequent feature extraction.

As shown in Fig. 2, our proposed network takes advantage of the range residual image with nine channels built from the current scan and previous ones. Then, the meta features are extracted by a Meta-Kernel block, and the multi-scale features are obtained via a U-Net network. Finally, we get the semantic labels for raw data by post-processing the aggregated features. In the following, we will give the detailed description of range residual image and our network architecture.

B. Range Residual Image

The traditional range image is a multi-channel pseudo image obtained by spherical projection of the LiDAR point cloud. Each channel represents range (r), x, y, z and remission (e) sequentially. Range image representation has the advantage of using the effective 2D operations for fast training and inference. To this end, we map the scattered LiDAR points into their corresponding 2D spherical coordinates through a mapping function $\mathbb{R}^3 \to \mathbb{R}^2$ as below:

$$\begin{pmatrix} u \\ v \end{pmatrix} = \begin{pmatrix} \frac{1}{2} \left[1 - \arctan(y, x) \pi^{-1} \right] W \\ \left[1 - \left(\arcsin(z r^{-1}) + f_{up} \right) f^{-1} \right] H \end{pmatrix}, \quad (1)$$

where (H, W) are the height and width of the range image, and $r = \sqrt{x^2 + y^2 + z^2}$ is the range value of the point in 3D space. (u, v) are the image coordinates under range view. $f = f_{up} + f_{down}$ is the vertical field-of-view of the LiDAR.

Motivated by the residual image feature for segmenting moving objects in video analysis [31], [32], we introduce it into the task of semantic segmentation on LiDAR sequences to capture the temporal information. Based on the range images from current scan and previous frames using spherical projection, the input of our proposed neural network is made of range images and their residuals, as illustrated in Fig. 2. Specifically, it is a range residual image with the size of $9 \times H \times W$, where each pixel (u, v) contains a vector $(r, x, y, z, e, d_1, d_2, d_3, m)$. The mask *m* indicates whether the pixel position is a projected point or not. $d_k(k = 1, 2, 3..)$ is from the residual image that calculates the range differences between the previous k^{th} scan and the current one. We use the last three LiDAR scans in our implementation.

To effectively fuse different scans, residual image is calculated in the following operations. We firstly transform the point clouds of previous frames into the coordinate of current frame. Then the transformed point clouds are projected into the range view with Eq. (1). Finally, the residual value d_k for each pixel is obtained by calculating the absolute differences between the ranges of current scan and the transformed one with normalization as

$$d_k = \frac{|r - r_k|}{r},\tag{2}$$

where r is the range value in current scan, and r_k is the corresponding one from the transformed point cloud projected at the same image coordinate.

C. Feature Extraction

To facilitate the effective LiDAR semantic segmentation, we design a feature extraction module that consists of a Meta-Kernel block and a U-Net backbone, as shown in Fig. 2.

In our empirical study, the conventional convolution operations do not perform well on the range residual image. To address this issue, we take advantage of the Meta-Kernel block to extract the meta features by dynamically learning the weights from the relative Cartesian coordinates and range values. As in [16], the Meta-Kernel is designed to effectively locate objects in LiDAR scans by exploiting the geometric information from the Cartesian coordinates. In this paper, we employ it to capture the spatial and temporal information for semantic segmentation.

In order to achieve a larger receptive field on the range residual image for Meta-Kernel, we enlarge the size of sliding window into 5×5 . Therefore, we can get the relative Cartesian coordinates of 25 neighbors $\mathbf{p}_i(x_i, y_i, z_i)$ for

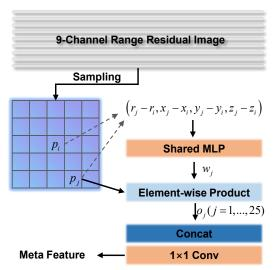


Fig. 3. Illustration of Meta-Kernel. We sample the range residual image using a 5×5 sliding window, and learn weights dynamically from the relative Cartesian coordinates and range value to extract meta features.

the center $\mathbf{p}_i(x_i, y_i, z_i)$: $(x_j - x_i, y_j - y_i, z_j - z_i)$. More importantly, the range difference is added to enhance the perception of spatial information. Furthermore, a shared MLP is employed to generate 25 weight vectors from the input $(r_j - r_i, x_j - x_i, y_j - y_i, z_j - z_i)$. We multiply the learned weight vectors \mathbf{w}_j element-wisely with the channel information $(r_j, x_j, y_j, z_j, e_j, d_{1,j}, d_{2,j}, d_{3,j}, m_j)$ at its corresponding position within the sliding window. Finally, a 1×1 convolution is used to obtain the meta features, which aggregates the information from different channels and different sampling locations. From the above all, the whole process of Meta-Kernel block is summarized into Fig. 3.

We obtain the multi-scale features through the U-Net backbone that is an encoder-decoder architecture commonly used in semantic segmentation [6], [17]. Specifically, we firstly employ four down-sampling layers to extract the features of different scales from meta features, and then restore the original resolution through four up-sampling layers. Moreover, skip connection is adopted to assist in reconstructing highresolution semantic information.

D. Post Processing

Once the meta and multi-scale features are obtained, we perform feature aggregation to predict the labels from range perspective. To this end, the Feature Aggregation Module is designed to make use of range information for object segmentation in the different ranges by aggregating features at various scales and levels, as shown in Fig. 4.

As the x, y and z information has been encoded in the horizontal and vertical coordinates under range view, the range channel is the most important one in range residual image. Thus, they are extracted separately. It is further fed into the context module [6] to capture the global features with more detailed range context. Then, we fuse the range features with multi-scale features through an attention fusion layer. To this extent, the range-guided features are able to aggregate the range context information and semantic features. Furthermore, the meta features are reused through skip connections. We

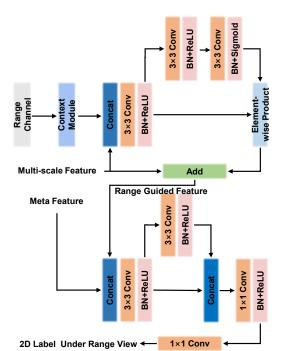


Fig. 4. Illustration of Feature Aggregation Module (FAM). We firstly extract the features of the range channel separately, and then fuse the multi-scale and the range features to obtain the range-guided features. Finally, the meta and range-guided features are aggregated via skip connection, and the 2D label under range view is obtained through 1×1 convolution layer.

concatenate the meta features with the range-guided features. Afterwards, the final features are fused through the convolution and residual connection. Thus, we can obtain the 2D semantic labels under the range view via a 1×1 convolution layer.

To estimate the labels in 3D space from 2D predictions in range view, we employ k-Nearest Neighborhood in the postprocessing stage. During the spherical projection, there may be multiple points projected into the same grid. We sort the points according to their ranges, and the characteristics of the closer points within the range shall prevail. When recovering 3D information from 2D range residual image, we need to supplement the features of those missing points. In k-NN, the label of each point is jointly determined by its k closest points. Instead of using Euclidean distance, range is employed as the similarity measure so that we can efficiently process data using the sliding windows in 2D space. As described in [5], the knearest points within a window can represent the distribution in 3D space very well. In our implementation, we set k = 5with a 7×7 sliding window.

E. Loss Function

To facilitate the effective semantic segmentation, we train the proposed neural network by the loss function \mathcal{L} with three different terms as follows:

$$\mathcal{L} = w_1 \mathcal{L}_{wce} + w_2 \mathcal{L}_{ls} + w_3 \mathcal{L}_{bd}, \tag{3}$$

where \mathcal{L}_{wce} is the weighted cross-entropy loss, and \mathcal{L}_{ls} is the Lovász loss. \mathcal{L}_{bd} is the Boundary loss. w_1 , w_2 and w_3 are the weights with respect to each term. In our implementation, we set $w_1 = 1$, $w_2 = 1.5$ and $w_3 = 1$, empirically.

To account for the multi-class segmentation problem, the weighted cross-entropy loss \mathcal{L}_{wce} [33] is employed to maxi-

mize the prediction accuracy for point labels, which is able to balance the distributions among different classes. It weights the cross-entropy loss of every class with the corresponding frequency f_i as

$$\mathcal{L}_{wce}(y, \hat{y}) = -\sum_{i} \frac{1}{\sqrt{f_i}} p(y_i) \log\left(p\left(\hat{y}_i\right)\right), \qquad (4)$$

where y_i represents the ground truth, and \hat{y}_i is prediction.

The Lovász loss \mathcal{L}_{ls} [34] is used to maximize the intersection-over-union (IoU) score that is commonly used to in performance evaluation on semantic segmentation. Since IoU is discrete and indifferentiable, it needs to be optimized using a derivable surrogate function. We define a vector of pixel errors $\mathbf{m}(c)$ of each pixel i on class c with its predicted probability $f_i(c) \in [0, 1]$ and ground truth label $y_i(c) \in \{-1, 1\}$:

$$m_i(c) = \begin{cases} 1 - f_i(c) & \text{if } c = y_i(c), \\ f_i(c) & \text{otherwise} \end{cases}$$
(5)

We use the Lovász extension [34] for the vector of errors $\mathbf{m}(c)$ to construct the loss $\overline{\Delta_{J_c}}$ surrogate to Δ_{J_c} . Then, \mathcal{L}_{ls} can be formulated as below:

$$\mathcal{L}_{ls} = \frac{1}{|C|} \sum_{c \in C} \overline{\Delta_{J_c}}(\mathbf{m}(c)), \tag{6}$$

where |C| denotes the total number of classes.

As suggested in [35], the pixel-level loss function like crossentropy may not effectively handle the complex boundaries between different classes in remote sensing images that have a wide range and low contrast. To emphasize the boundaries between different objects, we adopt the boundary loss function \mathcal{L}_{bd} [35] for LiDAR semantic segmentation. Given the extracted boundary image y^b for ground truth y and \hat{y}^b for the predicted result \hat{y} in the range view, \mathcal{L}_{bd} is defined as below:

$$\mathcal{L}_{bd}(y,\hat{y}) = 1 - \frac{2P_b^c R_b^c}{P_b^c + R_b^c},$$
(7)

where P_b^c and R_b^c define the precision and recall of predicted boundary image \hat{y}^b to real one y^b for class c. The boundary image is computed as follows:

$$y^{b} = pool (1 - y, \theta_{0}) - (1 - y)$$

$$\hat{y}^{b} = pool (1 - \hat{y}, \theta_{0}) - (1 - \hat{y})$$
(8)

where $pool(\cdot, \cdot)$ employs a pixel-wise max-pooling. It operates on the inverted ground truth binary map or predictions with a sliding window of size $\theta_0 = 3$.

IV. EXPERIMENT

In this section, we give the details of our experiments and show the results on LiDAR semantic segmentation. Moreover, we compare our proposed approach against the state-of-the-art methods and discuss the results on different settings.

A. Datasets

The SemanticKITTI dataset [13] is a large-scale outdoor scene LiDAR dataset, which provides the complete pointwise labels for all 22 sequences in KITTI Odometry Benchmark [36]. Sequence 00 to 10 are treated as the training sets, and Sequence 11 to 21 are used as test sets. There are 23,201 and 20,351 complete 3D scans for training and testing, respectively. We follow the setting in [13], and keep Sequence 08 as the validation set. To evaluate the effectiveness of our proposed approach, we submit the output to the online evaluation website to obtain the results on the testing set without the extra tricks like test time augmentation, fine-tuning on the validation set, or the pre-trained models.

The SemanticPOSS dataset [18] is also collected by the LiDAR scanner in outdoor scene, which is more sparse comparing to SemanticKITTI. It contains 2,988 LiDAR scans captured at the campus with large quantity of dynamic instances. SemanticPOSS is divided into six parts with the same size. As in [18], we employ the part 3 for evaluation.

B. Evaluation Metric

To facilitate the fair comparison, we evaluate the performance of different methods with respect to the mean intersection over union metric (mIoU) [13], which is defined as below:

$$mIoU = \frac{1}{n} \sum_{c=1}^{n} \frac{TP_c}{TP_c + FP_c + FN_c}.$$
 (9)

For class c, TP_c represents the true positives, and FP_c denotes false positives. FN_c is false negative predictions.

In SemanticKITTI benchmark, the single scan task evaluates 19 different classes (n = 19). On the other hand, the multiple scans task evaluates 25 different classes (n = 25), which needs to distinguish more than 6 moving classes comparing to the single-scan challenge. In SemanticPOSS benchmark, 11 different classes are evaluated in the single-scan task.

C. Training Settings

We trained the proposed neural network for 180 epochs using the stochastic gradient descent (SGD) on a PC with two RTX 2080Ti GPUs. The total batch size is 4. Moreover, the initial learning rate is set to 0.01 with a decay of 0.01 at every epoch. We conducted the inference on a single RTX 2080Ti GPU. The height and width of the range residual image are set to H = 64, and W = 2048, respectively. During the training process, we perform data augmentation by randomly rotating, transforming, and flipping the 3D point cloud. In addition, we randomly drop the points at a percentage with a uniform distribution between 0 and 10 before creating the range residual image.

D. Performance Evaluation

For the quantitative evaluation, we compare our proposed approach against the previous methods on the multiple scans semantic segmentation benchmark, which is our main focus. As shown in Table I, our presented Meta-RangeSeg method

 TABLE I

 COMPARISONS ON THE SEMANTICKITTI MULTIPLE SCANS BENCHMARK. THE ITEM WITH ARROW INDICATES THE MOVING CLASS. VALUES ARE GIVEN AS IOU (%). * DENOTES THE FPS MEASURED ON A TESLA V100 GPU, WHILE OURS ARE TAKEN ON A SINGLE RTX 2080TI GPU.

													-														
Methods	mean-IoU	FPS (Hz)	car	bicycle	motorcycle	truck	other-vehicle	person	bicyclist	motorcyclist	road	parking	sidewalk	other-ground	building	fence	vegetation	trunk	terrain	pole	traffic sign	car	$\stackrel{\text{bicyclist}}{\rightarrow}$	person	$ \underset{\rightarrow}{\text{motorcyclist}} $	other-vehicle	truck
TangentConv [37]	34.1	-	84.9	2.0	18.2	21.1	18.5	1.6	0.0	0.0	83.9	38.3	64.0	15.3	85.8	49.1	79.5	43.2	56.7	36.4	31.2	40.3	1.1	6.4	1.9	30.1	42.2
DarkNet53Seg [13]	41.6	-	84.1	30.4	32.9	20.2	20.7	7.5	0.0	0.0	91.6	64.9	75.3	27.5	85.2	56.5	78.4	50.7	64.8	38.1	53.3	61.5	14.1	15.2	0.2	28.9	37.8
SpSequenceNet [15]	43.1	3	88.5	24.0	26.2	29.2	22.7	6.3	0.0	0.0	90.1	57.6	73.9	27.1	91.2	66.8	84.0	66.0	65.7	50.8	48.7	53.2	41.2	26.2	36.2	2.3	0.1
TemporalLidarSeg [28]																											
TemporalLatticeNet [29]	47.1	6.5	91.6	35.4	36.1	26.9	23.0	9.4	0.0	0.0	91.5	59.3	75.3	27.5	89.6	65.3	84.6	66.7	70.4	57.2	60.4	59.7	41.7	9.4	48.8	5.9	0.0
Meta-RangeSeg(Ours)	49.7	22	90.8	50.0	49.5	29.5	34.8	16.6	0.0	0.0	90.8	62.9	74.8	26.5	89.8	62.1	82.8	65.7	66.5	56.2	64.5	69.0	60.4	57.9	22.0	16.6	2.6

TABLE II

COMPARISONS ON THE SEMANTICKITTI SINGLE SCAN BENCHMARK. ‡ DENOTES THE SECOND BEST RESULTS. THE TOP-HALF SHOWS THE POINT-WISE METHODS, AND THE BOTTOM-HALF IS PROJECTION-BASED METHODS. * DENOTES THE RESULTS REPRODUCED FROM THE ORIGINAL IMPLEMENTATION.

METHODS, AND THE BO	JITOM IMEE 10	TROJE				•112 I II	000.	The second secon	101 LL	, 1111	REDUC	EIS I	EI KC	Decei		0.011		(IOIII)	12 1101	I DDI		inon.
Methods	Size	mean-IoU	FPS (Hz)	car	bicycle	motorcycle	truck	other-vehicle	person	bicyclist	motorcyclist	road	parking	sidewalk	other-ground	building	fence	vegetation	trunk	terrain	pole	traffic-sign
PointNet [1]	50K pts	14.6	2	46.3	1.3	0.3	0.1	0.8	0.2	0.2	0.0	61.6	15.8	35.7	1.4	41.4	12.9	31.0	4.6	17.6	2.4	3.7
PointNet++ [2]	50K pts	20.1	0.1	53.7	1.9	0.2	0.9	0.2	0.9	1.0	0.0	72.0	18.7	41.8	5.6	62.3	16.9	46.5	13.8	30.0	6.0	8.9
SPLATNet [38]	50K pts	22.8	1	66.6	0.0	0.0	0.0	0.0	0.0	0.0	0.0	70.4	0.8	41.5	0.0	68.7	27.8	72.3	35.9	35.8	13.8	0.0
TangentConv [37]	50K pts	35.9	0.3	86.8	1.3	12.7	11.6	10.2	17.1	20.2	0.5	82.9	15.2	61.7	9.0	82.8	44.2	75.5	42.5	55.5	30.2	22.2
LatticeNet [30]	50K pts	52.9	7	92.9	16.6	22.2	26.6	21.4	35.6	43.0	46.0	90.0	59.4	74.1	22.0	88.2	58.8	81.7	63.6	63.1	51.9	48.4
RandLA-Net [3]	50K pts	53.9	1.3	94.2	26.0	25.8	40.1	38.9	49.2	48.2	7.2	90.7	60.3	73.7	20.4	86.9	56.3	81.4	61.3	66.8	49.2	47.7
KPConv [20]	50K pts	58.8	3.8	96.0	30.2	42.5	33.4	44.3	61.5	61.6	11.8	88.8	61.3	72.7	31.6	90.5	64.2	84.8	69.2	69.1	56.4	47.4
BAAF-Net [39]	50K pts	59.9	4.8	95.4	31.8	35.5	48.7	46.7	49.5	55.7	33.0	90.9	62.2	74.4	23.6	89.8	60.8	82.7	63.4	67.9	53.7	52.0
RangeNet53++ [5]	64×2048	52.2	12	91.4	25.7	34.4	25.7	23.0	38.3	38.8	4.8	91.8	65.0	75.2	27.8	87.4	58.6	80.5	55.1	64.6	47.9	55.9
PolarNet [23]	[480, 360, 32]	54.3	16	93.8	40.3	30.1	22.9	28.5	43.2	40.2	5.6	90.8	61.7	74.4	21.7	90.0	61.3	84.0	65.5	67.8	51.8	57.5
MINet [40]	64×2048	55.2	24	90.1	41.8	34.0	29.9	23.6	51.4	52.4	25.0	90.5	59.0	72.6	25.8	85.6	52.3	81.1	58.1	66.1	49.0	59.9
3D-MiniNet [22]	64×2048	55.8	28													89.4						
SqueezeSegV3 [21]	64×2048	55.9	6	92.5	38.7	36.5	29.6	33.0	45.6	46.2	20.1	91.7	63.4	74.8	26.4	89.0	59.4	82.0	58.7	65.4	49.6	58.9
CNN-LSTM [24]	[512, 512, 32]	56.9	11	/	45.7						~					90.0						
SalsaNext [6]	64×2048	59.5	24	91.9	48.3	38.6	38.9	31.9	60.2	59.0	19.4	91.7	63.7	75.8	29.1	90.2	64.2	81.8	63.6	66.5	54.3	62.1
FIDNet [41]	64×2048	59.5	29*	93.9	• •••				~							88.9		~				
Lite-HDSeg [42]	64×2048	63.8	20	92.3	40.0	55.4	37.7	39.6	59.2	71.6	54.1	93.0	68.2	78.3	29.3	91.5	65.0	78.2	65.8	65.1	59.5	67.7
Meta-RangeSeg(Ours)	64×2048	61.0‡	26	93.9	50.1	43.8	43.9	43.2	63.7	53.1	18.7	90.6	64.3	74.6	29.2	91.1	64.7	82.6	65.5	65.5	56.3	64.2

outperforms the state-of-the-art approach [29] by 2.6% on SemanticKITTI testing set without extra tricks. It is worthy of mentioning that our approach can process the multiple scans point clouds at a rate of 22Hz while maintaining high accuracy. It is faster than the frame rate (10Hz) of the sensor used in SemanticKITTI dataset.

Considering that there are few methods in the multiple scans evaluation, we conduct experiments on the single scan task of SemanticKITTI and SemanticPOSS to illustrate the generalization capability of our proposed approach. For a fair comparison, we only use the range image by excluding the residual image when extracting features under range view for the single scan evaluation. As shown in Table II and Table III, Meta-RangeSeg outperforms most of previous methods under the same settings, including point-wise and projection-based methods, which demonstrates the effectiveness of our proposed approach on LiDAR semantic segmentation.

For the qualitative evaluation¹, Fig. 5 shows a sample of semantic segmentation results on the SemanticKITTI validation set. The results under range view are generated by our method with the complete semantic labels. To investigate the performance of our approach on multiple scans semantic segmentation, we take the car class including static and moving as example to compare the predicted visual results with the ground truth and predictions generated by SpsequenceNet [15], as illustrated in Fig. 6. It can be observed that our approach can effectively distinguish both static and moving objects with their semantic information.

TABLE III COMPARISONS ON THE SEMANTICPOSS BENCHMARK. VALUES ARE GIVEN AS IOU (%). * DENOTES THE RESULTS REPRODUCED FROM THE

	C	ORIGI	NAL	IMP	LEMI	ENTA	TION	I.				
Methods	mean-IoU	people	rider	car	traffic sign	trunk	plants	pole	fence	building	bike	road
SqueezeSegV2 [4]	29.8	18.4	11.2	34.9	11.0	15.8	56.3	4.5	25.5	47.0	32.4	71.3
RangeNet53++ [5]	28.9	14.2	8.2	35.4	6.8	9.2	58.1	2.8	28.8	55.5	32.2	66.3
UnpNet [43]	34.3	17.7	17.2	39.2	9.5	13.8	67.0	5.8	31.1	66.9	40.5	68.4
MINet [40]	35.1	20.1	15.1	36.0	15.5	23.4	67.4	5.1	28.2	61.6	40.2	72.9
SalsaNext [6]	49.4*	73.4	17.1	73.3	7.0	25.5	69.1	26.9	45.0	77.1	50.1	79.3
Meta-RangeSeg(Ours)	53.7	75.5	19.8	78.7	25.6	27.5	72.3	32.3	49.0	78.0	52.9	79.3

E. Ablation Study

To examine the improvements of each individual module in our proposed network, we conduct the ablation studies on Sub-SemanticKITTI dataset, which is a subset of the original SemanticKITTI. The training set of Sub-SemanticKITTI dataset consists of every 8th frame in sequence 00-10 (except 08). The validation set is formed by every 4th frame in sequence 08. As only 1/8 training data and 1/4 validation data are used, we can quickly perform the evaluation.




Fig. 5. Semantic segmentation results from the range view on the SemanticKITTI validation set (sequence 08) [best view in color]. In each scene, we show the range channel image, predictions by Meta-RangeSeg, and ground truth in turn.

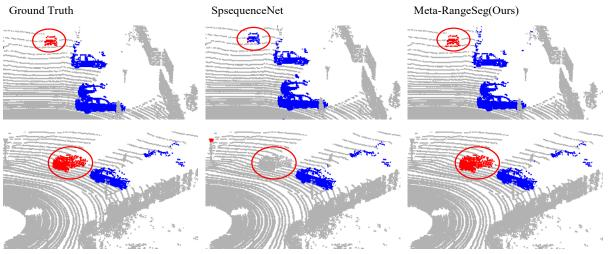


Fig. 6. Segmentation results of static and moving cars on the SemanticKITTI validation set (sequence 08). The static cars are labeled in blue, and moving cars are in red [best view in color]. At each row, the left is the ground truth, the middle is the predictions by SpsquencesNet [15], and the right is the results of our proposed Meta-RangeSeg approach.

Architecture	R ² Image	Meta-Kernel	FAM	Boundary Loss	mIoU	Params	FLOPs
Baseline	x	X	x	×	42.8	6.71M	125.74G
	√	×	×	×	43.3	6.71M	125.76G
	~	✓	X	×	44.2	6.66M	115.70G
	√	√	\checkmark	×	45.1	6.79M	148.64G
Meta-RangeSeg	×	\checkmark	\checkmark	√	45.3	6.78M	147.30G
	~	×	\checkmark	✓	44.2	6.84M	158.70G
	\checkmark	~	X	~	44.5	6.66M	115.70G
	~	1	\checkmark	\checkmark	46.9	6.79M	148.64G

TABLE IV Ablative analysis evaluated on validation set (seq 08) in Sub-SemanticKITTI dataset.

For fair comparison, we treat SalsaNext [6] with a 5channel range image as the baseline method, which uses the similar backbone network as ours. In our experiments, we report the results on multiple scans semantic segmentation task. As shown in Table IV, our proposed range residual image (\mathbb{R}^2 Image) with 9 channels outperforms the baseline around 0.5%, which demonstrates that the range residual is effective. Moreover, the Meta-kernel block obtains over 0.9% improvement comparing the method without it. Furthermore, FAM performs better than the network without it around 0.9%. Additionally, the boundary loss achieves over 1.8% performance gain, which indicates that the boundary regions are essential to the LiDAR semantic segmentation. Then, we remove each module individually from the complete framework while the results in accuracy drop by 1.6%-2.7%, separately. Finally, it can be observed that our proposed MetaRangeSeg approach outperforms the baseline over 4.1% with only 1.2% (i.e., 0.08M) extra parameters, which demonstrates the efficacy of each module. Although having added the extra blocks into the backbone, the inference speed of the final model is not greatly affected. This is mainly due to the concise input and our proposed lightweight modules.

V. CONCLUSION

This paper proposed a novel approach to LiDAR semantic segmentation, which introduced a range residual image representation to capture the spatial-temporal information. Moreover, we employed Meta-Kernel to extract the meta features from the residual image by dynamically learning the weights from the relative Cartesian coordinates and range values. Furthermore, we designed a Feature Aggregation Module to aggregate the features at various scales and levels while emphasizing the range channel. We have conducted extensive evaluations on SemanticKITTI and SemanticPOSS benchmark, whose promising results demonstrated that our proposed Meta-RangeSeg approach not only outperforms the state-of-the-art semantic segmentation methods on multiple scans benchmark but also runs at 22 FPS.

Since some modules are not fully optimized, our model consumes more memory. In future, we will try to design an effective model that can make use of the connections between each channel in range residual image.

REFERENCES

- C. R. Qi, H. Su, K. Mo, and L. J. Guibas, "Pointnet: Deep learning on point sets for 3d classification and segmentation," in *Proc. of the IEEE Conf. on Computer Vision and Pattern Recognition*, 2017, pp. 652–660.
- [2] C. R. Qi, L. Yi, H. Su, and L. J. Guibas, "Pointnet++: Deep hierarchical feature learning on point sets in a metric space," in *Proc. of the Advances* in Neural Information Processing Systems, 2017, pp. 5099–5108.
- [3] Q. Hu, B. Yang, L. Xie, S. Rosa, Y. Guo, Z. Wang, N. Trigoni, and A. Markham, "Randla-net: Efficient semantic segmentation of largescale point clouds," in *Proc. of the IEEE/CVF Conf. on Computer Vision* and Pattern Recognition, 2020, pp. 11108–11117.
- [4] B. Wu, X. Zhou, S. Zhao, X. Yue, and K. Keutzer, "Squeezesegv2: Improved model structure and unsupervised domain adaptation for roadobject segmentation from a lidar point cloud," in *Proc. of Intl. Conf.on Robotics and Automation*. IEEE, 2019, pp. 4376–4382.
- [5] A. Milioto, I. Vizzo, J. Behley, and C. Stachniss, "Rangenet++: Fast and accurate lidar semantic segmentation," in *Proc. of the IEEE/RSJ Intl. Conf. on Intelligent Robots and Systems*. IEEE, 2019, pp. 4213–4220.
- [6] T. Cortinhal, G. Tzelepis, and E. Erdal Aksoy, "Salsanext: Fast, uncertainty-aware semantic segmentation of lidar point clouds," in *Proc.* of Intl. Symposium on Visual Computing. Springer, 2020, pp. 207–222.
- [7] B. Graham, M. Engelcke, and L. Van Der Maaten, "3d semantic segmentation with submanifold sparse convolutional networks," in *Proc.* of the IEEE Conf. on Computer Vision and Pattern Recognition, 2018, pp. 9224–9232.
- [8] X. Yan, J. Gao, J. Li, R. Zhang, Z. Li, R. Huang, and S. Cui, "Sparse single sweep lidar point cloud segmentation via learning contextual shape priors from scene completion," in *Proc. of the AAAI Conference on Artificial Intelligence*, vol. 35, no. 4, 2021, pp. 3101–3109.
- [9] X. Zhu, H. Zhou, T. Wang, F. Hong, W. Li, Y. Ma, H. Li, R. Yang, and D. Lin, "Cylindrical and asymmetrical 3d convolution networks for lidar-based perception," *IEEE Trans. on Pattern Analysis and Machine Intelligence*, 2021.
- [10] F. Zhang, J. Fang, B. Wah, and P. Torr, "Deep fusionnet for point cloud semantic segmentation," in *Proc. of the Europ. Conf. on Computer Vision*, vol. 2, 2020, p. 6.
- [11] H. Tang, Z. Liu, S. Zhao, Y. Lin, J. Lin, H. Wang, and S. Han, "Searching efficient 3d architectures with sparse point-voxel convolution," in *Proc.* of the Europ. Conf. on Computer Vision. Springer, 2020, pp. 685–702.
- [12] J. Xu, R. Zhang, J. Dou, Y. Zhu, J. Sun, and S. Pu, "Rpvnet: A deep and efficient range-point-voxel fusion network for lidar point cloud segmentation," in *Proc. of the IEEE/CVF Intl. Conf. on Computer Vision*, 2021, pp. 16024–16033.
- [13] J. Behley, M. Garbade, A. Milioto, J. Quenzel, S. Behnke, C. Stachniss, and J. Gall, "Semantickitti: A dataset for semantic scene understanding of lidar sequences," in *Proc. of the IEEE/CVF Intl. Conf. on Computer Vision*, 2019, pp. 9297–9307.
- [14] Y. Sun, W. Zuo, H. Huang, P. Cai, and M. Liu, "Pointmoseg: Sparse tensor-based end-to-end moving-obstacle segmentation in 3-d lidar point clouds for autonomous driving," *IEEE Robotics and Automation Letters*, vol. 6, no. 2, pp. 510–517, 2021.
- [15] H. Shi, G. Lin, H. Wang, T.-Y. Hung, and Z. Wang, "Spsequencenet: Semantic segmentation network on 4d point clouds," in *Proc. of the IEEE/CVF Conf. on Computer Vision and Pattern Recognition*, 2020, pp. 4574–4583.
- [16] L. Fan, X. Xiong, F. Wang, N. Wang, and Z. Zhang, "Rangedet: In defense of range view for lidar-based 3d object detection," in *Proc. of* the IEEE/CVF Intl. Conf. on Computer Vision, 2021, pp. 2918–2927.
- [17] O. Ronneberger, P. Fischer, and T. Brox, "U-net: Convolutional networks for biomedical image segmentation," in *Proc. of the Intl. Conf. on Medical Image Computing and Computer-Assisted Intervention*. Springer, 2015, pp. 234–241.
- [18] Y. Pan, B. Gao, J. Mei, S. Geng, C. Li, and H. Zhao, "Semanticposs: A point cloud dataset with large quantity of dynamic instances," in *Proc.* of the IEEE Intelligent Vehicles Symposium. IEEE, 2020, pp. 687–693.
- [19] Q. Hu, B. Yang, S. Khalid, W. Xiao, N. Trigoni, and A. Markham, "Sensaturban: Learning semantics from urban-scale photogrammetric point clouds," *Intl. Journal of Computer Vision*, pp. 1–28, 2022.
- [20] H. Thomas, C. R. Qi, J.-E. Deschaud, B. Marcotegui, F. Goulette, and L. J. Guibas, "Kpconv: Flexible and deformable convolution for point clouds," in *Proc. of the IEEE/CVF Intl. Conf. on Computer Vision*, 2019, pp. 6411–6420.
- [21] C. Xu, B. Wu, Z. Wang, W. Zhan, P. Vajda, K. Keutzer, and M. Tomizuka, "Squeezesegv3: Spatially-adaptive convolution for efficient point-cloud segmentation," in *Proc. of the Europ. Conf. on Computer Vision.* Springer, 2020, pp. 1–19.

- [22] I. Alonso, L. Riazuelo, L. Montesano, and A. C. Murillo, "3d-mininet: Learning a 2d representation from point clouds for fast and efficient 3d lidar semantic segmentation," *IEEE Robotics and Automation Letters*, vol. 5, no. 4, pp. 5432–5439, 2020.
- [23] Y. Zhang, Z. Zhou, P. David, X. Yue, Z. Xi, B. Gong, and H. Foroosh, "Polarnet: An improved grid representation for online lidar point clouds semantic segmentation," in *Proc. of the IEEE/CVF Conf. on Computer Vision and Pattern Recognition*, 2020, pp. 9601–9610.
- [24] S. Wen, T. Wang, and S. Tao, "Hybrid cnn-lstm architecture for lidar point clouds semantic segmentation," *IEEE Robotics and Automation Letters*, vol. 7, no. 3, pp. 5811–5818, 2022.
- [25] V. E. Liong, T. N. T. Nguyen, S. Widjaja, D. Sharma, and Z. J. Chong, "Amvnet: Assertion-based multi-view fusion network for lidar semantic segmentation," *CoRR*, vol. abs/2012.04934, 2020.
- [26] M. Gerdzhev, R. Razani, E. Taghavi, and L. Bingbing, "Tornado-net: multiview total variation semantic segmentation with diamond inception module," in *Proc. of the IEEE Intl. Conf. on Robotics and Automation*. IEEE, 2021, pp. 9543–9549.
- [27] Z. Zhuang, R. Li, K. Jia, Q. Wang, Y. Li, and M. Tan, "Perception-aware multi-sensor fusion for 3d lidar semantic segmentation," in *Proc. of the IEEE/CVF Intl. Conf. on Computer Vision*, 2021, pp. 16280–16290.
- [28] F. Duerr, M. Pfaller, H. Weigel, and J. Beyerer, "Lidar-based recurrent 3d semantic segmentation with temporal memory alignment," in *Proc.* of the Intl. Conf. on 3D Vision. IEEE, 2020, pp. 781–790.
- [29] P. Schütt, R. A. Rosu, and S. Behnke, "Abstract flow for temporal semantic segmentation on the permutohedral lattice," in *Proc. of the IEEE Intl. Conf. on Robotics and Automation.* IEEE, 2022.
- [30] R. A. Rosu, P. Schütt, J. Quenzel, and S. Behnke, "Latticenet: Fast point cloud segmentation using permutohedral lattices," in *Proc. of Robotics: Science and Systems*, 2020.
- [31] L. Wang, Y. Xiong, Z. Wang, Y. Qiao, D. Lin, X. Tang, and L. Van Gool, "Temporal segment networks for action recognition in videos," *IEEE Trans. on Pattern Analysis and Machine Intelligence*, vol. 41, no. 11, pp. 2740–2755, 2018.
- [32] X. Chen, S. Li, B. Mersch, L. Wiesmann, J. Gall, J. Behley, and C. Stachniss, "Moving object segmentation in 3d lidar data: A learning-based approach exploiting sequential data," *IEEE Robotics and Automation Letters*, vol. 6, no. 4, pp. 6529–6536, 2021.
- [33] Z. Zhang and M. Sabuncu, "Generalized cross entropy loss for training deep neural networks with noisy labels," *Proc. of the Advances in Neural Information Processing Systems*, vol. 31, 2018.
- [34] M. Berman, A. R. Triki, and M. B. Blaschko, "The lovász-softmax loss: A tractable surrogate for the optimization of the intersection-over-union measure in neural networks," in *Proc. of the IEEE Conf. on Computer Vision and Pattern Recognition*, 2018, pp. 4413–4421.
- [35] A. Bokhovkin and E. Burnaev, "Boundary loss for remote sensing imagery semantic segmentation," in *Proc. of the Intl. Symposium on Neural Networks.* Springer, 2019, pp. 388–401.
- [36] A. Geiger, P. Lenz, C. Stiller, and R. Urtasun, "Vision meets robotics: The kitti dataset," *The Intl. Journal of Robotics Research*, vol. 32, no. 11, pp. 1231–1237, 2013.
- [37] M. Tatarchenko, J. Park, V. Koltun, and Q.-Y. Zhou, "Tangent convolutions for dense prediction in 3d," in *Proc. of the IEEE Conf. on Computer Vision and Pattern Recognition*, 2018, pp. 3887–3896.
- [38] H. Su, V. Jampani, D. Sun, S. Maji, E. Kalogerakis, M.-H. Yang, and J. Kautz, "Splatnet: Sparse lattice networks for point cloud processing," in *Proc. of the IEEE Conf. on Computer Vision and Pattern Recognition*, 2018, pp. 2530–2539.
- [39] S. Qiu, S. Anwar, and N. Barnes, "Semantic segmentation for real point cloud scenes via bilateral augmentation and adaptive fusion," in *Proc.* of the IEEE/CVF Conf. on Computer Vision and Pattern Recognition, 2021, pp. 1757–1767.
- [40] S. Li, X. Chen, Y. Liu, D. Dai, C. Stachniss, and J. Gall, "Multiscale interaction for real-time lidar data segmentation on an embedded platform," *IEEE Robotics and Automation Letters*, vol. 7, no. 2, pp. 738–745, 2021.
- [41] Y. Zhao, L. Bai, and X. Huang, "Fidnet: Lidar point cloud semantic segmentation with fully interpolation decoding," in *Proc. of the IEEE/RSJ Intl. Conf. on Intelligent Robots and Systems*. IEEE, 2021, pp. 4453– 4458.
- [42] R. Razani, R. Cheng, E. Taghavi, and L. Bingbing, "Lite-hdseg: Lidar semantic segmentation using lite harmonic dense convolutions," in *Proc.* of the IEEE Intl. Conf. on Robotics and Automation. IEEE, 2021, pp. 9550–9556.
- [43] S. Li, Y. Liu, and J. Gall, "Rethinking 3-d lidar point cloud segmentation," *IEEE Trans. on Neural Networks and Learning Systems*, 2021.