

Gökhan Altıntaş

Finding Shortest Path on a Terrain Surface by Using Finite Element Method

Finding Shortest Path on a Terrain Surface by Using Finite Element Method

Gökhan Altıntaş

MCBU CIVIL ENGINEERING REPORTS

MCBUCIVILENG.R-2022.1



Report Title	
Finding Shortest Path on a Terrain Surface by Using Finite Element Method	
Author(s)	Report Identification Code
Gökhan Altıntaş	MĈBUCIVILENG.R-2022.1

Abstract

The solution of the shortest path problem on a surface is not only a theoretical problem to be solved in the field of mathematics, but also problems that need to be solved in very different fields such as medicine, defense and construction technologies. When it comes to the land specific, solution algorithms for these problems are also of great importance in terms of determination of the shortest path in an open area where the road will pass in the field of civil engineering, or route determination of manned or unmanned vehicles for various logistic needs, especially in raw terrains.

In addition, path finding problems in the raw terrains are also important for manned and unmanned ground vehicles (UGV) used in the defense industry. Within the scope of this study, a method that can be used for instant route determinations within sight range or for route determinations covering wider areas is proposed. Although the examples presented within the scope of the study are land-based, the method can be applied to almost all problem types of similar nature. The approach used in the study can be briefly described as the mechanical analysis of a surface transformed into a structural load bearing system based on mechanical analogies.

In this approach, the determination of the shortest path connecting two points can be realized by following the stress-strain values that will occur by moving the points away from each other or by following a linear line that will be formed between two points during the mechanical analysis. If the proposed approach is to be carried out with multiple rigid body dynamics approaches instead of flexible bodies mechanics, it can be carried out easily and very quickly by determining the shortest path between two points or by tracking the forces. However, the proposed approach in this study is presented by simulating examples of flexible bodies using the finite element method. The approach used in this study is based on the approaches presented in Altintas [144].

Keywords
Shortest Path, Path Finding, FEM, Analogy, Mechanical Analogy, Geodesic, Mesh
Generation
Pages
27
Report Information
Independent Research Project
Sponsor(s) / Funds / Support(s) -
Acceptance Date 10.01.2022
Acceptance & Review Committee (5)
Prof. Dr. A. Uğur Öztürk Prof. Dr. Ali Demir Prof. Dr. Erkan Doğan
A. Ugus Ottech And Disconter Disconter Comparis
Assoc. Prof. Dr. Mehmet B. Bozkurt Dr. Abdülkerim Ergüt
yportuel annun
Contact Addresses & Affiliations
Prof. Dr. Gökhan Altıntaş
Email(s): gokhanaltintas@gmail.com gokhan.altintas@cbu.edu.tr
Address: Manisa Celal Bayar University, Civil engineering Department., Engineering
Faculty
B Blok, Sehit Prof. Dr. İlhan Varank Kampüsü 45140. Yunusemre Manisa Turkey



Abstract

The solution of the shortest path problem on a surface is not only a theoretical problem to be solved in the field of mathematics, but also problems that need to be solved in very different fields such as medicine, defense and construction technologies. When it comes to the land specific, solution algorithms for these problems are also of great importance in terms of determination of the shortest path in an open area where the road will pass in the field of civil engineering, or route determination of manned or unmanned vehicles for various logistic needs, especially in raw terrains.

In addition, path finding problems in the raw terrains are also important for manned and unmanned ground vehicles (UGV) used in the defense industry. Within the scope of this study, a method that can be used for instant route determinations within sight range or for route determinations covering wider areas is proposed. Although the examples presented within the scope of the study are land-based, the method can be applied to almost all problem types of similar nature. The approach used in the study can be briefly described as the mechanical analysis of a surface transformed into a structural load bearing system based on mechanical analogies.

In this approach, the determination of the shortest path connecting two points can be realized by following the stress-strain values that will occur by moving the points away from each other or by following a linear line that will be formed between two points during the mechanical analysis. If the proposed approach is to be carried out with multiple rigid body dynamics approaches instead of flexible bodies mechanics, it can be carried out easily and very quickly by determining the shortest path between two points or by tracking the forces. However, the proposed approach in this study is presented by simulating examples of flexible bodies using the finite element method. The approach used in this study is based on the approaches presented in Altintas [144].

Keywords: Shortest Path, Path Finding, FEM, Analogy, Mechanical Analogy, Geodesic, Mesh Generation



Report No: MCBUCIVILENG.R-2022.1
Release Year: 2022

TABLE OF CONTENTS

TABLE OF CONTENTS	4
LIST OF FIGURES	55
INTRODUCTION	6
PROBLEM DEFINITION AND SOLUTION APPROACHING	7
ELEMENT SELECTION AND MESHES	9
Mesh Conversion Procedure	12
Comparison of meshes consisting of truss elements	14
GEOGRAPHICAL APPLICATION EXAMPLES	16
RESULTS	20
REFERENCES	21



LIST OF FIGURES

Figure 1: (a) Original terrain surface with nodes, (b) Stretched terrain surface and shortest path	9
region (based on stresses), (c) Shortest path region on undeformed terrain surface	
Figure 2: (a) Real surface, (b) Discrete surface mesh with triangular elements, (c) Transformed	11
surface consisting of truss elements	
Figure 3: (a) Surface with triangular elements, (b) Surface demonstrated by truss elements, (c)	12
Surface demonstrated by divided truss elements	
Figure 4: Stress results of analogical models (undeformed presentations), (a) Model with	13
discretized truss elements, (b) Model with membrane elements (model has same number of nodes	
of model (a))	
Figure 5: Visual algorithm for mesh conversion in Grasshopper 3D	14
Figure 6: Element conversion, (a) Surface mesh generation fields for various strategies, (b)	15
Generated surface meshes, (c) Mesh of discrete truss elements converted from surface meshes	
Figure 7: Shortest path solutions obtained from models with different mesh types	16
Figure 8: Shortest Path Solution on terrain by using surface elements	18
Figure 9: Shortest Path Solution on terrain by various elements and mesh structures	20



Report No: MCBUCIVILENG.R-2022.1
Release Year: 2022

Introduction

Determination of the shortest path on a surface is not only a mathematical problem, but also one of the important problems that need to be solved in areas different from each other. It is often used in determining the shortest path between two points in the field [1-41], which is one of the typical application areas for the solution of the shortest path problem on a surface. In addition, solving many problems with appropriate geometry in different fields such as electrical engineering [40, 41, 42-47] and medicine [41-52] are also among the problem types in this scope. However, in the literature, it is possible to say that the majority of the publications in the context of the application areas are the publications on the applications [29-32, 40, 41, 45, 52-57] and algorithm developments [34-39, 43-46, 58-81] of navigation problems.

It is possible to divide the surfaces of interest into two, mainly discretized and analytical surfaces, within the scope of the subject, where current studies continue without slowing down. Although the studies in the scope of analytical surfaces, which is one of the pioneering studies of the subject in mathematical context [82-93], still maintain their importance and actuality, studies dealing with discrete surfaces are increasingly taking place in the literature due to the support of developments in the fields of computational mathematics and engineering and their wide use in practice [94, 95]. In this context, it is possible to come across many studies in the current literature on the solutions of polyhedral surfaces [12-14, 96-107] and some of the studies within this scope have also focused on the exact solutions [108-112]. One of the biggest reasons why current studies are carried out with polyhedral surface definitions is that it is much more applicable to represent terrain and brain surface-like surface geometries, which are needed intensely for shortest path problem solutions, with polyhedral definitions, despite the difficulty of converting them as a whole to an analytically represented surface.

The issue is particularly important for navigation situations on unstructured, raw terrains. First of all, even if the surface itself is handled as a discrete surface instead of analytical definitions, a much more difficult problem has to be solved compared to the problem types on which road-dependent navigations are made.

The importance of solving such problems, in which there are much more possible routes between two points in terms of mathematics, emerges as an increasing need. The reason for this situation is closely related to the navigation needs of unmanned autonomous vehicles and robots as well as manned vehicles that move dependent on grounds [2-11, 15-25, 27, 28, 47, 60-81, 113-115, 116-118]. All logistics needs for commercial, agricultural or military purposes [116-118] can be considered in this context. Innovative methods, some of which are quite different from each other, constitute an important part of the current literature in the field of path planning [2-11, 47, 60-81, 115, 118-140]. The results obtained from these studies and the algorithms created are not only important for medical problems where CT and MRI data are used, and for path planning problems created by considering large areas where data such as GIS etc. are used, but also important for path planning problems where environmental conditions can change dynamically within the sight range. In addition, these studies are also necessary for the navigation needs of piloted or autonomous Rovers that are sent not only on Earth but also locations out of Earth [20-28].

In this study, approaches that can be easily applied with the already widely used FEA programs or the builtin physics engines of game engines are proposed. The approaches used can be compared to combinatorial approaches from various angles or surface flattening approaches [141-143]. However, mechanical analogies are based on different foundations from these approaches and thus offer a range of solutions in which new and different approaches are included. In the case of using the mechanics of flexible bodies, it is possible to reach the results quickly by using values such as strain, deformation, position and form, or by using criteria such as position, form or the values of forces with the approaches of connected rigid body dynamics or connected particle dynamics. It should be noted that mechanical analogies are not limited to those presented in this study, but can easily be further diversified.

The approaches presented in this study can be implemented with many mechanical analysis and simulation programs currently used in engineering and simulation fields. In this study, the results were obtained by using the analyzes made with the finite element method in the examples presented.



Problem definition and solution approaching

The approach proposed in this study for the determination of the shortest path between two points on a surface is an adapted version of the approach proposed by Altintas [144,145] for the solution of optimization problems to be applied to surfaces. Before presenting visually supported applications about the presented approach, briefing about the preferred approach in the study will make the reasons for making some choices more understandable. Since mechanical analogies are essentially independent of mathematical techniques, the presented approach can be applied to surfaces that are defined as analytical or discrete. However, in the case of real-world problems, it is often not possible to express surfaces analytically. Expressing geometries with discrete elements and polyhedral surfaces, as in frequently encountered path finding problems in terrain, is a useful and adaptable approach to different problems. Although mechanical approaches are independent of numerical methods, special care should be taken not to include conditions arising from numerical methods as boundary conditions in the problem in some cases.

In order to apply the approach presented in this study appropriately to the problems, discrete surfaces were studied and the finite element method was used as a numerical method in the realization of mechanical simulations. Finite element method is a very suitable method for use in the mechanical modeling of discrete surfaces, as in this study. However, by transforming the surfaces into models of rigid body dynamics and connected particles dynamics with appropriate transformations, the models obtained can be simulated even by game engines. Since the subject can also be discussed from a topological point of view, in order to use a correct terminology, although the definition of "geodesic distance" is the same as the shortest path in most geometries, the term shortest path was used in the study due to the existence of exceptional cases [108].

The types of problems to be dealt with in this study are the determination of the shortest distance between two points on the same side of a surface geometry. The examples presented in the study are mainly about finding the distance between two points, which isolates a certain part of the land from the terrain. The two points in question can be two distant points on the terrain or two very close points within close region of sight, in both cases the suggested approach can be used. The proposed mechanical analogy is based on the principle of transforming the surface into a structure that can act like a fabric and obtaining the shortest path between them by moving the two points apart (Figure 1), depending on various mechanical criteria.

Although the above recipe is simple, there are many points to be considered in practice. Before addressing these issues, it may be useful to make a brief comment on Figure 1, which includes a simple example whose result can be easily predicted even without analysis, in order to understand the introductory example. In order to determine the shortest path between points A and B in Figure 1, a finite element model created in such a way that the surface can behave like a fabric is used to simulate the situation where the points can be moved apart from each other appropriately.



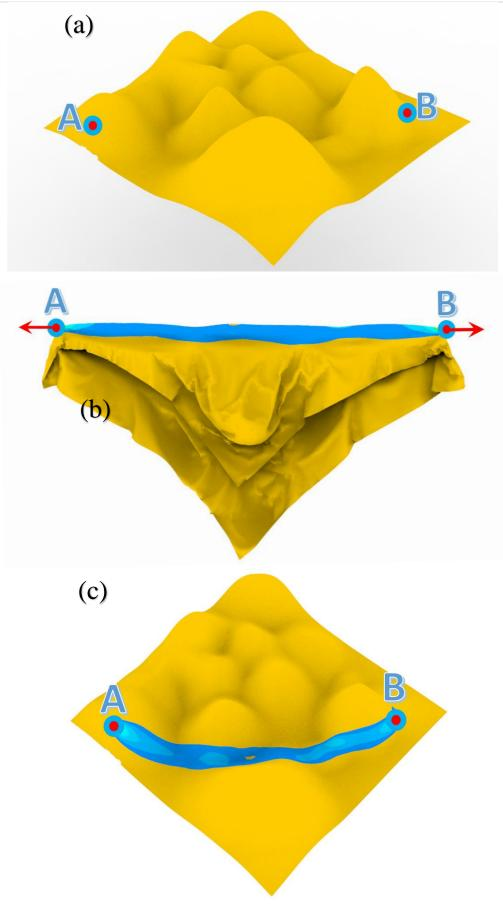


Figure 1: (a) Original terrain surface with nodes, (b) Stretched terrain surface and shortest path region (based on stresses), (c) Shortest path region on undeformed terrain surface



The result was obtained by following the changes in the stress, deformation and structural form that occurred during the simulation. In fact, it is possible to reach a result if only one of these evaluation criteria is used appropriately. The example, which was prepared for the visual intelligibility of the subject in a natural way, was used in the simulation, with properties such as gravity and interaction, which would normally be more appropriate not to be used. In the example in Figure 1, where gravity and interaction properties are used in terms of visual intelligibility, they do not have considerable effects on the solution set, but using these two properties in mechanical analogies may change the solution set and lead to erroneous results [146].

Due to the use of the finite element method as a numerical method, the results that can be obtained such as stress and deformation can be affected by properties such as materials and geometry. Although these outputs such as stress, deformation and displacement are evaluation criteria on the way to a solution, keeping them within certain limits prevents the emergence of erroneous solutions. The finite element method, which is the numerical method used in this study, was used in order to follow and comprehend the results of the mechanical analogy in the easiest way. Whether it is the best and feasible method of investigation may be a subject of separate criticism. However, it can be said that it is both possible and often faster and more effective to obtain solutions with rigid body dynamics-based approaches without the need for the use and management of outputs such as stress and deformation. The operations to be done in order to obtain the solution set as precisely as possible are not only related to getting rid of unnecessary properties such as interaction and gravity in analogy, but also closely related to other optional features of the approach to be used in the numerical method.

The element types used in this study and the selections related to the meshes are also examined in sample solutions because they have an effect on the results. It should be considered that an important part of the information to be given about the configurations of finite element meshes in this section are the arrangements that can be used in simulations based on rigid body dynamics.

Element selection and meshes

Speaking of using FEM as a numerical method, it can be thought that the most accurate element type that can be used to represent a surface is the surface element types (shell, membrane, etc.). However, in the problem of interest, the geometric form that should be considered in the first plan for a path expression between two points is a line rather than a region to be presented by surface type elements. While using surface elements in finite element analysis, it is also possible to obtain a solution set that will form a set of linear lines, albeit indirectly, with post-processing operations. However, starting with the idea of finding a region from the beginning as a solution set carries the risk of getting away from certainty, but this method has its own advantages. For this reason, analyzes were made with different element types in the study in order for the practitioners to choose the most suitable approach for them.

The source of the surface presented in Figure 2(a) can be a point cloud and data from another source and in any case can be subjected to the triangularization process used in the calculations as seen in Figure 2(b). At this stage, the result of the problem of interest can be obtained with surface elements using the stretching process in mechanical analogy. In solutions obtained by using surface elements, it is possible to obtain regional solution sets as seen in Figure 1 based on parameters such as stress or deformation. With this approach, it can be possible to reduce the regions that make up the solution sets based on the numerical values of the parameters to be used in the evaluation, or to construct the solution set with linear lines with post-processing operations.

However, instead of dealing with post processing to reach solution sets consisting of linear lines, it is possible to reach the solution with different element and mesh types. On the other hand, in order to make an accurate analysis, constructing a model from surface elements, as used in the simulation in Figure 1, may require many additional measures such as excluding some unnecessary stiffnesses and other unnecessary properties from the simulation that are not needed at the core of the problem. In addition, it is certain that the process of increasing the mesh density to increase the precision of the calculation will increase the computational cost. But mesh density incrementation with element types low computational cost may offer a more efficient approach. However, it may not be possible to realize this approach by remaining in the option pool of the surface elements.

An approach in which the shortest path on a surface can be obtained as linear lines using element types with low computational cost is presented below. This approach is implemented by using truss elements that can rotate freely around the connection points instead of shell or membrane elements (Figure 2(b)) in modeling






Figure 2: (a) Real surface, (b) Discrete surface mesh with triangular elements, (c) Transformed surface consisting of truss elements

With this approach, problems not only enable different element types of mechanical analogies to be solved, but also turn into a problem type that can be expressed and solved with discrete mathematics and graph theory. However, to speak again within the scope of mechanical analogies, there is an additional improvement that needs to be made in order for the system to give appropriate results in the case of converting the surface (Figure 3(a)) into a truss system (Figure 3(b)).

The exclusion of rigid triangular structures, which are likely to be found in truss systems obtained from surface triangles, by adding additional hinges is important in terms of making a suitable mechanical simulation [146]. In this context, joints should be added to the systems in order to eliminate rigid triangular structures. For this purpose, as can be seen in Figure 3(c), each truss is divided into two with a joint at the middle of the element [145].



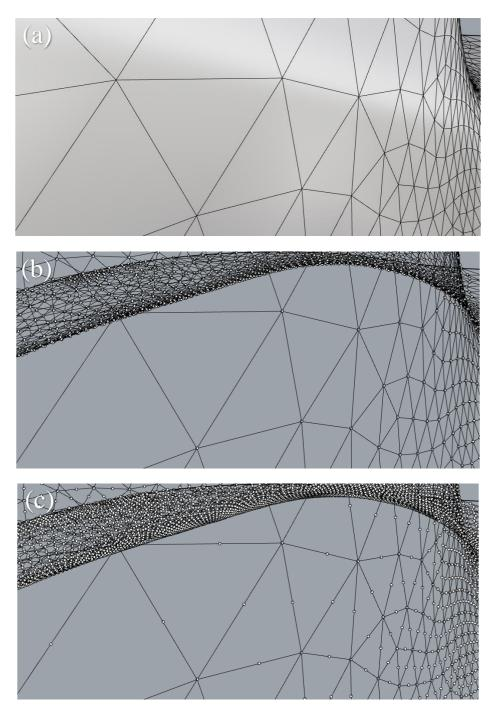


Figure 3: (a) Surface with triangular elements, (b) Surface demonstrated by truss elements, (c) Surface demonstrated by divided truss elements

No matter what type of different element types (triangular, quadrilateral, honeycomb etc.) the surfaces are represented, the surface meshes can be transformed into truss meshes by preserving the edges of surface elements. Each of the aforementioned approaches has advantages in different aspects, these advantages and disadvantages may also vary depending on problem types.



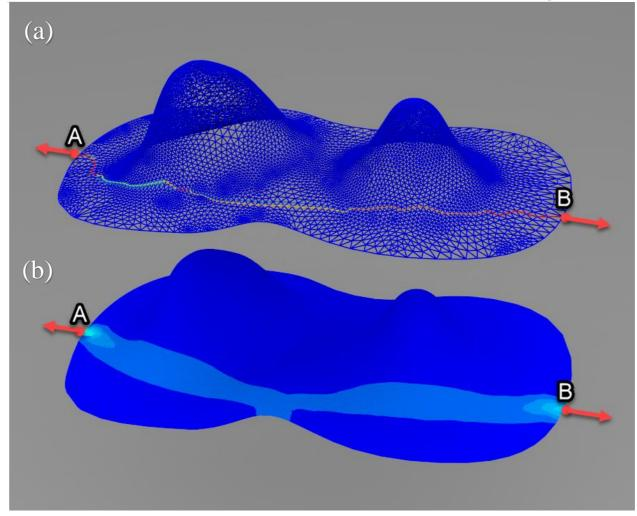


Figure 4: Stress results of analogical models (undeformed presentations), (a) Model with discretized truss elements, (b) Model with membrane elements (model has same number of nodes of model (a))

Looking at the solutions in Figure 4, the differences between truss elements (each divided) (Figure 4(a)) and solutions modeled with membrane elements (Figure 4(b)) can be easily seen. While the lines are obtained as the solution set in the system composed of truss elements, a certain region emerges as the solution set in the analysis made using the surface elements. Sharp turns seen in solution sets consisting of linear lines and large area coverages seen in solution sets obtained by using surface elements are features that can be arranged with post-processing if necessary in both approaches. Even increasing the number of elements used in truss systems and changing the color scale of the solution set revealed by the surface elements can also provide a distinctive observation of the solutions on the land.

Mesh Conversion Procedure

Any surface or volume meshes with point and edge definitions can be converted to a meshes with truss elements. However, it is not always possible to make this conversion, which also brings about a change in the mesh topology, directly with standard drawing programs or mesh editors. An algorithm (Figure 5) created in Grasshopper 3D visual programming language [147] was used to obtain the transformed meshes mentioned in this study. With this algorithm, the surface meshes were deconstructed based on their points and edges, and they were reconstructed in the desired format and brought together.



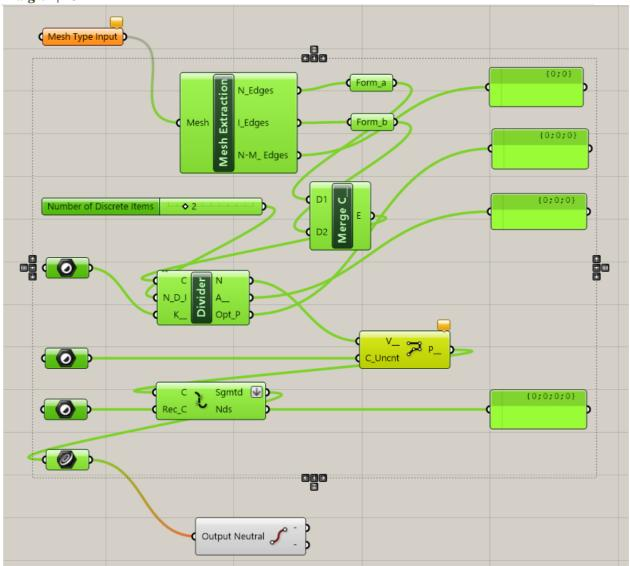


Figure 5: Visual algorithm for mesh conversion in Grasshopper 3D

The Visual Algorithm created in Grasshopper 3D, which is used for converting surface meshes (in file formats as STL (Standard Tessellation Language), OBJ (Wavefront), VRML (Wavefront) formats) to meshes consisting of divided truss elements and neutral file formats (such as IGES (Initial Graphics Exchange Specification)) is presented in Figure 5. Of course, the file types that can be processed and the approaches that can be used in conversions are not limited to those used in the study. Surface meshes (Figure 6 (b)) formed in various forms (Figure 6(a)) can be easily converted into meshes made of divided truss elements (Figure 6(c)) with the algorithm developed for this study. Although the possibility of forming rigid structures in the process of converting forms other than triangular surfaces into truss elements is not very likely, truss elements are presented by being discretized again in the images in Figure 6. In other words, regardless of whether the surface elements are quadrilaterals or triangulars, they are transformed into meshes (Figure 6(c)) consisting of discretized truss elements with the Grasshopper 3D algorithm presented in Figure 5.



Report No: MCBUCIVILENG.R-2022.1
Release Year: 2022

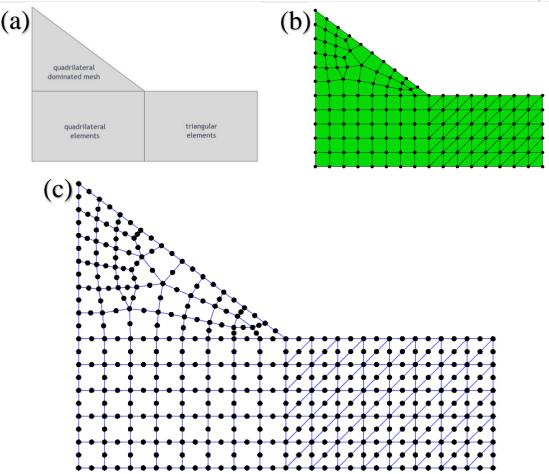


Figure 6: Element conversion, (a) Surface mesh generation fields for various strategies, (b) Generated surface meshes, (c) Mesh of discrete truss elements converted from surface meshes

Comparison of meshes consisting of truss elements

In the case of surface elements, it can be said that the increase in mesh intensity in shortest path analyzes is important in terms of obtaining more sensitive results. However, when it comes to truss element meshes derived from surface element meshes, increasing the number of truss elements by dividing has no effect on the solution of the shortest path problem, except for the elimination of rigid triangular structures, due to the preservation of the nodal points from the surface meshes. Unlike the evaluation of a pure mechanical problem, analyzes using models of truss element meshes require increasing the intensity of the surface meshes from which the existing truss elements are created, rather than dividing them within themselves, to produce more accurate results.

Truss elements can offer solutions with lower computational costs than other element types, but as seen in Figure 4(a), the path they offer as solutions are directly dependent on the mesh, and the path in the resulting solution set may contain sharp direction changes. Increasing mesh intensity or using higher number of truss elements to define the original surface with various methods can reduce the direction changes in the solution sets, or by using post-processing techniques on original geometry paths can contain more realistic lines. In this context, it will be useful to compare the solutions offered by meshes consisting of truss elements created with several different approaches. In the sample prepared for this aim, there is a small hill on the surface where the shortest path between the points at its two opposite corners is desired to be determined, and the solutions obtained for the different meshes of the surface are presented in Figure 7. Structured meshes with full and partial orthogonal properties were used in the first two solutions, and unstructured meshes with different intensities were used in the others. In Figure 7(a), the lengths of the elements in the mesh consisting of truss elements derived from surface with quadrilateral elements formed entirely of orthogonal grids in the plan differ only in the hill region. Theoretically, the lengths of the paths consisting of orthogonal lines between two points in the plane are the same, but the lengths of the paths are slightly longer due to the slope only in the region around the hill and its immediate vicinity. For this reason, it is not possible to obtain a single shortest path in the analysis made by stretching the numerical model between two



points.

In Figure 7(b), a surface mesh with a similar orthogonal grid formation in plan and consisting of isosceles right triangle elements was transformed into a mesh of truss elements. Since the orientation of the diagonal truss elements, which were not available in the previous system, is parallel to the direction connecting the two points, it was quite easy to determine the shortest path. However, if the additional diagonal elements were in the direction opposite to the current orientation, it would not have been possible to obtain the results so well.

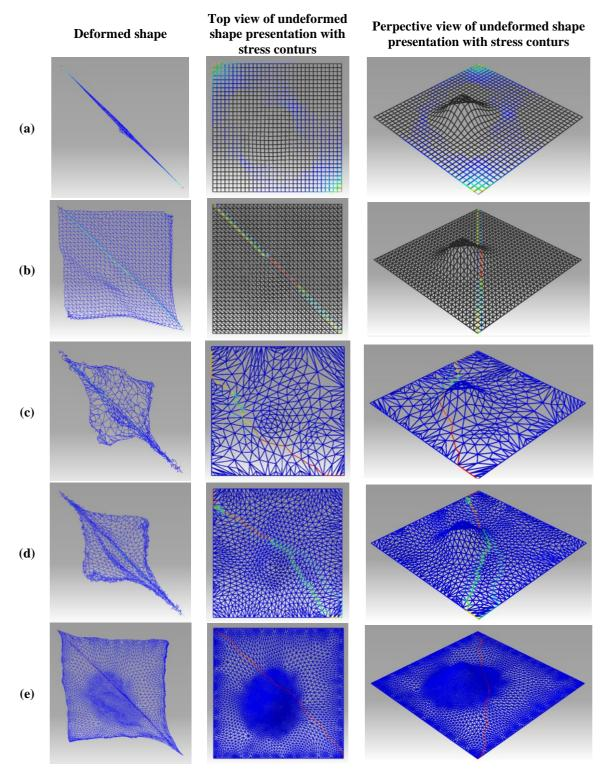


Figure 7: Shortest path solutions obtained from models with different mesh types



In Figure 7(c), (d) and (e), the naturalness of the solution paths presented by the models with different densities of unstructured meshes and their suitability to the original terrain increased depending on the increase in mesh intensity. Regardless of mesh intensity in the limitations of above meshes, it can be said that the performance of unstructured meshes is generally better in this problem. It should not be forgotten that there are mesh formations produced with very different techniques, apart from the meshes presented in Figure 7.

Geographical application examples

The applications that were presented as an example problem and that wanted to determine the shortest distance between two points in a certain geographical region were also presented within the scope of the study. In the first example below, in the determination of the shortest path, a solution was obtained as if dealing with a geometry problem without considering obstacles, slopes, etc. that cannot be crossed for any vehicle.

In the first example, the points where the shortest path between them is desired are located on both sides of a valley, as seen in Figure 8 (a). The finite element model of the terrain, based on geographical data, consists of triangular surface elements (Figure 8(b)). The solution region was determined based on the stress, deformation and position values that occur by moving the points of interest of the finite element mesh away from each other (Figure 8 (c)). Any of these evaluation criteria can be used alone as evaluation criteria in flexible systems. The obtained shortest path solution set is presented in Figure 8(d) on the undeformed finite element mesh. Since surface elements are used in the analysis, a region was found as the solution set, and if desired, the region can be narrowed by refinement of the stress scale until it turns into a thin line or by a more direct post-processing approach.



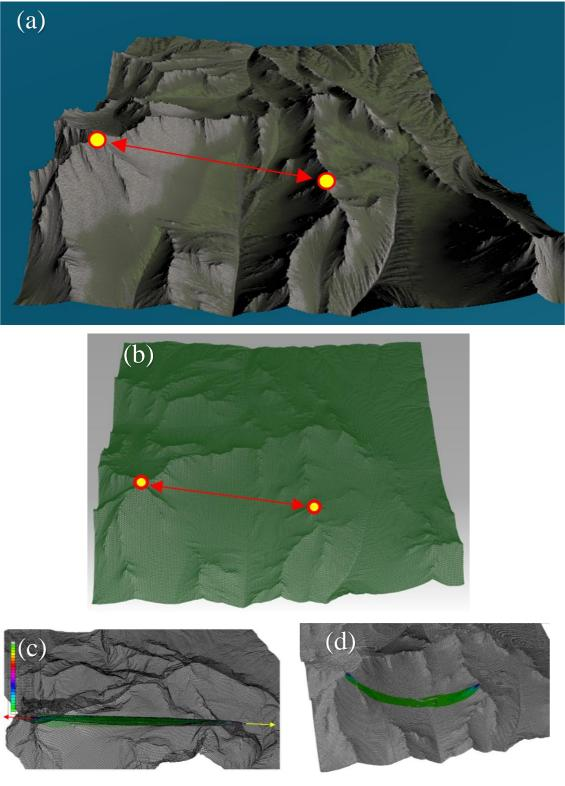


Figure 8: shortest path solution on terrain by using surface elements

In Figure 9, although the terrain and points of interest in Figure 8 are the same, in the analysis to be made in this part, some restrictions were created for the route that the shortest path between two points will pass through. Unlike the situation in Figure 8, where the shortest path region can be found predictably easily over a direct geographic connection, as in Figure 8, this example is set to show the constraints of the regions where the route can pass during the determination of the shortest path and to present the solution that the



proposed approach can reveal. In this context, the terrain was flooded up to a certain height and the area created by the regions that could be used in the solution was reduced. Similar to the explanation above, an additional example of the practical applications of reducing the area that the route can pass through is the situation where an unmanned land vehicle will encounter, such as certain slopes, swampy and bush areas, which impede the progress of the vehicle.

With the proposed approach, the method to be used to solve such a problem is to remove the regions that cannot be used as a route from the finite element mesh and use the remaining part in the analysis. The two points in question are marked in Figure 9(a) and the solution is based on the finite element model created by using membrane elements. For this purpose, as in the previous examples, the terrain was modeled with membrane elements, allowing it to behave like a fabric, and the points were separated from each other until a tense and linear line was formed between the two points, as seen in Figure 9(b). In Figure 9(b) the final stress state of the simulation is superimposed on the original geometry of the terrain (Figure 9(c)) to see the placement of the line on the ordinary state of the terrain, which may not be clearly distinguishable on the deformed shape (Figure 9(c)). Due to the element type used, a region with a certain area connecting the two points is determined as the region through which the shortrest path will pass, and if desired, the said region can be further narrowed as mentioned before.

In Figure 9(d), it is determined by using a finite element model created with truss elements, as in Figure 4(a) and Figure 7, in order to determine the desired route with lower computational cost and linear lines instead a region. As it can be seen more clearly from Figure 9(e), which is the close view image, since the finite element mesh is created with the structured mesh technique, the solution line found, as in the previous examples, is highly affected by the finite element mesh and is somewhat incompatible with the natural surface of the land. This situation is clearly seen in Figure 7 in the study in which different meshes are compared. In this context, additional analyzes were made using a model with a finite element mesh created with the unstructured mesh technique in the region of interest. As can be clearly seen from Figure 9(d) and Figure 9(e), the regions that cannot be used as route region were removed from the images in order to focus on the results of the analyzes made using unstructured mesh (Figure 9(f), Figure 9(g)). When looking at the results for the region, the close view of which is presented in Figure 9(f) and the close view in Figure 9(g), although fewer elements are used, more suitable routes to the land surface were obtained compared to the analyzes made using structured mesh.

As a striking point in the results, in Figure 9(d) and Figure 9(e), three alternative routes stand out in the region on the left side of the land, and the middle one of these three routes offers the shortest path among them, due to the fact that it has the biggest stress and deformation (not shown numerically). However, since there is a very small distance difference between the other two alternative routes, they have not been removed from the images in order to be seen as options that can be used on alternative routes for different reasons.



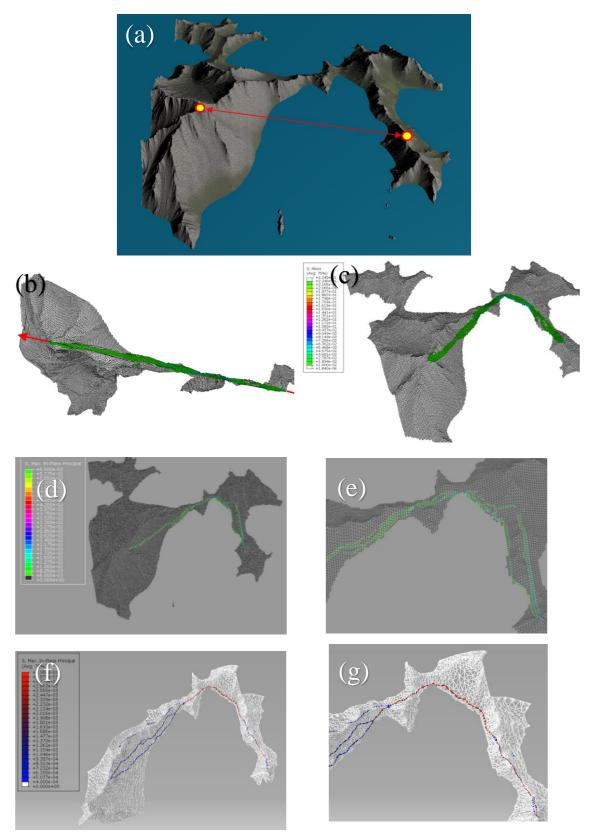


Figure 9: Shortest path solution on terrain by various elements and mesh structures



Results

In this study, various solutions based on mechanical analogies were proposed to find the shortest path between two points on a surface. The finite element method was used in realizing the mechanical analogies of flexible systems, and the results obtained by using various element types and meshes in the creation of the finite element models used in the solutions were compared.

In analyzes using surface elements, there is a solution region through which the shortest path must pass, depending on the surface properties, the mesh intensity, and the threshold values of the discriminating parameters used to determine the solution set. Regional solution sets can be easily reduced to a linear lines with post processing operations, but this study focuses directly on the results of primary analysis.

Another element type used in the analysis is truss elements, and it can be thought that the computational cost of truss elements is lower than the surface elements. Meshes of truss elements can be converted from various surface mesh types or constructed from data from various sources.

The results obtained show that the results obtained from the models in which truss elements are used in the analyzes related to the determination of the shortest paths are highly affected by forms of the meshes. In the comparative analyzes made in this context, it can be said that unstructured meshes generally perform better than structured meshes, based on the samples within the scope of the study.

Although primary analyzes are included in this study, it is clear that solution sets consisting of linear lines obtained by using truss elements can be made more suitable for the land by post-processing. It is obvious that the sensitivity will increase with the increase of mesh intensity, valid for both the meshes consisting of truss elements and surface elements. It should be noted that the increase in the intensity of mesh consisting of truss elements depends on the increase in the mesh intensity of the surfaces from which they are derived. Both models, in which surface elements and truss elements are used, have their own advantages and it is possible to choose the most suitable one according to the application area. As suggested in Altintas [144], the interaction property should not be used in the mechanical analogical model unless it is part of the original problem. In this way, constraints that are not contained in the original problem are not included in the problem. In the analyzes made with models created using truss elements, they were subjected to additional discretization process in order to avoid the emergence of rigid triangular structures that could hinder the appropriate results from being obtained [146].

The presented models, and especially the models consisting of truss elements, can be solved very quickly not only with the finite element method, but also with simulations based on rigid body dynamics (connected multiple rigid bodies etc.). In fact, such a procedure can theoretically be much faster and more effective than the analysis used with the finite element method, but in this study, the finite element method was used in order to include more mechanical parameters in the use of mechanical analogies and to understand the subject on a mechanical basis. On the other hand, it is clear that the meshes consisting of truss elements formed by the finite element method can also be solved by the methods of Graph theory. Considering the issue as an optimization problem, the problem can be solved with a similar approach based on mechanical analogy [146].

Finally, since the approaches presented in this report can be used with almost all current finite element based engineering software, it is thought to be valuable not only theoretically but also for practitioners.



REFERENCES

[1] Lanthier, Mark, Anil Maheshwari, and Jörg-Rüdiger Sack. "Shortest anisotropic paths on terrains". İçinde *International Colloquium on Automata, Languages, and Programming*, 524-33. Springer, 1999.

[2] Jun, Jae-Yun, Jean-Philippe Saut, and Faïz Benamar. "Pose Estimation-Based Path Planning for a Tracked Mobile Robot Traversing Uneven Terrains". *Robotics and Autonomous Systems* 75 (January 2016): 325-39. https://doi.org/10.1016/j.robot.2015.09.014.

[3] Duchoň, František, Andrej Babinec, Martin Kajan, Peter Beňo, Martin Florek, Tomáš Fico, and Ladislav Jurišica. "Path Planning with Modified a Star Algorithm for a Mobile Robot". *Procedia Engineering* 96 (2014): 59-69. <u>https://doi.org/10.1016/j.proeng.2014.12.098</u>.

[4] Brand, Michael, and Xiao-Hua Yu. "Autonomous robot path optimization using firefly algorithm". İçinde 2013 International Conference on Machine Learning and Cybernetics, 1028-32. Tianjin, China: IEEE, 2013. <u>https://doi.org/10.1109/ICMLC.2013.6890747</u>.

[5] Ni, Jianjun, Kang Wang, Haohao Huang, Liuying Wu, and Chengming Luo. "Robot path planning based on an improved genetic algorithm with variable length chromosome". İçinde 2016 12th International Conference on Natural Computation, Fuzzy Systems and Knowledge Discovery (ICNC-FSKD), 145-49. Changsha, China: IEEE, 2016. <u>https://doi.org/10.1109/FSKD.2016.7603165</u>.

[6] Patle, B.K., D.R.K. Parhi, A. Jagadeesh, and Sunil Kumar Kashyap. "Matrix-Binary Codes Based Genetic Algorithm for Path Planning of Mobile Robot". *Computers & Electrical Engineering* 67 (April 2018): 708-28. <u>https://doi.org/10.1016/j.compeleceng.2017.12.011</u>.

[7] Kareem Jaradat, Mohammad Abdel, Mohammad Al-Rousan, ve Lara Quadan. "Reinforcement Based Mobile Robot Navigation in Dynamic Environment". *Robotics and Computer-Integrated Manufacturing* 27, sy 1 (February 2011): 135-49. <u>https://doi.org/10.1016/j.rcim.2010.06.019</u>.

[8] Jaradat, Mohammad Abdel Kareem, Mohammad H. Garibeh, and Eyad A. Feilat. "Autonomous Mobile Robot Dynamic Motion Planning Using Hybrid Fuzzy Potential Field". *Soft Computing* 16, sy 1 (January 2012): 153-64. <u>https://doi.org/10.1007/s00500-011-0742-z</u>.

[9] Yen, Chih-Ta, and Ming-Feng Cheng. "A Study of Fuzzy Control with Ant Colony Algorithm Used in Mobile Robot for Shortest Path Planning and Obstacle Avoidance". *Microsystem Technologies* 24, sy 1 (January 2018): 125-35. <u>https://doi.org/10.1007/s00542-016-3192-9</u>.

[10] Lee, Hyoungki, Jongdae Jung, Kiwan Choi, Jiyoung Park, and Hyun Myung. "Fuzzy-Logic-Assisted Interacting Multiple Model (FLAIMM) for Mobile Robot Localization". *Robotics and Autonomous Systems* 60, sy 12 (December 2012): 1592-1606. <u>https://doi.org/10.1016/j.robot.2012.09.018</u>.

[11] Abd Algfoor, Zeyad, Mohd Shahrizal Sunar, and Hoshang Kolivand. "A Comprehensive Study on Pathfinding Techniques for Robotics and Video Games". *International Journal of Computer Games Technology* 2015 (2015): 1-11. <u>https://doi.org/10.1155/2015/736138</u>.

[12] Roy, Sasanka, Sachin Lodha, Sandip Das, and A. Maheswari. "Approximate shortest descent path on a terrain", 2007.

[13] Ahmed, Mustaq, Anil Maheshwari, Subhas C. Nandy, and Sasanka Roy. "On the number of shortest descending paths on the surface of a convex terrain". *Journal of Discrete Algorithms* 9, sy 2 (2011): 182-89.

[14] Roy, Sasanka, Sandip Das, and Subhas C. Nandy. "Shortest monotone descent path problem in polyhedral terrain". *Computational Geometry* 37, sy 2 (2007): 115-33.

[15] Green, Alexander, David Rye, and Hugh Durrant-Whyte. "Vehicle planning in unstructured environments". İçinde *Infotech@ Aerospace*, 7097, 2005.

[16] Hoy, Michael, Alexey S. Matveev, and Andrey V. Savkin. "Algorithms for collision-free navigation of mobile robots in complex cluttered environments: a survey". *Robotica* 33, sy 3 (2015): 463-97.

[17] Shi, Pu, and Yujie Cui. "Dynamic path planning for mobile robot based on genetic algorithm in unknown environment". İçinde 2010 Chinese control and decision conference, 4325-29. IEEE, 2010.

[18] Howard, Thomas M., and Alonzo Kelly. "Optimal Rough Terrain Trajectory Generation for Wheeled Mobile Robots". *The International Journal of Robotics Research* 26, sy 2 (February 2007): 141-66. https://doi.org/10.1177/0278364906075328.

[19] Acar, Ercan U., Howie Choset, Yangang Zhang, and Mark Schervish. "Path Planning for Robotic Demining: Robust Sensor-Based Coverage of Unstructured Environments and Probabilistic Methods". *The International Journal of Robotics Research* 22, sy 7-8 (July 2003): 441-66. https://doi.org/10.1177/02783649030227002.

[20] Carsten, Joseph, Arturo Rankin, Dave Ferguson, and Anthony Stentz. "Global Planning on the Mars Exploration Rovers: Software Integration and Surface Testing". *Journal of Field Robotics* 26, sy 4 (2009): 337-57. <u>https://doi.org/10.1002/rob.20287</u>.

[21] Carsten, Joseph, Arturo Rankin, Dave Ferguson, and Anthony Stentz. "Global Path Planning on Board



the Mars Exploration Rovers". İçinde 2007 IEEE Aerospace Conference, 1-11, 2007. https://doi.org/10.1109/AERO.2007.352683.

[22] Trease, Brian, Raymond Arvidson, Randel Lindemann, Keith Bennett, Feng Zhou, Karl Iagnemma, Carmine Senatore, and Lauren Van Dyke. "Dynamic Modeling and Soil Mechanics for Path Planning of the Mars Exploration Rovers", 755-65. American Society of Mechanical Engineers Digital Collection, 2012. https://doi.org/10.1115/DETC2011-47896.

[23] Volpe, R. "Rover functional autonomy development for the mars mobile science laboratory". 2003 IEEE Aerospace Conference Proceedings (Cat. No.03TH8652), 2003. https://doi.org/10.1109/AERO.2003.1235474.

[24] Biesiadecki, J.J., and M.W. Maimone. "The Mars Exploration Rover Surface Mobility Flight Software: Driving Ambition". İçinde 2006 IEEE Aerospace Conference, 1-15. Big Sky, MT, USA: IEEE, 2006. https://doi.org/10.1109/AERO.2006.1655723.

[25] Biesiadecki, Jeffrey J., P. Chris Leger, and Mark W. Maimone. "Tradeoffs Between Directed and Autonomous Driving on the Mars Exploration Rovers". *The International Journal of Robotics Research* 26, sy 1 (January 2007): 91-104. <u>https://doi.org/10.1177/0278364907073777</u>.

[26] Maimone, M., P. Leger, and J. Biesiadecki. "Overview of the Mars Exploration Rovers' Autonomous Mobility and Vision Capabilities", 2007.

[27] Ishigami, Genya, Keiji Nagatani, and Kazuya Yoshida. "Path Planning for Planetary Exploration Rovers and Its Evaluation based on Wheel Slip Dynamics". İçinde *Proceedings 2007 IEEE International Conference on Robotics and Automation*, 2361-66. Rome, Italy: IEEE, 2007. https://doi.org/10.1109/ROBOT.2007.363672.

[28] Ingrand, Félix, Simon Lacroix, Solange Lemai-Chenevier, and Frederic Py. "Decisional Autonomy of Planetary Rovers". *Journal of Field Robotics* 24, sy 7 (July 2007): 559-80. https://doi.org/10.1002/rob.20206.

[29] Brondani, Juliana R., Luis A. L. Silva, Mateus B. Rutzig, Cesar T. Pozzer, Raul C. Nunes, João B. Martins, and Edison P. de Freitas. "Semi-Autonomous Navigation for Virtual Tactical Simulations in the Military Domain": İçinde *Proceedings of 8th International Conference on Simulation and Modeling Methodologies, Technologies and Applications*, 443-50. Porto, Portugal: SCITEPRESS - Science and Technology Publications, 2018. <u>https://doi.org/10.5220/0006863104430450</u>.

[30] Stenning, B, and T D Barfoot. "Path planning with variable-fidelity terrain assessment". İçinde 2010 IEEE/RSJ International Conference on Intelligent Robots and Systems, 300-306. Taipei: IEEE, 2010. https://doi.org/10.1109/IROS.2010.5652621.

[31] Koenig, S., and M. Likhachev. "Fast replanning for navigation in unknown terrain". *IEEE Transactions on Robotics* 21, sy 3 (June 2005): 354-63. <u>https://doi.org/10.1109/TRO.2004.838026</u>.

[32] Dugarjav, Batsaikhan, Soon-Geul Lee, Donghan Kim, Jong Hyeong Kim, and Nak Young Chong. "Scan Matching Online Cell Decomposition for Coverage Path Planning in an Unknown Environment". *International Journal of Precision Engineering and Manufacturing* 14, sy 9 (September 2013): 1551-58. <u>https://doi.org/10.1007/s12541-013-0209-5</u>.

[33] Brondani, Juliana R., Luis A. L. Silva, Mateus B. Rutzig, Cesar T. Pozzer, Raul C. Nunes, João B. Martins, and Edison P. de Freitas. "Semi-Autonomous Navigation for Virtual Tactical Simulations in the Military Domain": İçinde *Proceedings of 8th International Conference on Simulation and Modeling Methodologies, Technologies and Applications*, 443-50. Porto, Portugal: SCITEPRESS - Science and Technology Publications, 2018. <u>https://doi.org/10.5220/0006863104430450</u>.

[34] Chmielewski, Mariusz, Jakub Kedzior, Piotr Stapor, and Marcin Kukielka. "High Detail Terrain Models and Multiresolution Path Finding Algorithms for Border Guard Constructive Simulator. A Study of Effective Movement Algorithms in High Resolution Simulation Environment". İçinde 2017 Fourth International Conference on Mathematics and Computers in Sciences and in Industry (MCSI), 270-80. Corfu: IEEE, 2017. https://doi.org/10.1109/MCSI.2017.51.

[35] Wei, Xiangzhi, and Ajay Joneja. "An Improved Algorithm for the Shortest Descending Path on a Convex Terrain". *Journal of Discrete Algorithms* 19 (March 2013): 52-56. https://doi.org/10.1016/j.jda.2012.12.001.

[36] Patle, B.K., Anish Pandey, A. Jagadeesh, and D.R. Parhi. "Path Planning in Uncertain Environment by Using Firefly Algorithm". *Defence Technology* 14, sy 6 (December 2018): 691-701. https://doi.org/10.1016/j.dt.2018.06.004.

[37] Ahmed, Mustaq, Sandip Das, Sachin Lodha, Anna Lubiw, Anil Maheshwari, and Sasanka Roy. "Approximation Algorithms for Shortest Descending Paths in Terrains". *Journal of Discrete Algorithms* 8, sy 2 (June 2010): 214-30. <u>https://doi.org/10.1016/j.jda.2009.05.001</u>.

[38] Kuo, Ping-Huan, Tzuu-Hseng S. Li, Guan-Yu Chen, Ya-Fang Ho, and Chih-Jui Lin. "A Migrant-Inspired Path Planning Algorithm for Obstacle Run Using Particle Swarm Optimization, Potential Field Navigation, and Fuzzy Logic Controller". *The Knowledge Engineering Review* 32 (2017): e5. https://doi.org/10.1017/S0269888916000151.

[39] Patle, B.K., Anish Pandey, A. Jagadeesh, and D.R. Parhi. "Path Planning in Uncertain Environment by





P a g e | 23

Using Firefly Algorithm". *Defence Technology* 14, sy 6 (December 2018): 691-701. https://doi.org/10.1016/j.dt.2018.06.004.

[40] Brondani, Juliana Rubenich, Luis Alvaro de Lima Silva, Eliakim Zacarias, and Edison Pignaton de Freitas. "Pathfinding in Hierarchical Representation of Large Realistic Virtual Terrains for Simulation Systems". *Expert Systems with Applications* 138 (December 2019): 112812. https://doi.org/10.1016/j.eswa.2019.07.029.

[41] Moet, Esther, Marc van Kreveld, and A. Frank van der Stappen. "On Realistic Terrains". Içinde *Proceedings of the Twenty-Second Annual Symposium on Computational Geometry - SCG '06*, 177. Sedona, Arizona, USA: ACM Press, 2006. <u>https://doi.org/10.1145/1137856.1137885</u>.

[42] Kageura, Masaru, and Kenji Shimada. "Finding the Shortest Path on a Polyhedral Surface and Its Application to Quality Assurance of Electric Components". *Journal of Mechanical Design* 126, sy 6 (01 November 2004): 1017-26. <u>https://doi.org/10.1115/1.1814386</u>.

[43] Sud, Avneesh, Erik Andersen, Sean Curtis, Ming Lin, and Dinesh Manocha. "Real-time Path Planning for Virtual Agents in Dynamic Environments". İçinde 2007 IEEE Virtual Reality Conference, 91-98. Charlotte, NC, USA: IEEE, 2007. <u>https://doi.org/10.1109/VR.2007.352468</u>.

[44] Dolgov, D. "Practical Search Techniques in Path Planning for Autonomous Driving", 2008.

[45] Dolgov, Dmitri, Sebastian Thrun, Michael Montemerlo, and James Diebel. "Practical search techniques in path planning for autonomous driving". *Ann Arbor* 1001, sy 48105 (2008): 18-80.

[46] Anguelov, Bobby. "Video game pathfinding and improvements to discrete search on grid-based maps". University of Pretoria, 2011.

[47] Shah, Brual C., and Satyandra K. Gupta. "Speeding up A* search on visibility graphs defined over quadtrees to enable long distance path planning for unmanned surface vehicles". İçinde *Twenty-Sixth International Conference on Automated Planning and Scheduling*, 2016.

[48] Pastore, Juan I., Emilce G. Moler, and Virginia L. Ballarin. "Segmentation of brain magnetic resonance images through morphological operators and geodesic distance". *Digital Signal Processing* 15, sy 2 (2005): 153-60.

[49] Zou, Shuli, Taorong Qiu, Peifan Huang, Haowen Luo, and Xiaoming Bai. "The functional brain network based on the combination of shortest path tree and its application in fatigue driving state recognition and analysis of the neural mechanism of fatigue driving". *Biomedical Signal Processing and Control* 62 (2020): 102129.

[50] Balasubramanian, Mukund, Jonathan R. Polimeni, and Eric L. Schwartz. "Near-isometric flattening of brain surfaces". *Neuroimage* 51, sy 2 (2010): 694-703.

[51] Deschamps, Thomas, and Laurent D. Cohen. "Fast Extraction of Minimal Paths in 3D Images and Applications to Virtual Endoscopy". *Medical Image Analysis* 5, sy 4 (December 2001): 281-99. https://doi.org/10.1016/S1361-8415(01)00046-9.

[52] Wang, Yongmei, Bradley S. Peterson, and Lawrence H. Staib. "3D brain surface matching based on geodesics and local geometry". *Computer Vision and Image Understanding* 89, sy 2-3 (2003): 252-71.

[52] Brondani, Juliana R., Edison P. de Freitas, and Luis A.L. Silva. "A Task-Oriented and Parameterized (Semi) Autonomous Navigation Framework for the Development of Simulation Systems". *Procedia Computer Science* 112 (2017): 534-43. <u>https://doi.org/10.1016/j.procs.2017.08.161</u>.

[53] Pelechano, Nuria, and Carlos Fuentes. "Hierarchical Path-Finding for Navigation Meshes (HNA*)". *Computers & Graphics* 59 (October 2016): 68-78. <u>https://doi.org/10.1016/j.cag.2016.05.023</u>.

[54] Serin, Ekrem, Serdar Hasan Adali, and Selim Balcisoy. "Automatic Path Generation for Terrain Navigation". *Computers & Graphics* 36, sy 8 (December 2012): 1013-24. https://doi.org/10.1016/j.cag.2012.08.006.

[55] Helmick, Daniel, Anelia Angelova, and Larry Matthies. "Terrain Adaptive Navigation for Planetary Rovers". *Journal of Field Robotics* 26, sy 4 (April 2009): 391-410. <u>https://doi.org/10.1002/rob.20292</u>.

[56] Gancet, J., and S. Lacroix. "PG2P: a perception-guided path planning approach for long range autonomous navigation in unkown natural environments". İçinde *Proceedings 2003 IEEE/RSJ International Conference on Intelligent Robots and Systems (IROS 2003) (Cat. No.03CH37453)*, 3:2992-97. Las Vegas, Nevada, USA: IEEE, 2003. <u>https://doi.org/10.1109/IROS.2003.1249326</u>.

[57] Gonzalez, Ramon, Marius Kloetzer, and Cristian Mahulea. "Comparative study of trajectories resulted from cell decomposition path planning approaches". İçinde 2017 21st International Conference on System Theory, Control and Computing (ICSTCC), 49-54. Sinaia: IEEE, 2017. https://doi.org/10.1109/ICSTCC.2017.8107010.

[58] Stepanov, Alexander, and James MacGregor Smith. "Modeling Wildfire Propagation with Delaunay Triangulation and Shortest Path Algorithms". *European Journal of Operational Research* 218, sy 3 (May 2012): 775-88. <u>https://doi.org/10.1016/j.ejor.2011.11.031</u>.

[59] Hajian, Mohammad, Emanuel Melachrinoudis, and Peter Kubat. "Modeling Wildfire Propagation with the Stochastic Shortest Path: A Fast Simulation Approach". *Environmental Modelling & Software* 82 (August 2016): 73-88. <u>https://doi.org/10.1016/j.envsoft.2016.03.012</u>.

[60] Kumar, Asit, Priyadarshi Biplab Kumar, and Dayal R. Parhi. "Intelligent Navigation of Humanoids in



Cluttered Environments Using Regression Analysis and Genetic Algorithm". *Arabian Journal for Science and Engineering* 43, sy 12 (December 2018): 7655-78. <u>https://doi.org/10.1007/s13369-018-3157-7</u>.

[61] Brand, Michael, and Xiao-Hua Yu. "Autonomous robot path optimization using firefly algorithm". İçinde 2013 International Conference on Machine Learning and Cybernetics, 1028-32. Tianjin, China: IEEE, 2013. <u>https://doi.org/10.1109/ICMLC.2013.6890747</u>.

[62] Patle, B.K., Dayal R. Parhi, A. Jagadeesh, and Sunil Kumar Kashyap. "On Firefly Algorithm: Optimization and Application in Mobile Robot Navigation". *World Journal of Engineering* 14, sy 1 (13 February 2017): 65-76. <u>https://doi.org/10.1108/WJE-11-2016-0133</u>.

[63] Kim, Hue-Chan, Je-Seok Kim, Yong-Kwan Ji, and Jahng-Hyon Park. "Path Planning of Swarm Mobile Robots Using Firefly Algorithm". *Journal of Institute of Control, Robotics and Systems* 19, sy 5 (01 May 2013): 435-41. <u>https://doi.org/10.5302/J.ICROS.2013.13.9008</u>.

[64] Tighzert, Lyes, Cyril Fonlupt, and Boubekeur Mendil. "A Set of New Compact Firefly Algorithms". *Swarm and Evolutionary Computation* 40 (June 2018): 92-115. https://doi.org/10.1016/j.swevo.2017.12.006.

[65] Liu, Jianhua, Jianguo Yang, Huaping Liu, Xingjun Tian, and Meng Gao. "An Improved Ant Colony Algorithm for Robot Path Planning". *Soft Computing* 21, sy 19 (October 2017): 5829-39. https://doi.org/10.1007/s00500-016-2161-7.

[66] Purian, Fatemeh Khosravi, and Ehsan Sadeghian. "Mobile robots path planning using ant colony optimization and Fuzzy Logic algorithms in unknown dynamic environments". İçinde 2013 International Conference on Control, Automation, Robotics and Embedded Systems (CARE), 1-6. Jabalpur, India: IEEE, 2013. https://doi.org/10.1109/CARE.2013.6733718.

[67] Brand, Michael, Michael Masuda, Nicole Wehner, and Xiao-Hua Yu. "Ant Colony Optimization algorithm for robot path planning". İçinde 2010 International Conference On Computer Design and Applications, V3-436-V3-440. Qinhuangdao, China: IEEE, 2010. https://doi.org/10.1109/ICCDA.2010.5541300.

[68] Gao, M., Liu, Y.-A., Zhang, Q., 2012. Application of improved ant colony algorithm to route planning of anti-ship missile. Journal of Computer Applications 9.

[69] Liu, Wei, Ben Niu, Hanning Chen, and Yunlong Zhu. "Robot Path Planning Using Bacterial Foraging Algorithm". *Journal of Computational and Theoretical Nanoscience* 10, sy 12 (01 December 2013): 2890-96. <u>https://doi.org/10.1166/jctn.2013.3296</u>.

[70] Liang, Xiao-dan, Liang-yu Li, Ji-gang Wu, and Han-ning Chen. "Mobile Robot Path Planning Based on Adaptive Bacterial Foraging Algorithm". *Journal of Central South University* 20, sy 12 (December 2013): 3391-3400. <u>https://doi.org/10.1007/s11771-013-1864-5</u>.

[71] Abbas, Nizar Hadi, and Farah Mahdi Ali. "Path Planning of an Autonomous Mobile Robot using Enhanced Bacterial Foraging Optimization Algorithm". *Al-Khwarizmi Engineering Journal* 12, sy 4 (18 December 2017): 26-35. <u>https://doi.org/10.22153/kej.2016.01.001</u>.

[72] Bhattacharjee, Preetha, Pratyusha Rakshit, Indrani Goswami, Amit Konar, and Atulya K. Nagar. "Multi-robot path-planning using artificial bee colony optimization algorithm". İçinde 2011 Third World Congress on Nature and Biologically Inspired Computing, 219-24. Salamanca, Spain: IEEE, 2011. https://doi.org/10.1109/NaBIC.2011.6089601.

[73] Liang, Jun-Hao, and Ching-Hung Lee. "Efficient Collision-Free Path-Planning of Multiple Mobile Robots System Using Efficient Artificial Bee Colony Algorithm". *Advances in Engineering Software* 79 (January 2015): 47-56. <u>https://doi.org/10.1016/j.advengsoft.2014.09.006</u>.

[74] Bhagade, Ashita S., and V. Puranik. "Artificial Bee Colony (ABC) Algorithm for Vehicle Routing Optimization Problem", 2012.

[75] Li, Bai, Li-gang Gong, and Wen-lun Yang. "An Improved Artificial Bee Colony Algorithm Based on Balance-Evolution Strategy for Unmanned Combat Aerial Vehicle Path Planning". *The Scientific World Journal* 2014 (2014): 1-10. <u>https://doi.org/10.1155/2014/232704</u>.

[76] Mohanty, Prases K., and Dayal R. Parhi. "Optimal Path Planning for a Mobile Robot Using Cuckoo Search Algorithm". *Journal of Experimental & Theoretical Artificial Intelligence* 28, sy 1-2 (03 March 2016): 35-52. <u>https://doi.org/10.1080/0952813X.2014.971442</u>.


[77] Mohanty, Prases K., and Dayal R. Parhi. "A New Hybrid Optimization Algorithm for Multiple Mobile Robots Navigation Based on the CS-ANFIS Approach". *Memetic Computing* 7, sy 4 (December 2015): 255-73. <u>https://doi.org/10.1007/s12293-015-0160-3</u>.

[78] Ni, Jianjun, Xiahong Yin, Junfeng Chen, and Xinyun Li. "An improved shuffled frog leaping algorithm for robot path planning". İçinde 2014 10th International Conference on Natural Computation (ICNC), 545-49. Xiamen: IEEE, 2014. <u>https://doi.org/10.1109/ICNC.2014.6975893</u>.

[79] Hidalgo-Paniagua, Alejandro, Miguel A. Vega-Rodríguez, Joaquín Ferruz, and Nieves Pavón. "MOSFLA-MRPP: Multi-Objective Shuffled Frog-Leaping Algorithm Applied to Mobile Robot Path Planning". *Engineering Applications of Artificial Intelligence* 44 (September 2015): 123-36. https://doi.org/10.1016/j.engappai.2015.05.011.

[80] Luo, Jianping, and Min-Rong Chen. "Improved Shuffled Frog Leaping Algorithm and Its Multi-Phase





Page | 25

Model for Multi-Depot Vehicle Routing Problem". *Expert Systems with Applications* 41, sy 5 (April 2014): 2535-45. <u>https://doi.org/10.1016/j.eswa.2013.10.001</u>.

[81] Mohanty, Prases K., and Dayal R. Parhi. "A New Efficient Optimal Path Planner for Mobile Robot Based on Invasive Weed Optimization Algorithm". *Frontiers of Mechanical Engineering* 9, sy 4 (December 2014): 317-30. <u>https://doi.org/10.1007/s11465-014-0304-z</u>.

[82] Beck, James M., Rida T. Farouki, and John K. Hinds. "Surface analysis methods". *IEEE Computer Graphics and Applications* 6, sy 12 (1986): 18-36.

[83] Bliss, Gilbert Ames. "The geodesic lines on the anchor ring". *The Annals of Mathematics* 4, sy 1 (1902): 1-21.

[84] Manfredo, P. do. do Carmo. Differential geometry of curves and surfaces. Prentice Hall, 1976.

[85] Ferziger, J. H. "Numerical Methods for Engineering Applications John Wiley & Sons". *New York*, 1981.

[86] Keller, H. B. "Numerical Methods for Two-Point Boundary-Value Problems, Blaisdell Publ". Co., Waltham, Massachusetts, 1968, 61-68.

[87] Kimmel, Ron, Arnon Amir, and Alfred M. Bruckstein. "Finding shortest paths on surfaces using level sets propagation". *IEEE Transactions on Pattern Analysis and Machine Intelligence* 17, sy 6 (1995): 635-40.

[88] Walker, A. G. "E. Kreyszig, Differential Geometry (Mathematical Expositions No. 11, Toronto, and Oxford University Press, 1959), Pp. Xiv + 352, 48s." *Proceedings of the Edinburgh Mathematical Society* 12, sy 3 (June 1961): 164-65. <u>https://doi.org/10.1017/S0013091500002881</u>.

[89] Munchmeyer, F. C., and Robert Haw. "Applications of differential geometry to ship design". *Proceedings of Computer Applications in the Automation of Shipyard Operation and Ship Design IV* 9 (1982): 183-96.

[90] Patrikalakis, N. M., and L. Bardis. "Offsets of curves on rational B-spline surfaces". *Engineering with Computers* 5, sy 1 (1989): 39-46.

[91] Sneyd, James, and Charles S. Peskin. "Computation of geodesic trajectories on tubular surfaces". *SIAM journal on scientific and statistical computing* 11, sy 2 (1990): 230-41.

[92] Struik, Dirk Jan. "Outline of a history of differential geometry (II)". Isis 20, sy 1 (1933): 161-91.

[93] Bompiani, E. "DJ Struik, Lectures on classical differential geometry". *Bulletin of the American Mathematical Society* 57, sy 2 (1951): 154-55.

[94] Crane, Keenan, Marco Livesu, Enrico Puppo, and Yipeng Qin. "A Survey of Algorithms for Geodesic Paths and Distances". *arXiv preprint arXiv:2007.10430*, 2020.

[95] Bose, Prosenjit, Anil Maheshwari, Chang Shu, and Stefanie Wuhrer. "A survey of geodesic paths on 3D surfaces". *Computational Geometry* 44, sy 9 (2011): 486-98.

[96] Sharir, Micha, and Amir Schorr. "On shortest paths in polyhedral spaces". *SIAM Journal on Computing* 15, sy 1 (1986): 193-215.

[97] Mount, David M. "On Finding Shortest Paths on Convex Polyhedra." Maryland Univ College Park Center For Automation Research, 1985.

[98] O'Rourke, Joseph, Subhash Suri, and Heather Booth. "Shortest paths on polyhedral surfaces". İçinde Annual Symposium on Theoretical Aspects of Computer Science, 243-54. Springer, 1985.

[99] Varadarajan, Kasturi R., and Pankaj K. Agarwal. "Approximating shortest paths on a nonconvex polyhedron". *SIAM Journal on Computing* 30, sy 4 (2000): 1321-40.

[100] Kanai, Takashi, and Hiromasa Suzuki. "Approximate shortest path on a polyhedral surface and its applications". *Computer-Aided Design* 33, sy 11 (2001): 801-11.

[101] Roy, Sasanka, Sandip Das, and Subhas C. Nandy. "Shortest monotone descent path problem in polyhedral terrain". *Computational Geometry* 37, sy 2 (2007): 115-33.

[102] Lanthier, Mark, Anil Maheshwari, and J.-R. Sack. "Approximating shortest paths on weighted polyhedral surfaces". *Algorithmica* 30, sy 4 (2001): 527-62.

[103] Novotni, Marcin, and Reinhard Klein. "Gomputing geodesic distances on triangular meshes", 2002.

[104] Cao, L., Zhao, J., Xu, J., Chen, S., Liu, G., Xin, S., Zhou, Y., He, Y., 2020. Computing Smooth Quasigeodesic Distance Field (QGDF) with Quadratic Programming. Computer-Aided Design 127, 102879. https://doi.org/10.1016/j.cad.2020.102879

[105] Calla, Luciano A. Romero, Lizeth J. Fuentes Perez, and Anselmo A. Montenegro. "A minimalistic approach for fast computation of geodesic distances on triangular meshes". *Computers & Graphics* 84 (2019): 77-92.

[106] Quynh, Dao TP, Ying He, Shi-Qing Xin, and Zhonggui Chen. "An intrinsic algorithm for computing geodesic distance fields on triangle meshes with holes". *Graphical models* 74, sy 4 (2012): 209-20.

[107] Wang, Xiaoning, Zheng Fang, Jiajun Wu, Shi-Qing Xin, and Ying He. "Discrete geodesic graph (DGG) for computing geodesic distances on polyhedral surfaces". *Computer Aided Geometric Design* 52 (2017): 262-84.

[108] Balasubramanian, Mukund, Jonathan R. Polimeni, and Eric L. Schwartz. "Exact Geodesics and



Shortest Paths on Polyhedral Surfaces". *IEEE Transactions on Pattern Analysis & Machine Intelligence* 31, sy 06 (2009): 1006-16.

[109] Liu, Yong-Jin, Qian-Yi Zhou, and Shi-Min Hu. "Handling degenerate cases in exact geodesic computation on triangle meshes". *The Visual Computer* 23, sy 9 (2007): 661-68.

[110] Xin, Shi-Qing, Ying He, and Chi-Wing Fu. "Efficiently computing exact geodesic loops within finite steps". *IEEE transactions on visualization and computer graphics* 18, sy 6 (2011): 879-89.

[111] Xin, Shi-Qing, and Guo-Jin Wang. "Efficiently determining a locally exact shortest path on polyhedral surfaces". *Computer-Aided Design* 39, sy 12 (2007): 1081-90.

[112] Surazhsky, Vitaly, Tatiana Surazhsky, Danil Kirsanov, Steven J. Gortler, and Hugues Hoppe. "Fast exact and approximate geodesics on meshes". *ACM transactions on graphics (TOG)* 24, sy 3 (2005): 553-60.

[113] Patle, B. K., and L. Babu. "G., Pandey, A., Parhi, DRK, Jagadeesh". *A review: On path planning strategies for navigation of mobile robot. Defence Technology* 15, sy 4 (2019): 582-606.

[114] Yang, Liang, Juntong Qi, Dalei Song, Jizhong Xiao, Jianda Han, and Yong Xia. "Survey of robot 3D path planning algorithms". *Journal of Control Science and Engineering* 2016 (2016).

[115] Ferguson, Dave, and Anthony Stentz. "The delayed D* algorithm for efficient path replanning". İçinde *Proceedings of the 2005 IEEE international conference on robotics and automation*, 2045-50. IEEE, 2005. [116] Han, Du-Hyun, Yeong-Dae Kim, and Ju-Yong Lee. "Multiple-Criterion Shortest Path Algorithms for Global Path Planning of Unmanned Combat Vehicles". *Computers & Industrial Engineering* 71 (May 2014): 57-69. <u>https://doi.org/10.1016/j.cie.2014.02.013</u>.

[117] Bae, Kyung-Yeol, Yeong-Dae Kim, and Jun-Hee Han. "Finding a Risk-Constrained Shortest Path for an Unmanned Combat Vehicle". *Computers & Industrial Engineering* 80 (February 2015): 245-53. https://doi.org/10.1016/j.cie.2014.12.016.

[118] Park, Chul-Hwan, Yeong-Dae Kim, and BongJoo Jeong. "Heuristics for Determining a Patrol Path of an Unmanned Combat Vehicle". *Computers & Industrial Engineering* 63, sy 1 (August 2012): 150-60. https://doi.org/10.1016/j.cie.2012.02.007.

[119] Nabbe, Bart, and Martial Hebert. "Extending the Path-Planning Horizon". *The International Journal of Robotics Research* 26, sy 10 (October 2007): 997-1024. <u>https://doi.org/10.1177/0278364907084100</u>.

[120] Syed, Usman Ahmed, Faraz Kunwar, and Mazhar Iqbal. "Guided Autowave Pulse Coupled Neural Network (GAPCNN) Based Real Time Path Planning and an Obstacle Avoidance Scheme for Mobile Robots". *Robotics and Autonomous Systems* 62, sy 4 (April 2014): 474-86. https://doi.org/10.1016/j.robot.2013.12.004.

[121] Quiñonez, Yadira, Mario Ramirez, Carmen Lizarraga, Iván Tostado, and Juan Bekios. "Autonomous Robot Navigation Based on Pattern Recognition Techniques and Artificial Neural Networks". İçinde *Bioinspired Computation in Artificial Systems*, editör José Manuel Ferrández Vicente, José Ramón Álvarez-Sánchez, Félix de la Paz López, Fco. Javier Toledo-Moreo, and Hojjat Adeli, 9108:320-29. Lecture Notes in Computer Science. Cham: Springer International Publishing, 2015. <u>https://doi.org/10.1007/978-3-319-18833-1_34</u>.

[122] Rajput, Utkarsh, and Madhu Kumari. "Mobile robot path planning with modified ant colony optimisation". *International Journal of Bio-Inspired Computation* 9, sy 2 (01 January 2017): 106-13. https://doi.org/10.1504/IJBIC.2017.083133.

[123] Contreras-Cruz, Marco A., Victor Ayala-Ramirez, and Uriel H. Hernandez-Belmonte. "Mobile Robot Path Planning Using Artificial Bee Colony and Evolutionary Programming". *Applied Soft Computing* 30 (May 2015): 319-28. <u>https://doi.org/10.1016/j.asoc.2015.01.067</u>.

[124] Ma, Q., Lei, X., 2010. Dynamic path planning of mobile robots based on ABC algorithm, in: International Conference on Artificial Intelligence and Computational Intelligence. Springer, pp. 267–274.
[125] Hidalgo-Paniagua, Alejandro, Miguel A. Vega-Rodríguez, Joaquín Ferruz, and Nieves Pavón.
"Solving the Multi-Objective Path Planning Problem in Mobile Robotics with a Firefly-Based Approach". *Soft Computing* 21, sy 4 (February 2017): 949-64. <u>https://doi.org/10.1007/s00500-015-1825-z</u>.

[126] Guo, Jinchao, Yu Gao, and Guangzhao Cui. "The Path Planning for Mobile Robot Based on Bat Algorithm". *International Journal of Automation and Control* 9, sy 1 (2015): 50. https://doi.org/10.1504/IJAAC.2015.068041.

[127] Ghosh, Saradindu, Pratap K. Panigrahi, and Dayal R. Parhi. "Analysis of FPA and BA Meta-heuristic Controllers for Optimal Path Planning of Mobile Robot in Cluttered Environment". *IET Science, Measurement & Technology* 11, sy 7 (October 2017): 817-28. <u>https://doi.org/10.1049/iet-smt.2016.0273</u>.

[128] Savkin, Andrey V., and Chao Wang. "A Simple Biologically Inspired Algorithm for Collision-Free Navigation of a Unicycle-like Robot in Dynamic Environments with Moving Obstacles". *Robotica* 31, sy 6 (September 2013): 993-1001. <u>https://doi.org/10.1017/S0263574713000313</u>.

[129] Montiel, Oscar, Ulises Orozco-Rosas, and Roberto Sepúlveda. "Path Planning for Mobile Robots Using Bacterial Potential Field for Avoiding Static and Dynamic Obstacles". *Expert Systems with Applications* 42, sy 12 (July 2015): 5177-91. <u>https://doi.org/10.1016/j.eswa.2015.02.033</u>.

[130] Orozco-Rosas, Ulises, Oscar Montiel, and Roberto Sepúlveda. "Parallel Bacterial Potential Field



Report No: MCBUCIVILENG.R-2022.1	
Release Year: 2022	

Page | 27

Algorithm for Path Planning in Mobile Robots: A GPU Implementation". Içinde *Fuzzy Logic Augmentation of Neural and Optimization Algorithms: Theoretical Aspects and Real Applications*, editör Oscar Castillo, Patricia Melin, and Janusz Kacprzyk, 207-22. Studies in Computational Intelligence. Cham: Springer International Publishing, 2018. <u>https://doi.org/10.1007/978-3-319-71008-2_17</u>.

[131] Raja, Rekha, Ashish Dutta, and K.S. Venkatesh. "New potential field method for rough terrain path planning using genetic algorithm for a 6-wheel rover". *Robotics and Autonomous Systems* 72, sy C (01 October 2015): 295-306. <u>https://doi.org/10.1016/j.robot.2015.06.002</u>.

[132] Jaradat, Mohammad Abdel Kareem, Mohammad H. Garibeh, and Eyad A. Feilat. "Autonomous Mobile Robot Dynamic Motion Planning Using Hybrid Fuzzy Potential Field". *Soft Computing* 16, sy 1 (Jan 2012): 153-64. <u>https://doi.org/10.1007/s00500-011-0742-z</u>.

[133] Kang, X., Yue, Y., Li, D., Maple, C., 2011. Genetic algorithm based solution to dead-end problems in robot navigation. International journal of computer applications in technology 41, 177–184.

[134] Xu, Feiyi, Haolun Li, Chi-Man Pun, Haidong Hu, Yujie Li, Yurong Song, and Hao Gao. "A New Global Best Guided Artificial Bee Colony Algorithm with Application in Robot Path Planning". *Applied Soft Computing* 88 (March 2020): 106037. <u>https://doi.org/10.1016/j.asoc.2019.106037</u>.

[135] Sarkar, Ritam, Debaditya Barman, and Nirmalya Chowdhury. "Domain Knowledge Based Genetic Algorithms for Mobile Robot Path Planning Having Single and Multiple Targets". *Journal of King Saud University - Computer and Information Sciences*, October 2020, S1319157820304900. https://doi.org/10.1016/j.jksuci.2020.10.010.

[136] Maoudj, Abderraouf, and Abdelfetah Hentout. "Optimal Path Planning Approach Based on Q-Learning Algorithm for Mobile Robots". *Applied Soft Computing* 97 (December 2020): 106796. https://doi.org/10.1016/j.asoc.2020.106796.

[137] Li, Xiaohu, Gen Zhao, and Baotong Li. "Generating Optimal Path by Level Set Approach for a Mobile Robot Moving in Static/Dynamic Environments". *Applied Mathematical Modelling* 85 (Sept 2020): 210-30. <u>https://doi.org/10.1016/j.apm.2020.03.034</u>.

[138] Low, Ee Soong, Pauline Ong, and Kah Chun Cheah. "Solving the Optimal Path Planning of a Mobile Robot Using Improved Q-Learning". *Robotics and Autonomous Systems* 115 (May 2019): 143-61. https://doi.org/10.1016/j.robot.2019.02.013.

[139] Yahja, A., Singh, S., Stentz, A., 2000. An efficient on-line path planner for outdoor mobile robots. Robotics and Autonomous systems 32, 129–143.

[140] Cagigas, Daniel. "Hierarchical D* Algorithm with Materialization of Costs for Robot Path Planning". *Robotics and Autonomous Systems* 52, sy 2 (31 Aug 2005): 190-208. https://doi.org/10.1016/j.robot.2005.04.005.

[141] Wang, Charlie CL, Yu Wang, Kai Tang, and Matthew MF Yuen. "Reduce the stretch in surface flattening by finding cutting paths to the surface boundary". *Computer-Aided Design* 36, sy 8 (2004): 665-77.

[142] McCartney, J., B. K. Hinds, and B. L. Seow. "The flattening of triangulated surfaces incorporating darts and gussets". *Computer-Aided Design* 31, sy 4 (1999): 249-60.

[143] Wang, Charlie CL, Shana SF Smith, and Matthew MF Yuen. "Surface flattening based on energy model". *Computer-Aided Design* 34, sy 11 (2002): 823-33.

[144] Altintas G, "Exact Solutions of Shortest-Path Problems Based on Mechanical Analogies: in connection with labyrinths, mazes and graph theory", ISBN: 979-8655831896, 2020.

[145] Altintas G, "An Exact Solution Method of The Shortest Path Problems Based on Mechanical Analogy." In: Exact Solutions of Shortest-Path Problems Based on Mechanical Analogies. Amazon, (2020): 72-85.

[146] Altintas G, "Exact Solution of The Shortest Path in a Maze Based on Mechanical Analogies and Considerations". In: Exact Solutions of Shortest-Path Problems Based on Mechanical Analogies. (2020): 40-71.

[147] Grasshopper 3D, https://en.wikipedia.org/wiki/Grasshopper 3D, 11.12.2021



Finding Shortest Path on a Terrain Surface by Using Finite Element Method

Gökhan Altıntaş

MCBU Engineering Faculty Civil Engineering Department https://civilengineering.mcbu.edu.tr

SCIENCE + TECHNOLOGY