Indoor Navigation Algorithm Based on a Smartphone Inertial Measurement Unit and Map Matching

Taewon Kang School of Integrated Technology Yonsei University Incheon, Republic of Korea taewon.kang@yonsei.ac.kr Younghoon Shin* School of Integrated Technology Yonsei University Incheon, Republic of Korea yh.s@yonsei.ac.kr * Corresponding author

arXiv:2109.11706v1 [cs.RO] 24 Sep 2021

Abstract—We propose an indoor navigation algorithm based on pedestrian dead reckoning (PDR) using an inertial measurement unit in a smartphone and map matching. The proposed indoor navigation system is user-friendly and convenient because it requires no additional device except a smartphone and works with a pedestrian in a casual posture who is walking with a smartphone in their hand. Because the performance of the PDR decreases over time, we greatly reduced the position error of the trajectory estimated by PDR using a map matching method with a known indoor map. To verify the proposed indoor navigation algorithm, we conducted an experiment in a real indoor environment using a commercial Android smartphone. The performance of our algorithm was demonstrated through the results of the experiment.

Index Terms—indoor navigation, pedestrian dead reckoning (PDR), map matching, inertial measurement unit (IMU)

I. INTRODUCTION

Because the indoor environment has been broadened and complexified recently, the demand for indoor location information has been increasing for indoor wireless communication applications, such as location-based services (LBS) [1], [2]. Despite several navigation systems that use wireless signals such as global navigation satellite systems (GNSS) [3]–[12], enhanced long-range navigation (eLoran) [13]–[19], and other systems [20]–[30], they are not suitable for indoor positioning because of signal blockage, reflection, or interference in indoor environments [25], [31].

Pedestrian dead reckoning (PDR) [32]–[34] is one of the widely used methods for indoor navigation because of its low power requirements, cost-effectiveness, and availability without any infrastructure. In general, PDR is achieved with the aid of an inertial measurement unit (IMU), a combination of accelerometers and gyroscopes. The most accessible IMU sensor in our everyday life is contained in smartphones; hence, many PDR algorithms have been implemented using smartphones [35]–[39]. However, because PDR is vulnerable to cumulative errors over time, it is known to be insufficient for use solely in indoor navigation systems. To reduce its errors, different approaches to aid PDR have been implemented, such as Wi-Fi-based positioning system (WPS) [40], magnetic matching

(MM) method [41], and vision-aided method [42]. However, these methods require additional measuring device or database. Another promising approach is the map matching method, which can aid PDR by periodically alleviating cumulative errors [43]–[45]. With known indoor environment information, such as a floor plan, the position and heading of an inaccurate trajectory can be corrected. Impossible pedestrian positions, such as a position inside a pillar, can be excluded from the possible position candidates. Khalifa and Hassan [46] suggested activity-based map matching, which is comprised of detecting what a person is doing and matching the position on the map where the detected activity is possible. Kamiya *et al.* [47] proposed context-based map matching, by distinguishing the different movement context and matching the user position to the indoor road network.

In this study, we developed an indoor navigation algorithm based on PDR using an IMU in a smartphone and map matching. The proposed method can be implemented by a typical pedestrian in a casual posture who is walking with a smartphone in their hand. Using the data collected with a smartphone IMU, the rough trajectory of a pedestrian is estimated by PDR. The trajectory is corrected using map matching, which greatly reduces the position error of the PDR. The methodology of the proposed indoor navigation system is discussed in Section II. The experimental environment and results are presented in Section III. Finally, conclusions are presented in Section IV.

II. METHODOLOGY

A. Pedestrian dead reckoning

PDR was used to estimate the approximate trajectory [48], [49] of a pedestrian in our method. The PDR consists of three parts: step detection, heading estimation, and position estimation. First, step detection was performed by detecting the peaks in the accelerometer signal data. The heading of the pedestrian is estimated using a gyroscope. Because the initial heading is not correctly synchronized with the actual indoor trajectory, the position error is biased and accumulates over time. The positions of each step are then estimated by adding double-integrated acceleration values from the previous position, in both the horizontal and vertical directions, as in:

$$\begin{pmatrix} X_{k+1,PDR} \\ Y_{k+1,PDR} \end{pmatrix} = \begin{pmatrix} X_{k,PDR} \\ Y_{k,PDR} \end{pmatrix} + \begin{pmatrix} l\cos\varphi \\ l\sin\varphi \end{pmatrix}$$
(1)

where $\begin{pmatrix} X_{k+1,PDR} \\ Y_{k+1,PDR} \end{pmatrix}$ and $\begin{pmatrix} X_{k,PDR} \\ Y_{k,PDR} \end{pmatrix}$ represent the position coordinates of (k + 1) and k-th step estimated by PDR, respectively, l is the step length, and φ is the heading angle. The initial position of the pedestrian is assumed to be known.

B. Map matching

Map matching was used to match the trajectory estimated by PDR in our proposed method. Because map matching is performed in accordance with the actual map or coordinates, map matching can rearrange the trajectory and prevent the estimated position from being located in incorrect or impossible places. We used the points at which the turn occurred in the trajectory for the matching points. The turn points in the PDR trajectory can be detected by detecting the step in which the heading angle exceeds a predefined threshold value. In an indoor environment, turns occur at the corner of the corridor. Hence, it is reasonable to match the turn points in the trajectory to the corner points of the indoor map. To perform map matching, we divided the trajectory with respect to the estimated turn points, and we matched the turn points to the corner point coordinates. The step points between the turn points were shifted and rotated with respect to the previous and next turn points, as in:

$$\begin{pmatrix} X_{k,mm} \\ Y_{k,mm} \end{pmatrix} = \begin{pmatrix} X_{k,PDR} - X_{tp} \\ Y_{k,PDR} - Y_{tp} \end{pmatrix} \times \cos \theta + \begin{pmatrix} Y_{k,PDR} - Y_{tp} \\ -X_{k,PDR} + X_{tp} \end{pmatrix} \times \sin \theta$$
(2)
 +
$$\begin{pmatrix} X_{tp} \\ Y_{tp} \end{pmatrix}$$

where $\begin{pmatrix} X_{k,mm} \\ Y_{k,mm} \end{pmatrix}$ represent the position coordinates of *k*th step estimated by map matching, $\begin{pmatrix} X_{tp} \\ Y_{tp} \end{pmatrix}$ represent the turn point coordinates, and θ represent the angle between the line connecting the previous and next turn points and the line connecting the matching points estimated by PDR.

III. EXPERIMENTAL ENVIRONMENT AND RESULTS

A. Experimental environment

To verify the proposed system, we conducted an IMU data collection experiment on the second floor of the Veritas Hall C building (Yonsei University, Incheon, South Korea). Fig. 1 shows the floor plan of the test site and the trajectory of the data collection experiment. To collect the data, we used the Sensor Tester version 2.2.2 application installed on a Samsung Galaxy S8 smartphone. The experimenter walked through the experimental trajectory with a casual posture, carrying a smartphone and watching its screen. The experimental trajectory was approximately 125 m.

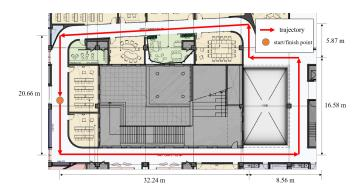


Fig. 1. Floor plan of the test site and the experimental trajectory.

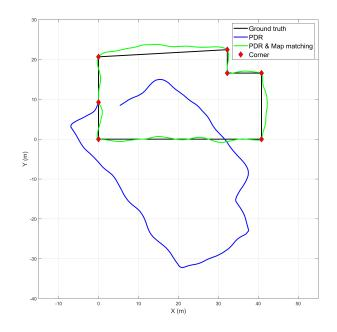


Fig. 2. Actual trajectory and the trajectories of PDR and the proposed method.

B. Experimental results

Fig. 2 shows the trajectory estimated by PDR only and that determined by the proposed method from the experiment. The results show that the trajectory estimated by PDR only has a large position error compared with the ground truth path because the initial heading is not correctly estimated. It should be noted that it is difficult to estimate the initial heading using inertial sensors. Although the start and finish points of the experimental path are the same, the start and finish points of the PDR-only trajectory are 5.4 m away, demonstrating that the positioning error accumulates over time. From the PDR-only trajectory, the points at which the turn occurs are detected, and these are matched with the actual corner points of the experimental path, which are indicated in red diamonds in Fig. 2. The green curve in Fig. 2 after the map matching process follows the ground truth trajectory.

The position error cumulative distribution function (CDF) is shown in Fig. 3. The maximum position error of the proposed

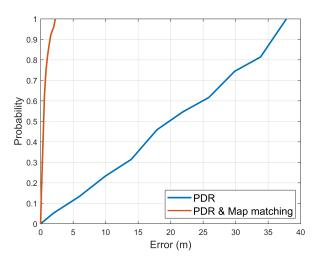


Fig. 3. Position error CDF.

 TABLE I

 Positioning performance of PDR-only and the proposed method in the experiment

Method	Mean error (m)	Standard deviation (m)
PDR-only	22.4	11.7
PDR and map matching	0.7	0.6

method in the experiment is 2.4 m, which is a far smaller value than the maximum position error of the PDR-only method (39.8 m).

Table I lists the statistical results of the experiment by comparing PDR-only and the proposed method. The proposed method reduces the position errors by 96.9% compared with the PDR-only method.

IV. CONCLUSION

An indoor navigation algorithm based on PDR using an IMU in a smartphone and map matching was presented. The proposed system does not require additional infrastructure and works with a pedestrian in a casual posture who is walking with a smartphone in his or her hand. PDR is used first to estimate the trajectory of a pedestrian, and map matching is conducted to correct the rough trajectory with known indoor environment information. From the experiment conducted in a real indoor environment, the proposed method was demonstrated to reduce the position error of the trajectory estimated by PDR solely by 96.9%. The experimental results show that map matching can successfully aid PDR, and the proposed method provides accurate positioning.

ACKNOWLEDGMENT

This work was supported by Institute for Information & Communications Technology Planning & Evaluation (IITP) grant funded by the Korea government (KNPA) (No. 2019-0-01291, LTE-based accurate positioning technique for emergency rescue).

REFERENCES

- A. Yassin, Y. Nasser, M. Awad, A. Al-Dubai, R. Liu, C. Yuen, R. Raulefs, and E. Aboutanios, "Recent advances in indoor localization: A survey on theoretical approaches and applications," *IEEE Commun. Surv. Tutor.*, vol. 19, no. 2, pp. 1327–1346, 2017.
- [2] B. Greßmann, H. Klimek, and V. Turau, "Towards ubiquitous indoor location based services and indoor navigation," in *Proc. WPNC*, 2010, pp. 107–112.
- [3] P. Misra and P. Enge, Global Positioning System: Signals, Measurements, and Performance. Ganga-Jamuna Press, 2011.
- [4] D. Yoon, C. Kee, J. Seo, and B. Park, "Position accuracy improvement by implementing the DGNSS-CP algorithm in smartphones," *Sensors*, vol. 16, no. 6, Jun. 2016.
- [5] M. Kim, J. Seo, and J. Lee, "A comprehensive method for GNSS data quality determination to improve ionospheric data analysis," *Sensors*, vol. 14, no. 8, pp. 14971–14993, Aug. 2014.
- [6] S. Saito, S. Sunda, J. Lee, S. Pullen, S. Supriadi, T. Yoshihara, M. Terkildsen, F. Lecat, and ICAO APANPIRG Ionospheric Studies Task Force, "Ionospheric delay gradient model for GBAS in the Asia-Pacific region," *GPS Solut.*, vol. 21, no. 4, pp. 1937–1947, 2017.
- [7] H. Yoon, H. Seok, C. Lim, and B. Park, "An online SBAS service to improve drone navigation performance in high-elevation masked areas," *Sensors*, vol. 20, no. 11, 2020.
- [8] A. K. Sun, H. Chang, S. Pullen, H. Kil, J. Seo, Y. J. Morton, and J. Lee, "Markov chain-based stochastic modeling of deep signal fading: Availability assessment of dual-frequency GNSS-based aviation under ionospheric scintillation," Space Weather, in press.
- [9] K. Sun, H. Chang, J. Lee, J. Seo, Y. Jade Morton, and S. Pullen, "Performance benefit from dual-frequency GNSS-based aviation applications under ionospheric scintillation: A new approach to fading process modeling," in *Proc. ION ITM*, Jan. 2020, pp. 889–899.
- [10] K. Park and J. Seo, "Single-antenna-based GPS antijamming method exploiting polarization diversity," *IEEE Trans. Aerosp. Electron. Syst.*, vol. 57, no. 2, pp. 919–934, Apr. 2021.
- [11] K. Park, D. Lee, and J. Seo, "Dual-polarized GPS antenna array algorithm to adaptively mitigate a large number of interference signals," *Aerosp. Sci. Technol.*, vol. 78, pp. 387–396, Jul. 2018.
- [12] S. Kim, K. Park, and J. Seo, "Mitigation of GPS chirp jammer using a transversal FIR filter and LMS algorithm," in *Proc. ITC-CSCC*, Jun. 2019.
- [13] S. Lo, B. Peterson, T. Hardy, and P. Enge, "Improving Loran coverage with low power transmitters," J. Navig., vol. 63, no. 1, pp. 23–38, 2010.
- [14] P.-W. Son, J. Rhee, and J. Seo, "Novel multichain-based Loran positioning algorithm for resilient navigation," *IEEE Trans. Aerosp. Electron. Syst.*, vol. 54, no. 2, pp. 666–679, Oct. 2018.
- [15] P.-W. Son, J. Rhee, J. Hwang, and J. Seo, "Universal kriging for Loran ASF map generation," *IEEE Trans. Aerosp. Electron. Syst.*, vol. 55, no. 4, pp. 1828–1842, Oct. 2019.
- [16] W. Kim, P.-W. Son, J. Rhee, and J. Seo, "Development of record and management software for GPS/Loran measurements," in *Proc. ICCAS*, Oct. 2020, pp. 796–799.
- [17] J. Park, P.-W. Son, W. Kim, J. Rhee, and J. Seo, "Effect of outlier removal from temporal ASF corrections on multichain Loran positioning accuracy," in *Proc. ICCAS*, Oct. 2020, pp. 824–826.
- [18] P.-W. Son, J. Rhee, Y. Han, K. Seo, and J. Seo, "Preliminary study of multichain-based Loran positioning accuracy for a dynamic user in South Korea," in *Proc. IEEE/ION PLANS*, Apr. 2018, pp. 1034–1038.
- [19] J. H. Rhee, S. Kim, P.-W. Son, and J. Seo, "Enhanced accuracy simulator for a future Korean nationwide eLoran system," IEEE Access, in press.
- [20] E. Kim and J. Seo, "SFOL pulse: A high accuracy DME pulse for alternative aircraft position and navigation," *Sensors*, vol. 17, no. 10, Sep. 2017.
- [21] J. Seo and T. Walter, "Future dual-frequency GPS navigation system for intelligent air transportation under strong ionospheric scintillation," *IEEE Trans. Intell. Transp. Syst.*, vol. 15, no. 5, pp. 2224–2236, Apr. 2014.
- [22] J. Rhee and J. Seo, "Low-cost curb detection and localization system using multiple ultrasonic sensors," *Sensors*, vol. 19, no. 6, Mar. 2019.
- [23] —, "Ground reflection elimination algorithms for enhanced distance measurement to the curbs using ultrasonic sensors," in *Proc. ION ITM*, Jan. 2018, pp. 224–231.

- [24] Y. Shin, S. Lee, and J. Seo, "Autonomous safe landing-area determination for rotorcraft UAVs using multiple IR-UWB radars," *Aerosp. Sci. Technol.*, vol. 69, pp. 617–624, Oct. 2017.
- [25] T. Kang, H. Lee, and J. Seo, "Analysis of the maximum correlation peak value and RSRQ in LTE signals according to frequency bands and sampling frequencies," in *Proc. ICCAS*, Oct. 2019, pp. 1182–1186.
- [26] M. Jia, H. Lee, J. Khalife, Z. M. Kassas, and J. Seo, "Ground vehicle navigation integrity monitoring for multi-constellation GNSS fused with cellular signals of opportunity," in *Proc. IEEE ITSC*, 2021.
- [27] H. Lee and J. Seo, "A preliminary study of machine-learning-based ranging with LTE channel impulse response in multipath environment," in *Proc. IEEE ICCE-Asia*, Nov. 2020.
- [28] S. Jeong, H. Lee, T. Kang, and J. Seo, "RSS-based LTE base station localization using single receiver in environment with unknown path-loss exponent," in *Proc. ICTC*, Oct. 2020, pp. 958–961.
- [29] H. Lee, A. Abdallah, J. Park, J. Seo, and Z. Kassas, "Neural networkbased ranging with LTE channel impulse response for localization in indoor environments," in *Proc. ICCAS*, Oct. 2020, pp. 939–944.
- [30] H. Lee, J. Seo, and Z. Kassas, "Integrity-based path planning strategy for urban autonomous vehicular navigation using GPS and cellular signals," in *Proc. ION GNSS+*, Sep. 2020, pp. 2347–2357.
- [31] T. Kang and J. Seo, "Practical simplified indoor multiwall path-loss model," in *Proc. ICCAS*, Oct. 2020, pp. 774–777.
- [32] X. Li, J. Wang, and C. Liu, "A bluetooth/PDR integration algorithm for an indoor positioning system," *Sensors*, vol. 15, no. 10, pp. 24862– 24885, 2015.
- [33] Y. Zhuang, H. Lan, Y. Li, and N. El-Sheimy, "PDR/INS/WiFi integration based on handheld devices for indoor pedestrian navigation," *Micromachines*, vol. 6, no. 6, pp. 793–812, 2015.
- [34] Z. Xiao, H. Wen, A. Markham, and N. Trigoni, "Robust pedestrian dead reckoning (R-PDR) for arbitrary mobile device placement," in *Proc. IPIN*, 2014, pp. 187–196.
- [35] X. Wang, M. Jiang, Z. Guo, N. Hu, Z. Sun, and J. Liu, "An indoor positioning method for smartphones using landmarks and PDR," *Sensors*, vol. 16, no. 12, 2016.
- [36] G. Chen, X. Meng, Y. Wang, Y. Zhang, P. Tian, and H. Yang, "Integrated WiFi/PDR/smartphone using an unscented Kalman filter algorithm for 3D indoor localization," *Sensors*, vol. 15, no. 9, pp. 24595–24614, 2015.
- [37] K. Park, W. Kim, and J. Seo, "Effects of initial attitude estimation errors on loosely coupled smartphone GPS/IMU integration system," in *Proc. ICCAS*, Oct. 2020, pp. 800–803.
- [38] S. Han, T. Kang, and J. Seo, "Smartphone application to estimate distances from LTE base stations based on received signal strength measurements," in *Proc. ITC-CSCC*, Jun. 2019.
- [39] H. Zhao, W. Cheng, N. Yang, S. Qiu, Z. Wang, and J. Wang, "Smartphone-based 3D indoor pedestrian positioning through multimodal data fusion," *Sensors*, vol. 19, no. 20, 2019.
- [40] S. Jeon, J. Lee, H. Hong, S. Shin, and H. Lee, "Indoor WPS/PDR performance enhancement using map matching algorithm with mobile phone," in *Proc. IEEE PLANS*, 2014, pp. 385–392.
- [41] Y. Li, Y. Zhuang, H. Lan, Q. Zhou, X. Niu, and N. El-Sheimy, "A hybrid WiFi/magnetic matching/PDR approach for indoor navigation with smartphone sensors," *IEEE Commun. Lett.*, vol. 20, no. 1, pp. 169– 172, 2016.
- [42] J. Yan, G. He, A. Basiri, and C. Hancock, "Vision-aided indoor pedestrian dead reckoning," in *Proc. IEEE 12MTC*, 2018, pp. 1–6.
- [43] A. Perttula, H. Leppakoski, M. Kirkko-Jaakkola, P. Davidson, J. Collin, and J. Takala, "Distributed indoor positioning system with inertial measurements and map matching," *IEEE Trans. Instrum. Meas.*, vol. 63, no. 11, pp. 2682–2695, 2014.
- [44] F. Zampella, A. Jimenez Ruiz, and F. Seco Granja, "Indoor positioning using efficient map matching, RSS measurements, and an improved motion model," *IEEE Trans. Veh. Technol.*, vol. 64, no. 4, pp. 1304– 1317, 2015.
- [45] P. Aggarwal, D. Thomas, L. Ojeda, and J. Borenstein, "Map matching and heuristic elimination of gyro drift for personal navigation systems in GPS-denied conditions," *Meas. Sci. Technol.*, vol. 22, no. 2, 2011.
- [46] S. Khalifa and M. Hassan, "Evaluating mismatch probability of activitybased map matching in indoor positioning," in *Proc. IPIN*, 2012, pp. 1–9.
- [47] Y. Kamiya, Y. Gu, and S. Kamijo, "Indoor positioning in large shopping mall with context based map matching," in *Proc. IEEE ICCE*, 2019, pp. 1–6.

- [48] H.-S. Moon and J. Seo, "Prediction of human trajectory following a haptic robotic guide using recurrent neural networks," in *Proc. IEEE* WHC, Aug. 2019, pp. 157–162.
- [49] H.-S. Moon, W. Kim, S. Han, and J. Seo, "Observation of human trajectory in response to haptic feedback from mobile robot," in *Proc. ICCAS*, Oct. 2018, pp. 1530–1534.