Probabilistic motion planning for non-Euclidean and multi-vehicle problems

Anton Lukyanenko, Damoon Soudbakhsh

Abstract—Trajectory planning tasks for non-holonomic or collaborative systems are naturally modeled by state spaces with non-Euclidean metrics. However, existing proofs of convergence for sample-based motion planners only consider the setting of Euclidean state spaces. We resolve this issue by formulating a flexible framework and set of assumptions for which the widelyused PRM*, RRT, and RRT* algorithms remain asymptotically optimal in the non-Euclidean setting. The framework is compatible with collaborative trajectory planning: given a fleet of robotic systems that individually satisfy our assumptions, we show that the corresponding collaborative system again satisfies the assumptions and therefore has guaranteed convergence for the trajectory-finding methods. Our joint state space construction builds in a coupling parameter $1 \le p \le \infty$, which interpolates between a preference for minimizing total energy at one extreme and a preference for minimizing the travel time at the opposite extreme. We illustrate our theory with trajectory planning for simple coupled systems, fleets of Reeds-Shepp vehicles, and a highly non-Euclidean fractal space.

Index Terms—Nonholonomic Motion Planning, Motion, and trajectory Planning, Trajectory Planning for Multiple Mobile Robots, Cooperative Robots, and Multi-Robot Systems.

I. INTRODUCTION

This paper presents a flexible axiomatic framework for probabilistic motion planning in a metric space setting that encompasses a variety of standard and novel scenarios. The metric approach allows for generalizing the assumptions on the search problem. While previous convergence guarantees focused on single-vehicle holonomic robots, our approach allows us to provide convergence guarantees for PRM* and RRT* search tasks for individual or multiple holonomic or non-holonomic robots.

A. Motion Planning

A key question in robotic motion planning is determining the most efficient way a single robot or collaborative team of robots can reach their destinations in a complex environment. Even in the absence of obstacles, optimal trajectories are difficult to find. In the holonomic setting, it requires solving the geodesic equations with starting and ending constraints. In the non-holonomic setting, similar equations are available, but even the existence of well-behaved optimal trajectories remains an area of active research see e.g. [1], [2], [3], [4]. Nonetheless, in many cases of interest, one is able to compute optimal obstacle-free trajectories (e.g. Euclidean straight lines or Reeds-Shepp geodesics) in the state space.

In the presence of obstacles, exact trajectory planning is not computationally feasible, and instead, sampling-based motion planning is employed. In this approach, one builds a discretization of the unobstructed space using a sequence of random or deterministic samples and then uses graphtheoretic methods to identify optimal trajectories within the discretization. Optimizing this approach for single-vehicle trajectory planning has been the subject of many recent studies, including [5], [6], [7], [8].

The two primary types of probabilistic planning methods are based, respectively, on the Probabilistic Roadmaps (PRM) introduced by Kavraki et al. [9] and the Rapidly-exploring Random Trees (RRT) of Lavalle [10]. Both types of algorithms sample a configuration space and build a graph-theoretic approximation of reachable destinations. PRM is optimized for multi-query applications, in which the starting and ending configurations may change between calls, and is performed in two stages: the roadmap phase that builds an approximating graph and a trajectory creation phase that identifies trajectories through the graph. On the other hand, RRT is optimized for single-query applications and builds a tree of possible trajectories rooted at the starting location and searching for points near the target location or region. The core PRM and RRT algorithms have been shown to be effective at finding feasible trajectories in a wide variety of single-robot planning tasks [9], [10], [11], [12], [13], [14], [15], [16].

In [17], Karaman and Frazzoli introduced two influential variants of the algorithms, called PRM* and RRT*, which provide asymptotically optimal trajectories and reduce the computational cost by limiting the distance at which samples are connected. Since then, probabilistic motion planning methods have been expanded to span many aspects of trajectory planning including the development of hybrid discrete-continuous algorithms [18], addressing moving obstacles [19], [20], improving nearest-neighbor searches for non-holonomic robotics [21], [5], improving search regions [22], [23], [24], [25], [26], and incorporating machine learning methods [27], [28], [7]. The proof of convergence of PRM* and RRT* [17] was extended in a sub-Riemannian setting to non-Euclidean systems in [29].

In 2019, an error was discovered in the analysis of RRT*, and an alternate proof of asymptotic optimality was provided for holonomic systems [30], [31]. The same error appears in the analysis of RRT* in the sub-Riemannian setting [29] but is not addressed in the revised proof, requiring further analysis.

Our first contribution in this paper is presenting a flexible

A. Lukyanenko is with the Mathematics Department, George Mason University, Fairfax, VA 22030, alukyane@gmu.edu

D. Soudbakhsh is with the Department of Mechanical Engineering, Temple University, Philadelphia, PA 19122 USA, damoon.soudbakhsh@temple.edu

axiomatic framework for PRM* and RRT* in a metric space setting that encompasses both Euclidean and non-Euclidean systems, as well as more general search problems. In this setting, we provide convergence and asymptotic optimality guarantees for PRM*, RRT, and RRT*. The proof comes down to a direct analysis of RRT and an adaptation of the previous arguments for PRM* [29] and RRT* [31].

B. Multi-vehicle motion planning

Motion planning for collaborative groups of robots, each of which is attempting to reach its destination while avoiding collisions, is a particularly challenging task, as the number of possible motions grows exponentially with the number of robots [13], [32]. The computational time of RRT methods can be improved using biased or deterministic sampling [33], [34], [35], [6]. The sub-dimensional expansion approach [36], [37], [38] avoids this exponential growth by planning each robot's movements independently and then resolving any potential collision through local planning in a *bubble space*. Local trajectory planning is conducted after reducing the system's dimension at a local level to resolve conflicts. In such scenarios, the robots enter a box defined by the higher-order planner and leave it according to the poses defined by the planner. In previous studies, local planning was based on robot task reassignment [39], or priority-based motion with holding patterns [40], [41], [42], and localized RRT planning [43].

Our second contribution is to show that our framework is compatible with the sub-dimensional expansion approach. That is, it can be used for multi-robot trajectory planning by combining the individual robots into a single state space while complying with the assumptions on the search space and maintaining convergence guarantees for PRM*, RRT, and RRT*. We also show that there are multiple choices of metric on the joint state space, which are controlled by a coupling parameter that influences the joint behavior of the fleet. When the fastest arrival to the destination is desired, the *Manhattan metric* is appropriate. Alternately, minimization of total energy expenditure can be encoded using the *supremum metric*. There are several ways to interpolate between these desires, as we demonstrate using the ℓ^p metrics (including the Euclidean metric when p = 2).

C. Outline of the paper

In Section II, we write down the data of a search problem, our geometric assumptions, and the PRM*, RRT, and RRT* algorithms. We then prove the probabilistic completeness of these algorithms and the asymptotic optimality of PRM* and RRT*. We finish by discussing multi-robot search problems, which are most naturally described using non-Euclidean metrics. We provide optimal geodesics in the obstacle-free state space for any choice of p, prove that the corresponding joint search problem satisfies our assumptions, and provide convergence guarantees for PRM*, RRT, and RRT*.

In Section III, we demonstrate several search problems and show that they fit within our framework. We start with a simple case of holonomic robots, which allows us to demonstrate the effect of the coupling parameter on the search problem. We then confirm that the Reeds-Shepp vehicle model fits our assumption and demonstrate trajectory planning with corresponding multi-vehicle systems. We finish by demonstrating the flexibility of our framework and convergence guarantee by performing RRT* trajectory planning in the non-manifold fractal setting of the Sierpinski gasket, where all basic notions in the framework and proof of RRT* convergence have to be re-interpreted.

II. ALGORITHMS AND CONVERGENCE GUARANTEES

A. Mathematical Preliminaries

A metric space is a set X equipped with a *metric function* $d: X \times X \rightarrow [0, \infty)$ that satisfies, for all $x, x', x'' \in X$:

- (non-degeneracy) d(x, x') = 0 if and only if x = x',
- (symmetry) d(x, x') = d(x', x),
- (triangle inequality) $d(x, x'') \le d(x, x') + d(x', x'')$.

In a metric space, one has (open) balls $B(x,r) = \{x' : d(x,x') < r\}$ and neighborhoods $N_r(A) = \{x : \max_{a \in A} d(a,x) < r\}$. A sequence x_i in X converges to a point x_0 if for any $\epsilon > 0$ and sufficiently large *i* one has that $d(x_i, x_0) < \epsilon$. A mapping $f : X \to Y$ between two metric spaces is *continuous* if it preserves convergence: if a $x_i \in X$ converges to x_0 then the sequence $f(x_i)$ converges to $f(x_0)$.

A trajectory (in mathematics literature, a path or curve) is a continuous function $\gamma : [a, b] \to X$, for some $a, b \in \mathbb{R}$. The length of γ is given by

$$\ell(\gamma) = \sup \sum_{i=0}^{n-1} d(\gamma(t_i), \gamma(t_{i+1}))$$

where the supremum is taken over all sequences $a = t_0 < \ldots < t_i < \ldots < t_n = b$. The trajectory is a *geodesic* if $d(\gamma(a), \gamma(b)) = \ell(\gamma)$. Equivalently, if γ is parametrized by unit speed, then γ is a geodesic if and only if for any $a \leq s \leq t \leq b$ we have $d(\gamma(s) - \gamma(t)) = s - t$. The space X is *geodesic* if any pair of points $x, x' \in X$ is connected by a geodesic.

A set $A \,\subset X$ is *open* if for every point $a \in A$ there is a radius r > 0 such that the open ball B(a, r) is contained in A. A set B is *closed* if its complement is open. Both open and closed sets are examples of *Borel* sets, which are defined as elements of the smallest σ -algebra containing open sets, called the Borel σ -algebra, see, e.g., [44] for details. A *Borel measure* μ on X is a function that assigns to every Borel set a size $\mu(A) \ge 0$ (often interpreted as a volume or a probability), with the further restriction that $\mu(\emptyset) = 0$ and that μ is countably additive on disjoint sets.

Equipping a metric space with a Borel measure gives a *metric measure space* (X, d, μ) . In practice, metric measure spaces often satisfy additional conditions that relate the metric and the measure. A space is called *Q*-Ahlfors-regular on small scales if there exist $r_0 > 0$ and C > 0 such that for $r < r_0$ the measure of all balls B(x, r) satisfies

$$\frac{1}{C}r^Q \le \mu(B(x,r)) \le Cr^Q.$$

For example, the space \mathbb{R}^n equipped with the Euclidean metric and the Lebesgue measure \mathcal{L}^n (which formalizes the standard notion of volume) is *n*-Ahlfors-regular at all scales.

Given a random variable Random defined on a subset $X_{\text{rand}} \subset X$ satisfying $0 < \mu(X_{\text{rand}}) < \infty$, will say that Random is *uniformly distributed with respect to* μ if for any Borel set $A \subset X_{\text{rand}}$ we have

$$\mathbb{P}(\text{Random} \in A \mid \text{Random} \in X_{\text{rand}}) = \frac{\mu(A)}{\mu(X_{\text{rand}})}$$

Using product measures [44], one defines a corresponding probability for an event to occur given a (finite or infinite) sequence of identically distributed independent samples given by Random. An event is said to occur *almost surely* if it occurs with probability 1.

B. Assumptions, Algorithms, and Guarantees

We phrase the probabilistic trajectory-finding problem as follows, using the terminology described in Section II-A and making additional assumptions about the search problem in Assumptions 1.

Problem 1. A search problem consists of:

- 1) A metric-measure space (X, d, μ) called the configuration space,
- 2) A search space $X_{rand} \subset X$,
- 3) An obstacle-free space $X_{free} \subset X_{rand}$,
- A function Extend that connects pairs of points in X by trajectories,
- 5) A random variable Random taking values in X_{rand} ,
- 6) Points $x_{start}, x_{end} \in X_{free}$,
- An error tolerance
 ϵ, iteration constraint n, and connection radius sequence {r_i}[∞]_{i=1}.

One then seeks a trajectory $\gamma : [a,b] \rightarrow X_{free}$ that is ϵ -feasible or both ϵ -feasible and ϵ -optimal, meaning:

- 1) (ϵ -feasibility) $d(\gamma(a), x_{start}) < \epsilon$ and $d(\gamma(b), x_{end}) < \epsilon$,
- 2) (ϵ -optimality) if γ' is any trajectory joining x_{start} and x_{end} , then $\ell(\gamma) < \ell(\gamma') + \epsilon$.

A problem is feasible if a solution to the desired condition above in fact exists, and robustly feasible if there exists a solution γ that has, for some $\delta > 0$, strong δ -clearance, i.e., $N_{\delta}(\gamma) \subset X_{free}$. (Note that in general, length-minimizing solutions do not exist, so we adjust the definition to be slightly different from the usual one, e.g. in [17].)

A sampling-based algorithm is probabilistically complete if for every ϵ , the probability of generating an ϵ -feasible trajectory limits to 1 as n approaches ∞ . It is furthermore asymptotically optimal if for every ϵ the probability of generating an ϵ -optimal trajectory limits to 1 as n approaches ∞ .

We will extend PRM* and RRT* to non-Euclidean settings satisfying the following assumptions (see Section II-A for the definitions):

Assumptions 1.

- The search space (X, d, μ) is Q-Ahlfors-regular on small scales, for some Q > 0,
- 2) For any $x, x' \in X$, the function Extend(x, x') provides a geodesic trajectory from x to x' parametrized at unit speed,

- 3) The search space satisfies $0 < \mu(X_{rand}) < \infty$,
- 4) Random is uniformly distributed on $X_{rand} \subset X$ with respect to μ .

We will use the following formulations of the RRT, PRM*, and RRT* algorithms.

The PRM* algorithm builds a graph (V, E) representing the search space. Optimal solutions within the graph can then be found using a graph-based algorithm such as A*.

Algorithm 1 (PRM*). Let V consist of n samples in X_{free} , selected using Random. For each pair of vertices $v_1, v_2 \in$ V, create an edge (v_1, v_2) if $\ell(\texttt{Extend}(v_1, v_2)) \leq r_n$ and $\texttt{Extend}(v_1, v_2) \subset X_{free}$.

The RRT algorithm instead builds a tree (V, E) of solutions. Once a vertex v near the destination is found, it can be traced back to the root to produce a corresponding trajectory. We will refer to the length of such a trajectory to the root as Cost(v).

Algorithm 2 (RRT). Let $V = \{p\}$, $E = \emptyset$, and iterate until V contains n points, returning the resulting tree at the end. At each iteration:

- 1) Sample a point $x_{new} \in X_{free}$ using Random.
- 2) Connect to a parent:
 - a) Let $v_{nearest} = \operatorname{argmin}_{v \in V} d(v, x_{new})$.
 - b) If $d(v_{nearest}, x_{new})$ exceeds the maximal allowed travel distance, replace x_{new} with an allowable point along Extend($v_{nearest}, x_{new}$).
 - c) If $Extend(v_{nearest}, x_{new}) \subset X_{free}$, add the point x_{new} to V and add the edge $(v_{nearest}, x_{new})$ to E. Otherwise, proceed to the next iteration.

The RRT* algorithm interpolates between PRM* and RRT, producing an RRT-type tree (V, E) in the short-term while also incorporating a *local* optimization process that allows it to build near-optimal trajectories from the root in the long-term, and in the process improve on the trajectories built by the RRT sub-algorithm.

Algorithm 3 (RRT*). Let $V = \{p\}$, $E = \emptyset$, and iterate until V contains n points, returning the resulting tree at the end. At each iteration:

- 1) Sample a point $x_{new} \in X_{free}$ using Random.
- 2) Make an initial connection:
 - a) Let $v_{nearest} = \operatorname{argmin}_{v \in V} d(v, x_{new})$.
 - b) If $d(v_{nearest}, x_{new})$ exceeds the maximal allowed travel distance, replace x_{new} with an allowable point along Extend($v_{nearest}, x_{new}$).
 - c) If $Extend(v_{nearest}, x_{new}) \subset X_{free}$, add the point x_{new} to V and add the edge $(v_{nearest}, x_{new})$ to E. Otherwise, proceed to the next iteration.
- *3) Identify the locally-optimal parent:*
 - a) Let A be the set of vertices $v \in V$ such that $d(v, x_{new}) < r_{|V|}$ and $Extend(v, x_{new}) \subset X_{free}$, excluding x_{new} .
 - b) If A is empty, proceed to Step 4.
 - c) Let $x_{best} = \operatorname{argmin}_{a \in A}(\operatorname{Cost}(a) + \ell(\operatorname{Extend}(a, x_{new})))$. Remove the edge

 $(x_{nearest}, x_{new})$ from E and edge add the $(x_{best}, x_{new}).$

- 4) Identify the locally-optimal children:
 - a) Let A be the set of vertices $v \in V$ such that $d(x_{new}, v) < r_{|V|}$ and $Extend(x_{new}, v) \subset X_{free}$, excluding x_{new} .
 - A, if $Cost(x_{new})$ + b) For each a $\ell(Extend(x_{new}, a))$ < Cost(a), remove the edge from a to its parent and add the edge (x_{new}, a) .

Theorem II.1. Consider a robustly feasible trajectory planning task satisfying Assumptions 1. Then, with probability 1:

- 1) RRT provides a feasible solution,
- 2) PRM* provides an asymptotically optimal solution if the
- connection radius satisfies $r_i > \gamma \left(\frac{\log i}{i}\right)^{\frac{1}{Q}}$, 3) RRT* provides an asymptotically optimal solution if the connection radius satisfies $r_i > \gamma \left(\frac{\log i}{i}\right)^{\frac{1}{Q+1}}$,

where $\gamma > 0$ is a parameter that does not depend on the choice of starting and ending points in the planning task.

Sketch of Proof. Let γ be a solution to the search problem such that $N_{\delta}(\gamma) \subset X_{\text{free}}$. The idea is to approximate γ by a sequence of samples along the trajectory, positioned in such a way that each algorithm has the opportunity to make the corresponding connections or pick better ones.

One can then use the methods of [45], [31] to prove Theorem II.1, which were restricted to the holonomic (Euclidean) setting under our more general assumptions. Let us recall these methods for completeness.

For RRT. choose sequence of balls а $\delta/4$ $B(x_1, r), \ldots, B(x_M, r)$ of some small radius r < centered on γ and covering all of γ . Assume also that r is smaller than the maximum allowed travel distance. Each ball has a positive measure and, therefore, a positive probability of being sampled at each iteration. Therefore, a point x'_1 will, almost surely, be eventually discovered in $B(x_1, r)$ and connected to x_0 or a closer point in the tree (note that the restriction $r < \delta/4$ together with the triangle inequality ensure that the connecting trajectory is collision-free). Subsequently, a point x'_2 will be sampled in $B(x_2, r)$ and connected to the tree (possibly connecting to x'_1). Continuing in this way, one eventually adds a point x_M that is within distance r of the destination.

Let us next sketch the proof for PRM*, following [45]. For each time parameter j, one defines a radius r'_i , points x_1, \ldots, x_{M_i} along γ , and a sequence of balls $B(x_1, r'_i), \ldots, B(x_{M_i}, r'_i)$ such that any pair of samples in adjacent balls is within the connection radius r_i . On the one hand, the radii r'_i need to go to zero so that eventually, the trajectory remains in the δ -neighborhood of γ and therefore does not intersect any obstacles. On the other hand, one wants to ensure that for some j each of the balls $B(x_i, r'_j)$ contains a sample. One computes the probability p_j of this event and then uses the Borel-Cantelli Lemma to conclude that, as long as $\sum_{j=1}^{\infty} (1 - p_j) < \infty$, then the event is guaranteed to happen for infinitely many choices of j. The condition $r_j \ge \gamma(\frac{\log j}{i})^{\frac{1}{Q}}$ is then tailored to ensure that this happens (note that in the original proof, the dimension is only used to compute the volume of balls). One then concludes that for arbitrarily large choices of j, one has a trajectory γ_i that follows γ . One concludes that PRM* is probabilistically complete. A refinement of the argument using Poissonization shows that the samples used to build γ_i can be guaranteed to lie arbitrarily close to the centers of the balls so that one furthermore has $\ell(\gamma_i) \to \ell(\gamma)$. Thus, one gets trajectories that approximate γ arbitrarily well in length. Thus, PRM* is asymptotically optimal.

The argument for RRT* is essentially the same; see [31] for details. The primary difference is that the samples v_i in the balls $B(x_i, r'_j)$ must be produced in the right order so that RRT* is able to connect each x_{i+1}^* to x_i^* or to a lower-cost edge. In particular, the trajectory γ_i constructed by connecting all of the x_i^* in the sequence is either chosen when building the tree or a lower-cost alternate trajectory γ'_i joins the starting point of the search with the point $x_{M_i}^*$. In either case, one concludes that $\lim_{n\to\infty} \ell(\gamma'_j) \leq \lim_{j\to\infty} \ell(\gamma_j) = \ell(\gamma)$. The correct sampling order of the points x_i^* is achieved by breaking up the time interval [0, n] into M_j approximatelyequal intervals and requiring x_i^* to be sampled in the i^{th} time interval. Thus, the probability analysis for the sampling process takes place in the space $X \times \mathbb{R}$, of dimension Q + 1rather than Q, affecting the constraint on the connection radius sequence. One furthermore argues that step (2b) of the algorithm does not affect the long-term distribution of the points; indeed, the RRT part of the algorithm ensures that the vertex set is asymptotically dense, so the nearest connections become arbitrarily short after an initial exploratory period. \Box

Remark II.2. One can remove step (2) from RRT* without losing the asymptotic optimality guarantees of Theorem II.1 (although one would lose the ability to produce RRT-type exploratory solutions in the short term). Indeed, the proof does not make use of this step, apart from needing to show that step (2b) does not affect the long-term distribution of points.

Remark II.3. If we assume that the free space X_{free} is open, the assumption of robust optimality is unnecessary. Optimal trajectories may not exist in this case, but any trajectory has strong δ -clearance for some $\delta > 0$.

C. Collaborative trajectory planning with convergence guarantees

We will now define what it means to combine multiple search problems into a single collaborative problem and will prove:

Theorem II.4. Given individual search problems that satisfy Assumptions 1, any joint search problem corresponding to a parameter $1 \le p \le \infty$ also satisfies Assumptions 1.

Theorem II.4 relies on the following definition, including the use of a *coupling parameter* $1 \le p \le \infty$, which is motivated and explored in III.

Definition II.5. For i = 1, ..., n, consider the individual search problem with data (X_i, d_i, μ_i) , $(X_{rand})_i$, $(X_{free})_i$, Extendi, and Randomi. A joint search problem corresponding to a coupling parameter $1 \le p \le \infty$ is a search problem consisting of the following data:

- 1) A joint state space $X = X_1 \times \cdots \times X_n$, given by the Cartesian product of individual spaces and equipped with an ℓ^p combination d of the metrics d_i and the product measure $\mu_1 \times \cdots \times \mu_n$,
- 2) The joint search space $X_{rand} = (X_{rand})_1 \times \cdots \times (X_{rand})_n$,
- 3) Any choice of free space $X_{free} \subset X_{rand}$ containing the set $\{(x_1, \ldots, x_n) \in X : for all \ i = 1, \ldots, n, x_i \in (X_{free})_i\},\$
- 4) An ℓ^p combination Extend of the trajectories Extend_i,
- 5) A random variable Random on X_{rand} given by Random = $(Random_1, \ldots, Random_n).$
- 6) Any choice of the remaining data.

Remark II.6. Generally, X_{free} needs to be further restricted to avoid collisions between the systems, e.g., by removing some neighborhood of the set

$$\{(x_1,\ldots,x_n)\in X : \text{ for some } i\neq j, x_i=x_i\}$$

Note that in non-holonomic planning, only the location coordinates should be compared rather than the full pose.

We now elaborate on Definition II.5. The products of spaces are Cartesian products. The product measure is the unique Borel measure such that for any Borel set of the form A = $A_1 \times \cdots \times A_n$ one has $\mu(A) = \mu_1(A_1) \cdots \mu_n(A_n)$. In particular, if the measures μ_i are Lebesgue measures, then μ is again a Lebesgue measure.

We combine the distances, and trajectories using the ℓ^p norm, which is a norm on \mathbb{R}^n given by:

$$\|(v_1, \dots, v_n)\|_p = \begin{cases} \left(\sum_{i=1}^n |v_i|^p\right)^{1/p} & 1 \le p < \infty \\ \max_{i=1}^n |v_i| & p = \infty \end{cases}.$$
 (1)

Definition II.7. For our $1 \le p \le \infty$, we define:

The ℓ^p combination of distances d_1, \ldots, d_n is given by:

$$d((x_1,...,x_n),(x'_1,...x'_n)) = \|(d(x_1,x'_1),...,d(x_n,x'_n))\|_{p}$$

The ℓ^p combination of trajectories $\gamma_i : [0, T_i] \to X_i$ is the trajectory $G = (g_1, \ldots, g_n) : [0, ||(T_1, \ldots, T_n)||] \rightarrow X = X_1 \times$ $\cdots \times X_n$ given by:

$$g_i(t) = \gamma_i \left(t \frac{T_i}{\left\| (T_1, \dots, T_n) \right\|_p} \right).$$

Remark II.8. The ℓ^p combination of the geodesics is defined such that the individual systems arrive at their destinations simultaneously. When p = 1 or $p = \infty$ (but not for 1),other choices of geodesics are also available. For p = 1, one may, e.g., ask the systems to move one at a time. For $p = \infty$, one may, e.g., allow "faster" individual systems to arrive at the destination and wait for "slower" ones to complete their maneuvers. See III for more details.

Lemma II.9. The ℓ^p combination of unit-speed geodesics $\gamma_1, \ldots, \gamma_n$ with time intervals $[0, T_i]$ is a geodesic.

Proof. Using the definition d and fact that each γ_i is a unitspeed geodesic, we obtain

$$d_{p}(G(s), G(t)) = \\ = \left\| \left(d(\gamma_{i}(s \frac{T_{i}}{\|T_{1}, \dots, T_{n}\|}), \gamma_{i}(t \frac{T_{i}}{\|T_{1}, \dots, T_{n}\|}) \right)_{i=1}^{n} \right\|_{p} \\ = \left\| ((t-s) \frac{T_{i}}{\|T_{1}, \dots, T_{n}\|})_{i=1}^{n} \right\|_{p} = t-s, \\ \text{desired.}$$

as desired.

Lemma II.10. If each metric measure space (X_i, d_i, μ_i) is Q_i -Ahlfors-regular on small scales, then the metric measure space (X,d) is Q-Ahlfors-regular on small scales for Q = $\sum_{i=1}^{n} Q_i$.

Proof. If $p = \infty$, then a metric ball in X is of the form

$$B((x_1,\ldots,x_n),r) = B(x_1,r) \times \cdots \times B(x_n,r)$$

Because μ is a product measure, we have

 $\mu(B((x_1,...,x_n),r)) = \mu(B(x_1,r))\mu(B(x_n,r))$

The result is then immediate from the fact that each X_i is Q_i -Ahlfors-regular on small scales.

For other values of p, one has the standard inequality

 $\|v\|_{\infty} \leq \|v\|_{n} \leq \|v\|_{1} \leq n \|v\|_{\infty}$

which implies the corresponding fact for distances:

 $d_{\ell^{\infty}}(x, x') \leq d_{\ell^{p}}(x, x') \leq n d_{\ell^{\infty}}(x, x').$

Combining this with the case $p = \infty$ completes the proof. \Box

III. APPLICATIONS

We now consider concrete applications of our methods, focusing on illustrating the approach. We first consider coupled one-dimensional systems to clarify the meaning of the coupling parameter $1 \leq p \leq \infty$. Next, we demonstrate trajectory planning for individual and collaborative Reeds-Shepp vehicles, for which Theorem II.1 provides the first guarantee of convergence (cf. [29], which discusses closelylinked sub-Riemannian geometries). Lastly, we demonstrate trajectory-finding in the fractal Sierpinski Gasket geometry, which requires us to use highly non-Euclidean distances, measures, and sampling methods.

A. Coupled robotics systems: a simple example

Consider a robotic system consisting of two robots R_x and R_y moving along independent linear rails, whose positions are given by variables x and y, respectively.

Let us explicitly write down a search problem for one of them, say, R_x . We work with the metric-measure space $(\mathbb{R}, d(x, x') = |x - x'|, \mathcal{L}^1)$ where \mathcal{L}^1 is Lebesgue measure. This is, of course, a space that is Q-Ahlfors-regular on small scales with Q = 1. We will work with $X_{rand} = [0,3]$ and $X_{\text{free}} = X_{\text{rand}}$. We take Extend $(x, x')(t) = x + t \frac{x-x'}{|x-x'|}$, for $t \in [0, |x - x'|]$, and Random a uniformly-distributed random variable on the interval [0,3].

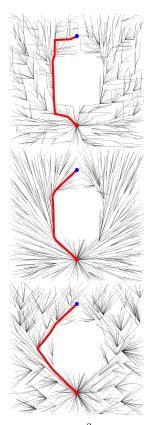


Fig. 1: trajectory planning in \mathbb{R}^2 with respect to the ℓ^1 , ℓ^2 , and ℓ^{∞} metrics (top, middle, bottom, respectively) produces markedly different trajectories. Here, trajectory planning occurs in the square $[0,3] \times [0,3]$ while avoiding the middle square $[1,2] \times [1,2]$. The tree produced by RRT^* is shown, along with the best trajectory from (1.5,0.5) to (1.5,2.5). Each model uses the same 1000 samples.

We build a joint planning task as described in Section II-C, further restricting X_{free} to exclude the square $[1,2] \times [1,2]$. The configuration space for the joint system is then \mathbb{R}^2 equipped with a metric $d((x_0, y_0), (x_1, y_1))$ and Lebesgue measure \mathcal{L}^2 . Depending on the coupling parameter p, we obtain three reasonable choices: the ℓ^1 Manhattan metric given by $|x_0 - x_1| + |y_0 - y_1|$, the familiar ℓ^2 Euclidean distance, and the ℓ^{∞} maximum norm given by $\max(|x_0 - x_1|, |y_0 - y_1|)$. The ℓ^1 metric can be interpreted as computing the total energy expenditure, while the ℓ^{∞} metric computes the fastest transition time. The Euclidean metric does not have a natural interpretation but provides a middle point between ℓ^1 and ℓ^{∞} among the ℓ^p norms given by $\sqrt[p]{|x_0 - x_1|^p + |y_0 - y_1|^p}$ for $1 \le p < \infty$. More generally, the coupling parameter p calibrates the trade-off between total trajectory length minimization (when p = 1) and total time minimization (when $p = \infty$).

Trajectory planning with respect to the ℓ^1 , ℓ^2 , and ℓ^{∞} metrics produces markedly different results (Figure 1). The ℓ^1 metric imposes no penalty for traveling along the coordinates one at a time since the corresponding cost is additive and therefore results in the coordinates mostly changing in sequence. For multi-robot systems, this corresponds to the ℓ^1 metric inadvertently incentivizing excessive sequential vehicle

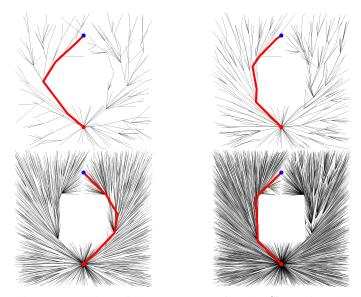


Fig. 2: Evolution of the RRT* tree for the ℓ^p metric with p = 10. The high value of p causes ℓ^{∞} -like behavior at first, and eventual convergence to a streamlined solution.

motion. Conversely, the ℓ^{∞} metric inadvertently incentivizes excessive joint motion, since the slower robotic system can move without imposing an additional total cost. This results in unnecessary motion, as seen in Figure 1, where the optimal trajectory moves further left along the *x*-axis than is strictly necessary, since such motion is not penalized by the ℓ^{∞} metric. The Euclidean ℓ^2 metric provides a middle ground between the two options: both excessive waiting and excessive joint motion are penalized.

Other choices of ℓ^p distances, with 1 , can alsobe used, with low values of <math>p favoring joint motion and high values of p favoring individual motion. Because freespace optimal trajectories for ℓ^p distances with 1are straight lines, in*simple cases*the long-term behaviorof trajectory planners will resemble the Euclidean solutionFigure 2. However, in complex scenarios, different choicesof <math>p will lead to different trajectories.

Lastly, we demonstrate the fact that the choice of changing the Extend function, by working with \mathbb{R}^2 with the ℓ^1 metric and the *Manhattan trajectories*, which adjust each coordinate one at a time. Asymptotically-optimal ℓ^1 trajectories are again recovered, as in Figure 3.

Remark III.1. This example additionally demonstrates the reason we do not consider auxiliary cost functions in our framework. Namely, if we were interested in identifying Euclidean shortest trajectories using a Manhattan Extend function, we would fail. This is, perhaps, surprising given that the Manhattan metric and Euclidean metric are related by the bi-Lipschitz inequality

$$d_{\ell^2}(p,q) \le d_{\ell^1}(p,q) \le \sqrt{2} d_{\ell^2}(p,q),$$

which preserves many geometric notions. It is, therefore, unclear under what conditions on a cost make it compatible with a search framework.

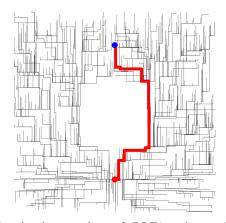


Fig. 3: An implementation of RRT* using a Manhattan Extend function is asymptotically optimal with respect to the ℓ^1 cost (shown), but not with respect to the Euclidean cost, since it produces staircase trajectories whose Euclidean length corresponds to the *Manhattan* distance.

B. Coupled Reeds-Shepp Vehicles

Let us describe a more involved example, using car-like robots. We prove in Section III-B1 that a single-vehicle search problem for the Reeds-Shepp vehicle satisfies Assumptions 1, then discuss the joint planning space in further detail in Section III-B2, and demonstrate joint trajectory planning for two and three vehicles in III-B3

1) Reeds-Shepp car: The Reeds-Shepp car model is the standard representation of a vehicle for trajectory planning problems in low-speed environments. It represents a vehicle using three coordinates: the planar location (x, y) and a heading θ . Motion in response to the velocity action v and steering action u is modeled using the equations

$$\dot{x} = v \cos \theta$$
 $\dot{y} = v \sin \theta$ (2)

$$\dot{\theta} = uv$$
 $|u| \le \frac{|v|}{\rho}$, (3)

where ρ is the turning radius of the vehicle. The Reeds-Shepp model enforces the $|v| \leq 1$ constraint. According to Reeds-Shepp theory [46], [47], optimal trajectories for the Reeds-Shepp vehicle are given by a combination of straight trajectories and maximal-angle turns with |v| = 1.

Remark III.2. One can furthermore impose the constraint $v \ge 0$, producing a Dubins vehicle model. The Dubins vehicle is not short-time controllable (e.g. backwards displacement is only possible via long trajectories), finite-length trajectories are not reversible, and its state space is not modeled by a metric space. We will, therefore, not consider it here.

The state space \widehat{RT} for the Reeds-Shepp vehicle can be given as a metric-measure space of a *sub-Finsler manifold*, see [47], [2]. Specifically, \widehat{RT} is the space $\mathbb{R}^3 = \{(x, y, \theta)\}$ equipped with the vector fields $\xi(x, y, \theta) = (\cos(\theta), \sin(\theta), 0)$ and $\eta(x, y, \theta) = (0, 0, 1)$. One interprets ξ as motion in the forward direction and η as a rotation. A trajectory in \widehat{RT} is then a *controllable* trajectory (also known as *permissible* or *horizontal*) if $(\dot{x}(t), \dot{y}(t), \dot{\theta}(t)) \in \text{span}(\xi, \eta)$. The plane spanned

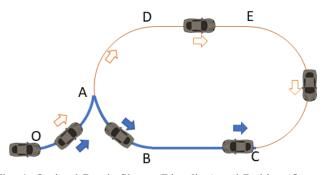


Fig. 4: Optimal Reeds-Shepp (Blue line) and Dubins (Orange line) trajectories.

by ξ and η changes depending on the basepoint (Figure 5), so that combining forward/backward motion and left/right turns unlocks sideways motion, as is familiar from parallel parking. Mathematically, this is encoded by the Lie bracket of the two vector fields: the $[\xi, \eta] = (-\sin(\theta), \cos(\theta), 0)$ encodes sideways motion.




Fig. 5: Sub-Finsler geometry encodes non-holonomic controls by specifying a linear subspace of controllable directions at each point.

Given a controllable trajectory $\gamma(t)$, one can write $\dot{\gamma} = v\xi + i\xi$ $u\eta$. Choosing a norm $\|\cdot\|$ on span (ξ,η) allows one to compute the length of γ as $\ell(\gamma) = \int \|\dot{\gamma}(t)\| dt$. One shows that any two points in \widetilde{RT} are connected by a finite-length pair of points, and defines a sub-Finsler metric d(p,q) on RT, given by the infimum of lengths of controllable trajectories joining p and q. If the norm $\|\cdot\|$ is induced by an inner product, then the metric is called sub-Riemannian. For the Reeds-Shepp vehicle, taking $||(u, v)|| = \max(|u|, 2\pi\rho |v|)$ gives a sub-Finsler metric d such d(p,q) equals the shortest possible transition time for a Reeds-Shepp vehicle from pose p to pose q. (Note that while the Reeds-Shepp model appears to prohibit turning in place, one can effectively do so by rapidly alternating the motion direction and turning angle.) One then shows that small balls $B((x, y, \theta), r)$ are approximated (see the Ball-Box Theorem in [2]) by boxes

Box
$$((x, y, \theta), r) = \{(x, y, \theta) + u\xi + v\eta + w[\xi, \eta]:$$

 $|\xi| \le r, |u| \le r, |v| \le r, |w| \le \sqrt{r}\}.$

That is, each ball contains a box of a similar radius and is, in turn, contained in a slightly larger box. One concludes that the notion of continuity on (X, d) is the same as on \mathbb{R}^3 with the Euclidean metric. Additionally, if we take μ to be

Lebesgue measure on \mathbb{R}^3 we have that $\mu(B((x, y, z), r))$ is approximately r^4 and conclude that (X, d, μ) is Q-Ahlfors-regular on small scales for Q = 4.

In practice, one can compute the Reeds-Shepp distance by finding optimal straight-trajectory and radial-trajectory distances as in Figure 4 and computing the length of the resulting trajectory. For our illustrations, we use the implementation of this algorithm in the OMPL Library [48].

From the description of the underlying geometry, we conclude:

Theorem III.3. Consider any search problem incorporating the following data:

- 1) The space \widetilde{RT} equipped with the Reeds-Shepp distance d and Lebesgue measure μ ,
- 2) Any $X_{\text{free}} \subset X_{\text{rand}} \subset X$ such that $0 \leq \mu(X_{\text{rand}}) \leq \infty$,
- 3) A function Extend that provides Reeds-Shepp geodesics,
- 4) A function Random that is uniformly distributed on X_{free} .

Then the search problem satisfies Assumptions 1 with Q = 4. In particular, one obtains convergence guarantees for PRM*, RRT, and RRT* as in Theorem II.1, using Q = 4.

2) Fleet of Reeds-Shepp cars: A search problem for a fleet of n Reeds-Shepp vehicles can be immediately constructed as in Section III-A, with convergence guarantees coming from Theorems II.1, II.4, and III.3. Let us describe a particular implementation of this joint search process more explicitly.

We represent a fleet of n cars as a Cartesian product of individual vehicle configurations. That is, a fleet is represented by 3n coordinates $(x_1, y_1, \theta_1), \ldots, (x_n, y_n, \theta_n)$, with each car *i* satisfying the motion equations in §III-B1. Correspondingly, we model the motion of the fleet as a single 3n-dimensional joint motion function (or *multitrajectory*)

$$P(t) = (x_1(t), y_1(t), \theta_1(t), \dots, x_n(t), y_n(t), \theta_n(t))$$
(4)

that can be decomposed, via projection, into trajectories

$$p_i(t) = (x_i(t), y_i(t), \theta_i(t)) \tag{5}$$

for each car *i*.

Conversely, suppose we are given starting and ending poses for the fleet:

$$a = (x_1, y_1, \theta_1, \dots, x_n, y_n, \theta_n), \tag{6}$$

$$b = (x'_1, y'_1, \theta'_1, \dots, x'_n, y'_n, \theta'_n),$$
(7)

For each vehicle, let T_1 be the Reeds-Shepp distance between (x_i, y_i, θ_i) and (x'_i, y'_i, θ'_i) and $p_i^{RS}(t)$ the unit-speed Reeds-Shepp geodesic joining these poses, with $t \in [0, T_i]$. Fix a coupling parameter $1 \le p \le \infty$. Then the distance d on the joint planning space between P and P' is given by $||(T_i)||_p$, and we combine the trajectories into a multi-trajectory P(T) with $t \in [0, ||(T_i)||_p]$ given by

$$p_i(t) = p_i^{RS} \left(t \frac{T_i}{\|(T_i)\|)_p} \right).$$

By Lemma II.9, P(T) is then a unit-speed geodesic in the joint space.

Remark III.4. For $p = \infty$, the distance can be equivalently expressed as

$$d_{\infty}(a,b) = \min. \text{ Time}(P), \tag{8}$$

where Time(P) is the time necessary to complete the multitrajectory P and the minimum is taken over all multitrajectories P joining a to b, subject to the model's constraints.

Remark III.5. Note also that at this stage of model development, we have not specified X_{free} , so that the vehicles do not detect any collisions, including collisions with each other, and may pass through each other. This allows us to obtain the optimal multi-trajectories P(t) explicitly and will be rectified when we choose X_{free} to avoid collisions below.

Next, we equip our search space with a measure, search space, and random variable. The natural measure for the Reeds-Shepp vehicle happens to be the Lebesgue measure of \mathbb{R}^3 , so the multi-vehicle space is again equipped with the Lebesgue measure on \mathbb{R}^{3n} . The resulting metric-measure-space is Q-Ahlfors-regular on small scales with dimension Q = 4n, since the individual vehicle's configuration space is Q_i -Ahlfors-regular on small scales with $Q_i = 4$. We restrict our attention to a rectangular search region $X_{\text{rand}} = [0, W]^{3n}$, and give it a random variable Random by combining 3n-many copies of a uniform random variable on [0, W].

In building X_{free} , we avoid three types of collisions: (i) inter-vehicle collisions, (ii) collisions by individual vehicles with environmental obstacles, and (iii) trajectories that allow an individual vehicle to leave the model's region (note that the trajectories are non-linear so this is not automatic). For collision-avoidance purposes, we model the vehicles as a union of two (Euclidean) disks of radius r centered at the coordinates $F_i = (x_i, y_i)$ and $R_i = (x_i, y_i) - 1.5r(\cos(\theta_i), \sin(\theta_i))$. Intervehicle collisions are prohibited by restricting the Euclidean distance between any pair of disks $i \neq j$:

$$d(F_i, F_j) \ge 2r, \qquad d(F_i, R_j) \ge 2r, \\ d(R_i, F_j) \ge 2r, \qquad d(R_i, R_j) \ge 2r.$$

For purposes of the implementation, type 2 and type 3 constraints are replaced with a list of edges E_j that may not be touched by any vehicle:

$$d((x_i, y_i), E_j) \ge r,$$

$$d((x_i - 1.5r\cos(\theta_i), y_i - 1.5r\sin(\theta_i)), E_j) \ge r.$$

where the Euclidean distance to the edge is computed as the minimum of the distance to the endpoints of E_j and the distance to the perpendicular projection of (x_i, y_i) to the line containing E_j .

3) Simulations: We now demonstrate specific applications of the above search problem in the cases n = 2 and n = 3.

Note that precise joint motion planning for small numbers of vehicles is required even when planning for larger numbers of vehicles. In such settings, local conflicts in trajectories are resolved by locally increasing the dimension of the problem in the relevant region. In the local *sub-dimensional expansion* problem, a limited number of vehicles enter a box with specific poses and need to leave with desired poses while avoiding each other and other obstacles in the box. We assume that the problem cannot be simplified any further by reassigning the tasks or similar methods, and joint planning is needed.

Consider first the scenario shown in Figure 6, where two cars are navigating a small region with obstacles: the blue car is moving from the bottom-right corner of the region, with starting pose [70, 20, π], to the upper-left corner of the region, with ending pose [30, 80, 0]; while the red car is positioned in the middle of the region with pose [50, 57.5, $\pi/2$], and needs to return to the same pose.

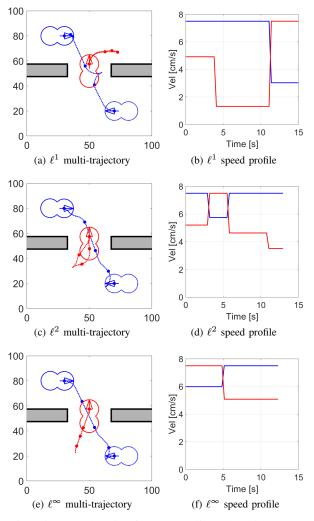


Fig. 6: Trajectory planning for two car-like robots in a 100x100 cm^2 region with obstacles using (a) ℓ^1 -norm, (c) ℓ^2 -norm, and (d) ℓ^{∞} -norm. We show the starting pose of each vehicle using dashed lines and arrows, and the final pose using solid lines and arrows. Static environmental obstacles are shown as gray boxes. The speed of each vehicle over time is shown in the corresponding figures (b), (d), (f).

We perform trajectory planning with respect to coupling parameters p = 1, p = 2, and $p = \infty$, corresponding (see Sections II-C, III-A). The three planning tasks result in different multi-trajectories, shown in (a,c,e) of Figure 6, each of which is near-optimal for the respective metric.

The distinction between the three multi-trajectories is ap-

parent in the speed profiles¹ seen in (b,d,f) in Figure 6. We note that:

- the ℓ^{∞} planner provides the fastest multi-trajectory (12.3s), since the ℓ^{∞} cost of the multi-trajectory corresponds exactly to the time required to traverse it; while the ℓ^2 and ℓ^1 multi-trajectories take longer to traverse (12.9s and 15s, respectively),
- the l¹ planner provides the smallest total amount of motion (152.4cm total), since the l¹ cost computes the total travel distance for both vehicles; while the l² and l[∞] multi-trajectories have longer total travel distance (158.5cm and 158.6cm, respectively),
- the speeds of the two cars are highly matched in the l[∞] case, which prioritizes joint motion, and is highly varying in the l¹ case, which prioritizes individual motion; with l² motion providing a middle ground.

The simulations thus illustrate the fact that the p value in the ℓ^p metric provides a way to choose the extent to calibrate the planner to the designer's preference in the tradeoff between fastest-motion or shortest-total-motion multi-trajectories.

Next, Figure 7 shows the simulation results for three Reeds-Shepp cars maneuvering in an environment with polygonal obstacles with an ℓ^2 cost function, which provides a compromise between the shortest-time and shortest-total-length options for multi-trajectory planning.

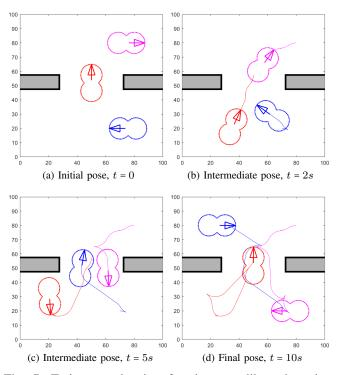


Fig. 7: Trajectory planning for three car-like robots in a $100x100 \ cm^2$ area. The red robot returns to its initial pose, while the blue and magenta robots switch sides.

¹Note that the multi-trajectories are parametrized such that the faster car is always moving at the maximum allowed speed, which does *not* correspond to a unit-speed parametrization in the ℓ^p metric.

In this example, the blue and magenta cars move from initial poses of $[70, 20, \pi]$ and [80, 80, 0], as shown in Figure 7a, to their destinations at [30, 80, 0] and $[70, 20, \pi]$, respectively, while the red gatekeeper car returns to its original pose $[50, 57.5, \pi/2]$ as shown in Figure 7d. Static environmental obstacles are shown as gray boxes.

We show two important intermediate poses for the fleet. First, in Figure 7b, we see that the blue and magenta cars have changed direction and started to move toward the center of the region, while the red car has started to make space for their trajectories. Next, in Figure 7c, the red car is out of the way of the blue and red cars, and the blue and magenta cars move through the opened passage at the same time. Finally, the blue and magenta cars reach their destinations in Figure 7d, and the red car returns to its initial pose at the center of the region.

C. Fractal trajectory Planning

Our assumptions, while motivated by vehicle trajectory planning, apply to a wide range of scenarios. We illustrate this by implementing RRT* in the *Sierpinski gasket* S, a self-similar fractal set in \mathbb{R}^2 of Hausdorff dimension $Q = \frac{\log 3}{\log 2}$.

We start by describing the Sierpinski gasket, making use of the notation and results of [49]. A common description of S is as follows: start with a solid equilateral triangle, remove the central triangle defined by the mid-points of the sides, and repeat the process iteratively with the remaining three triangles. To specify a point $p \in S$, we can specify a sequence of triangles that it resides in, e.g., the bottom-left corner of the top triangle is given by p = (0, 1, 1, ...) where the 0 indicates that it is in the top triangle, and the 1s indicate that under further subdivisions p remains in the left triangle. Here, we use the convention that 0 is the top triangle, 1 is the left one, and 2 is the right one. Note that infinite sequences correspond to points, while finite sequences can be interpreted as "triangular" subsets of \mathcal{S} . As with real numbers, a point may have multiple descriptions, e.g., $(0,\overline{1}) = (1,\overline{0})$. We can convert a digit sequence $(a_i)_{i=1}^{\infty}$ into Cartesian coordinates by taking $(x,y) = \sum_{i=1}^{\infty} 2^{-i} \operatorname{corner}(a_i)$ where $\operatorname{corner}(0) = (1/2, \sqrt{3}/2),$ corner(1) = (0,0), and corner(2) = (1,0).

Distances in S are computed abstractly by taking d(p,q) = $\inf \ell(\gamma)$ where the infimum is taken over all finite-length trajectories $\gamma \subset S \subset \mathbb{R}^2$ joining p and q. One can construct optimal trajectories explicitly as follows. Start by zooming in and orienting S such that p is in the left triangle and q is in the right triangle, i.e. after normalization we have $p = (1, p_2, p_3, ...)$ and $q = (2, q_2, q_3, ...)$. While there are, in some cases, as many as five optimal trajectories between p and q, we construct a specific one as follows. One possibility is that an optimal trajectory passes through the mid-point indexed by $(1,\overline{2}) = (2,\overline{1})$. From here, it goes left towards p through the vertices $(1, p_2, \ldots, p_i, \overline{2})$, and to the right towards q through the vertices $(2, q_2, \ldots, q_i, \overline{1})$. Another possibility is that an optimal trajectory passes through the higher vertices $(1,\overline{0})$ and (2,0), in which case we connect p to (1,0) as before by replacing digits, then connect $(1,\overline{0})$ to $(2,\overline{0})$, and then interpolate towards q as before. In our implementation, we compute both of these trajectories and return the shorter one. A random point in S can be selected by specifying a random infinite digit sequence, at each stage choosing uniformly between 0, 1, 2. The resulting random variable is uniformly distributed with the measure μ that assigns each triangle of depth size 3^{-n} . Equivalently, we can select a random point in the interval [0, 1], extract its base-3 digits, and reinterpret the sequence of digits as a point in S.

The resulting metric-measure space is Q-Ahlfors-regular at small scales with $Q = \frac{\log 3}{\log 2}$, which can be seen from the self-similarity of the space. The identification of any of the three first-level triangles and the full space rescales the measure by a factor 3 (since it is made up of three identical triangles) and distances by a factor 2 (with the right choice of coordinates, the mapping is given by $(x, y) \mapsto (2x, 2y)$ which doubles lengths).

We conclude that any search problem on S implementing the above data satisfies Assumptions 1 and obtains the convergence guarantees of Theorem II.1 with $Q = \frac{\log 3}{\log 2}$. We show the results of two RRT* searches in S in Figure 8.

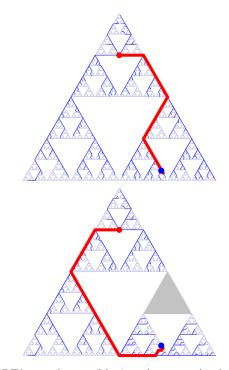


Fig. 8: RRT* search tree (blue) and near-optimal trajectories (red) in the Sierpinski gasket S, after 200 iterations. The top figure shows unobstructed trajectory-finding. The bottom figure's grey region indexed by (2,0) was obstructed.

IV. SUMMARY AND CONCLUSIONS

We provided a new, broader framework for trajectory planning using sampling-based algorithms, including PRM*, RRT, and RRT*, and proved the probabilistic completeness and asymptotic optimality of these algorithms under our broader assumptions. We then showed that multiple systems can be combined into a single larger system using a coupling parameter p, in a way that maintains compatibility with the framework and the resulting convergence guarantees. We demonstrated the framework in three settings. First, we worked with simple linear robots, illustrating the effect of the coupling parameter p on the motion planning problem results, including some undesirable side-effects of the choices p = 1 and $p = \infty$. We then applied the algorithms to the task of multi-trajectory planning for multiple car-like robots by combining several Reeds-Shepp vehicle state spaces into a single metric space using an ℓ^p distance. We showed that the resulting multi-trajectories depended on the parameter p, providing either lowest-total-length multi-trajectories for small values of p or fastest-time multi-trajectories for high values of p, with p = 2 providing convenient intermediate parameter. We finished with an illustration of our framework in the highly non-Euclidean setting of the Sierpinski gasket fractal.

The next step in the development of the method is to extend the framework to allow the minimization of costs that are not given by lengths of trajectories. As was illustrated in Figure 3, motion planning is very sensitive to the particular choices of data, including the specific choice of Extend function, and it is unclear at the moment what conditions on the cost functional are sufficient to guarantee convergence.

REFERENCES

- R. Montgomery, A tour of subriemannian geometries, their geodesics and applications, vol. 91 of Mathematical Surveys and Monographs. American Mathematical Society, Providence, RI, 2002.
- [2] F. Jean, Control of Nonholonomic Systems: From Sub-Riemannian Geometry to Motion Planning. Springer, 2014.
- [3] A. Ardentov, G. Bor, E. L. Donne, R. Montgomery, and Y. Sachkov, "Bicycle paths, elasticae and sub-riemannian geometry," *Nonlinearity*, vol. 34, pp. 4661–4683, jun 2021.
- [4] A. A. Ardentov, Y. L. Karavaev, and K. S. Yefremov, "Euler elasticas for optimal control of the motion of mobile wheeled robots: the problem of experimental realization," *Regul. Chaotic Dyn.*, vol. 24, no. 3, pp. 312– 328, 2019.
- [5] V. Varricchio and E. Frazzoli, "Asymptotically Optimal Pruning for Nonholonomic Nearest-Neighbor Search," in 2018 IEEE Conference on Decision and Control (CDC), pp. 4459–4466, 2018.
- [6] L. Janson, B. Ichter, and M. Pavone, "Deterministic sampling-based motion planning: Optimality, complexity, and performance," *The International Journal of Robotics Research*, vol. 37, no. 1, pp. 46–61, 2018.
- [7] Y. Zhang, J. Zhang, J. Zhang, J. Wang, K. Lu, and J. Hong, "A Novel Learning Framework for Sampling-Based Motion Planning in Autonomous Driving," *Proceedings of the AAAI Conference on Artificial Intelligence*, vol. 34, pp. 1202–1209, Apr. 2020.
- [8] K. Solovey and M. Kleinbort, "The critical radius in sampling-based motion planning," *The International Journal of Robotics Research*, vol. 39, pp. 266–285, Mar. 2020.
- [9] L. E. Kavraki, P. Švestka, J.-C. Latombe, and M. H. Overmars, "Probabilistic roadmaps for path planning in high-dimensional configuration spaces," *IEEE Transactions on Robotics and Automation*, vol. 12, pp. 566–580, Aug. 1996.
- [10] S. M. Lavalle, "Rapidly-Exploring Random Trees: A New Tool for Path Planning," tech. rep., 1998.
- [11] S. M. LaValle and J. J. Kuffner, *Rapidly-Exploring Random Trees:* Progress and Prospects. 2000.
- [12] A. Ranganathan and S. Koenig, "PDRRTs: Integrating graph-based and cell-based planning," in 2004 IEEE/RSJ International Conference on Intelligent Robots and Systems (IROS), vol. 3, pp. 2799–2806 vol.3, Sept. 2004.
- [13] S. M. LaValle, Planning Algorithms. Cambridge university press, 2006.
- [14] A. Agha-Mohammadi, S. Chakravorty, and N. M. Amato, "Samplingbased nonholonomic motion planning in belief space via Dynamic Feedback Linearization-based FIRM," in 2012 IEEE/RSJ International Conference on Intelligent Robots and Systems, (Vilamoura-Algarve, Portugal), pp. 4433–4440, Oct. 2012.

- [15] Q. H. Do, S. Mita, and K. Yoneda, "A Practical and Optimal Path Planning for Autonomous Parking Using Fast Marching Algorithm and Support Vector Machine," *IEICE Transactions on Information and Systems*, vol. E96.D, no. 12, pp. 2795–2804, 2013.
- [16] M. Elbanhawi and M. Simic, "Sampling-Based Robot Motion Planning: A Review," *IEEE Access*, vol. 2, pp. 56–77, 2014.
- [17] S. Karaman and E. Frazzoli, "Sampling-based algorithms for optimal motion planning," *The International Journal of Robotics Research*, vol. 30, pp. 846–894, June 2011.
- [18] L. Palmieri, S. Koenig, and K. O. Arras, "RRT-based nonholonomic motion planning using any-angle path biasing," in 2016 IEEE International Conference on Robotics and Automation (ICRA), (Stockholm), pp. 2775–2781, May 2016.
- [19] S. Choudhury, S. Scherer, and S. Singh, "RRT*-AR: Sampling-based alternate routes planning with applications to autonomous emergency landing of a helicopter," in 2013 IEEE International Conference on Robotics and Automation, (Karlsruhe, Germany), pp. 3947–3952, May 2013.
- [20] M. Otte and E. Frazzoli, "RRTX: Asymptotically optimal single-query sampling-based motion planning with quick replanning," *The International Journal of Robotics Research*, vol. 35, pp. 797–822, Sept. 2015.
- [21] V. Varricchio, B. Paden, D. Yershov, and E. Frazzoli, "Efficient Nearest-Neighbor Search for Dynamical Systems with Nonholonomic Constraints," arXiv preprint arXiv:1709.07610, 2017.
- [22] J. Denny, R. Sandström, A. Bregger, and N. M. Amato, "Dynamic region-biased rapidly-exploring random trees," in *Algorithmic Foundations of Robotics XII*, pp. 640–655, Springer, 2020.
- [23] V. Vonásek, R. Pěnička, and B. Kozlíková, "Searching Multiple Approximate Solutions in Configuration Space to Guide Sampling-Based Motion Planning," *Journal of Intelligent & Robotic Systems*, vol. 100, pp. 1527–1543, Dec. 2020.
- [24] M. Tsao, K. Solovey, and M. Pavone, "Sample complexity of probabilistic roadmaps via \$\epsilon\$-nets," in 2020 IEEE International Conference on Robotics and Automation (ICRA), pp. 2196–2202, 2020.
- [25] M. Xanthidis, J. M. Esposito, I. Rekleitis, and J. M. O'Kane, "Motion Planning by Sampling in Subspaces of Progressively Increasing Dimension," *Journal of Intelligent & Robotic Systems*, vol. 100, pp. 777–789, Dec. 2020.
- [26] J. Wang, M. Q.-H. Meng, and O. Khatib, "EB-RRT: Optimal Motion Planning for Mobile Robots," *IEEE Transactions on Automation Science* and Engineering, vol. 17, pp. 2063–2073, Oct. 2020.
- [27] O. Arslan and P. Tsiotras, "Machine learning guided exploration for sampling-based motion planning algorithms," in 2015 IEEE/RSJ International Conference on Intelligent Robots and Systems (IROS), pp. 2646– 2652, IEEE, 2015.
- [28] C. Ekenna, S. Thomas, and N. M. Amato, "Adaptive local learning in sampling based motion planning for protein folding," *BMC Systems Biology*, vol. 10, Aug. 2016.
- [29] S. Karaman and E. Frazzoli, "Sampling-based optimal motion planning for non-holonomic dynamical systems," in *IEEE-ICRA*, pp. 5041–5047, May 2013.
- [30] M. Kleinbort, K. Solovey, Z. Littlefield, K. E. Bekris, and D. Halperin, "Probabilistic Completeness of RRT for Geometric and Kinodynamic Planning With Forward Propagation," *IEEE Robotics and Automation Letters*, vol. 4, pp. x–xvi, Apr. 2019.
- [31] K. Solovey, L. Janson, E. Schmerling, E. Frazzoli, and M. Pavone, "Revisiting the asymptotic optimality of RRT*," in 2020 IEEE International Conference on Robotics and Automation (ICRA), pp. 2189–2195, 2020.
- [32] R. Shome, "Roadmaps for Robot Motion Planning with Groups of Robots," *Curr Robot Rep*, vol. 2, pp. 85–94, Mar. 2021.
- [33] E. Schmerling, L. Janson, and M. Pavone, "Optimal sampling-based motion planning under differential constraints: The driftless case," in 2015 IEEE International Conference on Robotics and Automation (ICRA), (Seattle, WA, USA), pp. 2368–2375, May 2015.
- [34] L. Janson, E. Schmerling, A. Clark, and M. Pavone, "Fast marching tree: A fast marching sampling-based method for optimal motion planning in many dimensions," *The International Journal of Robotics Research*, vol. 34, pp. 883–921, June 2015.
- [35] J. Denny, R. Sandström, A. Bregger, and N. M. Amato, "Dynamic region-biased rapidly-exploring random trees," in *Twelfth International Workshop on the Algorithmic Foundations of Robotics (WAFR)*, 2016.
- [36] K. Solovey, O. Salzman, and D. Halperin, "Finding a needle in an exponential haystack: Discrete RRT for exploration of implicit roadmaps in multi-robot motion planning," *The International Journal of Robotics Research*, vol. 35, pp. 501–513, Apr. 2016.
- [37] G. Wagner, M. Kang, and H. Choset, "Probabilistic path planning for multiple robots with subdimensional expansion," in 2012 IEEE

International Conference on Robotics and Automation, pp. 2886–2892, IEEE, 2012.

- [38] G. Wagner and H. Choset, "Subdimensional expansion for multirobot path planning," *Artificial Intelligence*, vol. 219, pp. 1–24, 2015.
- [39] H. Wang and M. Rubenstein, "Shape formation in homogeneous swarms using local task swapping," *IEEE Transactions on Robotics*, 2020.
- [40] M. Turpin, N. Michael, and V. Kumar, "CAPT: Concurrent assignment and planning of trajectories for multiple robots," *The International Journal of Robotics Research*, vol. 33, pp. 98–112, Jan. 2014.
- [41] S. Tang and V. Kumar, "A complete algorithm for generating safe trajectories for multi-robot teams," in *Robotics Research*, pp. 599–616, Springer, 2018.
- [42] H. Ma, D. Harabor, P. Stuckey, J. Li, and S. Koenig, "Searching with consistent prioritization for multi-agent path finding," in *Proceedings of* the AAAI Conference on Artificial Intelligence (AAAI), 2019.
- [43] J. Karlsson, J. Tumova, C.-I. Vasile, S. Karaman, and D. L. Rus, "Multi-Vehicle Motion Planning for Social Optimal Mobility-on-Demand," in *IEEE-ICRA*, pp. 7298–7305, May 2018.
- [44] D. L. Cohn, *Measure theory*. Birkhäuser Advanced Texts: Basler Lehrbücher. [Birkhäuser Advanced Texts: Basel Textbooks], Birkhäuser/Springer, New York, second ed., 2013.
- [45] S. Karaman, M. R. Walter, A. Perez, E. Frazzoli, and S. Teller, "Anytime motion planning using the RRT," in *Robotics and Automation (ICRA)*, 2011 IEEE International Conference On, pp. 1478–1483, 2011.
- [46] J. Reeds and L. Shepp, "Optimal paths for a car that goes both forwards and backwards," *Pacific Journal of Mathematics*, vol. 145, pp. 367–393, Oct. 1990.
- [47] H. J. Sussmann and G. Tang, "Shortest paths for the Reeds-Shepp car: A worked out example of the use of geometric techniques in nonlinear optimal control," Tech. Rep. Report SYCON-91-10, Rutgers University, 1991.
- [48] L. E. Kavraki, "The Open Motion Planning Library." https://ompl. kavrakilab.org/, 2019.
- [49] C. M. Davis, L. A. LeGare, C. W. McCartan, and L. G. Rogers, "Geodesic interpolation on Sierpiński gaskets," *J. Fractal Geom.*, vol. 8, no. 2, pp. 117–152, 2021.