Object-Based Augmentation Improves Quality of Remote Sensing Semantic Segmentation

Svetlana Illarionova^{*a*,*}, Sergey Nesteruk^{*a*}, Dmitrii Shadrin^{*a*}, Vladimir Ignatiev^{*a*}, Mariia Pukalchik^{*a*} and Ivan Oseledets^{*a*}

^aSkolkovo Institute of Science and Technology, Moscow 143025, Russia

ARTICLE INFO

Keywords: image augmentation satellite imagery convolutional neural networks semantic segmentation

ABSTRACT

Today deep convolutional neural networks (CNNs) push the limits for most computer vision problems, define trends, and set state-of-the-art results. In remote sensing tasks such as object detection and semantic segmentation, CNNs reach the SotA performance. However, for precise performance, CNNs require much high-quality training data. Rare objects and the variability of environmental conditions strongly affect prediction stability and accuracy. To overcome these data restrictions, it is common to consider various approaches including data augmentation techniques. This study focuses on the development and testing of object-based augmentation. The practical usefulness of the developed augmentation technique is shown in the remote sensing domain, being one of the most demanded in effective augmentation techniques. We propose a novel pipeline for georeferenced image augmentation that enables a significant increase in the number of training samples. The presented pipeline is called object-based augmentation (OBA) and exploits objects' segmentation masks to produce new realistic training scenes using target objects and various label-free backgrounds. We test the approach on the buildings segmentation dataset with six different CNN architectures and show that the proposed method benefits for all the tested models. We also show that further augmentation strategy optimization can improve the results. The proposed method leads to the meaningful improvement of U-Net model predictions from 0.78 to 0.83 F1-score.

1. Introduction

Machine learning models depend drastically on the data quality and its amount. In many cases, using more data allows the model to reveal hidden patterns deeper and achieve better prediction accuracy [39]. However, gathering of a high-quality labeled dataset is a time-consuming and expensive process [32]. Moreover, it is not always possible to obtain additional data: in many tasks, unique or rare objects are considered [28] or access to the objects is restricted [15]. In other tasks, we should gather data rapidly [37]. The following tasks are among such challenges: operational damage assessment in emergency situations [30], medical image classification [25]. There are different approaches to address dataset limitations: pseudo labeling, special architectures development, transfer learning [46], [3], [2], [29]. Another standard method to address this issue is image augmentation. Augmentation means applying transformations (such as flip, rotate, scale, change brightness and contrast) to the original images to increase the size of the dataset [4].

In this study, we focus on augmentation techniques for the remote sensing domain. Lack of labeled data for particular remote sensing tasks makes it crucial to generate more training samples artificially and prevent overfitting [48]. However, simple color and geometrical transformations fail to meet all geospatial demands. The goal of this work is to propose an object-based augmentation (OBA) pipeline for the semantic segmentation task that works with high-resolution georeferenced satellite images. Naming our augmentation methodology object-based, we imply that this technique targets separate objects instead of whole images. The idea behind the approach is to crop objects from original images using their masks and pasting them to a new background. Every object and background can be augmented independently to increase the variability of training images; shadows for pasted objects also can be added artificially. We show that our approach is superior to the classic image-based methods in the remote sensing domain despite its simplicity. The pipeline is tested in a building segmentation task using U-Net [36] and Feature Pyramid Network (FPN) [23] with three different encoder sizes to reveal a relationship between convolutional neural network (CNN) architecture and augmentation benefit.

The main contributions of this paper are:

- We propose a novel for remote sensing domain simple and efficient augmentation scheme called OBA that improves CNN model generalization for satellite images.
- We test the proposed method on the building segmentation task and show that our approach outperforms common augmentation approaches.
- We show that OBA parameters can be efficiently optimized for better performance.

The underlying code with experiments will be shared.

The remaining paper is organized as follows: Section 2 describes common augmentation approaches for remote sensing problems; Section 3 describes object-based augmentation methodology and the practical way to tune augmentation hyperparameters; Section 4 illustrates the experiments

^{*}Corresponding author

[🖄] S.Illarionova@skoltech.ru (Svetlana Illarionova)

scheme; Section 5 reports the results and the influence of the training pipeline, and dataset size on the final score.

2. Related works

We can split all image augmentations into two groups according to the target. Image-based augmentations transform the entire image. On the contrast, object-based augmentation technique targets every object in the image independently [10], [27]. It makes augmentations more flexible and provides a better way to handle sparse objects which is particularly useful for remote sensing problems. However, this novel approach has not been studied yet in the remote sensing domain.

In [50], for the object detection task, they perform image transformations individually within and outside bounding boxes. They also change bounding box position regarding the background. In [47] authors clip area with the target object and replace it with the same class object from another image. However, the bounding box's background is still from the source image of the new object. It makes generated image less realistic and can affect further classification. In [10], for semantic segmentation, authors use objects' masks to create new images with pasted objects.

Another notable augmentation approach is based on generative adversarial neural networks (GANs) [31]. It generates completely new training examples that can benefit the final model performance [9]. However, this approach requires training an auxiliary model that produces training samples for the main model. In this work, we focus only on augmentation approaches that require neither major changes in the training loop nor much computational overhead.

Augmentation is extensively used in various areas. In [33], they proposed augmentation for medical images aimed to classify skin lesions. In [41], augmentation was implemented for underwater photo classification. Another sphere of study that processes images distinguished from regular camera photos is remote sensing [14].

The most frequently used augmentation approach in remote sensing is also color and geometrical transformations [45] [49], [19], [16]. In [21], rescaling, slicing, and rotation augmentations were applied in order to increase the quantity and diversity of training samples in building semantic segmentation task. In [35], authors implemented "random rotation" augmentation method for small objects detection. In [38], authors discussed advances of augmentation leveraging in the landcover classification problem with limited training samples. Another task and augmentation approach is described in [43]. The authors used 3D ship models to insert them into the background obtained from high-resolution satellite images. Another augmentation approach with 3D models leveraging for aircraft detection was described in [44]. The main limitation of listed works is related to 3D models' unavailability for most remote sensing problems. The above overview clearly states the importance of the augmentation techniques in current computer vision research as well as high capabilities for making the trained models more genTable 1

BASE COLOR AND GEOMETRICAL TRANSFORMATIONS FROM ALBUMENTATIONS PACKAGE.

| Transformation | Description | | | | |
|--------------------|-------------------------------------|--|--|--|--|
| RandomRotate90 | Randomly rotate the input by 90 | | | | |
| | degrees zero or more times | | | | |
| Flip | Flip the input either horizontally, | | | | |
| | vertically or both | | | | |
| Additive | Add Gaussian noise to | | | | |
| GaussianNoise | the input image | | | | |
| HueSaturationValue | Randomly change hue, | | | | |
| | saturation and value of the | | | | |
| | input image | | | | |
| CLAHE | Apply Contrast Limited Adaptive | | | | |
| | Histogram Equalization to the | | | | |
| | input image | | | | |
| OpticalDistortion | Apply Barrel Distortion [11] | | | | |
| | to the image | | | | |
| RandomContrast | Randomly change contrast of | | | | |
| | the input image | | | | |
| RandomBrightness | Randomly change brightness | | | | |
| | of the input image | | | | |
| IAAEmboss | Emboss the input image and overlays | | | | |
| | the result with the original image | | | | |
| MotionBlur | Apply motion blur to the input | | | | |
| | image using a random-sized kernel | | | | |
| | | | | | |

eralized and precise. Thus, the improvement of the augmentation techniques is crucial for the development of accurate solutions for practical computer vision tasks.

3. METHODOLOGY

3.1. Object-based augmentation

This section describes the object-based augmentation methodology for the semantic segmentation problem.

Object-based augmentation requires images containing objects with masks and background images. Each object has its ID and shape coordinates extracted from a geojson file. There were two types of background areas: from the initial dataset and new unlabeled images that aim to add diversity into data. An object and a background were chosen randomly. According to the object's coordinates, a crop with a predefined size containing the object was clipped for RGB channels and masks (Figure 1). The background crop has the same size. With some set probability, the object's crop and the background's crop were augmented separately or together using base color and geometrical transformations from Albumentations package [4]. This package is popular both for semantic segmentation task in general and remote sensing domains. The considered in our study transformations are described in Table 1. Since most of the works in remote sensing do not specify albumentations parameters for images augmentation [49], [19], we also set default parameters.

The object extension was then merged with a new background by placing it in a random position strictly within the image crop. Objects number within each image crop was

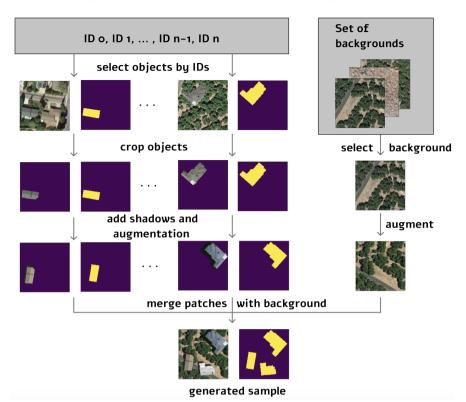

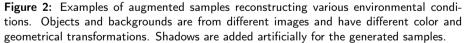


Figure 1: Object-based augmentation (OBA) scheme. For each generated sample, we choose objects from the set of IDs, crop objects according to its footprint, add shadows, conduct geometrical and color transformations, and then merge these cut objects with a new background.





chosen randomly in a predefined range. Overlapping between objects was prohibited.

To make generated samples more realistic, we add shadows using objects' footprints (Figure 2). The mask of the shadowed area is blended with initial background pixels with different intensities.

The entire new sample generating process is conducted during model training. It aimed to ensure greater diversity without memory restrictions related to additional sample storage. Therefore, all functions for object-based augmentation were implemented into the data-loader and generator. New generated samples are also alternated with original samples. In summary, OBA includes the following options:

- Shadows addition (length and intensity may vary);
- Objects number per crop selection (default: up to 3 extra objects);

Table 2

Augmentation approaches comparison for different training set size using U-Net with Resnet34 encoder (F1-score for the test set).

| | Baseline_no_augm | | | Baseline | | | OBA | | |
|--------------------|------------------|------|------|----------|-------|-------|-------|-------|-------|
| Training set size | 1/3 | 2/3 | 1 | 1/3 | 2/3 | 1 | 1/3 | 2/3 | 1 |
| Original test set | 0.415 | 0.43 | 0.45 | 0.751 | 0.785 | 0.788 | 0.787 | 0.81 | 0.829 |
| Generated test set | 0.508 | 0.58 | 0.79 | 0.696 | 0.747 | 0.907 | 0.941 | 0.954 | 0.957 |

Table 3

Augmentation approaches comparison for different CNN models (F1-score for the test set).

| Model | | Baseline_no_augm | | Baseline | | | OBA | | | |
|-------|-------------------|------------------|----------|----------|----------|----------|----------|----------|----------|----------|
| Model | Backbone | Resnet18 | Resnet34 | Resnet50 | Resnet18 | Resnet34 | Resnet50 | Resnet18 | Resnet34 | Resnet50 |
| FPN | Original test | 0.325 | 0.367 | 0.186 | 0.741 | 0.762 | 0.784 | 0.802 | 0.813 | 0.826 |
| FFIN | Generated test | 0.418 | 0.388 | 0.255 | 0.641 | 0.606 | 0.585 | 0.935 | 0.95 | 0.958 |
| U-Net | Original test | 0.435 | 0.45 | 0.34 | 0.766 | 0.788 | 0.766 | 0.807 | 0.829 | 0.824 |
| 0-Net | Generated test | 0.422 | 0.49 | 0.40 | 0.744 | 0.907 | 0.585 | 0.932 | 0.947 | 0.947 |

- Selection of base color and geometrical transformations probability (default: 50%);
- Background images selection (default: 60%);
- Selection of original and generated samples mixing probability (default: 60%).

We compared this augmentation approach with the following alternatives: *Baseline* is training a CNN model using just base color and geometrical augmentations (from Albumentations framework); *Baseline_no_augm* is training a CNN model without any augmentations; *OBA_no_augm* is applying OBA cropping and pasting without generic augmentations; *OBA_no_shadow* is applying OBA cropping and pasting without adding generated shadows to the objects; *OBA_no_background* is applying OBA cropping and pasting using a background from the same image only. Note that all the tested OBA approaches except A use crops from other images to form a background. The summary of the experiments is reflected in Table 5.

3.2. Optimization

The task of optimal augmentation policy choice is a significant part of algorithm adjustment. Many works are devoted to this topic [8], [22], [6]. It is often defined as a combinatorial optimization problem of optimal transformations search within some available set.

To choose the best augmentation strategy, we set experiments with the optimizer from the Optuna software framework [1]. It uses a multivariant Tree-structured Parzen Estimator. Optuna helps to search hyperparameters efficiently and shows significant improvements for various machine learning and deep learning tasks [12], [17]. The optimizer supports earlier pruning to reject weak parameters initialization. As a pruner, we used Optuna's implementation of Median-Pruner. Loss function value after each epoch was evaluated Table 4Dataset description.

| | Train | Validation | Test |
|-----------------------|-------|------------|------|
| Objects number | 955 | 226 | 282 |
| Area in hectars | 390 | 100 | 93 |
| Extra background area | 2000 | 500 | 500 |
| in hectars | | | |

to choose new parameters' values in the searching space. For object-based augmentation, the following parameters were considered:

- Number of generated objects within one crop;
- Probability of the base color transformations;
- Probability of object-based augmentation;
- Probability of extra background usage.

For this study, we set 12 epochs and the same validation samples representation without any modifications to obtain the most equivalent criteria as possible for earlier pruning.

4. EXPERIMENTS

4.1. Dataset

We evaluated the developed augmentation pipeline in the remote sensing semantic segmentation problem, namely the buildings segmentation task. It is an important problem for remote sensing, and it was considered in different studies [34], [21]. Lack of labelled training data makes it suitable for the OBA approach evaluation.

For building segmentation, we used the dataset described in [30]. This dataset was collected for damage assessment in



Figure 3: Train area and mask. The image size is 4418 * 4573 pixels

Table 5 Experiments with different augmentation setups.

| | Base | Shadow | Extra |
|-------------------|--------------|--------------|-----------------------|
| | augm. | | background |
| Baseline_no_augm | × | × | × |
| Baseline | \checkmark | × | × |
| OBA_no_augm | × | \checkmark | ✓ |
| OBA_no_shadow | \checkmark | × | \checkmark |
| OBA_no_background | \checkmark | \checkmark | × |
| OBA | \checkmark | \checkmark | ✓ |

the emergency and included images before and after wildfires in California in 2017. However, we leveraged just data before the event. It covers Ventura and Santa Rosa counties (the total area is about 580 hectares). Very high-resolution RGB images for this region were available through Digitalglobe within their Open Data Program. We used 955 buildings for training and 226 for validation from Ventura and 282 buildings from Santa-Rosa for the test (see Table 4). Objects' masks are presented both in raster TIFF format and vector shapes. Training image is shown in Figure 3.

We selected high-resolution extra background without target objects from Maxar serves [26] (image id is *lnu-lightning-complex-fire*, April 15, 2020, California). We cut test, validation and train images with the total area of about 3000 ha. It includes various land-cover types such as: lawns, individual trees, roads, and forested areas.

4.2. Effect of the train dataset size

To assess the effect of the dataset size on the final model score we considered the following samples portions for train-

ing dataset:

- The entire training dataset;
- 2/3 of the entire training dataset;
- 1/3 of the entire training dataset.

For each experiment, we fixed the same validation set that was not reduced further. For the reduced training dataset, we ran a model on different subsets. There were 2 and 3 subsets for each of the mentioned dataset sizes. The final results for each training subset size were defined as an average. We conducted these experiments for three different training modes: without augmentation (*Baseline_no_augm*), with base color and geometrical transformations (*Baseline*), with object-based augmentation (*OBA*).

To evaluate how original and generated samples affect the final score the following experiment was conducted:

- 1. Pretrain model using just generated samples for predefined fixed number of epochs: 5, 10, 15, or 20;
- 2. Continue training using just original samples for predefined fixed number of epochs: 2, 4, or 8.

Therefore, we aimed to obtain 12 models that utilize for training different proportions of generated and original samples. Such methodological experiments allow us to obtain results that provide important information on the best possible training strategy in order to achieve the highest score. Also, results are useful for performing further analysis of the sensitivity of models performance and training procedure to the developed augmentation technique which in turn allow using the most beneficial aspects of the proposed augmentation algorithm.

Table 6

F1-score results with augmentation pretraining, and finetuning on original data (U-Net with ResNet-34 encoder).

| | F | Results o | n | Results on | | | |
|--------------------|--------------------|-------------|-------|---------------|-------|-------|--|
| | | initial set | | augmented set | | | |
| | Fine-tuning epochs | | | | | | |
| Pretrain epochs | 2 | 4 | 8 | 2 | 4 | 8 | |
| 5 | 0.742 | 0.774 | 0.727 | 0.802 | 0.839 | 0.758 | |
| 10 | 0.698 | 0.795 | 0.739 | 0.79 | 0.842 | 0.738 | |
| 15 | 0.708 | 0.736 | 0.747 | 0.798 | 0.807 | 0.67 | |
| 20 | 0.72 | 0.747 | 0.763 | 0.795 | 0.805 | 0.745 | |

4.3. Neural Networks Models And Training Details

To evaluate the object-based augmentation approach on different fully convolutional neural networks architectures, we considered FPN [23] and U-Net [36] with three encoders' sizes: ResNet-18, ResNet-34, ResNet-50 [13]. Both U-Net and FPN are popular CNN architectures for semantic segmentation tasks in remote sensing domain [18], [20]. All models used weights pre-trained on "ImageNet" classification dataset [7]. We used models' architecture implementation from [42].

The training of all the neural network models was performed at a PC with GTX-1080Ti GPUs. For each model, the following training parameters were set. An RMSprop optimizer with a learning rate of 0.001, which was reduced with the patience of 3. There were 50 (except the experiment with augmentation strategies) epochs with 100 steps per epoch and 30 steps for validation. Early stopping was chosen with the patience of 4, then the best model according to validation score was considered. The batch size was specified to be 30 with a crop size of 128 * 128 pixels. Such a crop size is a typical choice in remote sensing tasks with CNN models [18], [24]. The batch size was chosen according to GPU memory limitations. As a loss function, binary cross entropy (Equation 1) was used.

$$L(y, \hat{y}) = -\frac{1}{N} \sum_{i=1}^{N} y_i log(\hat{y}_i) + (1 - y_i) log(1 - \hat{y}_i),$$
(1)

where: *N* is the number of target mask pixels; *y* is the target mask; \hat{y} is the model prediction.

4.4. Evaluation

The model outputs were binary masks of target objects, which were evaluated against the ground truth with pixelwise F1-score (Equation 2). F1-score is robust for unsymmetrical datasets, and it is a commonly used score for semantic segmentation tasks [5], in particular in the remote sensing domain [18].

$$F_1 = \frac{TP}{TP + \frac{1}{2}(FP + FN)},$$
 (2)

where TP is True Positive (number of correctly classified pixels of the given class), FP is False Positive (number of pixels classified as the given class while in fact being of other class, and FN is False Negative (number of pixels of the given class, missed by the method).

To evaluate model performance, two types of reference images were used. The first one was the initial image from the dataset. The second one was the artificially generated test image that includes objects from the original test image and a new background image without target objects. The background image was split into the grid with cell size 128 * 128 pixels. A random object with generated shadows of different sizes and intensities was pasted to each cell with the probability 60%. The position within a cell was also chosen randomly.

For each experiment, we run a CNN model three times with different random seeds and averaged results.

5. RESULTS AND DISCUSSION

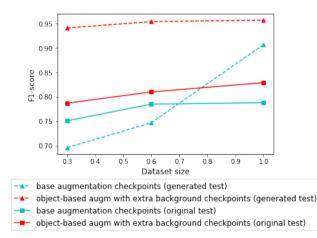


Figure 4: Relationship between F1-score on test image and training dataset size, U-Net with ResNet-34 encoder.

5.1. Object-based augmentation

We compared different augmentation approaches and presented results in Table 2. Model predictions for the test region are presented in Figure 5. *OBA* allows us to improve the F1-score for the entire dataset size from 0.788 to 0.829 for the original test set and from 0.907 to 0.935 for generated test set compared with the base color and geometrical transformations (*Baseline*). As experiments clearly indicate, the model trained without any data augmentation (*Baseline_no_augm*) performed significantly poorly (0.45 F1-score).

Extra background usage improves prediction quality compared with models that use only initial background areas

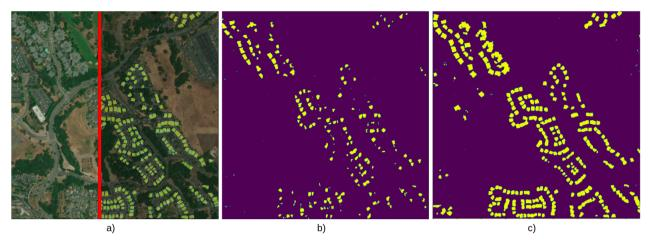


Figure 5: Sample results on the test set of buildings dataset: a) input RGB with ground truth on the right of the red line; b) prediction without augmentation; c) prediction with object-based augmentation.

Table 7

Experiments with different augmentation setups (F1-score for the test set, U-Net with ResNet-34 encoder).

| Standard augmentation | Augmentation | F1-score | | |
|-----------------------|--------------------|---------------|--|--|
| No | Baseline_no_augm | 0.45 | | |
| NO | OBA_no_augm | 0.66 (+21%) | | |
| Yes | Baseline | 0.788 | | |
| | OBA_no_shadow | 0.811 (+2.3%) | | |
| | OBA_no_background | 0.81 (+2.2%) | | |
| | OBA | 0.829 (+4.1%) | | |
| | OBA + optimization | 0.835 (+4.7%) | | |

both for the original test set (F1-score from 0.81 to 0.829) and generated test set (F1-score from 0.907 to 0.957). Additional backgrounds make a model more universal for new regions. It is promising in cases where we want to switch between different environmental conditions without extra labeled datasets.

Even without extra background images, remote sensing task specificity frequently offers an opportunity to add more diversity in training samples. Target objects are often too small compared with the entire satellite image that is leveraged for a particular task. Moreover, target objects can be distributed not regularly which creates large areas free of them. We show that even these areas can be successfully used to create new various training samples (see *OBA*, we haderound in Table 7).

OBA_no_background in Table 7).

We studied artificial shadows importance in the proposed approach. As shown in Table 7), shadows allow us to improve the model performance from 0.811 to 0.829 (F1-score). Therefore, a shadow is an essential descriptor for objects observed remotely from satellites. It distinguishes OBA for remote sensing tasks from the copy-paste approach [10] applied in the general computer vision domain. We tested the proposed approach with different neural networks architectures. The results of the experiments are shown in Table 3. Models with different capacities perform better on different tasks; however, for both U-Net and FPN architectures with different encoders sizes, the object-based approach outperforms the base augmentation strategy on the original test set. Generated test set helps to estimate model generalization to new environmental conditions. Object-based augmentation clearly improves generalization in our experiments.

Results for different proportions of original and generated samples are presented in Table 6. It indicates that pretraining in the object-based augmentation mode (without original sample usage) for 10 epochs and further training in the base augmentation mode for 4 epochs leads to the best result for the considered experiment. This experiment indicates that separate training on the original and generated data during different epochs is not an optimal choice in this task. More efficient approach is to set a probability to add augmented and original samples into each batch during training.

The advantage of this method is that it does not require much computational overhead. It needs just one model training on the generated dataset and tuning the model from several checkpoints on the original dataset. However, as Table 3 shows, the strategy of mixing generated and original images during the training process leads to better results than separating image sources.

As we evaluated the object-based augmentation approach for remote sensing tasks with man-made objects, one of the future study directions is to implement the described method to wider classes, in particular, vegetation objects, such as agricultural crops or individual trees.

5.2. Optimization

For the optimization task, we tested U-Net with ResNet-34 encoder using the entire dataset. Optuna package was leveraged to find better values for augmentation parameters, namely, extra objects number ([0, 1, 2, 3]), the probability to use additional background (0 - 1), object-based augmentation probability (0 - 1), and color augmentation probability (0 - 1). We run 20 trials; for each trial, parameter values varied. For the optimization process, Optuna utilized loss function values on the validation set after each epoch. As the pruner method, we used MedianPruner.

Augmentation strategy search for U-Net model increases the final performance from 0.829 to 0.835 (*OBA* and *OBA* + *optimization* in 7) for the original test and from 0.947 to 0.955 for the generated test. The found optimal parameters are as follows:

- *extra objects* = 3;
- *background prob* = 0.53;
- *object-based augmentation probability* = 0.787;
- color augmentation probability = 0.35.

As it is shown, the optimizer allows us to set up better augmentation parameters according to the particular task specificity.

5.3. Dataset size

The results for experiments with different dataset sizes are present in Figure 4. Object-based augmentation allows avoiding the drastic drop in prediction quality when dataset size is reduced. For buildings segmentation with objectbased augmentation, dataset size decreasing to one-third leads to F1-score decreasing from 0.957 to 0.941, while with the base augmentation it decreases from 0.907 to 0.696. That makes object-based augmentation suitable for few-shot learning, especially when high-capacity models are used.

As a possible application, the proposed method can be used for models training on other buildings datasets to study larger training set size and new environmental conditions. For instance, the SpaceNet building dataset [40] considered in [34], [21].

6. Conclusion

This study proposes an advanced object-based augmentation approach that outperforms standard color and geometrical image transformations. The presented method combines target objects from georeferenced satellite images with new backgrounds to produce more diverse realistic training samples. We also explicate the importance of augmentation hyperparameters tuning and describe a practical way to find optimal object-based augmentation parameters. Our results show promising potential for real-life remote sensing tasks making CNN models more robust for new environmental conditions even if the labeled dataset size is highly limited.

References

 Akiba, T., Sano, S., Yanase, T., Ohta, T., Koyama, M., 2019. Optuna: A next-generation hyperparameter optimization framework, in: Proceedings of the 25rd ACM SIGKDD International Conference on Knowledge Discovery and Data Mining.

- [2] Barz, B., Denzler, J., 2020. Deep learning on small datasets without pre-training using cosine loss, in: Proceedings of the IEEE/CVF Winter Conference on Applications of Computer Vision, pp. 1371–1380.
- [3] Bullock, J., Cuesta-Lázaro, C., Quera-Bofarull, A., 2019. Xnet: A convolutional neural network (cnn) implementation for medical x-ray image segmentation suitable for small datasets, in: Medical Imaging 2019: Biomedical Applications in Molecular, Structural, and Functional Imaging, International Society for Optics and Photonics. p. 109531Z.
- [4] Buslaev, A., Iglovikov, V.I., Khvedchenya, E., Parinov, A., Druzhinin, M., Kalinin, A.A., 2020. Albumentations: Fast and flexible image augmentations. Information 11. URL: https://www.mdpi.com/ 2078-2489/11/2/125, doi:10.3390/info11020125.
- [5] Csurka, G., Larlus, D., Perronnin, F., Meylan, F., 2013. What is a good evaluation measure for semantic segmentation?., in: BMVC, pp. 10–5244.
- [6] Cubuk, E.D., Zoph, B., Shlens, J., Le, Q.V., 2020. Randaugment: Practical automated data augmentation with a reduced search space, in: Proceedings of the IEEE/CVF Conference on Computer Vision and Pattern Recognition Workshops, pp. 702–703.
- [7] Deng, J., Dong, W., Socher, R., Li, L.J., Li, K., Fei-Fei, L., 2009. Imagenet: A large-scale hierarchical image database, in: 2009 IEEE conference on computer vision and pattern recognition, Ieee. pp. 248– 255.
- [8] Fawzi, A., Samulowitz, H., Turaga, D., Frossard, P., 2016. Adaptive data augmentation for image classification, in: 2016 IEEE international conference on image processing (ICIP), Ieee. pp. 3688–3692.
- [9] Frid-Adar, M., Klang, E., Amitai, M., Goldberger, J., Greenspan, H., 2018. Synthetic data augmentation using gan for improved liver lesion classification, in: 2018 IEEE 15th international symposium on biomedical imaging (ISBI 2018), IEEE. pp. 289–293.
- [10] Ghiasi, G., Cui, Y., Srinivas, A., Qian, R., Lin, T.Y., Cubuk, E.D., Le, Q.V., Zoph, B., 2020. Simple copy-paste is a strong data augmentation method for instance segmentation. arXiv preprint arXiv:2012.07177
- [11] Gribbon, K., Johnston, C., Bailey, D.G., 2003. A real-time fpga implementation of a barrel distortion correction algorithm with bilinear interpolation, in: Image and Vision Computing New Zealand, pp. 408–413.
- [12] Haddad, J., Lézoray, O., Hamel, P., 2020. 3d-cnn for facial emotion recognition in videos, in: International Symposium on Visual Computing, Springer. pp. 298–309.
- [13] He, K., Zhang, X., Ren, S., Sun, J., 2016. Deep residual learning for image recognition, in: Proceedings of the IEEE conference on computer vision and pattern recognition, pp. 770–778.
- [14] Huang, G., Wan, Z., Liu, X., Hui, J., Wang, Z., Zhang, Z., 2019a. Ship detection based on squeeze excitation skip-connection path networks for optical remote sensing images. Neurocomputing 332, 215–223. URL: https://www.sciencedirect.com/science/article/pii/S092523121831508X, doi:https://doi.org/10.1016/j.neucom.2018. 12.050.
- [15] Huang, H., Zhou, H., Yang, X., Zhang, L., Qi, L., Zang, A.Y., 2019b. Faster r-cnn for marine organisms detection and recognition using data augmentation. Neurocomputing 337, 372–384. URL: https://www.sciencedirect.com/science/article/ pii/S0925231219301274, doi:https://doi.org/10.1016/j.neucom.2019. 01.084.
- [16] Illarionova, S., Trekin, A., Ignatiev, V., Oseledets, I., 2020. Neuralbased hierarchical approach for detailed dominant forest species classification by multispectral satellite imagery. IEEE Journal of Selected Topics in Applied Earth Observations and Remote Sensing 14, 1810– 1820.
- [17] Kato, N., Masumoto, H., Tanabe, M., Sakai, C., Negishi, K., Torii, H., Tabuchi, H., Tsubota, K., 2021. Predicting keratoconus progression and need for corneal crosslinking using deep learning. Journal of clinical medicine 10, 844.
- [18] Kattenborn, T., Leitloff, J., Schiefer, F., Hinz, S., 2021. Review on convolutional neural networks (cnn) in vegetation re-

mote sensing. ISPRS Journal of Photogrammetry and Remote Sensing 173, 24–49. URL: https://www.sciencedirect. com/science/article/pii/S0924271620303488, doi:https://doi.org/10. 1016/j.isprsjprs.2020.12.010.

- [19] Körez, A., Barışçı, N., Çetin, A., Ergün, U., 2020. Weighted ensemble object detection with optimized coefficients for remote sensing images. ISPRS International Journal of Geo-Information 9, 370.
- [20] Li, K., Wan, G., Cheng, G., Meng, L., Han, J., 2020. Object detection in optical remote sensing images: A survey and a new benchmark. ISPRS Journal of Photogrammetry and Remote Sensing 159, 296–307. URL: https://www.sciencedirect.com/science/article/pii/S0924271619302825, doi:https://doi.org/10.1016/j.isprsjprs.2019.11.023.
- [21] Li, W., He, C., Fang, J., Zheng, J., Fu, H., Yu, L., 2019. Semantic segmentation-based building footprint extraction using very highresolution satellite images and multi-source gis data. Remote Sensing 11. URL: https://www.mdpi.com/2072-4292/11/4/403.
- [22] Lim, S., Kim, I., Kim, T., Kim, C., Kim, S., 2019. Fast autoaugment. arXiv preprint arXiv:1905.00397.
- [23] Lin, T.Y., Dollár, P., Girshick, R., He, K., Hariharan, B., Belongie, S., 2017. Feature pyramid networks for object detection, in: Proceedings of the IEEE conference on computer vision and pattern recognition, pp. 2117–2125.
- [24] Liu, Y., Cen, C., Che, Y., Ke, R., Ma, Y., Ma, Y., 2020. Detection of maize tassels from uav rgb imagery with faster r-cnn. Remote Sensing 12, 338.
- [25] Masquelin, A.H., Cheney, N., Kinsey, C.M., Bates, J.H., 2021. Wavelet decomposition facilitates training on small datasets for medical image classification by deep learning. Histochemistry and Cell Biology, 1–9.
- [26] MAXAR, 2017. California and colorado fires. https://www.maxar. com/open-data/california-colorado-fires. Accessed: 2021-01-10.
- [27] Nesteruk, S., Shadrin, D., Pukalchik, M., 2021a. Image augmentation for multitask few-shot learning: Agricultural domain use-case. arXiv:2102.12295.
- [28] Nesteruk, S., Shadrin, D., Pukalchik, M., Somov, A., Zeidler, C., Zabel, P., Schubert, D., 2021b. Image compression and plants classification using machine learning in controlled-environment agriculture: Antarctic station use case. IEEE Sensors Journal doi:10.1109/JSEN. 2021.3050084.
- [29] Ng, H.W., Nguyen, V.D., Vonikakis, V., Winkler, S., 2015. Deep learning for emotion recognition on small datasets using transfer learning, in: Proceedings of the 2015 ACM on international conference on multimodal interaction, pp. 443–449.
- [30] Novikov, G., Trekin, A., Potapov, G., Ignatiev, V., Burnaev, E., 2018. Satellite imagery analysis for operational damage assessment in emergency situations, in: International Conference on Business Information Systems, Springer. pp. 347–358.
- [31] Ostankovich, V., Yagfarov, R., Rassabin, M., Gafurov, S., 2020. Application of cyclegan-based augmentation for autonomous driving at night, in: 2020 International Conference Nonlinearity, Information and Robotics (NIR), IEEE. pp. 1–5.
- [32] Paton, N., 2019. Automating data preparation: Can we? should we? must we? In Proceedings of the 21st International Workshop on Design, Optimization, Languages and Analytical Processing of Big Data
- [33] Perez, F., Vasconcelos, C., Avila, S., Valle, E., 2018. Data augmentation for skin lesion analysis, in: OR 2.0 Context-Aware Operating Theaters, Computer Assisted Robotic Endoscopy, Clinical Image-Based Procedures, and Skin Image Analysis. Springer, pp. 303–311.
- [34] Prathap, G., Afanasyev, I., 2018. Deep learning approach for building detection in satellite multispectral imagery, in: 2018 International Conference on Intelligent Systems (IS), pp. 461–465. doi:10.1109/IS. 2018.8710471.
- [35] Ren, Y., Zhu, C., Xiao, S., 2018. Small object detection in optical remote sensing images via modified faster r-cnn. Applied Sciences 8, 813.
- [36] Ronneberger, O., Fischer, P., Brox, T., 2015. U-net: Convolutional

networks for biomedical image segmentation, in: International Conference on Medical image computing and computer-assisted intervention, Springer. pp. 234–241.

- [37] Shadrin, D., Menshchikov, A., Somov, A., Bornemann, G., Hauslage, J., Fedorov, M., 2020. Enabling precision agriculture through embedded sensing with artificial intelligence. IEEE Transactions on Instrumentation and Measurement 69, 4103–4113.
- [38] Stivaktakis, R., Tsagkatakis, G., Tsakalides, P., 2019. Deep learning for multilabel land cover scene categorization using data augmentation. IEEE Geoscience and Remote Sensing Letters 16, 1031–1035.
- [39] Sun, C., Shrivastava, A., Singh, S., Gupta, A., 2017. Revisiting unreasonable effectiveness of data in deep learning era, in: Proceedings of the IEEE International Conference on Computer Vision (ICCV).
- [40] Van Etten, A., Lindenbaum, D., Bacastow, T.M., 2018. Spacenet: A remote sensing dataset and challenge series. arXiv preprint arXiv:1807.01232.
- [41] Xu, Y., Zhang, Y., Wang, H., Liu, X., 2017. Underwater image classification using deep convolutional neural networks and data augmentation, in: 2017 IEEE International Conference on Signal Processing, Communications and Computing (ICSPCC), IEEE. pp. 1–5.
- [42] Yakubovskiy, P., 2019. Segmentation models. https://github.com/ qubvel/segmentation_models.
- [43] Yan, Y., Tan, Z., Su, N., 2019a. A data augmentation strategy based on simulated samples for ship detection in rgb remote sensing images. ISPRS International Journal of Geo-Information 8, 276.
- [44] Yan, Y., Zhang, Y., Su, N., 2019b. A novel data augmentation method for detection of specific aircraft in remote sensing rgb images. IEEE Access 7, 56051–56061.
- [45] Yu, X., Wu, X., Luo, C., Ren, P., 2017. Deep learning in remote sensing scene classification: a data augmentation enhanced convolutional neural network framework. GIScience & Remote Sensing 54, 741–758.
- [46] Zhang, G., Kato, J., Wang, Y., Mase, K., 2015. How to initialize the cnn for small datasets: Extracting discriminative filters from pre-trained model, in: 2015 3rd IAPR Asian Conference on Pattern Recognition (ACPR), IEEE. pp. 479–483.
- [47] Zhou, Y., 2019. Slot based image augmentation system for object detection. arXiv preprint arXiv:1907.12900.
- [48] Zhu, X.X., Tuia, D., Mou, L., Xia, G.S., Zhang, L., Xu, F., Fraundorfer, F., 2017. Deep learning in remote sensing: A comprehensive review and list of resources. IEEE Geoscience and Remote Sensing Magazine 5, 8–36. doi:10.1109/MGRS.2017.2762307.
- [49] Zong, Z., Chen, C., Mi, X., Sun, W., Song, Y., Li, J., Dong, Z., Huang, R., Yang, B., 2019. A deep learning approach for urban underground objects detection from vehicle-borne ground penetrating radar data in real-time. International Archives of the Photogrammetry, Remote Sensing & Spatial Information Sciences.
- [50] Zoph, B., Cubuk, E.D., Ghiasi, G., Lin, T.Y., Shlens, J., Le, Q.V., 2020. Learning data augmentation strategies for object detection, in: European Conference on Computer Vision, Springer. pp. 566–583.



Svetlana Illarionova received the Bachelor and Master degrees in computer science from Lomonosov Moscow State University, Moscow, Russia, in 2017 and 2019, respectively. She is currently working toward the Ph.D. degree in computer science at Skolkovo Institute of Science and Technology, Moscow, Russia. Her research interests include computer vision, deep neural networks, and remote sensing.

Object-Based Augmentation Improves Quality of Remote Sensing Semantic Segmentation



Sergey Nesteruk is a PhD student at the Skolkovo Institute of Science and Technology (Skoltech), Russia. Sergey received his BS and MS in Information Security at Saint Petersburg University of Aerospace Instrumentation in 2018 and 2020, respectively. In 2020 he also received his MS degree in Information Science and Technology at Skoltech. Sergey's research is related to monitoring systems and applying Machine Learning methods to the collected data. Sergey is involved in the development of Precision Agriculture Lab at Skoltech and is responsible for the development of greenhouse image collecting systems, development of image augmentation framework, and computer vision research.



Dmitrii Shadrin is a Researcher at the Skolkovo Institute of Science and Technology (Skoltech), Russia. Dmitrii received his PhD in Data Science from Skoltech in 2020 and MS in Applied Physics and Mathematics at the Moscow Institute of Physics and Technology (MIPT) in 2016. His research interests include data processing, modelling of physical and bio processes in closed artificial growing systems, machine learning, and computer vision. Dmitry is involved in the development of Digital Agriculture Lab at Skoltech and is responsible for the experimental research and a number of projects in the lab.



Vladimir Ignatiev is a research scientist at Skolkovo Institute of Science and Technology, Moscow, Russia. He leads the Aeronet Lab that is focused on various applications of the deep learning methods to remote sensing data. Vladimir graduated from Moscow Institute of Physics and Technology in 2012, and defended his Ph.D. thesis in 2017. Before joining Skoltech, he worked in Dorodnitsyn CCAS and Aerocosmos Research Institute. He has experience in different remote sensing data processing and forecasting models development.



Mariia Pukalchik received the M.Sc. degree in ananlytical chemistry from the Vyatka State University, Russia, in 2009, and the Ph.D. degree in Ecology from the Lomonosov Moscow State University (MSU), Russia, in 2013. In 2017, she joined the Skoltech, where she is currently an Assistant Professor. She has authored 20 refereed articles and two books. Maria has experience in the field of of Machine Learning and Artificial intelligence application in biomedical, environmental, and agriculture fields. Mariia is involved in the development of Digital Agriculture Lab at Skoltech.



Ivan Oseledets graduated from Moscow Institute of Physics and Technology in 2006, got Candidate of Sciences degree in 2007, and Doctor of Sciences in 2012, both from Marchuk Institute of Numerical Mathematics of Russian Academy of Sciences. He joined Skoltech CDISE in 2013. Ivan's research covers a broad range of topics. He proposed a new decomposition of high-dimensional arrays (tensors) – tensor-train decomposition, and developed many efficient algorithms for solving high-dimensional problems. His current research focuses on development of new algorithms in machine learning and artificial intelligence such as construction of adversarial examples, theory of generative adversarial networks and compression of neural networks. It resulted in publications in top computer science conferences such as ICML, NIPS, ICLR, CVPR, RecSys, ACL and ICDM. Professor Oseledets is an Associate Editor of SIAM Journal on Mathematics in Data Science, SIAM Journal on Scientific Computing, Advances in Computational Mathematics (Springer).