FCFR-Net: Feature Fusion based Coarse-to-Fine Residual Learning for Depth Completion

Lina Liu^{1,2}, Xibin Song^{2,3}, Xiaoyang Lyu¹, Junwei Diao¹, Mengmeng Wang¹, Yong Liu^{1*} and Liangjun Zhang^{2,3}

¹Institute of Cyber-Systems and Control, Zhejiang University, China
²Baidu Research, China

³National Engineering Laboratory of Deep Learning Technology and Application, China {linaliu, shawlyu, djw, mengmengwang}@zju.edu.cn, {songxibin, liangjunzhang}@baidu.com, yongliu@iipc.zju.edu.cn

Abstract

Depth completion aims to recover a dense depth map from a sparse depth map with the corresponding color image as input. Recent approaches mainly formulate depth completion as a one-stage end-to-end learning task, which outputs dense depth maps directly. However, the feature extraction and supervision in one-stage frameworks are insufficient, limiting the performance of these approaches. To address this problem, we propose a novel end-to-end residual learning framework, which formulates the depth completion as a two-stage learning task, i.e., a sparse-to-coarse stage and a coarse-tofine stage. First, a coarse dense depth map is obtained by a simple CNN framework. Then, a refined depth map is further obtained using a residual learning strategy in the coarse-tofine stage with a coarse depth map and color image as input. Specially, in the coarse-to-fine stage, a channel shuffle extraction operation is utilized to extract more representative features from the color image and coarse depth map, and an energy based fusion operation is exploited to effectively fuse these features obtained by channel shuffle operation, thus leading to more accurate and refined depth maps. We achieve SoTA performance in RMSE on KITTI benchmark. Extensive experiments on other datasets future demonstrate the superiority of our approach over current state-of-the-art depth completion approaches.

Introduction

Depth is considered as one of the most fundamental information in many applications, including robotics (Liao et al. 2017)(Song et al. 2019), augmented reality (Dey et al. 2012)(Song et al. 2020), virtual reality (Armbrüster et al. 2008) and SLAM (Wang et al. 2016). Various depth sensors such as 3D Lidar, depth cameras and stereo cameras have been developed to obtain depth information. For autonomous driving, 3D Lidar is commonly used because it can obtain accurate depth information in centimeter-level accuracy. However, due to the inherent characteristics of Lidar devices, the captured depth information is usually sparsely distributed, which largely limits the performances of Lidar-based applications.

Copyright © 2021, Association for the Advancement of Artificial Intelligence (www.aaai.org). All rights reserved.




Figure 1: Comparison with SoTA approaches. (a) STD (Ma, Cavalheiro, and Karaman 2019), (b) DeepLidar (Qiu et al. 2019), (c) CSPN++ (Cheng et al. 2020), (d) Ours.

In order to obtain a dense and accurate depth map at a low cost, the task of depth completion draws more and more attention. Depth completion aims to recover a dense depth map from a sparse depth map obtained from Lidar or other depth sensors. Recently, various of effective depth completion approaches have been proposed, including sparse depth based approaches (Uhrig et al. 2017)(Chodosh, Wang, and Lucey 2018)(Lu et al. 2020)(Eldesokey et al. 2020) and image-guided based approaches (Ma, Cavalheiro, and Karaman 2019)(Qiu et al. 2019)(Yang, Wong, and Soatto 2019)(Imran et al. 2019)(Qu, Nguyen, and Taylor 2020)(Tang et al. 2019)(Cheng et al. 2020)(Li et al. 2020)(Liu et al. 2021). However, due to lack of complementary cues of color information, the resulting depth maps of sparse depth based approaches are inevitably blurred with unclear boundaries. More recent image-guided based approaches explore color images to guide depth completion and various features fusion strategies have been proposed. However, image-guided based approaches mainly take depth completion as a one-stage task, and the feature extraction and information supervision are insufficient. Thus depth details are failed to be recovered. As illustrated in Fig. 1 (a) to (c), the obtained depth maps either suffer from blurred edges or lose depth details.

To solve these problems, we propose an effective framework, named FCFR-Net, which tackles depth completion as a two-stage task, i.e., a sparse-to-coarse stage and a coarse-to-fine stage. The sparse-to-coarse stage first interpolates the sparse depth maps using simple CNN frameworks, and

^{*}Corresponding author

coarse dense depth maps can be obtained, which guarantees that more consecutive information can be provided in the next stage. Note that all the commonly used sparse-to-dense frameworks can be utilized in the sparse-to-coarse stage, and to reduce the complexity, we use the supervised network of STD (Ma, Cavalheiro, and Karaman 2019) in our paper. Then the obtained coarse dense depth maps and corresponding color images are fed into the coarse-to-fine stage. To sufficiently fuse features extracted by color and depth information, a channel shuffle extraction operation and an energy based fusion operation are combined into a residual learning framework. The channel shuffle operation first interleaves color and depth features at multi-scale feature levels by mixing and disrupting the features of color and depth information at the channel level, and the energy based fusion operation further effectively fuses features obtained by channel shuffle operation. Hence, more representative features can be obtained, and more accurate depth completion results can be expected. The residual learning framework can further improve the performance of depth completion. As demonstrated in Fig. 1 (d), compared with previous approaches, depth maps with sharper boundaries and more depth details can be obtained by our approach.

The main contributions of this paper can be summarized as:

- We formulate the problem of depth completion as a two-stage task, and a coarse-to-fine residual learning based framework is proposed, which contains a sparseto-coarse stage and a coarse-to-fine stage. The sparse-tocoarse stage interpolates coarse dense depth maps, and the coarse-to-fine stage further refines the depth maps.
- A channel shuffle extraction operation is proposed, which can effectively fuse the features of color and depth information at the multi-scale feature levels, and greatly improve the depth completion performance.
- A energy based fusion operation is utilized to further sufficiently fuse the features obtained by channel shuffle extraction, thus achieves better performance.

We achieve SoTA performance in RMSE on KITTI benchmark, and results on NYUv2 dataset also demonstrates the superiority of our approach.

Related Work

Sparse Depth based Approaches Sparse depth can be used as input to get dense ones without image guidance (Uhrig et al. 2017)(Chodosh, Wang, and Lucey 2018), and most recent approaches (Van Gansbeke et al. 2019)(Li et al. 2020)(Qiu et al. 2019)(Tang et al. 2019)(Park et al. 2020) usually get dense depth map with sparse depth and image data as input. All of them encode the invalid values of sparse input with zeros. However, discontinuous values limit the performance of these approaches. Meanwhile, the sparse depth can also be interpolated along with the gravity (Liao et al. 2017)(Chen et al. 2018), the invalid values are populated with non-zero values. Through these operations can effectively avoid the limitation in convolution learning, depth details and semantic information are lost.

Signal Level Fusion (Ma, Cavalheiro, and Karaman 2019) use a ResNet (He et al. 2016) based autoencoder network to predict a dense depth map. The sparse depth map and image are directly connected as an input to the network at the signal level. To get a more accurate depth map, (Cheng, Wang, and Yang 2018)(Cheng et al. 2020) propose a novel convolutional spatial propagation network (CSPN) to learn the affinity matrix for depth prediction. This work adopts a general CNN structure and adds post-processing to get a sharp result. All the above methods directly merge the image and sparse depth at the signal level, and then obtain more accurate results through post-processing.

Feature Level Fusion Approaches (Yan, Liu, and Belyaev 2020)(Lee et al. 2020) for depth completion usually integrate depth and image information at the feature level. The image and depth features are extracted using two encoders, and a skip connection exists between the encoder and decoder parts. (Lee et al. 2020) proposes a crossguidance module, and the image and depth features are fused through cross attention. Meanwhile, (Yan, Liu, and Belyaev 2020) uses a Spatial Pyramid fusion (SPF) as a global attention block to merge the final outputs from two encoders. (Van Gansbeke et al. 2019)(Li et al. 2020)(Tang et al. 2019)(Tang et al. 2019) use image information to guide depth feature extraction for depth completion. Besides, (Van Gansbeke et al. 2019) uses global and local branches for depth completion, and the output of the image branch and the depth are connected as an input to the local branch. (Li et al. 2020) uses the cascade hourglass network to extract the multi-resolution depth map features for better depth completion. (Xu et al. 2019)(Qiu et al. 2019) use surface normal to assist depth completion and (Chen et al. 2019) fuse the information between 2D and 3D spaces. However, all of the above methods ignore the integration of the color and depth information at the micro-level. Thus, the feature fusion is not sufficient, which limits the performance of these approaches.

Image Fusion Image fusion is the technique of integrating information on different types of images obtained from different sensors. (Liu et al. 2017)(Du and Gao 2017) propose a multi-focus image fusion method based on image segmentation through a multi-scale CNN. In (Prabhakar, Srikar, and Babu 2017), the feature pairs of input images extracted from the last layer of the network are fused into a single feature by an addition operation. Instead of simply adding two features, (Li and Wu 2018) apply a novel strategy based on l1-norm and soft-max operation into the network and get a better fusion result. (Liu, Song, and Wang 2020) proposes a multi-scene image fusion architecture based on the combination of the multi-scale discrete wavelet transform. The useful information of feature maps can be fully utilized, and a region-based fusion strategy is adopted to capture more detailed information.

However, the combination and fusion of color and depth information of the above approaches are insufficient, and to solve this, we propose a novel framework for better depth completion.

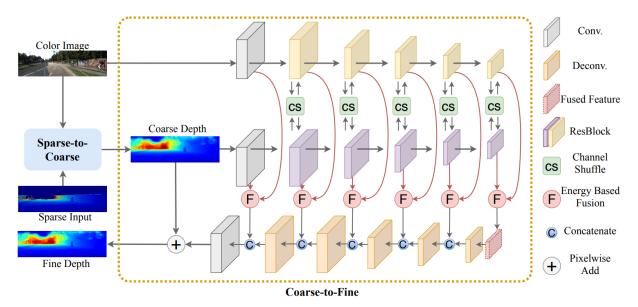


Figure 2: Overview of network architecture. The whole network architecture includes two parts: Sparse-to-Coarse stage (blue area) and Coarse-to-Fine stage (orange area). A simple CNN framework is used for the Sparse-to-Coarse stage. In the Coarse-to-Fine stage, color image and coarse depth are extracted by two encoder branches. Channel shuffle is utilized to mix two features sufficiently. Then energy based fusion is adopted to fuse features. The obtained features are concatenated with deconvolution. The final depth output is the sum of the learned residual depth and the coarse depth map.

Our Approach

We formulate depth completion as a two-stage task, including a sparse-to-coarse stage and a coarse-to-fine stage. The pipeline of our approach is demonstrated in Fig. 2. First, a simple framework is utilized in the sparse-to-coarse stage to obtain coarse dense depth maps; Second, a coarse-to-fine stage is exploited, which contains a channel shuffle operation, an energy based fusion operation and a residual learning strategy. The channel shuffle extraction operation, which effectively extracts more representative features from color and depth information; The energy based fusion operation, which sufficiently fuses features obtained by channel shuffle extraction operation, thus better depth completion results can be expected; The residual learning strategy can further improve the quality of depth completion.

Sparse-to-Coarse

A dense depth map can be interpolated in handcrafted ways in the sparse-to-coarse stage, such as nearest-neighbor interpolation or other simple sparse-to-dense approaches. For the sparse-to-coarse stage, commonly used sparse-to-dense structures, such as (Ma, Cavalheiro, and Karaman 2019)(Cheng, Wang, and Yang 2018)(Cheng et al. 2020)(Park et al. 2020), can be utilized, and to reduce the computational limitations, we use STD (Ma, Cavalheiro, and Karaman 2019) in our approach. The process of the sparse-to-coarse stage can be formulated as:

$$d_{sc} = SC(d_s, I) \tag{1}$$

where d_s and I mean the sparse depth and corresponding

color image, SC means the process of the sparse-to-coarse stage, and d_{sc} means the obtained coarse dense depth map.

Coarse-to-Fine

The coarse-to-fine stage uses the color image and the corresponding coarse dense depth map as input, where the depth map is obtained after interpolation in the sparse-to-coarse stage. Thus consecutive information can be provided to the convolution. Meanwhile, to effectively and sufficiently extract and fuse features from color and depth information, a channel shuffle operation (CS) and an energy based fusion operation (EF) are utilized. Besides, a residual learning framework is exploited in the coarse-to-fine stage to improve the performance of depth completion further. In this section, we provide more details about these operations.

Channel Shuffle Strategies (Ma, Cavalheiro, and Karaman 2019)(Cheng, Wang, and Yang 2018), have been proposed to extracted features from color and depth information with commonly used backbones, such as ResNet18 and ResNet34. These strategies usually stack color and depth directly and extract features using a single feature extractor, which performs the same feature extraction on information from different sources. Although information exchange exists in the process, some source-independent features cannot be extracted to a certain extent. Various strategies, such as (Qiu et al. 2019)(Lee et al. 2020), extract features from color and depth information separately using two feature extractors, then fuse them with the same size using concatenate or add operation. However, the consistency of color and depth information is not utilized in the feature extraction process. Thus more representative features can not be obtained, which limits the performance of these approaches.

Inspired by (Zhang et al. 2018), to well utilize the consistency of color and depth information, we propose to use channel shuffle extraction strategy in the coarse-to-fine stage, which extracts features from the color image and coarse dense depth map first, and then fully integrates the two different features at multi-scale channel levels.

Specifically, we use the commonly used backbones R, such as Resnet34 (He et al. 2016), to obtain the features with different sizes from color images and coarse depth maps, respectively. Given the input coarse depth map d_{sc} and color image I, we define f_d and f_c as the extracted features, respectively. A convolution operation Conv is first utilized to obtain features $f_{d_0} = Conv(d_{sc})$ and $f_{c_0} = Conv(I)$. We define the backbones used in color and depth feature extraction as $R_c = \{R_{c_1}, ..., R_{c_N}\}$, $R_d = \{R_{d_1}, ..., R_{d_N}\}$, where N is the number of convolution blocks in the backbones. The features extracted by the first convolution block is defined as:

$$f_{d_1} = R_{d_1}(f_{d_0}),$$

$$f_{c_1} = R_{c_1}(f_{c_0})$$
(2)

The process of feature extraction by other convolution blocks can be formulated as:

$$(f'_{d_{i-1}}, f'_{c_{i-1}}) = CS(f_{d_{i-1}}, f_{c_{i-1}}),$$

$$f_{d_i} = R_{d_i}(f'_{d_{i-1}}),$$

$$f_{c_i} = R_{c_i}(f'_{c_{i-1}}),$$
(3)

where $i \in [2,N]$, and CS means the channel shuffle operation, N is the number of convolution blocks in the backbones.

The process of channel shuffle is shown in Fig. 3, given depth and color features of the i-th convolution block $f_{d_i} = \{f_{d_{i1}},...,f_{d_{iM}}\},\ f_{c_i} = \{f_{c_{i1}},...,f_{c_{iM}}\},\ \text{where }M$ is the number of channels, the output of channel shuffle are $f'_{d_i} = \{f_{d_{i1}},f_{c_{i1}},...,f_{d_{i\frac{M}{2}}},f_{c_{i\frac{M}{2}}}\}$ and $f'_{c_i} = \{f_{d_{i\frac{M}{2}+1}},f_{c_{i\frac{M}{2}+1}},...,f_{d_{iM}},f_{c_{iM}}\},\ \text{respectively, which guarantees that features extracted by depth and color images are exchanged and mixed in channel level. Note that we assume <math>M$ is even number because the channel number is always even number in current DCNN based approaches. After mixing, two new feature maps f'_{di} and f'_{ci} are generated, and returned to the (i+1)-th convolution block of backbones for next step. For each scale feature level, the different channels of the characteristics are fully mixed, which we call the channel shuffle operation. This operation can effectively extract new fusion features after shuffle and mixed. Experiments show that the result of this operation is significantly improved compared to the previous fusion methods.

Energy based Fusion Inspired by (Liu, Song, and Wang 2020), features from large regional energy (pixel value) always contain more effective information. The residual learning strategy can be regarded as recovering high-frequency (HF) information of the depth map in the coarse-to-fine stage. Max pooling operation (Boureau, Ponce, and LeCun




Figure 3: The proposed Channel shuffle operation. The purple f_{d_i} and yellow f_{c_i} denote depth and color image features, respectively. The channel shuffle (CS) obtains new features f'_{d_i} and f'_{c_i} by feature mixing in channel level, and return to their respective convolutions for the next step.

2010)(Springenberg et al. 2014) chooses large pixels and can well preserve texture information during the down-sampling process. Inspired by max pooling, to well recover HF and texture information, we propose a simple and effective energy based fusion operation to further sufficiently fuse the features f_d and f_c obtained by feature extraction.

Suppose that H,W are the height and width of a feature map f_{ij} , where $i \in [0,N], j \in [1,M]$, and N is the number of convolution blocks in backbone, M is the number of channels, $f_{kij}(m,n)$ is the feature value at (m,n), where $m \in [1,H], n \in [1,W]$, and f_k represents color and depth features, respectively. We define $E_k(m,n)$ to represent the energy in region $L \times L$ centered at (m,n), and $k \in [1,2]$ mean color and depth information, respectively. $E_k(m,n)$ can be computed as:

$$E_{k_{ij}}(m,n) = \sum_{a=-m'}^{m'} \sum_{b=-n'}^{n'} \omega(f_{k_{ij}}(m+a,n+b))^2 \quad (4)$$

where $m'=\lfloor\frac{L}{2}\rfloor, n'=\lfloor\frac{L}{2}\rfloor, \omega$ is a coefficient. The fusion feature map of color and depth can be represented as f_o , and $f_{o_{ij}}(m,n)$ $(i\in[0,N],j\in[1,M])$ can be calculated as:

$$f_{o_{ij}}(m,n) = \begin{cases} \sigma f_{1_{ij}}(m,n), & E_{1_{ij}}(m,n) \ge E_{2_{ij}}(m,n) \\ \sigma f_{2_{ij}}(m,n), & E_{1_{ij}}(m,n) < E_{2_{ij}}(m,n) \end{cases}$$
(5)

where σ is a coefficient. In this paper, we set L=5, $\omega=1$, $\sigma=2$, empirically, and we will provide more analysis in the supplementary material. According to Eq. 4 and Eq. 5, the features extracted from color and depth information can be sufficiently fused. By selecting the feature value with higher regional energy instead of add or concatenate the two features, the feature fusion result can be effectively improved and get more useful information.

Residual Learning In the training process, given the features f obtained by energy based fusion operation, a convolution operation Conv is used to obtain the residual depth d_r . And the final output d_o of the coarse-to-fine stage can be obtained by:

$$d_r = Conv(f),$$

$$d_o = d_r + d_{sc}$$
(6)

Loss Function

The loss used in the coarse-to-fine stage is defined as:

$$Loss = \frac{1}{\nu} \sum_{m=1}^{H_d} \sum_{n=1}^{W_d} |(d_o(m, n) - d_{gt}(m, n)) \times \Psi|^p$$
 (7)

where d_o and d_{gt} mean the recovered depth map and ground truth, respectively, H_d and W_d are the height and width of the depth map, and $p \in \{1,2\}$, if the value of the corresponding position of ground truth is valid, the value of the position of Ψ is 1, and the rest is zero. ν denotes the number of non-zero points in the Ψ .

Experiment

We evaluate the performance of our method against different state-of-the-art (SoTA) methods on diverse publicly available datasets, including the KITTI and NYUDv2 dataset.

KITTI Dataset and Implementation Details

The KITTI dataset (Geiger et al. 2013) is a large outdoor dataset for autonomous driving, which contains 85k color images and corresponding sparse depth maps for training, 6k for validation, and 1k for testing. In validation, 1000 color images and corresponding sparse depth maps are selected as validation data. For training, we bottom-cropped color and depth images to 352×1216 .

In the sparse-to-coarse stage, the framework of STD (Ma, Cavalheiro, and Karaman 2019) is used as a simple network which pre-trained on KITTI to obtain a coarse dense depth map, and other approaches can also be used here. All models are trained with Adam optimizer with β_1 =0.9, β_2 =0.999. We set batch size as 8, the learning rate starts from 1e-5 and reduces by 0.1 for every 10 epochs. The p in the loss function is set to 2. The models are trained for 20 epochs.

NYUDv2 Dataset and Implementation Details

The NYUDv2(Silberman et al. 2012) dataset is comprised of video sequences from a variety of indoor scenes as recorded by both the color and depth cameras from the Microsoft Kinect. Following (Mal and Karaman 2018)(Cheng, Wang, and Yang 2018)(Cheng et al. 2020), we utilize a subset of 45K images from the official training split as training data, and 654 official labeled images are used for evaluation. Since the input resolution of our network must be a multiple of 16, for a fair comparison with other methods, we first down-sampled the input frames to 320×240 , and center-cropped the prediction of the network to 304×228 during evaluation.

Like the KITTI dataset, the framework of STD (Ma, Cavalheiro, and Karaman 2019) is used as the simple network to obtain coarse dense depth maps. The p in the loss function is set to 1. The learning rate starts from 1e-5 and reduces by 0.1 for every 10 epochs, and the model is trained for 20 epochs. We utilize the Adam as the optimizer with β_1 =0.9, β_2 =0.999, weight-decay=0.01. When training the fine network, we freeze the parameters of the coarse network and finally make end-to-end predictions during the evaluation.

Evaluation Metrics

We use the standard metrics for evaluation: (1) root mean squared error (RMSE): $\sqrt{\frac{1}{\nu}\sum_x(\hat{d}_x-d_x)^2}$; (2) mean absolute error (MAE): $\frac{1}{\nu}\sum_x\left|\hat{d}_x-d_x\right|$; (3) root mean squared error of the inverse depth (iRMSE): $\sqrt{\frac{1}{\nu}\sum_x(\frac{1}{\hat{d}_x}-\frac{1}{d_x})^2}$; (4) mean absolute error of the inverse depth (iMAE) $\frac{1}{\nu}\sum_x\left|\frac{1}{\hat{d}_x}-\frac{1}{d_x}\right|$.

For NYUDv2, in addition to using RMSE as an evaluation metric, there are also the following: (1) mean absolute relative error (REL): $\frac{1}{\nu} \sum_x \left| \frac{\hat{d}_x - d_x}{d_x} \right|$; (2) δ_τ : Percentage of pixels satisfying $max(\frac{d_x}{\hat{d}_-},\frac{\hat{d}_x}{\hat{d}_x}) < \tau, \tau \in \{1.25,1.25^2,1.25^3\}.$

Evaluation on KITTI Dataset

Table. 1 demonstrates the quantitative comparison results of our approach on the KITTI benchmark. Note that the results of STD is obtained in supervised manner in Table 1 and Table. 2. It is obvious to find that our FCFR-Net outperforms existing SoTA approaches in RMSE, which is the main evaluation metric on the KITTI depth completion benchmark. Due to the sensitivity of RMSE to outliers, our approach has better processing ability for long-distance depth. Compared with the results of STD (Ma, Cavalheiro, and Karaman 2019), our coarse-to-fine stage improves performance by about 10% in RMSE. The qualitative comparison is shown in Fig. 4. We can find that depth maps obtained by our approach are with sharper boundaries and more depth details, especially on long-distance, which proves the effectiveness of our approach.

Method	RMSE	MAE	iRMSE iMAE	
Wethod	mm	mm	1/km	1/km
CSPN	1019.64	279.46	2.93	1.15
STD	814.73	249.95	2.80	1.21
CG (Lee et al. 2020)	807.42	253.98	2.73	1.33
RV	792.80	225.81	2.42	0.99
PwP (Xu et al. 2019)	777.05	235.17	2.42	1.13
RGBG&C	772.87	215.02	2.19	0.93
MSG-CHN (Li et al. 2020)	762.19	220.41	2.30	0.98
DeepLiDAR (Qiu et al. 2019)	758.38	226.50	2.56	1.15
Uber (Chen et al. 2019)	752.88	221.19	2.34	1.14
CSPN++ (Cheng et al. 2020)	743.69	209.28	2.07	0.90
NLSPN (Park et al. 2020)	741.68	199.59	1.99	0.84
Ours	735.81	217.15	2.20	0.98

Table 1: Quantitative comparison with state-of-the-art methods on KITTI Depth Completion testing set. The results of other methods are obtained from the KITTI online evaluation site. The CSPN, STD, RV and RGBG&C mean (Cheng, Wang, and Yang 2018)(Ma, Cavalheiro, and Karaman 2019)(Yan, Liu, and Belyaev 2020)(Van Gansbeke et al. 2019), respectively. The results are ranked by the RMSE.

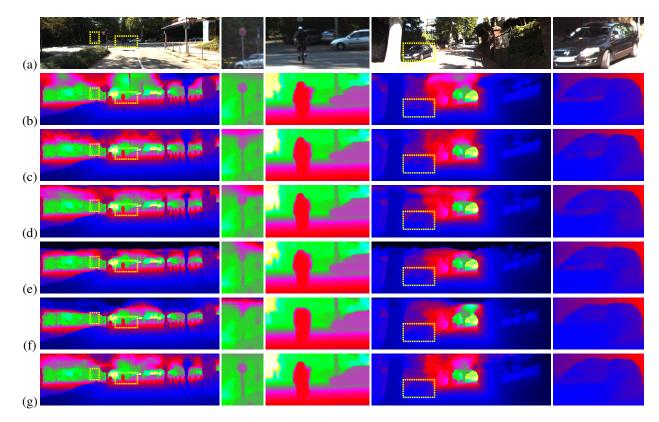


Figure 4: Qualitative Comparison on KITTI test set. From top-to-bottom: (a) Image, (b) NLSPN (Park et al. 2020), (c) CSPN++ (Cheng et al. 2020), (d) DeepLidar (Qiu et al. 2019), (e) STD (Ma, Cavalheiro, and Karaman 2019), (f) CSPN (Cheng, Wang, and Yang 2018), (g) Ours (FCFR-Net). The results are from the KITTI depth completion leaderboard in which depth images are colorized along with depth range.

Evaluation on NYUDv2 Dataset

To verify the effectiveness of our approach, we also evaluate our approach on the NYUDv2 dataset. Following CSPN++ (Cheng et al. 2020) and NLSPN (Park et al. 2020), we use 500 randomly sampled points as sparse input and the quantitative comparisons results are shown in Table. 2. It can be seen that our approach outperforms SoTA approaches in all metrics with 500 sampling points. And compared with STD (Ma, Cavalheiro, and Karaman 2019), the RMSE results obtained by our approach decrease by 13%. Fig. 5 illustrates the qualitative comparison results, and depth maps obtained by our approach have more depth details and object edge structures, which proves the effectiveness of our approach on indoor scenes.

Ablation Studies

In this section, we provide more analyses of the operations utilized in our approach. We sort the depth maps in time series and uniformly sample 1/4 of the data as mini-training data for ablation studies for fast training.

Sparse Input vs. Dense Input Using STD (Ma, Cavalheiro, and Karaman 2019) as the baseline, we compare the depth completion results between sparse depth and dense depth as input. The output of STD (Ma, Cavalheiro, and

RMSE REL		$\delta_{1.25}$	$\delta_{1.25^2}$	$\delta_{1.25}$ 3
m	m			
0.230	0.044	97.1	99.4	99.8
0.123	0.026	99.1	99.9	100.0
0.117	0.016	99.2	99.9	100.0
0.116	-	-	-	-
0.115	0.022	99.3	99.9	100.0
0.112	0.018	99.5	99.9	100.0
0.106	0.015	99.5	99.9	100.0
	m 0.230 0.123 0.117 0.116 0.115 0.112	m m 0.230 0.044 0.123 0.026 0.117 0.016 0.116 - 0.115 0.022 0.112 0.018	m m 0.230 0.044 97.1 0.123 0.026 99.1 0.117 0.016 99.2 0.116 - - 0.115 0.022 99.3 0.112 0.018 99.5	0.230 0.044 97.1 99.4 0.123 0.026 99.1 99.9 0.117 0.016 99.2 99.9

Table 2: Quantitative evaluation on the NYUDv2 dataset. Sparse-to-Coarse is trained using STD (Ma, Cavalheiro, and Karaman 2019), other methods are the results of the respective papers. STD_18 means (Mal and Karaman 2018), CSPN means (Cheng, Wang, and Yang 2018). And all methods use 500 sampled depth points as the sparse input.

Karaman 2019) (with sparse depth as input) is regarded as the dense depth map. Under the same framework, the results are shown in Table. 3 (SI and DI), where S stands for sparse depth input, and D stands for dense depth input. We can see that when the input depth is dense, all evaluation metrics are greatly reduced, which indicates that the dense depth input provides effective consecutive information. Thus better depth completion results can be obtained.

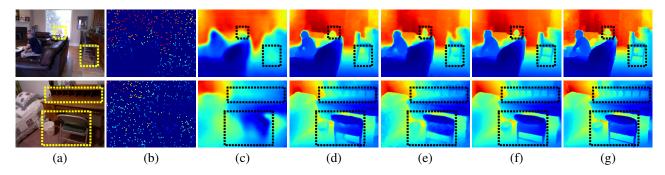


Figure 5: Qualitative Comparison on NYUDv2. From left-to-right: (a) Image, (b) Dilated sparse input for visualization, (c) Sparse-to-dense (Mal and Karaman 2018), (d) CSPN (Cheng, Wang, and Yang 2018), (e) Coarse result using Sparse-to-dense(gd) (Ma, Cavalheiro, and Karaman 2019), (f) Ours fine result, (g) Ground Truth. The circled rectangles areas show the recovery of object details.

nama S/D inn	S/D input	t residual	number of encoders	CS	EF	iRMSE	iMAE	RMSE	MAE
Haine	name S/D input residual number of encoders	CS	EF	1/km	1/km	mm	mm		
\overline{SI}	S	N	1	N	N (concat)	3.81	1.60	942.65	299.46
DI	D	N	1	N	N (concat)	2.90	1.35	845.55	264.80
DR	D	Y	1	N	N (concat)	2.48	1.03	816.94	228.27
DE	D	Y	2	N	N (concat)	2.41	1.00	812.92	224.80
DCC	D	Y	2	Y	N (concat)	2.41	1.00	805.23	224.07
DCA	D	Y	2	Y	N (add)	2.40	1.01	806.26	225.23
DCE	D	Y	2	Y	Y	2.39	1.00	802.62	224.53

Table 3: Ablation study on KITTI Depth Completion selected validation dataset. CS means channel shuffle, and EF means energy based fusion.

Directly Learning vs. Residual Learning When the input depth map is dense, network learning has two choices: directly learn the final depth, or learn the residual between the input depth map and the ground truth. In Table. 3 (DI and DR), we compare the results between direct learning and residual learning. Compared with direct learning, it is easy to find that residual learning results are greatly improved in all evaluation metrics.

One Feature Extractor vs. Two Feature Extractors For feature extraction, there are two choices: (1) concatenate color and depth images and use a feature extractor to extract features, which named one feature extractor; (2) use two feature extractors to extract features of color and depth information respectively, then fuse them with concatenating operation, which named two feature extractors. Table. 3 DR and DE show the results of one feature extractor and two feature extractors, where the two encoders can extract features of different scales of color and depth, and merge them separately, and the result is better than one encoder.

Channel Shuffle vs. No Channel Shuffle To demonstrate the effectiveness of the proposed channel shuffle operation, the depth completion results with and without channel shuffle are shown in Table. 3 (DCC and DE). We can see that results obtained by approaches with channel shuffle outperform no channel shuffle, which proves that the channel shuffle operation can sufficiently exchange and fuse the features of color and depth information. Thus more representative features and better depth completion results can be obtained.

Energy based Fusion vs. No Energy based Fusion DCNN based approaches usually fuse the features extracted from color and depth information with concatenating or add operation. Here, to prove the effectiveness of the proposed energy based fusion operation, we compare the results obtained by energy based fusion with other fusion operations (concatenate and add) in Table. 3. DCC means concatenate fusion results, DCA means add fusion results, and DCE means energy based fusion results. It can be seen that energy based fusion achieves better results for all evaluation metrics, which proves that the proposed energy based fusion operation can sufficiently fuse the features extracted from color and depth information, thus obtain better depth results.

Conclusion

In this paper, we propose a simple and effective framework for depth completion, which tackles the problem as a two-stage task, i.e., a sparse-to-coarse stage and a coarse-to-fine stage. We find that dense depth maps can provide consecutive features; thus, better depth results can be obtained. Meanwhile, to obtain more representative features, channel shuffle and energy based fusion operations are proposed, which effectively and sufficiently extract and fuse the features with color and depth images as input. Thus more accurate depth completion results can be achieved. Extensive experiments across indoor and outdoor benchmarks demonstrate the superiority of our approach over state-of-the-art approaches.

Acknowledgements

This work is supported by Robotics and Autonomous Driving Lab of Baidu Research. Besides, the work is also supported in part by the Key Research and Development Program of Guangdong Province of China (2019B010120001) and the National Natural Science Foundation of China under Grant 61836015.

References

- Armbrüster, C.; Wolter, M.; Kuhlen, T.; Spijkers, W.; and Fimm, B. 2008. Depth perception in virtual reality: distance estimations in peri-and extrapersonal space. *Cyberpsychology & Behavior* 11(1): 9–15.
- Boureau, Y.-L.; Ponce, J.; and LeCun, Y. 2010. A theoretical analysis of feature pooling in visual recognition. In *Proceedings of the 27th international conference on machine learning (ICML-10)*, 111–118.
- Chen, Y.; Yang, B.; Liang, M.; and Urtasun, R. 2019. Learning joint 2d-3d representations for depth completion. In *Proceedings of the IEEE International Conference on Computer Vision*, 10023–10032.
- Chen, Z.; Badrinarayanan, V.; Drozdov, G.; and Rabinovich, A. 2018. Estimating depth from rgb and sparse sensing. In *Proceedings of the European Conference on Computer Vision (ECCV)*, 167–182.
- Cheng, X.; Wang, P.; Guan, C.; and Yang, R. 2020. CSPN++: Learning Context and Resource Aware Convolutional Spatial Propagation Networks for Depth Completion. In *AAAI*, 10615–10622.
- Cheng, X.; Wang, P.; and Yang, R. 2018. Depth estimation via affinity learned with convolutional spatial propagation network. In *Proceedings of the European Conference on Computer Vision (ECCV)*, 103–119.
- Chodosh, N.; Wang, C.; and Lucey, S. 2018. Deep convolutional compressed sensing for lidar depth completion. In *Asian Conference on Computer Vision*, 499–513. Springer.
- Dey, A.; Jarvis, G.; Sandor, C.; and Reitmayr, G. 2012. Tablet versus phone: Depth perception in handheld augmented reality. In 2012 IEEE international symposium on mixed and augmented reality (ISMAR), 187–196. IEEE.
- Du, C.; and Gao, S. 2017. Image segmentation-based multi-focus image fusion through multi-scale convolutional neural network. *IEEE access* 5: 15750–15761.
- Eldesokey, A.; Felsberg, M.; Holmquist, K.; and Persson, M. 2020. Uncertainty-Aware CNNs for Depth Completion: Uncertainty from Beginning to End. In *IEEE/CVF Conference on Computer Vision and Pattern Recognition (CVPR)*.
- Geiger, A.; Lenz, P.; Stiller, C.; and Urtasun, R. 2013. Vision meets Robotics: The KITTI Dataset. *International Journal of Robotics Research (IJRR)*.
- He, K.; Zhang, X.; Ren, S.; and Sun, J. 2016. Deep residual learning for image recognition. In *Proceedings of the IEEE conference on computer vision and pattern recognition*, 770–778.

- Imran, S.; Long, Y.; Liu, X.; and Morris, D. 2019. Depth Coefficients for Depth Completion. In *Proceedings of the IEEE/CVF Conference on Computer Vision and Pattern Recognition (CVPR)*.
- Lee, S.; Lee, J.; Kim, D.; and Kim, J. 2020. Deep Architecture With Cross Guidance Between Single Image and Sparse LiDAR Data for Depth Completion. *IEEE Access* 8: 79801–79810.
- Li, A.; Yuan, Z.; Ling, Y.; Chi, W.; Zhang, C.; et al. 2020. A Multi-Scale Guided Cascade Hourglass Network for Depth Completion. In *The IEEE Winter Conference on Applications of Computer Vision*, 32–40.
- Li, H.; and Wu, X.-J. 2018. DenseFuse: A fusion approach to infrared and visible images. *IEEE Transactions on Image Processing* 28(5): 2614–2623.
- Liao, Y.; Huang, L.; Wang, Y.; Kodagoda, S.; Yu, Y.; and Liu, Y. 2017. Parse geometry from a line: Monocular depth estimation with partial laser observation. In 2017 IEEE International Conference on Robotics and Automation (ICRA), 5059–5066. IEEE.
- Liu, L.; Liao, Y.; Wang, Y.; Geiger, A.; and Liu, Y. 2021. Learning Steering Kernels for Guided Depth Completion. *IEEE Transactions on Image Processing* 30: 2850–2861.
- Liu, S.; Song, Z.; and Wang, M. 2020. WaveFuse: A Unified Deep Framework for Image Fusion with Wavelet Transform. *arXiv* preprint arXiv:2007.14110.
- Liu, Y.; Chen, X.; Peng, H.; and Wang, Z. 2017. Multi-focus image fusion with a deep convolutional neural network. *Information Fusion* 36: 191–207.
- Lu, K.; Barnes, N.; Anwar, S.; and Zheng, L. 2020. From Depth What Can You See? Depth Completion via Auxiliary Image Reconstruction. In *IEEE/CVF Conference on Computer Vision and Pattern Recognition (CVPR)*.
- Ma, F.; Cavalheiro, G. V.; and Karaman, S. 2019. Self-supervised sparse-to-dense: Self-supervised depth completion from lidar and monocular camera. In 2019 International Conference on Robotics and Automation (ICRA), 3288–3295. IEEE.
- Mal, F.; and Karaman, S. 2018. Sparse-to-dense: Depth prediction from sparse depth samples and a single image. In 2018 IEEE International Conference on Robotics and Automation (ICRA), 1–8. IEEE.
- Park, J.; Joo, K.; Hu, Z.; Liu, C.-K.; and Kweon, I. S. 2020. Non-Local Spatial Propagation Network for Depth Completion. *arXiv preprint arXiv:2007.10042*.
- Prabhakar, K. R.; Srikar, V. S.; and Babu, R. V. 2017. Deep-Fuse: A Deep Unsupervised Approach for Exposure Fusion with Extreme Exposure Image Pairs. In *ICCV*, volume 1, 3.
- Qiu, J.; Cui, Z.; Zhang, Y.; Zhang, X.; Liu, S.; Zeng, B.; and Pollefeys, M. 2019. Deeplidar: Deep surface normal guided depth prediction for outdoor scene from sparse lidar data and single color image. In *Proceedings of the IEEE Conference on Computer Vision and Pattern Recognition*, 3313–3322.

- Qu, C.; Nguyen, T.; and Taylor, C. 2020. Depth Completion via Deep Basis Fitting. In *Proceedings of the IEEE/CVF Winter Conference on Applications of Computer Vision (WACV)*.
- Silberman, N.; Hoiem, D.; Kohli, P.; and Fergus, R. 2012. Indoor segmentation and support inference from rgbd images. In *European conference on computer vision*, 746–760. Springer.
- Song, X.; Dai, Y.; Zhou, D.; Liu, L.; Li, W.; Li, H.; and Yang, R. 2020. Channel Attention Based Iterative Residual Learning for Depth Map Super-Resolution. In *Proceedings of the IEEE/CVF Conference on Computer Vision and Pattern Recognition (CVPR)*.
- Song, X.; Wang, P.; Zhou, D.; Zhu, R.; Guan, C.; Dai, Y.; Su, H.; Li, H.; and Yang, R. 2019. ApolloCar3D: A Large 3D Car Instance Understanding Benchmark for Autonomous Driving. In *Proceedings of the IEEE/CVF Conference on Computer Vision and Pattern Recognition (CVPR)*.
- Springenberg, J. T.; Dosovitskiy, A.; Brox, T.; and Riedmiller, M. 2014. Striving for simplicity: The all convolutional net. *arXiv* preprint arXiv:1412.6806.
- Tang, J.; Tian, F.-P.; Feng, W.; Li, J.; and Tan, P. 2019. Learning guided convolutional network for depth completion. *arXiv* preprint arXiv:1908.01238.
- Uhrig, J.; Schneider, N.; Schneider, L.; Franke, U.; Brox, T.; and Geiger, A. 2017. Sparsity invariant cnns. In 2017 international conference on 3D Vision (3DV), 11–20. IEEE.
- Van Gansbeke, W.; Neven, D.; De Brabandere, B.; and Van Gool, L. 2019. Sparse and noisy lidar completion with rgb guidance and uncertainty. In 2019 16th International Conference on Machine Vision Applications (MVA), 1–6. IEEE.
- Wang, Y.; Huang, S.; Xiong, R.; and Wu, J. 2016. A framework for multi-session RGBD SLAM in low dynamic workspace environment. *CAAI Transactions on Intelligence Technology* 1(1): 90–103.
- Xu, Y.; Zhu, X.; Shi, J.; Zhang, G.; Bao, H.; and Li, H. 2019. Depth completion from sparse lidar data with depth-normal constraints. In *Proceedings of the IEEE International Conference on Computer Vision*, 2811–2820.
- Yan, L.; Liu, K.; and Belyaev, E. 2020. Revisiting Sparsity Invariant Convolution: A Network for Image Guided Depth Completion. *IEEE Access* 8: 126323–126332.
- Yang, Y.; Wong, A.; and Soatto, S. 2019. Dense Depth Posterior (DDP) From Single Image and Sparse Range. In *Proceedings of the IEEE/CVF Conference on Computer Vision and Pattern Recognition (CVPR)*.
- Zhang, X.; Zhou, X.; Lin, M.; and Sun, J. 2018. Shufflenet: An extremely efficient convolutional neural network for mobile devices. In *Proceedings of the IEEE conference on computer vision and pattern recognition*, 6848–6856.