H2O-Net: Self-Supervised Flood Segmentation via Adversarial Domain Adaptation and Label Refinement

Peri Akiva¹ Matthew Purri¹ Kristin Dana¹ Beth Tellman² Tyler Anderson² ¹Department of Computer and Electrical Engineering, Rutgers University ²Cloud to Street

{peri.akiva, matthew.purri, kristin.dana}@rutgers.edu {beth, tyler}@cloudtostreet.info



Flood location Nearby town

Figure 1: Illustration of our method's use-case. Flood segmentation combined with information about per-pixel population density and infrastructure locations (extracted from [73]) can help assess damages and response in future events. Numbers in this example are for demonstration purposes and do not reflect real events.

Abstract

Accurate flood detection in near real time via high resolution, high latency satellite imagery is essential to prevent loss of lives by providing quick and actionable information. Instruments and sensors useful for flood detection are only available in low resolution, low latency satellites with region re-visit periods of up to 16 days, making flood alerting systems that use such satellites unreliable. This work presents H2O-Network, a self supervised deep learning method to segment floods from satellites and aerial imagery by bridging domain gap between low and high latency satellite and coarse-to-fine label refinement. H2O-Net learns to synthesize signals highly correlative with water presence as a domain adaptation step for semantic segmentation in high resolution satellite imagery. Our work also proposes a self-supervision mechanism, which does not require any hand annotation, used during training to generate high quality ground truth data. We demonstrate that H2O-Net outperforms the state-of-the-art semantic segmentation methods on satellite imagery by 10% and 12% pixel accuracy and mIoU respectively for the task of flood segmentation. We emphasize the generalizability of our model by transferring model weights trained on satellite imagery to drone imagery, a highly different sensor and domain.

1. Introduction

Natural disasters cause over 300 billion dollars a year in economic loss, with majority damages done by floods [35, 32], affecting over 2.3 billion people [78]. Recent work in poverty dynamics [21, 9] show that natural disasters disproportionately impact poor communities, and push 26 million people into poverty every year [35], with recovery time of up to a decade [22]. Difficulties in flood prediction and low response capabilities also make floods the natural disaster with the highest impact rate [44, 63], accounting for 57% of all natural disaster victims [33]. The use of satellite for active flood risk assessment and real-time flood response have shown to greatly mitigate flood damages and decreased recovery time [6, 60].

Satellite data comes from two main sources: government and commercial satellites. Government optical satellites tend to be equipped with a large variety of sensors (Red, Green, Blue, Coastal aerosol, Red Edge (RE₁, RE₂), Near Infra Red (NIR), Narrow NIR, Water vapor, Cirrus, Short Wave Infra Red (SWIR₁, SWIR₂)) often used in flood detection, but have lower resolution data and have infrequent revisit times over given regions, ranging from 6 to 16 day periods [26]. Commercial satellites typically only provide RGB + NIR imagery, but offer higher resolution data with a revisit time of 1 day [59, 7]. This means that useful data essential for flood detection has low resolution and is only available once every 6 days under optimal conditions, making it unusable for real-time flood forecasting and evacuation alarming. While commercial satellites have high revisit times essential for real time flood detection, they lack instruments to detect them reliably. Note that neither sources provides direct indication of water presence or ground truth data. Our method aims to use the best from both worlds through a domain adaptation approach, transferring knowledge from government satellite data onto commercial satellites data, providing essential instruments for flood segmentation in high resolution data that is available in near real time. To achieve near real time flood segmentation, this work tackles two challenges common in remote sensing and flood detection systems. The first is the lack of pixelwise ground truth data and annotation difficulties stemming from complex structures and obstructions such as small streams, clouds, and cloud shadows often occurring in satellite imagery, especially during flood events. Current work [13, 19] are able to get coarse masks using classic thresholding methods often used in remote sensing [36]; however, those are often noisy and unreliable for supervision. We solve that by sampling high confidence ground truth points to train a lightweight refiner network on-the-fly and predict the remaining pixels to obtain more reliable source of supervision. The second challenge is detection of floods in high resolution and high temporal frequency satellite imagery. As mentioned before, floods often require near real time response which is only possible in low latency commercial satellites, and those are not equipped with instruments reliable enough to detect water presence. We address this issue by learning to synthesize SWIR signals from low resolution data using an attention driven generative adversarial network, which are concatenated to the input image and fed to a segmentation network supervised by the refined mask. The primary contributions of this work are as follows:

- We propose a method named H2O-Network that learns SWIR signal synthesis in lower resolution data as a domain adaptation mechanism for accurate flood segmentation in high resolution satellite imagery using self-supervision and label refinement.
- We present a simple run-time refiner that utilizes our adaptive distance map method for coarse-to-fine mask generation.
- We outperform SOTA remote sensing and semantic segmentation methods for flood segmentation.

2. Related Work

Computer Vision and Remote Sensing Computer vision and remote sensing commonly align in land cover classi-

fication [11, 76], flood detection [70], weather prediction [47], and precision agriculture [3] using data from government satellites Sentinel-2 and Landsat-8 [1] and commercial satellites PlanetScope and WorldView [2]. Early and current work use thresholded Normalized Water Index (NDWI) and Modified Normalized Water Index (MNDWI) [19, 81] for permanent water segmentation, providing quick and somewhat reliable ground truth data for random forests and support vector machines methods used for land cover classifications [11, 76] and flood detection [70]. Recently published remote sensing datasets [69, 14, 5] have encouraged development of deep learning methods which showed improved capabilities in identifying clouds and cloud shadows [87, 79], water [41, 40], inundation [13], and crop conditions [4, 3] more accurately than threshold based algorithms when labeled data is available.

Semantic Segmentation Semantic segmentation is the task of assigning class labels to specific pixels in input images. This has been a fundamental computer vision task, with fully connected networks (FCN) [53] serving as a foundation for semantic segmentation methods in recent years. The encoder-decoder architecture learns optimal interpolation of dense features to recover original resolution and capture scene details. U-Net [64] is one notable recent method which uses skip connections for better feature propagation similar to [38]. PSP-Net, DeepLab, and FPN [51, 16, 88] use spatial pyramid pooling to obtain multi scale contextual features useful for segmentation. The importance of contextual features have been further illustrated in [85, 86], which expand receptive fields using dilated convolutions, capturing more contextual information without increasing the number of parameters. Our approach uses U-Net for the segmentation network, but can practically integrate with any other segmentation methods.

Interactive segmentation [31, 65, 34, 37, 10, 49, 82, 57, 43] considers a set of inputs, generally points or scribbles, provided by a user as guidance for semantic segmentation. Classical methods [31, 34, 37, 10, 65] set this task as an optimization problem, using heuristics and greedy approaches without considering global and local semantic information, while deep learning methods [82, 50, 49, 57, 43] utilize global semantic information with respect to the user input. Early work [82] stacked input images with distance maps generated from user inputs as network input, essentially generating dense features from sparse input, greatly improving segmentation performance compared to classical methods. Subsequent works commonly follow this approach with added modules such as patch-wise prediction for refinement [50], multi-mask prediction for every object [49], and a seed generator for automatic user input [71]. While our work employs elements often seen in interactive segmentation, it removes the interactive part by automatically sampling high confidence points as user input.

While this removes the need for user input, it creates potential for class-wise imbalance sampling in cases when an image is fully or almost fully covered with one class. We address this issue by using our adaptive distance map generation that considers the class-wise samples density, allowing more stable predictions.

Domain Adaptation Domain adaptation seeks to transfer knowledge from the labeled source domain to an unlabeled target domain. Traditional domain adaption work has focused on classification and detection tasks [67, 75, 30, 54, 55, 74], with more recent work showing advances in semantic segmentation [17, 61, 62, 77]. Generally, domain adaptation for semantic segmentation is more complex than for classification and detection since its output often involves highly structured and complex semantic information. Most domain adaptation models are comprised of two networks: one for feature adaptation learning, and another for task learning. ADVENT [77] improves semantic segmentation through entropy map adaptation to push decision boundaries toward low density regions in target domain. Wu et al. [80] learns to reduce domain shift at both pixel and feature levels using channel-wise feature alignment in image generator and segmentation networks. A similar approach is used in [39], with alignments occurring in both image space and latent space, which are learnt through cycle consistency loss [90]. Here, our method learns to generate SWIR signals from our source domain, low resolution satellite data, and transfer that knowledge to our target domain, high resolution satellite data, to improve semantic segmentation. According to our knowledge, we are the first to achieve this task using only RGB inputs, and first to utilize this method as a domain adaptation step.

Generative Models Generative models in the context of domain adaptation has gained traction in recent years. Initial approaches use StyleGAN and Pix2Pix [42, 45] methods as a data augmentation step, learning domain-invariant features by modifying textures and appearances [39, 80]. More recent works use image-to-image translation techniques to transfer features available in one domain to another, providing additional data applicable to target domain data [80, 15, 84, 61]. StandardGAN [72] builds on Style-GAN to standardize inputs by enforcing similar styles in satellite data to reduce domain gap. DUNIT [12] combines style and content from source and target images by first generating style features from the style image, and concatenates them to features from content domain as input to a third generator. The closest method to our work is S2A [66], which synthesizes SWIR signals using Wasserstein GAN [8] with enlarged receptive fields using high dilation and spatial attention modules. A major difference between our work and S2A is that S2A uses NIR signals during synthesis training and inference. NIR signals greatly correlate with SWIR₂ signals $(r^2(NIR, SWIR_2) \approx 0.82)$ [27], practically diminishing the role of visual queues in the data. On the contrary, our approach only uses RGB input for SWIR synthesis, making the task more complex due to a large domain gap, but also more generalizable to other domains that use aerial or satellite imagery and don't contain NIR data. Additionally, [66] aims to solely synthesize SWIR₂ signals without inferring on the data, mainly framed as an imageto-image translation algorithm. The paper provides suggestions to applications such as wetland delineation, but incorrectly evaluates its performance for the task. Their results compare ground truth and predicted wetlands obtained by thresholding ground truth and predicted MNDWI, which is composed of synthesized SWIR and green bands. Since the green band is constant in both ground truth and prediction, this metric is redundant and reduces to simply the difference between ground truth and predicted SWIR. Since generating ground truth via thresholding is often noisy, pixelwise labels become susceptible to common false positives, making it unreliable data to evaluate against. In this work, we define the task of synthesizing SWIR signals as a domain adaption step for flood segmentation in high resolution satellite imagery. We manually annotate a test dataset guided by SWIR signals to empirically evaluate our results. To our knowledge, this work is a first attempt at learning SWIR signals from visual cues and transferring it to high resolution domain for semantic segmentation.

3. H2O Network

3.1. Remote Sensing Overview

Inundation in medium resolution sensors such as Landsat and Sentinel-2 typically rely on water absorption in the SWIR and NIR bands. A commonly used water index, MNDWI (the Modified Normalized Water Index, equation 1) calculates the normalized difference between the green and SWIR bands to emphasize surface water and reduce noise from soil and built up areas [81]. The MNDWI is a significant improvement over NDWI, which relies on the normalized difference between green and NIR bands [58]. The improvement mainly stems from SWIR₂ unperturbed atmospheric window often occurring in longer wavelength signals as they tend to penetrate the atmosphere more easily. However, the SWIR₂ band is notably absent from most commercial sensors. Thresholding, normalized differencing, or more complex combinations of SWIR are used for both Landsat and Sentinel 2 algorithms. In Landsat, SWIR (1560-1660 nm, Landsat-8 Band 6) and NIR (630-690 nm, Landsat-8 Band 4) are used with with other bands to detect water [83, 29, 18, 24, 23]. Algorithms to map surface water for Sentinel-2 similarly rely on water's absorption in SWIR (1539-1681 nm, Band 11) and NIR (768-796 nm, Band 8) [27]. However, both Landsat and Sentinel-2 still suffer from misclassifications of water and cloud shadows,

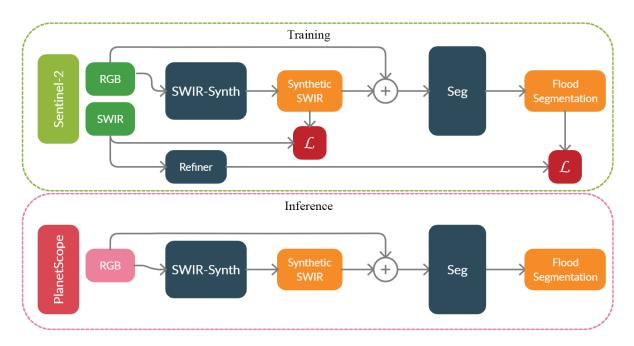


Figure 2: H2O-Net training and inference pipelines. H2O-Net uses Sentinel-2 (low resolution) satellite data to learn synthetic $SWIR_2$ signals and flood segmentation self-supervised by refined ground truth. It is then evaluated on PlanetScope (high resolution) data. The training pipeline feeds RGB through SWIR-Synth, an adversarial adaptation network, which is then input to the segmentation network, which is self-supervised by refined masks.

which both have low reflectance values in SWIR and NIR. The MNDWI is calculated using

$$MNDWI = \frac{G - SWIR_2}{G + SWIR_2},\tag{1}$$

where G represents the green channel.

3.2. Problem Formulation and Overview

This work aims to learn a mapping between the visual domain $X_{LR} \in \mathbf{R}^{H \times W \times 3}$ of low resolution imagery, and Short Wave Infra Red (SWIR₂) signals $S \in \mathbf{R}^{H \times W \times 1}$ to improve semantic segmentation prediction, $\tilde{Y}_{HR} \in \mathbf{R}^{H \times W \times C}$, of flood events in high resolution satellite data, $X_{HR} \in \mathbf{R}^{H \times W \times 3}$, in an unsupervised approach. Since the task of direct segmentation in high resolution imagery, $X_{HR} \Rightarrow \tilde{Y}_{HR}$, without ground truth is challenging, we bridge the gap by learning signals highly correlative with water presence as a domain adaptation step. During segmentation training, we add a self-supervision method using on-the-fly mask refinement of coarse labels, Y_C , obtained via classical remote sensing methods, and refined using our lightweight refiner network. During training, the network learns $X_{LR} \Rightarrow \tilde{S}_{LR} \Rightarrow \tilde{Y}_{LR}$, which is applied on high resolution data, $X_{HR} \Rightarrow \tilde{S}_{HR} \Rightarrow \tilde{Y}_{HR}$.

3.3. SWIR-Synth Network

SWIR-Synth is constructed as an image-to-image translation generative adversarial network where we aim to translate images from the visual domain to the longer wavelengths domain. Let $x \in \mathbf{R}^{H \times W \times 3}$ be an image from the source domain with an associated SWIR map $s \in$ $\mathbf{R}^{H \times W \times 1}$. The network $G_{SWIR-Synth}$ seeks to synthesize SWIR₂ signals $\tilde{s} = G_{SWIR-Synth}(x)$ by minimizing the overall loss function

$$\mathcal{L}_{GAN}(S,S) = \lambda_0 \mathcal{L}_{G}(S,S) + \lambda_1 \mathcal{L}_{D}(S,S) + \lambda_2 \mathcal{L}_{F}(S,\tilde{S}),$$
(2)

where \mathcal{L}_G , \mathcal{L}_D , \mathcal{L}_F are the generator, discriminator and feature matching losses, and λ_* represents the weights of losses. As in typical Generative Adversarial Networks (GAN) methods, the generator aims to minimize the objective against an adversarial discriminator that tries to maximize it.

Generator Loss Generator *G* learns output \tilde{s} by minimizing two objective functions: pixel-wise squared error between $s \in S$ and $\tilde{s} \in \tilde{S}$, and patch-wise squared error of discriminator output of the generated data. The first objective penalizes inaccurate RGB to SWIR₂ mapping, with the second objective penalize for patches deemed "fake" by the discriminator. More formally,

$$\mathcal{L}_G(S, \tilde{S}) = \mathbf{E}(||s - \tilde{s}||_2) + \mathbf{E}(||1 - D(\tilde{s})||_2) \quad (3)$$

Adversarial Loss This loss aims to align the features distributions of the two domains by predicting the target labels of the synthesized data. SWIR-Synth is rewarded when it "fools" the discriminator, resulting in better synthesized output. Here, we utilize a Markovian discriminator (Patch-GAN) thoroughly explored in [48], where the discriminator aims to classify $N \times N$ sub-patches of the generated image, with each patch classified as "real" or "fake." The final optimization objective of the discriminator is

$$\mathcal{L}_D(S, \tilde{S}) = \mathbf{E}(||D(\tilde{s})||_2) + \mathbf{E}(||1 - D(s)||_2).$$
(4)

Feature Matching Loss Difficult to learn latent patterns often occurring in satellite imagery cause unstable training of the model, which we solve using feature matching loss introduced in [68]. We extract features from discriminator's penultimate layer for both real and synthesized samples, and minimize the squared distance between them. The objective function is

$$\mathcal{L}_F(S, \tilde{S}) = \mathbf{E}(||D^{[n-1]}(s) - D^{[n-1]}(\tilde{s})||_2), \quad (5)$$

where *n* represents the number of layers in discriminator *D*, and $D^{[n-1]}(\cdot)$ represents the output of the discriminator's n-1 layer.

3.4. Refiner/Self-Supervision

This work introduces a run time refiner able to generalize over a batch input for the purpose of improving coarse masks obtained via MNDWI thresholding. Let sample $(x \in \mathbf{R}^{H \times W \times 3}, m \in \mathbf{R}^{H \times W \times 1})$ be an image-MNDWI pair. We define high confidence water and non-water pixels using high and low thresholds, ϕ_H and ϕ_L , on m to obtain a set of locations, $(p_{wx}, p_{wy}) \in P_w$ and $(p_{\bar{w}x}, p_{\bar{w}y}) \in P_{\bar{w}}$, corresponding to water (positive) and non-water (negative) points. Note that $|P_w| + |P_{\bar{w}}| \le |m|$, where $|\cdot|$ is the cardinality of that set. A distance map function is then used to transform P_w and $P_{\bar{w}}$ to distance maps $D_w \in \mathbf{R}^{H \times W \times 1}$, and $D_{\bar{w}} \in \mathbf{R}^{H \times W \times 1}$, respectively. Distance maps are calculated by taking the minimum Euclidean distance between a positive point and a set of negative points. For example, to obtain distance map D_w , we calculate pixel value $D_w^{i,j}$ at location (i,j) with the set of points P_w using $D(x, y|P_w) = \min_{\forall p_{wx}, p_{wy}} \sqrt{(x - p_{wx})^2 + (y - p_{wy})^2}$ where (x, y) is any point in the image. This is repeated until distance values are obtained for all pixels in both D_w and $D_{\bar{w}}$.

Traditionally, D_w and $D_{\bar{w}}$ would be concatenated to the input image, but this proves to degrade results when the number of sampled points is large. Instead, we dynamically select one distance map that represents the class with highest points density. Class-wise points density of objects is typically comparable in common datasets such as COCO, ADE20K and PASCAL [89, 52, 28], where objects have similar size and scale. In flood events datasets, classes rarely occur in similar magnitudes, often resulting in sparsely sampled points for one class, and densely sampled

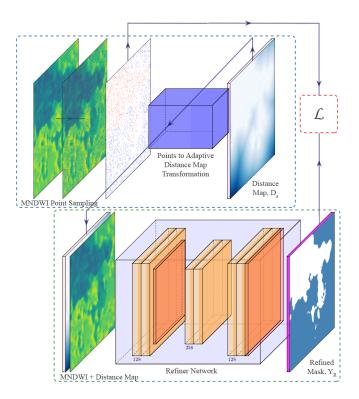


Figure 3: Overview of self-supervision architecture. High confidence points are first sampled from MNDWI and are used to obtain adaptive distance map and as ground truth to the refiner network. Adaptive distance map is concatenated to MNDWI as a 2 channel input to the refiner network. Blue and red dots represent points sampled from water and non-water pixels respectively. Blue and white predicted pixels represent water and non-water pixels. Best viewed in color.

points for another class. We define the adaptive distance map, D_a , as the distance map of the densely sampled points, normalized such that higher values represent the positive class (water), and lower values represent the negative class (no-water). We then construct the network input, I, by concatenating MNDWI, m, and the adaptive distance map, D_a , and use it to train our refiner network, a lightweight convolution refining network, supervised by P_w and $P_{\bar{w}}$, with the rest of the pixels ignored. The network minimizes

$$\mathcal{L}_R(P_w, P_{\bar{w}}, \tilde{y}) = -\sum_{p_w} \log(\tilde{y}) - \sum_{p_{\bar{w}}} (1 - \log(\tilde{y})).$$
(6)

Note that the loss function ignores pixels not in the set $P_w \cup P_{\bar{w}}$. After the network is trained for k iterations, it predicts on the same image to obtain mask values for the rest, previously ignored pixels, to produce a pseudo-mask ground truth \tilde{Y}_R fed to the segmentation network. The intuition behind this method is to predict the labels of the entire image given a small set of high confidence labeled pixels.

Method	Additional Train Time (sec/iter)	Pixel Accuracy (%)	mIoU (%)	FW-IoU (%)
MNDWI Thresholding (≤ 0.35)	0	84.86	76.23	79.91
Refiner (Ours, without Adaptive Distance Maps)	0.21	85.34	81.41	80.12
Refiner (Ours, with Adaptive Distance Maps)	0.36	89.46	84.41	83.04

Table 1: Mean Intersection over Union (%), pixel accuracy (%), and frequency weighted intersection over union (%) metrics (higher is better) for refiner network evaluation on manually annotated PlanetScope.

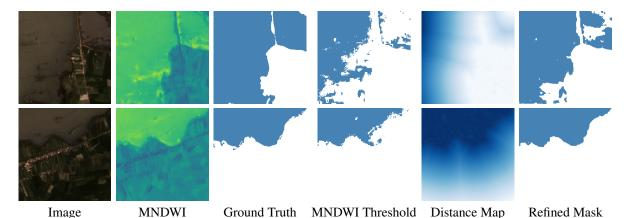


Figure 4: Qualitative results of our refiner on PlanetScope [2]. Our refiner provides better ground truth for the segmentation network without hand-labeled data. Our refiner samples high confidence points from MNDWI used to generate adaptive distance maps, which are then concatenated to MNDWI to make 2 channel input to the refiner. Blue and white predicted pixels represent water and non-water pixels. Best viewed in color and zoomed.

3.5. Segmentation Network

An encoder-decoder architecture takes a concatenation of RGB image X and synthesized SWIR \tilde{S} as a 4 channel input, and aims to predict pixel-wise labels \tilde{Y} that minimize the cross entropy loss between \tilde{Y} and Y_R . We define the segmentation loss by

$$\mathcal{L}_S(Y_R, \tilde{Y}) = -\sum \log(\tilde{Y}) - \sum (1 - \log(\tilde{Y})).$$
(7)

In practice, this network has two roles: it fine-tunes SWIR-Synth by penalizing low synthesized SWIR values (water presence) when water labels are not present, and it learns to correlate RGB and SWIR pairs input to water pixels.

4. Experiments

4.1. Training and Evaluation Setup

We train all networks from scratch using Adam optimizer [46] with starting learning rates of 2e-4 for generator, 6e-4 for discriminator, 1e-3 for segmentor, and 1e-2 for refiner. We set β 's for the Adam optimizer to 0.4 and 0.99 and cosine annealing scheduler [56] for all networks. Training data used is split 90/5/5 with normalization transformation with zero mean and unit variance applied before input. The generator is first trained for 5 epochs before adding the discriminator, which are trained together for an additional 30 epochs. The segmentation network is then added to the network to train jointly for another 60 epochs. For performance evaluation we report Mean Intersection over Union (mIoU), Pixel Accuracy (PA), and Frequency Weighted Intersection over Union (FW-IoU). The metrics are calculated as follows

$$PA = \frac{\sum_{i} n_{ii}}{\sum_{i} t_{i}},$$

mIoU = $\frac{1}{n_{c}} \sum_{i} \frac{n_{ii}}{t_{i} + \sum_{j} n_{ji} - n_{ii}},$ (8)
FW-IoU = $(\sum_{k} t_{k})^{-1} \sum_{i} \frac{t_{i} n_{ii}}{t_{i} + \sum_{j} n_{ji} - n_{ii}},$

where n_{ij} is the number of pixels of class *i* predicted as class *j*, t_i is total number of pixels for class *i*, and n_c is the number of classes.

4.2. Datasets

We train our method and baselines on Sentinel 2 satellite data which is an optical satellite providing RGB, NIR, Narrow NIR, Water vapor, Cirrus, SWIR₁, and SWIR₂ signals at 10 to 60 meters per pixel. The training dataset is comprised of 3676 images of size 512×512 containing RGB and SWIR₂ data resampled to 10 meters per pixel. For evaluation we use PlanetScope [2] and Drone Deploy [25] datasets. PlanetScope is a high resolution optical satellite providing RGB and NIR signals at 3 meter per pixel. In




Figure 5: Qualitative comparison with SOTA methods on PlanetScope [2]. H2O-Net results shows that synthesizing SWIR data allows robust segmentation performance in high resolution imagery. It can be seen that adding NIR signals to training and inference improves results in both for segmentation and synthesized SWIR. Blue and white predictions correspond to water and non-water pixels. Best viewed in color and zoomed.

order to evaluate both our refiner network, and H2O-Net on the same data, we obtain overlapping crops in both Sentinel-2 and PlanetScope to obtain SWIR₂ signals measured by Sentinel-2, resampled and stacked with PlanetScope data. Note that this overlap is not a common occurrence and only provided with 246 evaluation images, which were then manually annotated. Drone Deploy [25] is a high altitude fully annotated aerial imagery dataset with 55 orthomosaic images with 10 centimeters per pixel resolution. We generate 775, 512×512 crops that contain at least 10% water pixels, which are split to 50/20/30 for fine-tuning, validation and testing sets.

4.3. Baselines

This work explores methods relevant to remote sensing and semantic segmentation. Since there is no other work that segments water from satellite imagery without supervision, we compare the closest possible methods. From the remote sensing domain, we use [20] as a baseline since they use the same evaluation dataset, PlanetScope. It utilizes NDWI thresholding, using NIR signals available in PlanetScope, which are not used in the deep learning baselines. Although the additional information gives NDWI and MNDWI thresholding methods an advantage, we are interested in what can be achieved without this information. Of the semantic segmentation methods, we show U-Net [64] and DeepLabv3 [16]. Training those methods follow similar approach to H2O-Net, where we train the networks on low resolution imagery, and predict on high resolution imagery. We include performances of those methods supervised by thresholded MNDWI (coarse labels) and refined labels. All methods were trained from scratch to ensure fair comparison. For methods reporting on DroneDeploy dataset (more details in section 5.1), we fine-tune the models using the given ground truth data before evaluation. Note that all methods were trained from scratch to ensure fair comparison.

5. Results

Figure 5 shows the qualitative results for the task of semantic segmentation. Our method, H2O-Net, shows the most consistent results out of the compared baselines. Table 2 shows the quantitative performance of our method compared to SOTA methods in semantic segmentation and remote sensing. Figure 5 shows that H2O-Net is able to finely segment small streams and muddy flood waters compared to isolatedly trained segmentation network. It can be seen that narrowing the domain gap through synthesized SWIR₂ can significantly increase performance. For the refiner, figure 3 and table 1 show superior performance both qualitatively and quantitatively for obtaining self-supervised ground truth data. It is evident from the results that train-

Dataset	PlanetScope [2]			
Method	Bands Used	Pixel Accuracy (%)	mIoU (%)	FW-IoU (%)
NDWI Thresholding (≥ -0.1) [20, 58]	RGB+NIR	72.35	63.26	61.53
SWIR-Synth Thresholding (≥ 0.35)	RGB+NIR	85.47	71.93	74.49
H2O-Net (Ours)	RGB+NIR	87.23	74.52	76.88
DeepLab v3 [16]	RGB	57.03	31.46	29.61
DeepLab v3 (w/ refiner)	RGB	59.22	33.74	39.89
U-Net [64]	RGB	64.01	42.63	49.49
U-Net (w/ refiner)	RGB	66.81	48.18	50.98
SWIR-Synth Thresholding (≥ 0.35)	RGB	69.23	53.31	53.97
H2O-Net (Ours)	RGB	76.19	60.92	62.42

Table 2: Pixel accuracy (%), Mean Intersection over Union (%), and Frequency-Weighted Intersection over Union (%) accuracy (higher is better) on high resolution satellite imagery PlanetScope dataset. Reported performance is with respect to water segmentation. It is evident from the table that when we train our method with both RGB and NIR signals, we significantly outperform classical methods that also use NIR signals.

ing on coarse labels alone is not enough to provide reliable segmentation prediction in high resolution imagery, and adding the refined masks for supervision improves performance overall. While thresholding methods used in remote sensing performed relatively well compared to deep learning methods, it is important to emphasize that explicit NIR and SWIR₂ reflectance data of the scene was available during evaluation, which is not available for deep learning methods. For that, we also include metrics of our method trained and evaluated with NIR signals. It can be seen that such signals provides significant boost in performance both qualitatively and quantitatively. Since DroneDeploy [25] does not provide such data, those methods are also not reported for that dataset. Additional qualitative results and implementation details for H2O-Net, SWIR-Synth, refiner, and baseline networks are available in the supplementary.

5.1. Domain Transferability Study

We explore the effect of SWIR-Synth and H2O-Net on aerial imagery. The domain gap between low resolution satellite imagery and high resolution aerial imagery (10 meters/pixel compared to 10 centimeters/pixel) is even larger than the domain gap between low and high resolution satellite imagery (10 meters/pixel compared to 3 meters/pixel), making it a more challenging task. Additionally, this dataset does not have flood related imagery, as it was collected over parks and residential areas featuring pools, fountains, and lakes, which inherently have different structures than flood events imagery. Another challenge is in data representation domain gap, as satellite data measures reflectance values for RGB and SWIR₂ signals, while Drone Deploy provides digital values (0-255). Figure 2 in supplementary material and table 3 show the qualitative and quantitative results on DroneDeploy [25] dataset after fine-tuning the segmentation network. The results show that despite such domain gap, our method still improves accuracy for water segmen-

Dataset	Drone Deploy [25]		
Method \setminus Metric	PA (%)	mIoU (%)	FW-IoU (%)
DeepLab v3 [16]	88.14	56.62	77.92
U-Net [64]	91.11	68.99	83.64
SWIR-Synth Thresholding (≥ 0.35)	59.31	39.24	48.37
H2O-Net (Ours)	92.71	75.25	86.65

Table 3: Domain Transferability Study. Pixel accuracy (%), Mean Intersection over Union (%), and Frequency-Weighted Intersection over Union (%) accuracy (higher is better) on DroneDeploy, a high resolution aerial imagery dataset. Reported performance is with respect to water segmentation.

tation. In supplementary material we show challenging examples occurring in urban areas. Asphalt and roof-tops often have similar SWIR₂ responses to water, which is inherently also learned to be generated by the SWIR-Synth output.

5.2. Conclusion

This work presents a novel approach to address difficulties in flood response time and support, allowing detection of floods in high resolution, high temporal frequency satellites without explicit annotation efforts. We propose the H2O-Network which employs SWIR₂ synthesis as a domain adaptation step for semantic segmentation using a self-supervised approach. We hope that this work will provide additional route to save lives and property in communities susceptible to such natural disasters. Our approach also shows that detecting and segmenting objects that have reflectance properties may benefit from such domain adaptation step seeking to gain additional features in the target domain. Important to note that ideally, such application in practice would make use of NIR signals which is often available in commercial satellites, but we choose to omit such data to demonstrate our approach on datasets with a larger domain gap.

References

- [1] Sentinel hub library, slovenia 2019.
- [2] Planetscope satellite imagery and archive, Sep 2020.
- [3] Peri Akiva, Kristin Dana, Peter Oudemans, and Michael Mars. Finding berries: Segmentation and counting of cranberries using point supervision and shape priors. In Proceedings of the IEEE/CVF Conference on Computer Vision and Pattern Recognition Workshops, pages 50–51, 2020.
- [4] Camilo Alcantara, Tobias Kuemmerle, Alexander V Prishchepov, and Volker C Radeloff. Mapping abandoned agriculture with multi-temporal modis satellite data. *Remote Sensing of Environment*, 124:334–347, 2012.
- [5] Hamed Alemohammad. Radiant mlhub: A repository for machine learning ready geospatial training data. AGUFM, 2019:IN11A–05, 2019.
- [6] Lorenzo Alfieri, Sagy Cohen, John Galantowicz, Guy JP Schumann, Mark A Trigg, Ervin Zsoter, Christel Prudhomme, Andrew Kruczkiewicz, Erin Coughlan de Perez, Zachary Flamig, et al. A global network for operational flood risk reduction. *Environmental science & policy*, 84:149–158, 2018.
- [7] Neal T Anderson and Giovanni B Marchisio. Worldview-2 and the evolution of the digitalglobe remote sensing satellite constellation: introductory paper for the special session on worldview-2. In *Algorithms and Technologies for Multispectral, Hyperspectral, and Ultraspectral Imagery XVIII*, volume 8390, page 83900L. International Society for Optics and Photonics, 2012.
- [8] Martin Arjovsky, Soumith Chintala, and Léon Bottou. Wasserstein gan. arXiv preprint arXiv:1701.07875, 2017.
- [9] Javier E Baez, Leonardo Lucchetti, Maria E Genoni, and Mateo Salazar. Gone with the storm: Rainfall shocks and household well-being in guatemala. 2015.
- [10] Junjie Bai and Xiaodong Wu. Error-tolerant scribbles based interactive image segmentation. In *Proceedings of the IEEE Conference on Computer Vision and Pattern Recognition*, pages 392–399, 2014.
- [11] Mariana Belgiu and Lucian DrÕ103guÕ163. Random forest in remote sensing: A review of applications and future directions. *ISPRS Journal of Photogrammetry and Remote Sensing*, 114:24–31, Apr. 2016.
- [12] Deblina Bhattacharjee, Seungryong Kim, Guillaume Vizier, and Mathieu Salzmann. Dunit: Detection-based unsupervised image-to-image translation. In *Proceedings of the IEEE/CVF Conference on Computer Vision and Pattern Recognition*, pages 4787–4796, 2020.
- [13] Derrick Bonafilia, Beth Tellman, Tyler Anderson, and Erica Issenberg. Sen1floods11: A georeferenced dataset to train and test deep learning flood algorithms for sentinel-1. In Proceedings of the IEEE/CVF Conference on Computer Vision and Pattern Recognition Workshops, pages 210–211, 2020.
- [14] Derrick Bonafilia, Beth Tellman, Tyler Anderson, and Erica Issenberg. Sen1Floods11: A Georeferenced Dataset to Train and Test Deep Learning Flood Algorithms for Sentinel-1. In *The IEEE/CVF Conference on Computer Vision and Pattern Recognition (CVPR) Workshops*, page 11, 2020.

- [15] Wei-Lun Chang, Hui-Po Wang, Wen-Hsiao Peng, and Wei-Chen Chiu. All about structure: Adapting structural information across domains for boosting semantic segmentation. In Proceedings of the IEEE Conference on Computer Vision and Pattern Recognition, pages 1900–1909, 2019.
- [16] Liang-Chieh Chen, George Papandreou, Florian Schroff, and Hartwig Adam. Rethinking atrous convolution for semantic image segmentation. arXiv preprint arXiv:1706.05587, 2017.
- [17] Minghao Chen, Hongyang Xue, and Deng Cai. Domain adaptation for semantic segmentation with maximum squares loss. In *Proceedings of the IEEE International Conference on Computer Vision*, pages 2090–2099, 2019.
- [18] Stephen Chignell, Ryan Anderson, Paul Evangelista, Melinda Laituri, and David Merritt. Multi-Temporal Independent Component Analysis and Landsat 8 for Delineating Maximum Extent of the 2013 Colorado Front Range Flood. *Remote Sensing*, 7(8):9822–9843, July 2015.
- [19] Sarah Cooley, Laurence Smith, Leon Stepan, and Joseph Mascaro. Tracking Dynamic Northern Surface Water Changes with High-Frequency Planet CubeSat Imagery. *Remote Sensing*, 9(12):1306, Dec. 2017.
- [20] Sarah W Cooley, Laurence C Smith, Leon Stepan, and Joseph Mascaro. Tracking dynamic northern surface water changes with high-frequency planet cubesat imagery. *Remote Sensing*, 9(12):1306, 2017.
- [21] Hai-Anh H Dang, Peter F Lanjouw, and Rob Swinkels. Who remained in poverty, who moved up, and who fell down? an investigation of poverty dynamics in senegal in the late 2000s. 2014.
- [22] Stefan Dercon and Catherine Porter. Live aid revisited: longterm impacts of the 1984 ethiopian famine on children. *Journal of the European Economic Association*, 12(4):927–948, 2014.
- [23] Ben DeVries, Chengquan Huang, Megan Lang, John Jones, Wenli Huang, Irena Creed, and Mark Carroll. Automated Quantification of Surface Water Inundation in Wetlands Using Optical Satellite Imagery. *Remote Sensing*, 9(8):807, Aug. 2017.
- [24] Gennadiy Donchyts, Hessel Winsemius, Jaap Schellekens, Tyler Erickson, Hongkai Gao, Hubert Savenije, and Nick van de Giesen. Global 30m Height Above the Nearest Drainage. 2016.
- [25] Dronedeploy. Dronedeploy segmentation benchmark dataset.
- [26] Matthias Drusch, Umberto Del Bello, Sébastien Carlier, Olivier Colin, Veronica Fernandez, Ferran Gascon, Bianca Hoersch, Claudia Isola, Paolo Laberinti, Philippe Martimort, et al. Sentinel-2: Esa's optical high-resolution mission for gmes operational services. *Remote sensing of Environment*, 120:25–36, 2012.
- [27] Yun Du, Yihang Zhang, Feng Ling, Qunming Wang, Wenbo Li, and Xiaodong Li. Water bodies' mapping from sentinel-2 imagery with modified normalized difference water index at 10-m spatial resolution produced by sharpening the swir band. *Remote Sensing*, 8(4):354, 2016.

- [28] M. Everingham, L. Van Gool, C. K. I. Williams, J. Winn, and A. Zisserman. The pascal visual object classes (voc) challenge. *International Journal of Computer Vision*, 88(2):303– 338, June 2010.
- [29] Gudina L. Feyisa, Henrik Meilby, Rasmus Fensholt, and Simon R. Proud. Automated Water Extraction Index: A new technique for surface water mapping using Landsat imagery. *Remote Sensing of Environment*, 140:23–35, Jan. 2014.
- [30] Yaroslav Ganin, Evgeniya Ustinova, Hana Ajakan, Pascal Germain, Hugo Larochelle, François Laviolette, Mario Marchand, and Victor Lempitsky. Domain-adversarial training of neural networks. *The Journal of Machine Learning Research*, 17(1):2096–2030, 2016.
- [31] Leo Grady. Random walks for image segmentation. *IEEE* transactions on pattern analysis and machine intelligence, 28(11):1768–1783, 2006.
- [32] Debarati Guha-Sapir, Regina Below, and Philippe Hoyois. Em-dat: International disaster database. *Catholic University* of Louvain: Brussels, Belgium, 27(2015):57–58, 2015.
- [33] Debby Guha-Sapir, Femke Vos, Regina Below, and Sylvain Ponserre. Annual disaster statistical review 2011: the numbers and trends. Technical report, Centre for Research on the Epidemiology of Disasters (CRED), 2012.
- [34] Varun Gulshan, Carsten Rother, Antonio Criminisi, Andrew Blake, and Andrew Zisserman. Geodesic star convexity for interactive image segmentation. In 2010 IEEE Computer Society Conference on Computer Vision and Pattern Recognition, pages 3129–3136. IEEE, 2010.
- [35] Stephane Hallegatte, Adrien Vogt-Schilb, Mook Bangalore, and Julie Rozenberg. Unbreakable: building the resilience of the poor in the face of natural disasters. 2016.
- [36] XU Han-Qiu. A study on information extraction of water body with the modified normalized difference water index (mndwi). *Journal of remote sensing*, 5:589–595, 2005.
- [37] Bharath Hariharan, Pablo Arbeláez, Lubomir Bourdev, Subhransu Maji, and Jitendra Malik. Semantic contours from inverse detectors. In 2011 International Conference on Computer Vision, pages 991–998. IEEE, 2011.
- [38] Kaiming He, Xiangyu Zhang, Shaoqing Ren, and Jian Sun. Deep residual learning for image recognition. In Proceedings of the IEEE conference on computer vision and pattern recognition, pages 770–778, 2016.
- [39] Judy Hoffman, Eric Tzeng, Taesung Park, Jun-Yan Zhu, Phillip Isola, Kate Saenko, Alexei Efros, and Trevor Darrell. Cycada: Cycle-consistent adversarial domain adaptation. In *International conference on machine learning*, pages 1989– 1998, 2018.
- [40] Furkan Isikdogan, Alan C. Bovik, and Paola Passalacqua. Surface Water Mapping by Deep Learning. *IEEE Journal of Selected Topics in Applied Earth Observations and Remote Sensing*, 10(11):4909–4918, Nov. 2017.
- [41] Leo F. Isikdogan, Alan Bovik, and Paola Passalacqua. Seeing Through the Clouds With DeepWaterMap. *IEEE Geoscience and Remote Sensing Letters*, pages 1–5, 2019.
- [42] Phillip Isola, Jun-Yan Zhu, Tinghui Zhou, and Alexei A. Efros. Image-to-image translation with conditional adversarial networks. In *The IEEE Conference on Computer Vision* and Pattern Recognition (CVPR), July 2017.

- [43] Won-Dong Jang and Chang-Su Kim. Interactive image segmentation via backpropagating refinement scheme. In Proceedings of the IEEE Conference on Computer Vision and Pattern Recognition, pages 5297–5306, 2019.
- [44] Sebastiaan N Jonkman. Global perspectives on loss of human life caused by floods. *Natural hazards*, 34(2):151–175, 2005.
- [45] Tero Karras, Samuli Laine, and Timo Aila. A style-based generator architecture for generative adversarial networks. In *Proceedings of the IEEE conference on computer vision and pattern recognition*, pages 4401–4410, 2019.
- [46] Diederik P Kingma and Jimmy Ba. Adam: A method for stochastic optimization. arXiv preprint arXiv:1412.6980, 2014.
- [47] Benjamin Klein, Lior Wolf, and Yehuda Afek. A dynamic convolutional layer for short range weather prediction. In *Proceedings of the IEEE Conference on Computer Vision* and Pattern Recognition, pages 4840–4848, 2015.
- [48] Chuan Li and Michael Wand. Precomputed real-time texture synthesis with markovian generative adversarial networks. In *European conference on computer vision*, pages 702–716. Springer, 2016.
- [49] Zhuwen Li, Qifeng Chen, and Vladlen Koltun. Interactive image segmentation with latent diversity. In Proceedings of the IEEE Conference on Computer Vision and Pattern Recognition, pages 577–585, 2018.
- [50] JunHao Liew, Yunchao Wei, Wei Xiong, Sim-Heng Ong, and Jiashi Feng. Regional interactive image segmentation networks. In 2017 IEEE international conference on computer vision (ICCV), pages 2746–2754. IEEE, 2017.
- [51] Tsung-Yi Lin, Piotr Dollár, Ross Girshick, Kaiming He, Bharath Hariharan, and Serge Belongie. Feature pyramid networks for object detection. In *Proceedings of the IEEE conference on computer vision and pattern recognition*, pages 2117–2125, 2017.
- [52] Tsung-Yi Lin, Michael Maire, Serge Belongie, James Hays, Pietro Perona, Deva Ramanan, Piotr Dollár, and C Lawrence Zitnick. Microsoft coco: Common objects in context. In *European conference on computer vision*, pages 740–755. Springer, 2014.
- [53] Jonathan Long, Evan Shelhamer, and Trevor Darrell. Fully convolutional networks for semantic segmentation. In Proceedings of the IEEE conference on computer vision and pattern recognition, pages 3431–3440, 2015.
- [54] Mingsheng Long, Yue Cao, Jianmin Wang, and Michael Jordan. Learning transferable features with deep adaptation networks. In *International conference on machine learning*, pages 97–105, 2015.
- [55] Mingsheng Long, Han Zhu, Jianmin Wang, and Michael I Jordan. Deep transfer learning with joint adaptation networks. In *International conference on machine learning*, pages 2208–2217, 2017.
- [56] Ilya Loshchilov and Frank Hutter. Sgdr: Stochastic gradient descent with warm restarts. *arXiv preprint arXiv:1608.03983*, 2016.
- [57] Kevis-Kokitsi Maninis, Sergi Caelles, Jordi Pont-Tuset, and Luc Van Gool. Deep extreme cut: From extreme points

to object segmentation. In *Proceedings of the IEEE Conference on Computer Vision and Pattern Recognition*, pages 616–625, 2018.

- [58] S. K. McFeeters. The use of the Normalized Difference Water Index (NDWI) in the delineation of open water features. *International Journal of Remote Sensing*, 17(7):1425–1432, 1996.
- [59] Kiran Murthy, Michael Shearn, Byron D Smiley, Alexandra H Chau, Josh Levine, and M Dirk Robinson. Skysat-1: very high-resolution imagery from a small satellite. In *Sensors, Systems, and Next-Generation Satellites XVIII*, volume 9241, page 92411E. International Society for Optics and Photonics, 2014.
- [60] Perry C. Oddo and John D. Bolten. The Value of Near Real-Time Earth Observations for Improved Flood Disaster Response. *Frontiers in Environmental Science*, 7:127, Sept. 2019.
- [61] Fei Pan, Inkyu Shin, Francois Rameau, Seokju Lee, and In So Kweon. Unsupervised intra-domain adaptation for semantic segmentation through self-supervision. In Proceedings of the IEEE/CVF Conference on Computer Vision and Pattern Recognition, pages 3764–3773, 2020.
- [62] Kwanyong Park, Sanghyun Woo, Dahun Kim, Donghyeon Cho, and In So Kweon. Preserving semantic and temporal consistency for unpaired video-to-video translation. In *Proceedings of the 27th ACM International Conference on Multimedia*, pages 1248–1257, 2019.
- [63] Martino Pesaresi, D Ehrlich, T Kemper, A Siragusa, A Florczyk, S Freire, and C Corbane. Atlas of the human planet 2017: Global exposure to natural hazards. *Publications Office of the European Union*, 2017.
- [64] Olaf Ronneberger, Philipp Fischer, and Thomas Brox. Unet: Convolutional networks for biomedical image segmentation. In *International Conference on Medical image computing and computer-assisted intervention*, pages 234–241. Springer, 2015.
- [65] Carsten Rother, Vladimir Kolmogorov, and Andrew Blake. "grabcut" interactive foreground extraction using iterated graph cuts. ACM transactions on graphics (TOG), 23(3):309–314, 2004.
- [66] Litu Rout, Indranil Misra, S Manthira Moorthi, and Debajyoti Dhar. S2a: Wasserstein gan with spatio-spectral laplacian attention for multi-spectral band synthesis. In *Proceedings of the IEEE/CVF Conference on Computer Vision and Pattern Recognition Workshops*, pages 188–189, 2020.
- [67] Kuniaki Saito, Kohei Watanabe, Yoshitaka Ushiku, and Tatsuya Harada. Maximum classifier discrepancy for unsupervised domain adaptation. In *Proceedings of the IEEE Conference on Computer Vision and Pattern Recognition*, pages 3723–3732, 2018.
- [68] Tim Salimans, Ian Goodfellow, Wojciech Zaremba, Vicki Cheung, Alec Radford, and Xi Chen. Improved techniques for training gans. In *Advances in neural information processing systems*, pages 2234–2242, 2016.
- [69] M. Schmitt, L. H. Hughes, C. Qiu, and X. X. Zhu. SEN12MS A CURATED DATASET OF GEOREFER-ENCED MULTI-SPECTRAL SENTINEL-1/2 IMAGERY

FOR DEEP LEARNING AND DATA FUSION. *ISPRS Annals of Photogrammetry, Remote Sensing and Spatial Information Sciences*, IV-2/W7:153–160, Sept. 2019.

- [70] Xinyi Shen, Emmanouil N. Anagnostou, George H. Allen, G. Robert Brakenridge, and Albert J. Kettner. Near-real-time non-obstructed flood inundation mapping using synthetic aperture radar. *Remote Sensing of Environment*, 221:302– 315, Feb. 2019.
- [71] Gwangmo Song, Heesoo Myeong, and Kyoung Mu Lee. Seednet: Automatic seed generation with deep reinforcement learning for robust interactive segmentation. In *Proceedings of the IEEE conference on computer vision and pattern recognition*, pages 1760–1768, 2018.
- [72] Onur Tasar, Yuliya Tarabalka, Alain Giros, Pierre Alliez, and Sébastien Clerc. Standardgan: Multi-source domain adaptation for semantic segmentation of very high resolution satellite images by data standardization. In Proceedings of the IEEE/CVF Conference on Computer Vision and Pattern Recognition Workshops, pages 192–193, 2020.
- [73] Tobias G Tiecke, Xianming Liu, Amy Zhang, Andreas Gros, Nan Li, Gregory Yetman, Talip Kilic, Siobhan Murray, Brian Blankespoor, Espen B Prydz, et al. Mapping the world population one building at a time. arXiv preprint arXiv:1712.05839, 2017.
- [74] Eric Tzeng, Judy Hoffman, Kate Saenko, and Trevor Darrell. Adversarial discriminative domain adaptation. In *Proceedings of the IEEE conference on computer vision and pattern recognition*, pages 7167–7176, 2017.
- [75] Eric Tzeng, Judy Hoffman, Ning Zhang, Kate Saenko, and Trevor Darrell. Deep domain confusion: Maximizing for domain invariance. arXiv preprint arXiv:1412.3474, 2014.
- [76] Kristof Van Tricht, Anne Gobin, Sven Gilliams, and Isabelle Piccard. Synergistic Use of Radar Sentinel-1 and Optical Sentinel-2 Imagery for Crop Mapping: A Case Study for Belgium. *Remote Sensing*, 10(10):1642, Oct. 2018.
- [77] Tuan-Hung Vu, Himalaya Jain, Maxime Bucher, Matthieu Cord, and Patrick Pérez. Advent: Adversarial entropy minimization for domain adaptation in semantic segmentation. In Proceedings of the IEEE conference on computer vision and pattern recognition, pages 2517–2526, 2019.
- [78] Margareta Wahlstrom and Debarati Guha-Sapir. The human cost of weather-related disasters 1995–2015. *Geneva, Switzerland: UNISDR*, 2015.
- [79] Marc Wieland, Yu Li, and Sandro Martinis. Multi-sensor cloud and cloud shadow segmentation with a convolutional neural network. *Remote Sensing of Environment*, 230:111203, Sept. 2019.
- [80] Zuxuan Wu, Xintong Han, Yen-Liang Lin, Mustafa Gokhan Uzunbas, Tom Goldstein, Ser Nam Lim, and Larry S Davis. Dcan: Dual channel-wise alignment networks for unsupervised scene adaptation. In *Proceedings of the European Conference on Computer Vision (ECCV)*, pages 518– 534, 2018.
- [81] Hanqiu Xu. Modification of normalised difference water index (NDWI) to enhance open water features in remotely sensed imagery. *International Journal of Remote Sensing*, 27(14):3025–3033, July 2006.

- [82] Ning Xu, Brian Price, Scott Cohen, Jimei Yang, and Thomas S Huang. Deep interactive object selection. In Proceedings of the IEEE Conference on Computer Vision and Pattern Recognition, pages 373–381, 2016.
- [83] Xiao Yang, Tamlin M. Pavelsky, George H. Allen, and Gennadii Donchyts. RivWidthCloud: An Automated Google Earth Engine Algorithm for River Width Extraction From Remotely Sensed Imagery. *IEEE Geoscience and Remote Sensing Letters*, pages 1–5, 2019.
- [84] Xingde Ying, Heng Guo, Kai Ma, Jian Wu, Zhengxin Weng, and Yefeng Zheng. X2ct-gan: reconstructing ct from biplanar x-rays with generative adversarial networks. In *Proceedings of the IEEE conference on computer vision and pattern recognition*, pages 10619–10628, 2019.
- [85] Fisher Yu and Vladlen Koltun. Multi-scale context aggregation by dilated convolutions. *arXiv preprint arXiv:1511.07122*, 2015.
- [86] Fisher Yu, Vladlen Koltun, and Thomas Funkhouser. Dilated residual networks. In *Proceedings of the IEEE conference* on computer vision and pattern recognition, pages 472–480, 2017.
- [87] Valentina Zantedeschi, Fabrizio Falasca, Alyson Douglas, Richard Strange, Matt J Kusner, and Duncan Watson-Parris. Cumulo: A Dataset for Learning Cloud Classes. page 11, 2019.
- [88] Hengshuang Zhao, Jianping Shi, Xiaojuan Qi, Xiaogang Wang, and Jiaya Jia. Pyramid scene parsing network. In Proceedings of the IEEE conference on computer vision and pattern recognition, pages 2881–2890, 2017.
- [89] Bolei Zhou, Hang Zhao, Xavier Puig, Sanja Fidler, Adela Barriuso, and Antonio Torralba. Scene parsing through ade20k dataset. In *Proceedings of the IEEE Conference on Computer Vision and Pattern Recognition*, 2017.
- [90] Jun-Yan Zhu, Taesung Park, Phillip Isola, and Alexei A Efros. Unpaired image-to-image translation using cycleconsistent adversarial networks. In *Proceedings of the IEEE international conference on computer vision*, pages 2223– 2232, 2017.