

Uranian satellites imaged by Voyager 2, not shown to scale (NASA/JPL-Caltech/USGS, [55]). Puck (top left), Miranda (top middle), Ariel (top right), Umbriel (bottom left), Titania (bottom middle), and Oberon (bottom right).

Co-Authors:

- T. Nordheim, Jet Propulsion Laboratory
- C. Elder, Jet Propulsion Laboratory
- W. Grundy, Lowell Observatory
- B. Buratti, Jet Propulsion Laboratory
- A. Bramson, Purdue University
- M. Sori, Purdue University
- R. Pappalardo, Jet Propulsion Laboratory
- M. Neveu, Goddard Space Flight Center

- D. Burr, Northern Arizona University
- A. Ermakov, University of CA Berkeley
- J. Roser, SETI Institute & NASA Ames
- J. Castillo-Rogez, Jet Propulsion Laboratory
- M. Showalter, SETI Institute
- I. Cohen, John Hopkins University, APL
- E. Turtle, John Hopkins University, APL
- M. Hofstadter, Jet Propulsion Laboratory

Additional Co-Authors and Endorsers:

A full list of co-authors and endorsers is included at the end of this document.

1. Introduction and Motivation

A spacecraft mission to the Uranian satellites would address the following 'Big Questions' identified in the *Scientific Goals for Exploration of the Outer Solar System* document, outlined by the OPAG community (https://www.lpi.usra.edu/opag/goals-08-28-19.pdf) [*Table 1*]:

- (1) What is the distribution and history of life in the Solar System?
- (2) What is the origin, evolution, and structure of planetary systems?
- (3) What present-day processes shape planetary systems, and how do these processes create diverse outcomes within and across different worlds?

The large moons of Uranus are possible ocean worlds [1] that exhibit a variety of surface features, hinting at endogenic geologic activity in the recent past (e.g., [2]). These moons are rich in water ice, as well as carbon-bearing and likely nitrogen-bearing constituents, which represent some of the key components for life as we know it. However, our understanding of Uranus and its moons is severely limited by the absence of data collected by an orbiting spacecraft. We assert that multiple close proximity flybys of the Uranian moons made by a Flagship-class spacecraft in orbit around Uranus is needed to conduct essential Solar System science, and initiation and design of this mission must occur in the upcoming decade (2023 – 2032).

An orbiter would vastly improve our understanding of these possible ocean worlds and allow us to assess the nature of water and organics in the Uranian system, thereby improving our knowledge of these moons' astrobiological potential. A Flagship mission to Uranus can be carried out with existing chemical propulsion technology by making use of a Jupiter gravity assist in the 2030 – 2034 timeframe, leading to a flight time of only ~11 years, arriving in the early to mid 2040's (outlined in the Ice Giants Pre-Decadal Survey Mission Study Report: https://www.lpi.usra.edu/icegiants/mission_study/Full-Report.pdf). Crucially, this arrival timeframe would allow us to observe the Uranian moons' northern hemispheres, which were shrouded by winter at the time of the Voyager 2 flyby and have never been imaged. An orbiter could then continually collect data and observe seasonal changes to the surfaces of these moons as the Uranian system transitions into southern spring in 2049. A complementary assessment of the science that could be achieved by a Flagship mission to the Uranus system is described in another paper submitted to the Planetary Science and Astrobiology Decadal Survey [3].

The five large moons of Uranus are enigmatic, with surfaces rich in volatiles and marked by bizarre landforms, hinting at geologically complex and recent activity. In 1986, the Voyager 2 spacecraft flew by the Uranian system and collected tantalizing snapshots of these 'classical' satellites, measured Uranus' offset and tilted magnetic field, as well as discovering ten new ring moons (e.g., [2]). Since this brief flyby, investigation of Uranus and its rings and satellites has remained in the purview of ground- and space-based telescopes. Although these telescope observations have made some fascinating discoveries, many key science questions remain unanswered [*Table 1*]. Addressing these questions is vital for a fuller understanding of the Uranian system, which represents the highest unaddressed priority item from the last Planetary Science Decadal Survey (2013 – 2022). New measurements made by modern instruments on board an orbiting spacecraft are critical to investigate the surfaces and interiors of the large moons and determine whether they are ocean worlds with subsurface liquid water layers. Furthermore, a spacecraft mission to Uranus would enable a more complete investigation of organics and water in the outer Solar System, two of the key components for life as we know it, as well as improve our understanding of how geologic processes operate in cold and distant ice giant systems.

Table 1: Science questions requiring exploration by a Flagship-class Uranus orbiter.

SCIENCE QUESTIONS	MEASUREMENTS	INSTRUMENTS
Do the satellites have subsurface oceans that are, or were, harbors for life? Are there signs of communication between their surfaces and interiors? Are any of these moons geologically active? Addresses OPAG Big Questions #1, 2, 3	Search for induced magnetic fields, plumes, hot spots, cryovolcanic features, and surface changes since the Voyager 2 flyby, and search for dust samples from possible plume sources	Magnetometer VIS camera Mid-IR camera VIS/NIR mapping spectrometer Dust spectrometer
What are the internal structures of the classical satellites? Addresses OPAG Big Questions #2, 3	Moment of inertia measurements, gravity field characterization, analysis of geologic, topographic, spectral maps, and magnetic induction	Radio science subsystem VIS camera VIS/NIR mapping spectrometer Magnetometer
What processes modify the satellites and what are the compositions of their geologic units and features?	Analysis of geologic, topographic, and spectral maps, estimate surface ages from impact crater densities	VIS camera VIS/NIR mapping spectrometer
Addresses OPAG Big Questions #2, 3 Do the moons have tenuous atmospheres? Do volatiles migrate seasonally? Addresses OPAG Big Questions #2, 3	Search for exospheres and changes in the distribution and spectral signature of condensed volatiles	VIS camera VIS/NIR mapping spectrometer Plasma spectrometer
Do magnetospheric charged particles weather the surfaces of the ring moons and classical satellites? Addresses OPAG Big Questions #2, 3	Characterize magnetic field and charged particle populations proximal to moons	Magnetometer Plasma spectrometer Energetic particle detector
Is the red material on the classical satellites organic-rich and did it originate from the irregular satellites? Addresses OPAG Big Questions #2, 3	Spectral maps of classical moons, inbound flyby of an irregular satellite, images of the irregular moons while in Uranus orbit, and collect and analyze dust samples	VIS camera VIS/NIR mapping spectrometer Dust spectrometer
Does Mab sustain the μ-ring? Does μ-ring material coat other moons? Addresses OPAG Big Questions #2, 3	Spectral mapping of the ring moons and Miranda, and collect and analyze μ -ring dust samples	VIS camera VIS/NIR mapping spectrometer Dust spectrometer
What is the dynamic history of the moons? Were there previous orbital resonances? Addresses OPAG Big Questions #2, 3	Eccentricities, inclinations, tidal Q(ω) of Uranus, Love numbers, paleo heat fluxes	Radio science subsystem VIS Camera

2. Geology of the Uranian Satellites

<u>Classical Moons:</u> Voyager 2 collected fascinating images of the five large moons' southern hemispheres (subsolar point ~81°S) [*Figure 1*], but their northern hemispheres were shrouded by winter darkness at the time of the flyby. The incomplete spatial coverage, and generally low spatial resolution of the available images, limits our understanding of different terrains and geologic features, in particular for the more distant moons Umbriel, Titania, and Oberon.

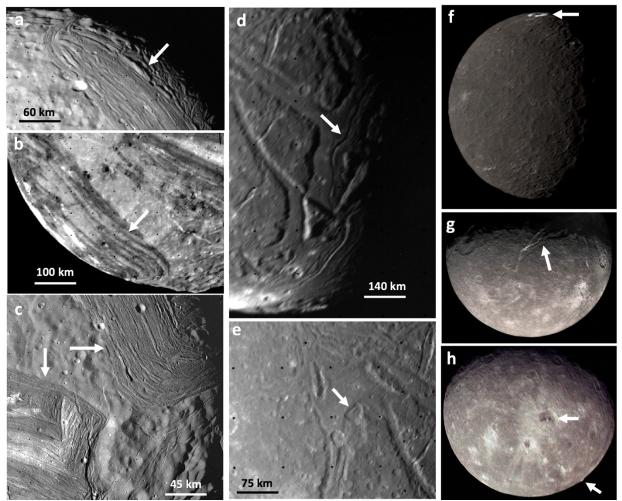


Figure 1: Voyager 2 images of the Uranian moons. White arrows highlight: (a) ridges on Miranda, which possibly have a cryovolcanic and tectonic origin; (b) Arden Corona on Miranda with high and low albedo banding along large tectonic faults; (c) Inverness (bottom left) and Elsinore (top right) Coronae on Miranda that exhibit ridges and grooves. Between these two coronae are examples of craters that have been mantled by an unknown source of regolith; (d) large chasmata with medial grooves on Ariel; (e) an impact crater on Ariel, possibly infilled by cryolava; (f) the bright floor of Wunda crater on Umbriel; (g) the large Messina Chasmata on Titania; and (h) the smooth floor of Hamlet crater and an 11 km tall 'limb mountain' on Oberon.

The innermost moon Miranda displays abundant evidence for endogenic geologic activity, including three large polygonal shaped regions called coronae, which were likely formed by tectonic and/or cryovolcanic processes (e.g., [2, 4-11]) [Figure 1a-c]. The origin and time scale of activity on Miranda is not well understood, and it is unknown if this activity is associated with a subsurface ocean, either now or in the past. Investigation of induced magnetic fields, plumes, surface heat anomalies, as well as analysis of geologic surface features interpreted to be cryovolcanic is paramount to determine if Miranda is an ocean world. Tidal heating of Miranda from past orbital resonances [12,13] may have been an important driver of resurfacing in the recent past. Additionally, Miranda displays ancient cratered terrain, pockmarked with 'subdued' craters, which have been mantled by an unknown source of material (e.g., [2,11]). These craters are reminiscent of the plume-mantled craters on the ocean world Enceladus [11], hinting at a similar plume-driven

mantling process on Miranda. Determining whether Miranda is, or was, an ocean world requires high resolution datasets and multiple close flybys, which can only be collected by an orbiter.

Miranda's neighbor Ariel also displays widespread evidence for resurfacing, with chasmata dominating large sections of its surface [*Figure 1d, 1e*]. The smooth floors of some of these chasmata are bowed up with two parallel medial ridges that are separated by a topographic low, reminiscent of fissure style volcanism on Earth (e.g., [7]). Large fracture systems cut across other parts of Ariel's surface, and clusters of curvilinear features referred to as 'flow bands' are thought to be cryovolcanic features (e.g., [5,7,14,15]). Much of Ariel's surface is relatively young ($\sim 1-2$ Ga) [16], but the process(es) that resurfaced this moon are poorly understood [15,17]. Investigation of possible cryovolcanism and geologic communication between the interior and surface of Ariel requires high resolution data collected during multiple close flybys by an orbiter.

Although Umbriel has the darkest and oldest surface of the five classical moons (e.g., [16,18]), it exhibits evidence for global-scale resurfacing [18] and large craters like Wunda, which has a bright annulus of material surrounding its central peak (e.g., [2]) [*Figure 1f*]. This bright annulus may represent a large deposit of CO_2 ice [19-21] that originated from post-impact cryovolcanic infilling (e.g., [2,5]). However, the resolution of the available data limits analyses of these features, and new images collected during close flybys are needed to understand Umbriel's geologic history.

The surfaces of the outer moons Titania and Oberon exhibit evidence for tectonism, with large chasmata and linear surface features, as well as smooth plains units that may have resulted from cryovolcanic processes (e.g., [2,4]) [Figure 1g, 1h]. Additionally, Oberon has an ~11 km tall 'limb mountain' that could be the central peak for a relaxed complex crater (e.g., [2, 22]). Geologic analyses of these tectonic and cryovolcanic features, and Oberon's curious limb mountain, are not possible without higher spatial resolution datasets collected by an orbiter.

Internal Structure: Investigating the internal structure and bulk composition of the classical moons is critical for understanding the formation and evolution of the Uranian satellites. The densities of Ariel, Umbriel, Titania, and Oberon range from 1.5 to 1.7 g cm⁻³, indicating that these moons are made of at least 50% silicate material by mass, whereas Miranda's density could be as low as 1.2 g cm⁻³, indicating a larger H₂O ice fraction. Measuring the long-wavelength shape [23, 24], and non-spherical gravity field would shed light on the differentiation state and the nature of the endogenic activity exhibited by these moons, as was done by Galileo and Cassini for the Jovian and Saturnian moons. The existence of subsurface oceans could be revealed by measuring libration amplitudes [25], as well as by measuring magnetic induction with a magnetometer. Furthermore, mapping heat fluxes across the surfaces of these moons, using a mid-IR camera, is important for understanding their heat budgets and the long-term survivability of liquid water in their interiors. These measurements can only be made by an orbiter making multiple close passes of the moons.

Ring Moons and Irregular Satellites: Voyager 2 initially discovered ten ring moons: Cordelia, Ophelia, Bianca, Cressida, Desdemona, Juliet, Portia, Rosalind, Belinda, and Puck (e.g., [2]). Perdita was discovered later through reanalysis of Voyager 2 images [26]. Cupid and Mab were discovered using the Hubble Space Telescope [27,28]. Mab orbits within the outermost and dusty μ -ring, which might be sustained by material ejected from the surface of this tiny moon [27,28]. Furthermore, μ -ring material might mantle other moons including Miranda, possibly contributing to its substantial regolith cover [29]. Little is known about the surface geologies of the ring moons as only Puck was spatially resolved by Voyager 2. The Voyager 2 images revealed a heavily cratered surface, suggesting that Puck may have been collisionally disrupted and then reaccreted into a rubble pile [2,5]. Voyager 2 did not detect any of Uranus' nine known irregular satellites,

which were discovered by ground-based observers (e.g., [30-32]). Thus, the geologies of Uranus' ring moons and irregular satellites remain unexplored, and new observations made by an orbiter would dramatically expand our knowledge of these objects. A complementary assessment of the ring moon and irregular satellite science that could be achieved by a Uranus orbiter is described in another paper submitted to the Planetary Science and Astrobiology Decadal Survey [33].

3. Surface Compositions of the Uranian Satellites

Classical Moons: Ground-based telescope observations determined that the classical moons have surface compositions dominated by a mixture of H₂O ice and a dark, spectrally neutral material of unknown origin (e.g., [34-36]). Laboratory experiments indicate that the dark material has a spectral signature similar to amorphous carbon and/or silicates [37]. More recent observations have determined that the Uranian satellites display leading/trailing and planetocentric asymmetries their compositions [Figure 2]. For example, 'pure' CO₂ ice (i.e., segregated from other constituents in concentrated deposits) has been detected, primarily on the trailing hemispheres of the inner moons, Ariel and Umbriel [19,20,38,39]. CO₂ ice on these moons could

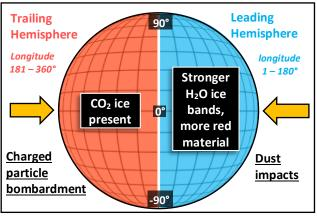


Figure 2: Illustration showing the broad leading/trailing trends in composition exhibited by Ariel, Umbriel, Titania, and Oberon, possibly driven by charge particle interactions (primarily trailing) and dust impacts (primarily leading).

be generated via irradiation of native H₂O ice and C-rich material by magnetospheric charged particles [19,20]. Furthermore, H₂O ice bands are weaker on the trailing hemispheres of these moons, perhaps in part due to large deposits of CO₂ ice masking H₂O [19,20]. Another possibility is that heliocentric dust impacts promote regolith overturn and expose 'fresh' H₂O ice, primarily on these moons' leading hemispheres [39]. Spectrally red material has also been detected, primarily on the leading hemispheres of the outer moons, Titania and Oberon (e.g., [40]). The distribution of red material could result from the accumulation of infalling dust from retrograde irregular satellites [39-41], which are spectrally redder than the classical moons (e.g., [39,42,43]).

At longer wavelengths ($\sim 3-5~\mu m$), the spectral signature of 'pure' CO_2 ice is strangely absent from these moons [20,29,39]. One possible explanation is that the classical moons have regoliths mantled by a thin layer of tiny H_2O ice grains ($\leq 2~\mu m$ diameters), which enhance surface scattering and obscure larger grains of CO_2 retained beneath this topmost layer [20,29,39]. Supporting this possibility, visible wavelength polarimetry data suggest that these moons have porous regoliths, dominated by tiny ice grains [44]. These datasets indicate that the regoliths of the Uranian moons are starkly different from both H_2O ice-rich and dark material-rich Galilean and Saturnian moons.

Although these hypotheses are intriguing, new spacecraft measurements are needed to identify the processes modifying the surface compositions of the Uranian moons. For example, the distribution of CO₂ ice is only longitudinally constrained, limiting our ability to determine whether this volatile is generated by charged particle radiolysis, or whether it is a native constituent sourced from their interiors. Unlike the other classical satellites, CO₂ ice and hemispherical asymmetries in composition are absent on Miranda [19,20,30,39,45], adding to the mystery surrounding this moon. Some ground-based spectra suggest that NH₃-bearing species are present [39,45,46], which

are highly efficient anti-freeze agents that could promote the retention of subsurface oceans if present within the interiors of these moons [11,15]. Higher spatial resolution spectra are needed to determine whether this NH₃-rich material is spatially associated with geologic features, suggesting an endogenic origin, as seen in spacecraft data for other icy bodies like Charon (*e.g.*, [47]). The regolith properties of the Uranian satellites could result from interactions with the surrounding space environment, which cannot be properly assessed without data collected by an orbiter.

Furthermore, the composition and origin of the red material and the ubiquitous dark material on the Uranian moons remains poorly understood. These materials could represent organic-rich constituents delivered to and/or native to these moons. Prior spacecraft missions have assessed the nature of organics in the Jupiter, Saturn, and Pluto systems, as well as on comets. Investigating organics in the Uranian system represents a key heliocentric link for improving our understanding of the nature and overall distribution of organic matter in the Solar System, as well as for investigating whether organics formed within the protoplanetary disk or were delivered as interstellar matter. Thus, new measurements made by an orbiter are critical for determining the spatial distribution and spectral signature of volatile constituents on these moons and for investigating the origin and evolution of organic material in the Solar System.

Ring Moons and Irregular Satellites: Far less is known about the compositions of Uranus' smaller ring moons and irregular satellites, which are too faint for spectroscopic observations using available telescopes. Photometric datasets indicate that the ring moons are dark, with neutral spectral slopes and slight reductions in albedo at 1.5 and 2.0 µm, hinting at the presence of H₂O ice (*e.g.*, [48]). Other photometric studies determined that Uranus' irregular satellites are dark and red (*e.g.*, [42,43]), with redder colors than the irregular satellites of the other giant planets [49]. Spectra of the largest Uranian irregular satellite Sycorax suggest that H₂O ice is present [50], but no spectra exist for the other, fainter moons. Therefore, the compositions of these objects are essentially unknown, and new observations made by an orbiter are needed.

4. Conclusions and Recommendations for Future Exploration

Data returned by Voyager 2 and ground- and space-based telescopes have tantalizing glimpses of the revealed Uranian moons' geologic histories. compositions, and interactions with the surrounding space environment. However, the flyby nature of the Voyager 2 encounter, lack of a mapping the spectrometer, and the low spatial resolution of collected datasets left many unanswered questions. Future telescope facilities like the Extremely Large Telescopes (ELTs) and the proposed Large UV/Optical/IR Surveyor (LUVOIR) space telescope will be able to collect high quality images and spectra of the classical satellites [51,52], providing new information about their surfaces [Figure 3]. Although these telescope datasets will undoubtedly




Figure 3: Resampled and real images of Titania and Ariel. Real images (right) are Voyager 2 image mosaics. Resampled images simulate what these moons would look like as seen by LUVOIR with an 8 m (left) and 15 m (center) aperture.

increase our knowledge, they will not be able to assess the astrobiological potential of these possible ocean worlds, the linkages between geologic features and their surface compositions, nor probe their internal structures, or investigate moon-magnetosphere interactions [53], and they will not be able to resolve the ring moons and irregular satellites to assess their surface geologies and origins. We recommend that a Flagship-class mission to the Uranus system be made a priority by NASA for the upcoming decade in order to address these critical topics.

An orbiting spacecraft equipped with a carefully considered instrument suite [$Table\ 1$] could search for plumes and other signs of recent endogenic geologic activity. Furthermore, an orbiter would dramatically improve our understanding of the ring moons and could investigate whether Mab is the source of the μ -ring by making multiple close passes of Uranus' rings. An orbiter could spend time looking outward, making key observations of the distant irregular satellites, similar to Cassini's observations of Saturn's irregular moons [54]. A close pass of an irregular satellite inbound to Uranus, like Cassini's inbound flyby of Phoebe, would represent an unparalleled opportunity to investigate the nature and origin of these likely captured objects. Thus, the moons of Uranus remain poorly understood, and new datasets returned by an orbiter are essential to peel back the veil shrouding the icy residents of the Uranian system.

References:

[1] Hendrix, A., et al. 2019. Astrobiology 19. [2] Smith, B.A. et al. 1986. Science 233. [3] Beddingfield, C. & Li, C. Exploration of the Ice Giant Systems. PSADS white paper. [4] Hammond, N. & Barr, A. 2014. Geology 42.11. [5] Croft, S. & Soderblom, L. 1991. In Uranus, p.561. [6] Greenberg, R.J. 1991. In *Uranus*. p.693. [7] Schenk, P.M. 1991. *JGR* 96. [8] Kargel, J.S. 1995. Springer, p.101. [9] Pappalardo, R. et al. 1997. JGR 102. [10] Beddingfield, C., et al. 2015. Icarus 247. [11] Beddingfield, C. & Cartwright, R. 2020. Icarus 343. [12] Ćuk, M., et al., 2020. P.S.J. arxiv.org/abs/2005.12887. [13] Tittemore, W. & Wisdom, J. 1990. Icarus 85. [14] Plescia, J.B. 1987. Nature 327. [15] Beddingfield, C. & Cartwright, R. [Under Review]. Investigation of Ariel's geology. [16] Zahnle, K. et al., 2003. Icarus 163. [17] Peterson, G., et al. 2015. Icarus 250. [18] Helfenstein, P. et al. 1989. Nature 338. [19] Grundy, W. et al. 2006. Icarus 184. [20] Cartwright, R.J. et al. 2015. Icarus 257. [21] Sori, M.M., et al. 2017. Icarus 290. [22] McKinnon, W., et al. 1991. In *Uranus*, p.629. [23] Steinbrügge G. et al. 2015. *Plan. and Space* Sci. 117. [24] Park, R. & Riedel, J. 2019. DPS 51. [25] Steinbrügge, G., et al. 2019. Geosci. 9. [26] Karkoschka, E. 2001. Icarus 151. [27] Showalter, M. & Lissauer, J. 2006. Science 311. [28] De Pater, I. et al. 2006. Science 312. [29] Cartwright, R. et al. 2020. Icarus 338. [30] Gladman, J. et al. 1998. Nature 392. [31] Kavelaars, J. et al., 2004. Icarus 169. [32] Jewitt, D. & Haghighipour, N. 2007. A.A. 45. [33] Buratti, B. et al. The small satellites of the Solar System: Priorities for the Decadal Study. PSADS white paper. [34] Cruikshank D.P. et al. 1977. A.J. 217. [35] Brown, R. & Cruikshank, D. 1983. Icarus 55. [36] Brown, R. & Clark, R. 1984. Icarus 58. [37] Clark, R. & Lucey, P. 1984. JGR 89. [38] Grundy, W. et al. 2003. Icarus 162. [39] Cartwright, R. et al., 2018. Icarus 314. [40] Buratti, B. & Mosher, J. 1991. Icarus 90. [41] Tamayo, D. et al. 2013. Icarus 226. [42] Grav, T., et al. 2004. Ap.J.L. 613. [43] Maris, M., et al. 2007. A.A. 472. [44] Afanasiev, V. et al. 2014. Astro. Bull. 69. [45] Bauer, J. et al. 2002. Icarus 158. [46] Cartwright R. et al. 2020. Ap.J.L. arxiv.org/abs/2007.02826 [47] Grundy, W. et al. 2016. Science 351. [48] Karkoschka, E. 2001. Icarus 151. [49] Graykowski, A. & Jewitt, D. 2018. A.J. 155. [50] Romon, J. et al. 2001. A.A. 376. [51] Cartwright, R. et al. 2019. arxiv.org/abs/1903.07691 [52] Wong, M. et al. 2019. arXiv:1903.06321 [53] Kollmann et al. 2020. S.S.R. 216. [54] Denk, T. & Mottola, S. 2019. Icarus 322. [55] Stryk, T. & Stooke, P. 2008. LPSC. 39.

Full List of Co-Authors and Endorsers:

T. Nordheim
 C. Elder
 W. Grundy
 B. Buratti
 Jet Propulsion Laboratory
 Lowell Observatory
 Jet Propulsion Laboratory

A. Bramson Purdue University
M. Sori Purdue University

R. Pappalardo
 M. Neveu
 D. Burr
 A. Ermakov
 Jet Propulsion Laboratory
 Goddard Space Flight Center
 Northern Arizona University
 University of California Berkeley

J. Roser SETI Institute & NASA Ames Research Center

J. Castillo-Rogez Jet Propulsion Laboratory

M. Showalter SETI Institute

I. CohenE. TurtleJohn Hopkins University, Applied Physics LaboratoryJohn Hopkins University, Applied Physics Laboratory

M. Hofstadter Jet Propulsion Laboratory
E. Leonard Jet Propulsion Laboratory

I. de Pater University of California Berkeley

D.A. Patthoff Planetary Science Institute & Jet Propulsion Laboratory

A. Masters Imperial College London
L. Fletcher University of Leicester
C. Ahrens University of Arkansas

C. Andres University of Western Ontario

K. Aplin University of Bristol

G. Arney NASA Goddard Space Flight Center

K. BailliéE. BarthC. BennettParis Observatory at MeudonSouthwest Research InstituteUniversity of Central Florida

R. Beyer SETI Institute & Nasa Ames Research Center

C. Bierson University of California Santa Cruz

M. Bland US Geological Survey, Astrogeology Science Center

V. Bray
P. Byrne
Lunar and Planetary Laboratory
North Carolina State University

N. Cabrol SETI Institute

M. Cameron
 N. Chanover
 C. Cochrane
 Jet Propulsion Laboratory
 Jet Propulsion Laboratory

G. Collins Wheaton College
J. Cook Pinhead Institute

A. Coustenis Paris Observatory at Meudon
D. Cruikshank NASA Ames Research Center

M. Ćuk SETI Institute

I. Daubar Jet Propulsion Laboratory & Brown University

A. Denton Purdue University

D. DeColibus New Mexico State University

R. Dhingra University of Idaho C. Dong **Princeton University** S. Ferguson Arizona State University

G. Filacchione INAF - Institute for Space Astrophysics and Planetology

R. French **SETI Institute**

K. Golder University of Tennessee Southwest Research Institute C. Grava Paris Observatory at Meudon L. Griton

Wheaton College N. Hammond Cornell University A. Hayes

E. Hawkins Loyola Marymount University Planetary Science Institute P. Helfenstein Planetary Science Institute A. Hendrix Jet Propulsion Laboratory A. Hofmann

Space Telescope Science Institute B. Holler University of Southern Queensland T. Holt

S. Howell Jet Propulsion Laboratory Southwest Research Institute C. Howett Institute of Planetary Research H. Hussmann

H. Hsu University of Colorado

Johns Hopkins University Applied Physics Laboratory N. Izenberg

University of Tennessee R. Jacobsen MVJ College of Engineering D. Jha

R. Juanola-Parramon NASA Goddard Space Flight Center

Jet Propulsion Laboratory I. Jun Jet Propulsion Laboratory J. Keane

Lunar and Planetary Laboratory E. Karkoschka

S. Kattenhorn University of Alaska

North Carolina State University M. Kinczyk M. Kirchoff Southwest Research Institute University of Georgia C. Klimczak

Johns Hopkins University Applied Physics Laboratory P. Kollmann

R. Lopes Jet Propulsion Laboratory University of Tennessee M. Lucas

Astronomical Observatory of Padova A. Lucchetti

E. Martin Smithsonian Institute

Johns Hopkins University Applied Physics Laboratory S. MacKenzie

Space Science Institute J. Moses A. Barr Mlinar Planetary Science Institute J. Moore NASA Ames Research Center F. Nimmo University of California Santa Cruz

S. O'Hara Lunar and Planetary Institute

M. Pajola Astronomical Observatory of Padova

University of Tennessee S. Peel

G. Peterson University of British Columbia

University of Central Florida, Florida Space Institute N. Pinilla-Alonso

S. Porter
Southwest Research Institute
F. Postberg
Free University of Berlin
M. Poston
Southwest Research Institute
A. Probst
Jet Propulsion Laboratory
S. Protopapa
Southwest Research Institute

L. Quick NASA Goddard Space Flight Center

A. Ricca SETI Institute & NASA Ames Research Center

A. Roberge NASA Goddard Space Flight Center

J. Roberts Johns Hopkins University Applied Physics Laboratory

S. Robbins Southwest Research Institute
S. Rodriguez Université Paris Diderot

K. Runyon Johns Hopkins University Applied Physics Laboratory

P. Schenk Lunar and Planetary Institute M. Schneegurt Wichita State University

F. Scipioni SETI Institute

M. Shusterman Arizona State University
K. Singer Southwest Research Institute

K. Soderlund University of Texas

J. SpencerL. SpilkerSouthwest Research InstituteJet Propulsion Laboratory

K. Stephan German Aerospace Center InstituteT. Stryk Roane State Community College

M. Tiscareno SETI Institute

T. Tomlinson University of Colorado

F. Tosi INAF - Institute for Space Astrophysics and Planetology

P. Tortora Alma Mater Studiorum - Università di Bologna

E. Turtle Johns Hopkins University Applied Physics Laboratory

O. Umurhan SETI Institute & NASA Ames Research Center

S. Vance Jet Propulsion Laboratory
A. Verbiscer University of Virginia

C. Walker Woods Hole Oceanographic Institution
B. Weiss Massachusetts Institute of Technology

O. White SETI Institute & NASA Ames Research Center