DEFORMABLE SPATIAL PROPAGATION NETWORKS FOR DEPTH COMPLETION

*Zheyuan Xu*¹, *Hongche Yin*¹, *Jian Yao*^{*1,2}

¹School of Remote Sensing and Information Engineering, Wuhan University, Wuhan, P.R. China ²Shenzhen Jimuyida Technology Co., Ltd., Shenzhen, P.R. China *Email: jian.yao@whu.edu.cn Web: http://cvrs.whu.edu.cn/

ABSTRACT

Depth completion has attracted extensive attention recently due to the development of autonomous driving, which aims to recover dense depth map from sparse depth measurements. Convolutional spatial propagation network (CSPN) is one of the state-of-the-art methods in this task, which adopt a linear propagation model to refine coarse depth maps with local context. However, the propagation of each pixel occurs in a fixed receptive field. This may not be the optimal for refinement since different pixel needs different local context. To tackle this issue, in this paper, we propose a deformable spatial propagation network (DSPN) to adaptively generates different receptive field and affinity matrix for each pixel. It allows the network obtain information with much fewer but more relevant pixels for propagation. Experimental results on KITTI depth completion benchmark demonstrate that our proposed method achieves the state-of-the-art performance.

Index Terms— depth completion, deformable, spatial propagation, KITTI dataset

1. INTRODUCTION

Depth perception and estimation is fundamental in many applications, such as robotics, autonomous driving, augmented reality (AR) and 3D mapping. However, existing depth sensors produce depth maps with incomplete data. For example, LiDARs have limited scanlines and scan frequencies, and thus only provide sparse depth measurements. Therefore, the depth completion task, which estimates dense depth maps from sparse depth measurements has attracted extensive attention recently.

The traditional methods are often based on interpolation and diffusion, which use corresponding RGB image as a guide to up-sample sparse point into dense depth image [1]. Recently, since convolutional neural networks (CNNs) have achieved tremendous success in depth estimation tasks using monocular image [2, 3, 4, 5], deep learning based approaches have also become the mainstream in depth completion tasks, which take sparse depth maps (with/without RGB images) as




Fig. 1. a) The coarse depth map output from the prediction network. b) The propagation of each pixel in CSPN. c) The propagation of each pixel in our proposed DSPN. Compared with CSPN, in DSPN, each pixel obtains adaptive local context information in propagation.

input and adopt an encoder-decoder network to predict dense depth maps [6, 7, 8, 9, 10, 11, 12] and have achieved significant improvements. Nevertheless, the depth map directly predicted from these network is still blurry. To refine the coarse predicted depth, Cheng *et al.* [13, 14] propose an efficient local linear propagation model named convolutional spatial propagation networks (CSPN), where the depth values at all pixels are updated simultaneously with a local convolutional context. However, its propagation of each pixel is performed in the same size receptive field. Intuitively, as shown in Fig. 1 (b), this refinement of pixels at object boundaries may introduce irrelevant information. Thus, depth refinement of each pixel needs different local context.

To address these drawbacks, in this paper, we attempt to provide each pixel with a different receptive field, e.g., Fig. 1 (c). Inspired by [15], we propose a more flexible and effective approach, known as Deformable Spatial Propagation Network (DSPN). It learns adaptive offsets and affinity matrices in a data-driven manner for propagation. Specifically, offsets determines the receptive field of each pixel in propagation, and affinity matrices determine the effectiveness of pixels in such receptive field. Compared with CSPN, our proposed DSPN allows to use far fewer but more effective pixels to deal with depth refinement. Moreover, a confidence branch is introduced in our framework, which predicts confidence masks of sparse depth measurements to mitigate the effects of sensor noise.

The main contributions in this paper mainly lie in three as-

^{*}Corresponding Author

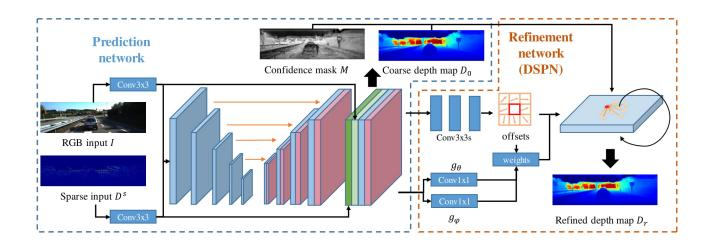


Fig. 2. Overview of our proposed framework. The prediction network takes sparse depth D^s and RGB image I as input, and predicts coarse depth D_0 and confidence map M. The refinement network (DSPN) first predicts offsets, and then updates the coarse depth map D_0 based on the above offsets, using Eq. 3. During the refinement, the propagation conduction depends on the similarity in features generated in prediction network (Eq. 4). Finally, the refined depth map D_r is computed by Eq. 6 when the propagation is finished.

pects: (1) We construct an end-to-end framework to produce dense depth maps from a sparse LiDAR depth and a monocular RGB image.(2) We propose deformable spatial propagation networks (DSPN) to refine depth maps, which is more efficient and flexible than CSPN in depth completion task. (3) The experimental results on the challenging KITTI depth completion benchmark [8] show that our model outperforms the state-of-the-art methods.

2. METHODOLOGY

In this section, we first briefly review the CSPN, and then illustrate the proposed deformable spatial propagation networks (DSPN) and the framework for depth completion.

2.1. Review the CSPN

Given the coarse predicted depth map D_0 , CSPN [13, 14] iteratively generates a new depth map D_t . Without loss of generality, to follow their formulation, we embed depth to a hidden representation $H \in \mathbb{R}^{m \times n \times c}$, and the one step propagation of kernel size k can be formulated as:

$$H_{t+1}(x_i) = \kappa_{x_i}(x_i) \odot H_t(x_i) + \sum_{x_j \in \mathcal{N}_k(x_i)} \kappa_{x_i}(x_j) \odot H_t(x_j)$$
$$\kappa_{x_i}(x_j) = \frac{\hat{\kappa}_{x_i}(x_j)}{\sum_{x_j \in \mathcal{N}} |\hat{\kappa}_{x_i}(x_j)|}, \ \kappa_{x_i}(x_i) = 1 - \sum_{x_j \in \mathcal{N}} \kappa_{x_i}(x_j)$$
(1)

where $\mathcal{N}_k(x_i)$ is the set of neighborhood pixels, $\hat{\kappa}_x \in \mathbb{R}^{k \times k \times c}$ is the output from an affinity network, and \odot denotes the element-wise product. During this propagation

process, pixel x_i receives information from surrounding pixels in neighborhood $\mathcal{N}_k(x_i)$.

In depth completion, CSPN preserves the depth values provided by the depth sensor. Specifically, sparse depth map D^s is also embedded to a hidden representation H^s and a replacement operation is added after each step:

$$H_{t+1}(x) = (1 - m(x))H_{t+1}(x) + m(x)H^s(x)$$
 (2)

where $m(x) = I(D^s(x) > 0)$ is an indicator for the availability of sparse depth D^s .

2.2. Deformable Spatial Propagation Network

In the convolutional spatial propagation network, the propagation on the depth maps occurs in a fixed local context, which may not be the best choice as explained in Sec. 1. To solve this problem, we propose a deformable spatial propagation network (DSPN). In detail, according to Eq. 1, the update formulation of arbitrary pixel is actually decided by the affinity matrix and the pixels in its receptive field, i.e., $\hat{\kappa}_x$ and $\mathcal{N}_k(x)$ in CSPN. To make the receptive field adaptive, we use a offset estimator to produce a offset Δp_n for each pixel $x_n \in \mathcal{N}_k(x)$, where the offset estimator consists of 3 convolutional layers. Thus each pixel will obtain an adaptive receptive field $\tilde{\mathcal{N}}_k(x) = \{x_n + \Delta p_n | x_n \in \mathcal{N}_k(x)\}$. Then, the one step propagation in DSPN could be written as

$$H_{t+1}(x_i) = (1 - \sum_{\widetilde{x}_j \in \widetilde{\mathcal{N}}_k(x_i)} \omega(x_i, \widetilde{x}_j)) \odot H_t(x_i) + \sum_{\widetilde{x}_j \in \widetilde{\mathcal{N}}_k(x_i)} \omega(x_i, \widetilde{x}_j) \odot H_t(\widetilde{x}_j)$$
(3)

where $H_t(\tilde{x}_j)$ is the bilinear interpolation of depth map H_t at position \tilde{x}_j , and $\omega(x_i, \tilde{x}_j)$ measures the affinity between x_i and \tilde{x}_j . Different from CSPN directly generating affinity matrices through a network, we learn the affinity matrices adaptively by measuring the similarity between x_i and \tilde{x}_j in the high-dimension feature space.

Specifically, we take the feature map F output from the last layer of the prediction network to model the similarity between x_i and $\tilde{x}_j \in \tilde{\mathcal{N}}_k(x_i)$. Similar to [16], two learnable matrices are used to embed features, then dot product is adopted to measure the similarity of two pixels x_i and \tilde{x}_j in an embedding space. Formally, the similarity is computed as follow:

$$\omega(x_i, \tilde{x}_j) = \frac{1}{Z(x_i)} exp(\frac{g_{\theta}(F(x_i))^T g_{\phi}(F(\tilde{x}_j))}{\sqrt{d_F}}) \quad (4)$$

where $F(\tilde{x}_j)$ is the bilinear interpolation of feature map F at position \tilde{x}_j . g_{θ} and g_{ϕ} are two different learnable matrices, which makes the propagation asymmetric, and such asymmetric provides more flexibility for propagation. d_F is the dimension of features, denotes as the scaling factor. $Z(x_i) = \sum_{x \in \widetilde{\mathcal{N}}_k(x_i) \cup \{x_i\}} exp(g_{\theta}(F(x_i))^T g_{\phi}(F(x))/\sqrt{d_F})$ is a normalization term.

Moreover, in depth completion task, to mitigate the measurement errors caused by noises in practical LiDAR, we introduce a confidence branch to predict a continuous confidence mask M for sparse depth. During training, we follow [12] to use a function to model the ground-truth of confidence map:

$$M^{*}(x) = m(x) \cdot exp(-\frac{|D^{*}(x) - D^{s}(x)|}{\gamma})$$
 (5)

where γ is a tolerance factor and D^* is the ground-truth of depth map. Thus, the update function Eq. 2 will be transformed into:

$$H_{t+1}(x) = (1 - m(x)M(x))H_{t+1}(x) + m(x)M(x)H^{s}(x)$$
(6)

2.3. Network Architecture

As illustrated in Fig. 2, the whole network contains a prediction network and a refinement network. The prediction network takes sparse depth D^s and corresponding RGB image Ias input, and output coarse depth map D_0 and confidence map M. In detail, we follow an encoder-decoder paradigm to use a ResNet-34 variant as the encoder and cascaded upsample layers as decoder. In encoder, sparse depth and RGB image are convolved separately first, then concatenated and fed into ResNet-34 to extract high-level features. In decoder, each upsample layer contains a bilinear interpolation operation and a convolutional operation. In particular, we add skip connections similar to U-Net [17], i.e., concatenating the features from encoder to decoder. The refinement network is our proposed DSPN introduced in Sec. 2.2, which generates a better depth map D_r via refining the coarse depth map D_0 .

During training, we apply L_2 loss for the coarse depth output from the prediction network $L_D = \frac{1}{n} \sum_x ||D_0(x) - D^*(x)||$. Similarly, we also use L_2 loss to supervise the learning of refinement depth D_r and confidence mask M. Then the total loss can be written as

$$L = \lambda L_D + \alpha L_{D_r} + \beta L_M \tag{7}$$

where λ , α and β are the weights of the three kind of loss function.

3. EXPERIMENTS

3.1. Datasets and Experiment setups

KITTI Depth completion dataset. The KITTI Depth completion benchmark [8] is a large autonomous driving realworld dataset. It contains 93k depth maps with corresponding raw LiDAR scans and RGB images. 86k of them are separated for training, 7k for validation, and 1k for testing.

Metrics. For evaluation, we adopt the same error metrics in KITTI benchmark, including root mean square error (RMSE), mean absolute error (MAE), Root mean squared error of the inverse depth (iRMSE) and Mean absolute error of the inverse depth (iMAE).

Implementation. In our experiments, our model is implemented on PyTorch library and trained for 30 epochs with batch size 16. ADAM optimizer is adopted with the learning rate initialized 1×10^{-4} and decayed by 0.1 every 10 epochs, and the parameter for weight decay is set to 1×10^{-4} .

3.2. Ablation Study

To verify the effectiveness of our proposed DSPN, we conduct extensive ablation studies. In detail, we use the prediction network introduced in Sec. 2.3 as baseline in the experiments. Then different variants of refinement network are adopted for comparison, i.e., replacing DSPN with CSPN in our proposed framework and adjusting the parameter settings of CSPN and DSPN. Apart from that, we also investigate the impact of confidence branch. The comparison results are shown in Tab. 1, where 'Iters' means the numbers of iterations during propagation, and 'Size' means the size of receptive field in propagation. Specifically, we can see that (1) the confidence mask can improve the performance by mitigating the measurement errors; (2) As refinement network, our proposed DSPN performances significantly better than CSPN; (3) Compared with CSPN, our proposed DSPN is not sensitive to the number of iterations and the size of receptive field in propagation. These results validate the effectiveness of confidence map and verify that our proposed DSPN only requires far fewer iterative steps and pixels to achieve better performance.

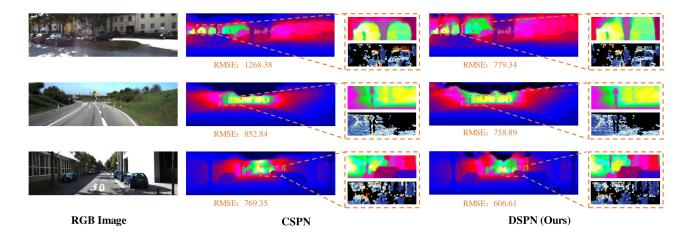


Fig. 3. Quantitative comparison with CSPN [13] on KITTI test set, where the zoom regions of completion results and error maps show that our method achieves better performance and recover better details.

Method	Iters	Size	RMSE	MAE	iRMSE	iMAE	_	Method
baseline*		\	825.11	269.44	2.96	1.36	_	DFuseNet [18]
baseline		\	819.93	257.66	2.91	1.29		CSPN [13]
	3	3×3	816.39	242.61	2.80	1.16	-	HMS-Net [19]
baseline	6	3×3	814.71	238.42	2.97	1.13	-	NConv [0]
+ CSPN	12	3×3	813.59	237.00	2.87	1.11		
	12	5×5	810.41	232.15	2.71	1.08	-	-CNN ^[7]
baseline	3	3×3	805.90	225.05	2.62	1.05	-	Sparse- [20]
	6	3×3	805.35	223.88	2.56	1.03	_	to-Dense ^[20]
+ DSPN	12	3×3	804.97	220.32	2.54	1.01	-	PwP [12]
	12	5×5	805.23	222.17	2.50	1.01		DSPN (Ours)
							_	

Table 1. The performance comparison of different variants on the validation set of KITTI. baseline denotes the proposed prediction network, * means without confidence map.

Table 2. Comparison with the state-of-the-art methods on the test set of KITTI depth completion benchmark. The evaluation is done via KITTI testing server.

RMSE

1206.66

1019.64

937.48

829.98

814.73

777.05

766.74

MAE

429.93

279.46

258.48

233.26

249.95

215.02

220.36

iRMSE

3.62

2.93

2.93

2.60

2.80

2.42

2.47

iMAE

1.79

1.15

1.14

1.03

1.21

1.13

1.03

3.3. Comparison with the State-of-the-Arts (SoTA)

We compare our method with the SoTA methods on the test set of KITTI depth completion benchmark. The comparison results are summarized in Tab. 2, which show that our method achieves SoTA performance on all metrics. Specifically, our method ranks 1st among these mentioned methods according to the RMSE and iMAE metrics. On the other two metrics, PwP [12] is superior to our method, which may be because it introduces surface normal. Futhermore, we conduct quantitative comparison with the CSPN [13] as demonstrated in Fig. 3. The completion results and error maps in zoom regions show that our method recovers more details and reduce the errors, which verifies the superiority of our proposed method.

4. CONCLUSION

In this work, we propose deformable spatial propagation network (DSPN) to refine depth maps, which can learns offsets and affinity matrices adaptively for better performance in propagation. Compared with previous CSPN, our proposed DSPN can achieve better performance with fewer iterations and pixels in depth completion task. Moreover, we mitigate the effect of noises in LiDAR measurements via introducing a branch to predict the confidence of sparse depth. We further propose a framework to predict dense depth map from a sparse LiDAR depth and a monocular RGB image. Extensive experiments verify the effectiveness of our proposed DSPN and demonstrate that our method achieves the state-of-the-art performance in depth completion task.

Acknowledgment

This work was partially supported by the National Key Research and Development Program of China (No. 2017YFB13 02400), the National Natural Science Foundation of China (No. 41571436), and the Hubei Province and Technology Support Program of China (No. 2015BAA027).

5. REFERENCES

- [1] David Ferstl, Christian Reinbacher, Rene Ranftl, Matthias Rüther, and Horst Bischof, "Image guided depth upsampling using anisotropic total generalized variation," in *Proceedings of the IEEE International Conference on Computer Vision*, 2013.
- [2] Zhengqi Li and Noah Snavely, "Megadepth: Learning single-view depth prediction from internet photos," in Proceedings of the IEEE Conference on Computer Vision and Pattern Recognition, 2018.
- [3] Huan Fu, Mingming Gong, Chaohui Wang, Kayhan Batmanghelich, and Dacheng Tao, "Deep ordinal regression network for monocular depth estimation," in *Proceedings of the IEEE Conference on Computer Vision and Pattern Recognition*, 2018.
- [4] X. Pan, T. Zhang, and H. Wang, "A method for handling multi-occlusion in depth estimation of light field," in 2019 IEEE International Conference on Image Processing (ICIP), 2019.
- [5] S. Kumari, R. R. Jha, A. Bhavsar, and A. Nigam, "Autodepth: Single image depth map estimation via residual cnn encoder-decoder and stacked hourglass," in 2019 IEEE International Conference on Image Processing (ICIP), 2019.
- [6] Fangchang Mal and Sertac Karaman, "Sparse-to-dense: Depth prediction from sparse depth samples and a single image," in 2018 IEEE International Conference on Robotics and Automation (ICRA). IEEE, 2018.
- [7] Maximilian Jaritz, Raoul De Charette, Emilie Wirbel, Xavier Perrotton, and Fawzi Nashashibi, "Sparse and dense data with cnns: Depth completion and semantic segmentation," in 2018 International Conference on 3D Vision (3DV). IEEE, 2018.
- [8] Jonas Uhrig, Nick Schneider, Lukas Schneider, Uwe Franke, Thomas Brox, and Andreas Geiger, "Sparsity invariant cnns," in 2017 International Conference on 3D Vision (3DV). IEEE, 2017.
- [9] Abdelrahman Eldesokey, Michael Felsberg, and Fahad Shahbaz Khan, "Confidence propagation through cnns for guided sparse depth regression," *IEEE transactions on pattern analysis and machine intelligence*, 2019.
- [10] Abdelrahman Eldesokey, Michael Felsberg, and Fahad Shahbaz Khan, "Propagating confidences through cnns for sparse data regression," *arXiv preprint arXiv:1805.11913*, 2018.

- [11] Jiaxiong Qiu, Zhaopeng Cui, Yinda Zhang, Xingdi Zhang, Shuaicheng Liu, Bing Zeng, and Marc Pollefeys, "Deeplidar: Deep surface normal guided depth prediction for outdoor scene from sparse lidar data and single color image," in *Proceedings of the IEEE Conference* on Computer Vision and Pattern Recognition, 2019.
- [12] Yan Xu, Xinge Zhu, Jianping Shi, Guofeng Zhang, Hujun Bao, and Hongsheng Li, "Depth completion from sparse lidar data with depth-normal constraints," in *Proceedings of the IEEE International Conference on Computer Vision*, 2019.
- [13] Xinjing Cheng, Peng Wang, and Ruigang Yang, "Depth estimation via affinity learned with convolutional spatial propagation network," in *Proceedings of the European Conference on Computer Vision (ECCV)*, 2018.
- [14] Xinjing Cheng, Peng Wang, and Ruigang Yang, "Learning depth with convolutional spatial propagation network," *IEEE transactions on pattern analysis and machine intelligence*, 2019.
- [15] Jifeng Dai, Haozhi Qi, Yuwen Xiong, Yi Li, Guodong Zhang, Han Hu, and Yichen Wei, "Deformable convolutional networks," in *Proceedings of the IEEE international conference on computer vision*, 2017.
- [16] Ashish Vaswani, Noam Shazeer, Niki Parmar, Jakob Uszkoreit, Llion Jones, Aidan N Gomez, Lukasz Kaiser, and Illia Polosukhin, "Attention is all you need," in Advances in neural information processing systems, 2017.
- [17] Olaf Ronneberger, Philipp Fischer, and Thomas Brox, "U-net: Convolutional networks for biomedical image segmentation," in *International Conference on Medical image computing and computer-assisted intervention.* Springer, 2015.
- [18] Shreyas S Shivakumar, Ty Nguyen, Ian D Miller, Steven W Chen, Vijay Kumar, and Camillo J Taylor, "Dfusenet: Deep fusion of rgb and sparse depth information for image guided dense depth completion," in 2019 IEEE Intelligent Transportation Systems Conference (ITSC). IEEE, 2019.
- [19] Zixuan Huang, Junming Fan, Shenggan Cheng, Shuai Yi, Xiaogang Wang, and Hongsheng Li, "Hms-net: Hierarchical multi-scale sparsity-invariant network for sparse depth completion," *IEEE Transactions on Image Processing*, 2019.
- [20] Fangchang Ma, Guilherme Venturelli Cavalheiro, and Sertac Karaman, "Self-supervised sparse-to-dense: Self-supervised depth completion from lidar and monocular camera," in 2019 International Conference on Robotics and Automation (ICRA). IEEE, 2019.