SwarmLab: a MATLAB Drone Swarm Simulator

Enrica Soria, *Student Member, IEEE*, Fabrizio Schiano, *Member, IEEE*, and Dario Floreano, *Senior Member, IEEE*,

Abstract-Among the available solutions for drone swarm simulations, we identified a gap in simulation frameworks that allow easy algorithms prototyping, tuning, debugging and performance analysis, and do not require the user to interface with multiple programming languages. We present SwarmLab, a software entirely written in MATLAB, that aims at the creation of standardized processes and metrics to quantify the performance and robustness of swarm algorithms, and in particular, it focuses on drones. We showcase the functionalities of SwarmLab by comparing two state-of-the-art algorithms for the navigation of aerial swarms in cluttered environments, Olfati-Saber's and Vasarhelvi's. We analyze the variability of the inter-agent distances and agents' speeds during flight. We also study some of the performance metrics presented, i.e. order, inter and extra-agent safety, union, and connectivity. While Olfati-Saber's approach results in a faster crossing of the obstacle field, Vasarhelyi's approach allows the agents to fly smoother trajectories, without oscillations. We believe that SwarmLab is relevant for both the biological and robotics research communities, and for education, since it allows fast algorithm development, the automatic collection of simulated data, the systematic analysis of swarming behaviors performance metrics inherited from the state of the art.

Index Terms: Swarms, Agent-Based Systems, Simulation and Animation, Aerial Systems: Applications

SUPPLEMENTARY MATERIAL

Supplementary video: https://youtu.be/xMXA9OWSxe8. SwarmLab is available on Github: https://github.com/lisepfl/swarmlab.

I. INTRODUCTION

Drone applications have exploded in the last decade and, recently, the availability of inexpensive hardware has awoken the interest for aerial swarms where several flying robots collaborate to achieve a collective task [1], [2]. Benefits of multi-drone systems are envisioned for a wide range of missions including search and rescue [3], long-term monitoring [4], sensor data collection [5], indoor navigation [6], environment exploration [7], and cooperative grasping and transportation [8]. In the entertainment industry, the latest challenge is the coordination of fleets of hundreds of drones that light up the night sky with aerial shows, as Intel¹ and Ehang² have displayed.

However, the first step towards the deployment of such complex systems in real-world scenarios is simulation [9].

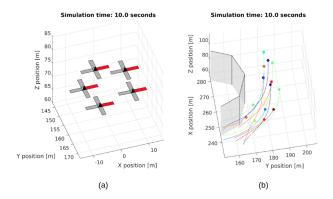


Fig. 1. **3D swarm visualizations in SwarmLab.** In (a), 5 quadcopter drones coordinate in collective flight, while, in (b), a swarm of 15 drones simulated with point-mass dynamics executes a collision avoidance maneuver around an obstacle. Both snapshots are captured at 10s of simulation.

The development of algorithms and applications for autonomous aerial vehicles requires the availability of a suitable simulation framework for rapid prototyping and simulation in reproducible scenarios. This is desirable in all robotics fields, but it is especially relevant for collective systems such as drone swarms, where errors can propagate through the individuals and lead to catastrophic results [10]. Although multiple open-source frameworks exist for simulating aerial robots [11]–[14], the majority are focused on the realism of a single robot and cannot manage a large number of drones in real-time. On the other side, simulators that support multiple robots do not implement the nonlinear robot's dynamics or they require the interaction with several programming languages. Besides, there is no framework that provides readyto-use control algorithms, debugging tools and performance analysis functionalities for aerial swarms. The potential user has to develop their own tools compatible with the chosen framework, which are not standard and prone to error.

In this work, we propose SwarmLab a simulator for single drones and drone swarms. Its main goal is to propose an alternative to existing robotic simulation solutions, that is explicitly centered on drone swarms (see Fig. 1). We used MATLAB, a scripting programming platform that allows us to implement and debug algorithms rapidly, use a large database of built-in functionalities, and create plots and videos with minimum effort³. SwarmLab allows both the accurate simulation of one drone and the efficient simulation of swarming behaviors with hundreds of agents. Concerning swarming, which is our focus, we provide support for fast in-

The authors are with the Laboratory of Intelligent Systems (LIS), École Polytechnique Fédérale de Lausanne (EPFL), 1015 Lausanne, Switzerland. Corresponding author: enrica.soria@epfl.ch

¹https://intel.com/content/www/us/en/technology-innovation/aerial-technology-light-show.html

²https://ehang.com/formation

³https://mathworks.com/products/matlab.html

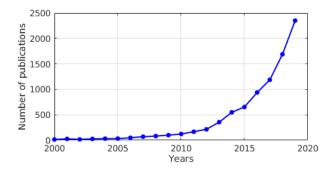


Fig. 2. *Aerial swarms* publications. Number of publications containing the words 'aerial swarms' between the years 2000 and 2019. Source: http://apps.webofknowledge.com.

stantiation of drone swarms, and the creation of environments with obstacles. We also include control algorithms from the state of the art, extensive plotting and debugging tools, 3D visualization functionalities, and performance analysis tools. These features make our software relevant for the booming biological and robotics research communities in the field of aerial swarms (see Fig. 2), and for education.

The rest of the paper is organized as follows. Section II describes available alternatives for robotic and, more specifically, drone simulations, while highlighting the gap that we aim to fill with SwarmLab. Section III discusses the architecture of the software and guides potential users through its main functionalities. Finally, Section IV shows how SwarmLab can be used for a comparative analysis of two swarm algorithms and analyzes the computational time required for different simulation configurations.

II. RELATED WORK

Currently, many robotic simulators are available on the market. A subset of them allows drone simulations, but, based on our knowledge, none of these simulators proposes a solution tailored explicitly to aerial swarms, with the inconveniences stated in Sec I. A complete survey of the state of the art in robotic simulation is beyond the scope of this paper (see [15]–[17] for an overview). Instead, we aim to highlight the main features they offer and point out the needs that led to the development of SwarmLab.

Among the most well-known open-source 3D simulators for robots, we find Gazebo, V-REP, ARGoS, WeBots, and, more recently, AirSim. Gazebo can simulate the physics and dynamics of any mechanical structure modeled with joints, and it offers a large library of ready-to-use models, drones included [11], [18]. Gazebo also allows integration with flight controller stacks for Software-In-The-Loop (SITL) drone simulation [19]. Alternatively, RotorS is an extension to Gazebo designed for multirotors that includes example controllers, besides additional models and simulated sensors [20], [21]. Users can code their functionalities in C++ and through ROS. Released open-source only recently, WeBots uses the same physics engine, but provides APIs for a large number of programming languages and includes drone models [12]. The V-REP simulator, now continued

under the name of CoppeliaSim, offers features for easier editing of robots and other models [13]. Development can be performed by means of the built-in Lua interpreter or by using a C or Python API. More oriented to swarm robotics, ARGoS represents a lightweight alternative that offers a good tradeoff between scalability and extensibility [22]. It allows the user to simulate a larger number of robots at the expense of physical realism. Robots can be programmed either through Lua scripts or in C++. Specifically dedicated to drones and cars, AirSim is a more recent simulator built on Unreal Engine [14]. As Gazebo, it allows SITL integration of flight controllers such as PX4. Multi-agent simulations are easy to set up, and custom functionalities can be coded thanks to C++ and Python APIs.

All the simulators above are based on powerful 3D rendering engines, and they are mainly coded in C++. As a consequence, they provide graphical realism. However, they often require familiarity with more than one software. Also, they necessitate the addition of custom features for simulating an aerial swarm, which makes these simulators unsuitable for quick tests. V-REP and WeBots include drone models natively, but drone swarm control and navigation algorithms must be designed, coded, and tuned by the user.

The simulators mentioned above are general-purpose robotic simulators. Instead, specific to drone simulation, we find the work by Beard et al. [23]. They describe fixedwing drone systems with a waterfall architecture, where highlevel blocks steer the drone to a goal destination, and lower-level blocks simulate physics and sensors. Driven by educational purposes, the authors released open-source templates in MATLAB and Simulink⁴. However, this work does not include quadcopter dynamics and swarming functionalities. However, it constitutes the foundation of SwarmLab.

Up to our knowledge, the only publicly available simulator geared towards aerial swarms is robotsim, written in C⁵ [24]. Although this work goes in the direction of SwarmLab, no drone dynamics are implemented and architectural modularity is missing. Moreover, none of the simulators mentioned in this section provide functionalities for plotting, analysis, and performance assessment of the collective motion, which represents a limitation that we intend to overcome.

III. SOFTWARE ARCHITECTURE

SwarmLab is written in MATLAB for several reasons. Firstly, this is a scripting language that operates at a high level of abstraction and therefore does not require extensive programming experience. Secondly, this framework provides several built-in toolboxes for design, control, analysis, and visualization of the studied systems, that reduce even further the programming effort and make it widely popular among the scientific community for education and research applications. SwarmLab follows the Object Oriented Programming (OOP) paradigm and is made of the following components:

• parameter scripts for the single drone, swarm, and environment definitions;

⁴https://github.com/randybeard/mavsim_template_files

⁵https://github.com/csviragh/robotsim

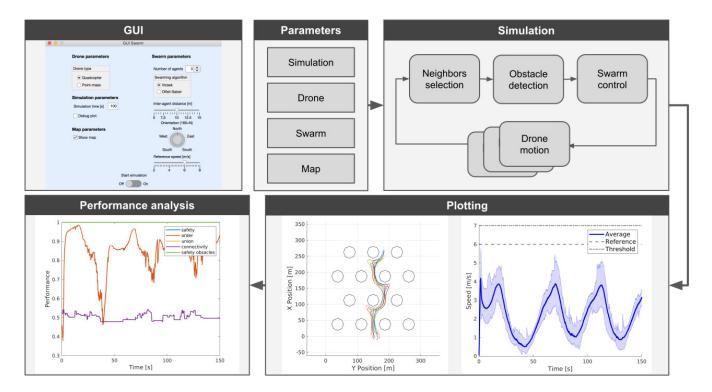


Fig. 3. **SwarmLab simulation workflow**. From the top left, in clockwise order: (1) in the GUI, the user sets the parameters related to the simulation, drone typology, swarm algorithm and environment. Alternatively, parameters can be set in specific MATLAB scripts. Then, he launches the simulation; (2) the main simulation loop computes control commands for the drones, based on the information of the map and neighboring drones; (3) both real-time and post-simulation plotting help the user with the analysis and debugging of the swarming behavior; (4) the user can inspect the swarm performance metrics.

- the *Drone* and *Swarm* classes;
- graphical classes that allow run-time and offline 3D visualization of the *Drone/Swarm*, their state variables and performance;
- example scripts and a README file that guide the user through the main functionalities of the simulator.

In this work, we call a swarm a set of N agents labeled by $i \in \{1, ..., N\}$. The position and velocity of the i-th agent in the inertial frame are denoted by \mathbf{p}_i and $\mathbf{v}_i \in \mathbb{R}^3$, respectively. To keep our notation concise we let d_{ij} $\|\mathbf{p}_i - \mathbf{p}_i\|$ represent the distance between two agents i and j, where $\|\cdot\|$ denotes the Euclidean norm. We model the swarm with a directed sensing graph $\mathcal{G} = (\mathcal{V}, \mathcal{E})$, where the vertex set $\mathcal{V} = \{1 \dots N\}$ represents the agents, and the edge set $\mathcal{E} \subseteq \mathcal{V} \times \mathcal{V}$ contains the pairs of agents $(i, j) \in \mathcal{E}$ for which agent i can sense agent j. We denote as $\mathcal{N}_i = \{j \in$ $\mathcal{V}|(i,j) \in \mathcal{E}\} \subset \mathcal{V}$ the set of neighbors of an agent i in \mathcal{G} . Another concept we borrow from algebraic graph theory is the algebraic connectivity that can be measured through the so-called *connectivity eigenvalue*. This is the second smallest eigenvalue of the Laplacian matrix [25] associated with the undirected graph \mathcal{G}' obtained from \mathcal{G} and it is usually denoted by λ_2 . The agents are drones, and we will mainly consider quadcopters. Also, we consider a set of M obstacles labeled by $m \in \{1, \dots, M\}$ that populate the environment.

A. Drone

The *Drone* class represents the building block for simulating a swarm. This class supports the definition of quadcopters or fixed-wing drones. A *Drone* instance is defined by:

- parameters related to the chosen platform (e.g., mass, aerodynamic and control parameters),
- current state vector: $(p_n, p_e, p_d, u, v, w, \phi, \theta, \psi, p, q, r) \in \mathbb{R}^{12}$. This vector is respectively composed by the north, east and down position coordinates in the inertial frame, the linear velocity measured along the x, y, z axes of the body frame, three Euler angles describing the drone orientation, i.e. roll, pitch, and yaw, and the angular velocities measured in the body frame,
- path planning variables, including a list of waypoints,
- graphic variables for the visualization of the drone and the plotting of the state variables.

The methods provided by this class allow the creation of new instances, the computation of the kinematics and dynamics based on the physical parameters, and the control of the drone thanks to one of the two autopilots tailored for either quadcopters or fixed-wing drones. Moreover, for the simulation of a single-drone mission, high-level functionalities for path navigation are provided, following the same structure of [23].

B. Swarm

The *Swarm* class contains the necessary properties and methods to instance, initialize and manage *Swarm* objects. These objects are made of an ensemble of dynamic agents of type *Drone*. Their fundamental properties are:

- drones: a vector of Drone objects,
- *nb_agents*: the number of agents included in the swarm,
- algorithm: the selected algorithm for swarm navigation.

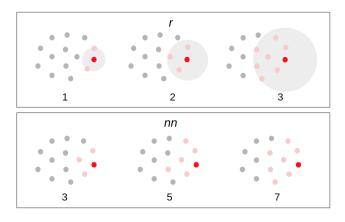


Fig. 4. **Neighbor selection**. Illustration of different neighborhoods for varying values of the euclidean (first row) and topological distance (second row). The focal agent i, i.e. the agent taken into account, is highlighted in red, while its neighbors $j \in \mathcal{N}_i$ are in light red. On top, the shaded areas indicate the influence area of the focal agent.

The workflow of a swarm simulation is summarized in Fig. 3. The user can start a simulation either by running an example script or by interacting with a Graphical User Interface (GUI) that accounts for real-time changes of the swarm parameters. When the simulation starts, a number of *Drone* instances are created and added to the *Swarm*. Also, the user can decide to instance a swarm viewer to visualize the evolution of the swarm state during the simulation time. The main simulation loop computes at every iteration the control commands for every drone of the swarm and updates their states. Control commands for a given drone i only depend on its neighbors \mathcal{N}_i . Depending on the user's choice, the Swarm class uses a different swarm algorithm to compute commands for every drone. Alternatively, the user can implement and test their own control algorithm, by following the available examples.

C. Swarm algorithms

In SwarmLab, we implemented and adapted two wellknown algorithms from the literature. The first is authored by Olfati-Saber, who proposes a formal theoretical framework for the design and analysis of swarm algorithms based on potential fields and graph theory [26]. It is based on the construction of a collective potential that penalizes the deviation of the agents from a lattice shape. In addition, a consensus term makes the agents agree on their speed and velocity direction. At the equilibrium, in the absence of obstacles, the agents occupy positions at a constant distance from their neighbors and translate with constant velocity. The second algorithm we implemented is an adaptation of the recent Vasarhelyi's algorithm, defined by the following rules: repulsion to avoid inter-agent collisions, velocity alignment to steer the agents to an average direction, and self-propulsion to match a preferred speed value [24]. In addition, the algorithm includes friction forces that reduce oscillations and ease the implementation on real robots. Finally, both algorithms propose an obstacle avoidance behavior to deal with convex obstacles. In several engineering applications (e.g., mapping, area coverage, search and rescue), we require

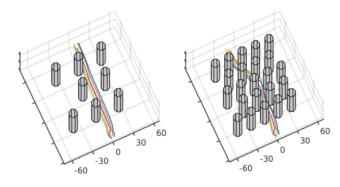


Fig. 5. Maps with varying obstacle density. Cylindrical obstacles are distributed on the map to reproduce a forest-like environment. The obstacle density increases from left to right. Thanks to the obstacle avoidance behavior, the swarm agents are able to avoid collisions with the environment.

the swarm to fly in a specific direction. To this aim, we allow the selection between the consensus on velocity in Olfati-Saber's algorithm, or the velocity alignment in Vasarhelyi's algorithm and a so-called *migration* term that penalizes deviations from a given velocity.

Neighbors selection can be operated according to different metrics. In the literature, two widely adopted ones are the euclidean and the topological distances [27], [28]. The euclidean distance defines \mathcal{N}_i as the set of agents $j \neq i$ within a constant radius of influence r from agent i. The cardinality of this set depends on the density of the swarm. Instead, the topological distance defines \mathcal{N}_i as the number nn of nearest agents to i, as illustrated in Fig. 4. In the latter case, the cardinality does not depend on the density. In our software, both distances are implemented, and they can be set before starting the simulation.

For the navigation in cluttered environments, we provide a *map* that generates cylindrical obstacles with parametric size and density (see Fig. 5). In both Olfati-Saber's and Vasarhelyi's algorithms, the obstacle avoidance behavior is modeled via virtual agents. These are additional agents to which we assign a position and velocity that depend on the obstacles configuration, and they act on drones as if they were normal agents.

SwarmLab offers two modalities for swarm simulation: the high-fidelity mode simulates quadcopter drones, where realistic dynamics and control are implemented, while the second approximates the drone dynamics with the dynamics of a point mass, whose state is defined by inertial position and velocity. This is meant to trade-off simulation fidelity and computational efficiency (see Sec. V for more details).

D. Graphical User Interfaces (GUIs)

For introducing the user to the simulator functionalities we provide two GUIs: one for selecting the parameters related to single drones simulations and one for aerial swarms simulations. The latter is split into sections that allow the user to select the drone dynamics, either quadcopter or pointmass, the main swarm parameters such as the number of drones, the preferred value of the inter-agent distance, the speed and orientation of the swarm motion, and simulation

parameters such as the simulation time duration, the presence of debugging plots and the creation of a map with obstacles.

E. Plotting tools

One of the most critical parts of programming is verifying the validity of the code and algorithms. To this aim, a user needs tools to analyze the state of the system and find the origin of potential faults. SwarmLab allows the tracking of: (i) inter-agent distance and distance to obstacles, in order to detect collisions, (ii) swarm speed, useful for instance to monitor slow-down effects in front of obstacles, (iii) acceleration, to observe its variability and, hence, the efficiency of the algorithm. State plotting is possible both during the simulation, *run-time*, and at the end, *offline*. Runtime is useful for debugging, while offline is practical when the user does not want to slow down the simulation with the addition of graphic features.

F. Performance analysis

The presence of obstacles in the environment can threaten the ability of the agents to remain cohesive during their mission and prevent them from flying smoothly in the migration direction. In these situations, the swarm may split into multiple subgroups with no influence on one another, and collisions may occur. To evaluate the collective navigation performance during flight, we use five metrics adopted in previous work [29]. These metrics were inspired by robotic and biological studies of aerial swarms:

• the *order* metric, Φ_0 : it captures the correlation of the agents' movements and gives an indication about how ordered the flock is. We express it by

$$\Phi_{\text{o}} = \frac{1}{N(N-1)} \sum_{i,j \neq i} \frac{\boldsymbol{v}_i \cdot \boldsymbol{v}_j}{\|\boldsymbol{v}_i\| \|\boldsymbol{v}_j\|}.$$

• The safety metrics, $\Phi_{\rm s,ag}$ and $\Phi_{\rm s,obs}$: they respectively measure the risk of collisions among the swarm agents or between agents and obstacles. We denote with $r_{\rm ag}$ the collision radius of an agent. Instead, r_{obs} denotes the obstacle radius. The number of inter-agent collisions is $n_{\rm ag} = |\{(i,j) \ s.t. \ j \neq i \ \land d_{ij} < 2r_{\rm ag}\}|$, while the number of collisions with obstacles is $n_{\rm obs} = |\{(i,m) \ \land d_{im} < r_{ag} + r_{\rm obs}\}|$. Therefore, the inter-agent safety and the safety with obstacles can be expressed as

$$\Phi_{\rm s,ag} = 1 - \frac{n_{ag}}{N(N-1)} \quad , \quad \Phi_{\rm s,obs} = 1 - \frac{n_{obs}}{N}. \label{eq:phispersion}$$

The union metric, Φ_u: it counts the number of independent subgroups that originates during the simulation.
We define n_c as the number of connected components of the undirected graph that corresponds to the flock topology, then it holds

$$\Phi_{\rm u} = 1 - \frac{n_c - 1}{N - 1}.$$

• The *connectivity* metric, Φ_c : it is defined from the algebraic connectivity of the sensing graph that underlines the considered swarm configuration as

$$\Phi_{\rm c} = \frac{\lambda_2}{N}$$

where λ_2 is defined above. Notice that $\Phi_c \neq 0$ only when $\Phi_u = 1$. In this sense, the connectivity metric is complementary to the union metric.

IV. COMPARISON OF SWARM ALGORITHMS AND COMPUTATIONAL TIME ANALYSIS

In this section, we present the results of the comparison of two swarm algorithms enabled by SwarmLab. Moreover, we present an analysis of the computational time of the simulator in different modes.

To compare swarm algorithms, we present a use case where 25 agents fly in a cluttered environment. We select point-mass dynamics, and we perform the neighbor selection with nn = 10 and r = 150. The agents' initial positions are randomly selected in a cubic volume, and the swarm is let navigate over 100s in the direction of increasing values of the x position. Both swarm algorithms described in Sec. III-B are tested and the graphical outputs are reported in Fig. 6. We notice that Olfati-Saber's algorithm prioritizes the tracking of the speed reference value (see Fig. 6c), while Vasarhelyi's one allows the agent to slow down in front of obstacles to better match the reference inter-agent distance (see Fig. 6b). The minimum distance threshold in Fig. 6b is never crossed with both algorithms, which means that no inter-agent collisions occur. By examining the trajectories, in Fig. 6a and Fig. 6e, we see that the obstacle avoidance behavior of the second algorithm allows a smoother interaction of the agents with obstacles and reduces their oscillations, while in the first case, both in the trajectories and speed we observe prominent oscillations. Concerning the order Φ_0 , better performance is obtained with Vasarhelyi's algorithm (see Fig. 6d). Indeed, oscillations around obstacles prevent ordered flight in the case of Olfati-Saber's swarming. On the contrary, at the end of the simulation, Olfati-Saber's swarm order is higher. Indeed, once that the agents quit the obstacle field, in the free space, their velocity converges to the migration one. Contrarily, while the agents fly among obstacles, connectivity Φ_c is slightly better in Olfati-Saber's case, and vice versa in the free space. Being connectivity related to the speed of the information flow among the agents, good values are preferred in scenarios where information-sharing among the agents is crucial (e.g., cooperative localization).

To evaluate the computational time, we run the two swarm algorithms with 2, 4, 8, 16, 32, and 64 agents without any graphical output. The simulation time is arbitrarily set to 20 seconds. The hardware used is a DELL Precision Tower with a 3.6 GHz Intel Core i7-7700 processor and 16 GB 2400 MHz RAM. The results are reported in Fig. 7, where the computational time is expressed in terms of *real-time factor*. A *real-time factor* equal to one means that the computational time required by the computer to run the simulation is equal to the simulation time. Instead, a value equal to two indicates that the computational time is twice the simulation time. The trend we notice is the same for both swarm algorithms and both drone typologies. As expected, when modelling the drones as point-masses the real-time factor is significantly lower, being close to 0.5 for the Vasarhelyi's

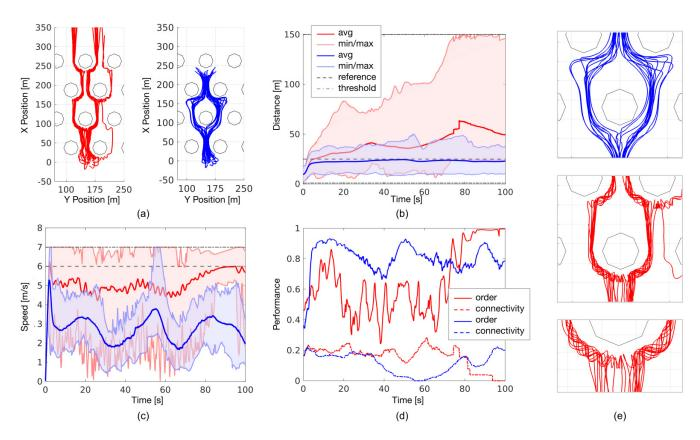


Fig. 6. Comparison of two swarm algorithms. Olfati-Saber's plots are in red, while Vasarhelyi's plots are in blue. The simulation time is 100s for both algorithms. In (a) we observe the top view of the trajectories of 25 agents, flying in an obstacle field from lower to higher values of the x position. In (b) and (c) inter-agent distances and speeds are compared, in terms of average, minimum, and maximum values. The reference values are in dashed lines, while the collision threshold, the radius of influence r, and the maximum speed are in dashdotted lines. Two of the presented performance metrics are compared in (d), the order (Φ_0) and the connectivity (Φ_c) . Finally, (e) shows the zoom in of the trajectories of the agents around obstacles, from above.

algorithm and 64 agents and close to 0.9 for the Olfati-Saber's algorithm and the same amount of agents. Instead, when a full nonlinear quadcopter dynamics is used [30], the real-time factor increases up to 4.6 for the Vasarhelyi's algorithm and 5.2 for the Olfati-Saber's one.

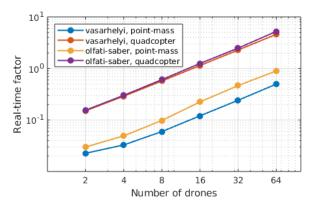


Fig. 7. **Real-time factor for varying sizes of the swarm**. The number of drones goes from 2 to 64. Two swarm algorithms (Vasarhelyi's and Olfati-Saber's) and two dynamics (quadcopter and point-mass) are compared.

V. CONCLUSIONS AND FUTURE WORK

In this paper, we presented a versatile and scalable drone swarm simulator that integrates built-in functionalities for collective navigation, debugging of the algorithms, and performance analysis. We believe that this framework can serve as a development tool and a comparative platform for the growing research community in aerial swarms, and for education. Up to the authors knowledge, SwarmLab is the first self-contained simulator geared towards aerial swarms. With reduced coding effort, the user can change parameters, edit their code, run and test it in a single scripted programming language, MATLAB. Regarding future work, we will add more swarm algorithms to extensively study the difference between them and highlight their advantages and disadvantages systematically. In particular, the implementation of solutions for fixed-wing drones and heterogeneous swarms can be envisaged as next future work, given the flexibility of the current software that can support both platforms. Moreover, noise modeling and delays should be considered to narrow the gap between simulation and reality. Finally, another challenge for future works is the integration of automatic parameter tuning for the swarm algorithms as done in [24]. This will allow to optimize the swarming behavior for a given environment or task with respect to the implemented performance metrics.

ACKNOWLEDGMENTS

We thank Andrea Giordano, Victor Delafontaine, Fabian Schilling, and Anthony De Bortoli for their valuable contribution. This work was supported by the Swiss National Science Foundation with grant number 200020_188457 and the European project RoboCom++.

REFERENCES

- D. Floreano and R. J. Wood, "Science, technology and the future of small autonomous drones," *Nature*, vol. 521, no. 7553, pp. 460–466, 2015.
- [2] F. Schilling, J. Lecoeur, F. Schiano, and D. Floreano, "Learning vision-based flight in drone swarms by imitation," *IEEE Robotics and Automation Letters*, vol. 4, no. 4, pp. 4523–4530, 2019.
- [3] M. Bernard, K. Kondak, I. Maza, and A. Ollero, "Autonomous transportation and deployment with aerial robots for search and rescue missions," *Journal of Field Robotics*, vol. 28, no. 6, pp. 914–931, 2011.
- [4] J. Zhang, J. Hu, J. Lian, Z. Fan, X. Ouyang, and W. Ye, "Seeing the forest from drones: Testing the potential of lightweight drones as a tool for long-term forest monitoring," *Biol. Conserv.*, vol. 198, pp. 60–69, 2016.
- [5] A. T. Erman, L. van Hoesel, P. Havinga, and J. Wu, "Enabling mobility in heterogeneous wireless sensor networks cooperating with uavs for mission-critical management," *IEEE Trans. Wireless Commun.*, vol. 15, no. 6, pp. 38–46, 2008.
- [6] T. Stirling, J. Roberts, J.-C. Zufferey, and D. Floreano, "Indoor navigation with a swarm of flying robots," in 2012 IEEE International Conference on Robotics and Automation. IEEE, 2012, pp. 4641–4647.
- [7] K. N. McGuire, C. D. Wagter, K. Tuyls, H. J. Kappen, and G. C. H. E. de Croon, "Minimal navigation solution for a swarm of tiny flying robots to explore an unknown environment," *Science Robotics*, vol. 4, no. 35, p. eaaw9710, 2019.
- [8] D. Mellinger, M. Shomin, N. Michael, and V. Kumar, "Cooperative grasping and transport using multiple quadrotors," in *Distributed* autonomous robotic systems, 2013, pp. 545–558.
- [9] P. S. Andrews, S. Stepney, and J. Timmis, "Simulation as a scientific instrument," in *Proceedings of the 2012 workshop on complex systems* modelling and simulation, Orleans, France, 2012.
- [10] B. Huang, C. Yu, and B. D. O. Anderson, "Understanding Error Propagation in Multihop Sensor Network Localization," *IEEE Transactions on Industrial Electronics*, vol. 60, no. 12, pp. 5811–5819, 2013.
- [11] J. Meyer, A. Sendobry, S. Kohlbrecher, U. Klingauf, and O. von Stryk, "Comprehensive simulation of quadrotor uavs using ros and gazebo," in 3rd Int. Conf. on Simulation, Modeling and Programming for Autonomous Robots (SIMPAR), 2012.
- [12] O. Michel, "Cyberbotics Itd. webotsTM: professional mobile robot simulation," *International Journal of Advanced Robotic Systems*, vol. 1, no. 1, 2004.
- [13] E. Rohmer, S. P. N. Singh, and M. Freese, "V-REP: A versatile and scalable robot simulation framework," in 2013 IEEE/RSJ International Conference on Intelligent Robots and Systems, 2013, pp. 1321–1326.
- [14] S. Shah, D. Dey, C. Lovett, and A. Kapoor, "AirSim: High-Fidelity Visual and Physical Simulation for Autonomous Vehicles," in *Field and Service Robotics*. Springer International Publishing, 2018, pp. 621–635.
- [15] L. Pitonakova, M. Giuliani, A. Pipe, and A. Winfield, Feature and Performance Comparison of the V-REP, Gazebo and ARGoS Robot Simulators. Springer International Publishing, 2018.
- [16] A. Staranowicz and G. L. Mariottini, "A survey and comparison of commercial and open-source robotic simulator software," in *Proceedings of the 4th International Conference on PErvasive Technologies Related to Assistive Environments*, 2011.
- [17] M. S. P. de Melo, J. G. da Silva Neto, P. J. L. da Silva, J. M. X. N. Teixeira, and V. Teichrieb, "Analysis and comparison of robotics 3d simulators," in 2019 21st Symposium on Virtual and Augmented Reality (SVR). IEEE, 2019, pp. 242–251.
- [18] N. Koenig and A. Howard, "Design and use paradigms for gazebo, an open-source multi-robot simulator," in 2004 IEEE/RSJ International Conference on Intelligent Robots and Systems (IROS) (IEEE Cat. No.04CH37566), vol. 3. IEEE, 2004, pp. 2149–2154.
- [19] L. Meier, D. Honegger, and M. Pollefeys, "PX4: A node-based multithreaded open source robotics framework for deeply embedded platforms," in 2015 IEEE International Conference on Robotics and Automation (ICRA). IEEE, 2015, pp. 6235–6240.
- [20] F. Furrer, M. Burri, M. Achtelik, and R. Siegwart, Robot Operating System (ROS): The Complete Reference (Volume 1). Cham: Springer International Publishing, 2016, ch. RotorS—A Modular Gazebo MAV Simulator Framework, pp. 595–625.
- [21] C. McCord, J. P. Queralta, T. N. Gia, and T. Westerlund, "Distributed progressive formation control for multi-agent systems: 2d and 3d deployment of uavs in ros/gazebo with rotors," in 2019 European Conference on Mobile Robots (ECMR). IEEE, 2019.

- [22] C. Pinciroli, V. Trianni, R. O'Grady, G. Pini, A. Brutschy, M. Brambilla, N. Mathews, E. Ferrante, G. Di Caro, F. Ducatelle, M. Birattari, L. M. Gambardella, and M. Dorigo, "ARGoS: A modular, parallel, multi-engine simulator for multi-robot systems," *Swarm Intelligence*, vol. 6, no. 4, pp. 271–295, 2012.
- [23] R. W. Beard and T. W. McLain, Small Unmanned Aircraft: Theory and Practice. Princeton University Press, 2013, oCLC: ocn724663112.
- [24] G. Vásárhelyi, C. Virágh, G. Somorjai, T. Nepusz, A. E. Eiben, and T. Vicsek, "Optimized flocking of autonomous drones in confined environments," *Science Robotics*, vol. 3, no. 20, 2018.
- [25] M. Fiedler, "Laplacian of graphs and algebraic connectivity," *Banach Center Publications*, vol. 25, no. 1, pp. 57–70, 1989.
- [26] R. Olfati-Saber, "Flocking for Multi-Agent Dynamic Systems: Algorithms and Theory," *IEEE Transactions on Automatic Control*, vol. 51, no. 3, pp. 401–420, 2006.
- [27] A. Strandburg-Peshkin, C. R. Twomey, N. W. F. Bode, A. B. Kao, Y. Katz, C. C. Ioannou, S. B. Rosenthal, C. J. Torney, H. S. Wu, S. A. Levin, and I. D. Couzin, "Visual sensory networks and effective information transfer in animal groups," *Current Biology*, vol. 23, no. 17, pp. R709–R711, 2013, 00144.
- [28] M. Ballerini, N. Cabibbo, R. Candelier, A. Cavagna, E. Cisbani, I. Giardina, V. Lecomte, A. Orlandi, G. Parisi, A. Procaccini, M. Viale, and V. Zdravkovic, "Interaction ruling animal collective behavior depends on topological rather than metric distance: Evidence from a field study," *Proceedings of the National Academy of Sciences*, vol. 105, no. 4, pp. 1232–1237, 2008.
- [29] E. Soria, D. Floreano, and F. Schiano, "The influence of limited visual sensing on the Reynolds flocking algorithm," *IEEE Third International Conference on Robotic Computing (IRC)*, 2019.
- [30] S. Bouabdallah and R. Siegwart, "Full control of a quadrotor," in 2007 IEEE/RSJ International Conference on Intelligent Robots and Systems. Ieee, 2007, pp. 153–158.