WEAKLY SUPERVISED SEMANTIC SEGMENTATION OF SATELLITE IMAGES FOR LAND COVER MAPPING – CHALLENGES AND OPPORTUNITIES

M. Schmitt¹, J. Prexl¹, P. Ebel¹, L. Liebel², X.X. Zhu^{1,3}

¹ Signal Processing in Earth Observation, Technical University of Munich, Munich, Germany - (m.schmitt,jonathan.prexl)@tum.de ² Chair of Remote Sensing Technology, Technical University of Munich, Munich, Germany - lukas.liebel@tum.de

³ Remote Sensing Technology Institute, German Aerospace Center (DLR), Oberpfaffenhofen, Germany - xiaoxiang.zhu@dlr.de

KEY WORDS: Land Cover Mapping, Deep Learning, Machine Learning, Data Fusion

ABSTRACT:

Fully automatic large-scale land cover mapping belongs to the core challenges addressed by the remote sensing community. Usually, the basis of this task is formed by (supervised) machine learning models. However, in spite of recent growth in the availability of satellite observations, accurate training data remains comparably scarce. On the other hand, numerous global land cover products exist and can be accessed often free-of-charge. Unfortunately, these maps are typically of a much lower resolution than modern day satellite imagery. Besides, they always come with a significant amount of noise, as they cannot be considered ground truth, but are products of previous (semi-)automatic prediction tasks. Therefore, this paper seeks to make a case for the application of weakly supervised learning strategies to get the most out of available data sources and achieve progress in high-resolution large-scale land cover mapping. Challenges and opportunities are discussed based on the SEN12MS dataset, for which also some baseline results are shown. These baselines indicate that there is still a lot of potential for dedicated approaches designed to deal with remote sensing-specific forms of weak supervision.

1. INTRODUCTION

The problem of automatic land cover mapping from remote sensing imagery is traditionally cast as a (supervised) machine learning task, especially when applied to large study areas (Cihlar, 2000). However, while the amount of available satellite data keeps on growing, training labels remain rare, because of the difficulty to create reliable land cover annotations that can be referred to as "ground truth". On the other hand, manifold large-scale land cover datasets already exist, all of which are the result of (semi-)automated processes themselves. This introduces *weakly supervised learning* as a promising strategy to train well-generalizing models on available data – even if the labels come with a significant error bar or at comparably low resolutions.

In this paper, we discuss the problem of weakly supervised learning of models for land cover prediction from satellite data. For this purpose, we focus on the freely available global imagery provided by the Sentinel-1 and Sentinel-2 missions of the European Copernicus program (Torres et al., 2012, Drusch et al., 2012) and a simplified version of the land cover classification scheme of the International Geosphere-Biosphere Programme (IGBP) (Loveland, Belward, 1997), which is reflected by the *SEN12MS* dataset (Schmitt et al., 2019) and the 2020 IEEE-GRSS Data Fusion Contest (DFC2020) (Yokoya et al., 2020). Besides a description of the challenge and how *SEN12MS* and *DFC2020* are addressing it, baseline results using off-the-shelf deep learning models are provided to highlight the importance of dedicated research.

2. WEAKLY SUPERVISED LEARNING

In his excellent review, (Zhou, 2018) defines weakly supervised learning as an umbrella term addressing the attempt to construct predictive models from three types of weak supervision: • Incomplete supervision

In this case, a small amount of labeled data, which is insufficient to train a good model and abundant unlabeled data are available.

• Inexact supervision

In this case, some supervision information is given, but it is not as exact as necessary. An example of this is land cover labels, which have a lower resolution than the satellite observations that shall be processed.

Inaccurate supervision
 In this case, annotations cannot be considered as ground-truth; i.e., at least some of the labels are erroneous.

In the context of this paper, weakly supervised learning is restricted to the cases of inexact and inaccurate supervision, which can also be seen as different forms of label noise. In contrast to that, incomplete supervision is seen as a different case, which is addressed by *semi-supervised learning* (Zhu, Goldberg, 2009), which is not covered here. As shown in the following sections, dealing with different forms of noisy samples has become a well-addressed field in machine learning and should receive quite some attention by remote sensing researchers as well.

2.1 Machine Learning with Noisy Samples

Weakly supervised learning in the above-defined sense, i.e. learning from inexact and inaccurate samples, has become a sub-field in machine learning research that has been drawing a significant amount of interest. While there are some studies, which indicate that deep neural networks are relatively robust to label noise (Rolnick et al., 2018), many researchers investigate approaches to deal with this challenge based on insights from robust statistics and dedicated mathematical modelling. Thus, popular solutions in this context are either the formulation of robust loss functions, e.g. (Ghosh et al., 2017), the iterative improvement of training data via bootstrapping (Reed et al.,

2015), or the addition of dedicated noise layers to the neural network (Sukhbaatar et al., 2015). As summarized in (Frenay, Verleysen, 2014), it can be stated that numerous possible coping strategies exist.

2.2 Relevance for the Remote Sensing of Land Cover

Remote sensing has long been a primary source of big data (Chi et al., 2016), with the numbers of available observations and measurements of our planet continuously on the rise. Driven by this development, deep learning has drawn significant attention from the research community (Zhu et al., 2017). However, as highlighted by (Reichstein et al., 2019), the lack of dedicated large training or benchmark datasets still remains one of the grand challenges in the creation of operational models for realworld applications. On the other hand, past efforts of remote sensing scientists and practitioners have led to the production of numerous large-scale - or even global - land cover maps. As nicely summarized by (Grekousis et al., 2015), the resolutions of those maps typically range from 30m to 1,000m per pixel with overall accuracies between 64% and 88%. In other words, plenty of noisy training labels are potentially available free of charge! Inspired by the generic techniques for machine learning from noisy samples described in the previous section, one would think that weakly supervised learning of land cover prediction models using these available datasets as training input would have become a major theme in modern day remote sensing research. Interestingly, however, the literature dedicated to this challenge is still rather scarce. While most papers addressing weak supervision in a remote sensing context deal with object detection, e.g. (Zhang et al., 2015, Kellenberger et al., 2019), the few papers addressing weakly supervised semantic segmentation usually rely on sparse or even only imagelevel annotations, e.g. (Fu et al., 2018, Wang et al., 2020), instead of coarse and/or noisy labels available in a dense manner. A quite notable exception is the work by (Robinson et al., 2019), who fused low-resolution and high-resolution labels in order to produce a high-resolution land cover map of the contiguous United States. Their approach is based on what they called super-resolution loss in an earlier contribution (Malkin et al., 2019), which allows to predict high-resolution land cover from low-resolution labels by modeling the expected distribution of high-resolution land cover and using its distance to the predicted distribution as an additional loss term.

Using the *SEN12MS* dataset, which combines noisy land cover labels with a resolution of 500m with Sentinel-1 SAR and Sentinel-2 optical data, as an example, this paper seeks to provide a basis for further explorations of weakly supervised semantic segmentation of satellite images for land cover prediction.

3. WEAKLY SUPERVISED LEARNING FOR LAND COVER MAPPING WITH SEN12MS

The *SEN12MS* dataset (Schmitt et al., 2019) was published in 2019 as the largest curated dataset dedicated to deep learning in remote sensing at that time. It consists of 180,662 patch triplets sampled over all meteorological seasons and all inhabited continents in order to represent a global distribution. Every triplet consists of a dual-polarimetric Sentinel-1 SAR image, a multi-spectral Sentinel-2 image tensor, and four different land cover maps following different internationally established classification schemes. In the frame of the 2020 IEEE-GRSS Data Fusion Contest (DFC2020), the organizers defined the weakly

supervised training of globally applicable land cover prediction models as the contest goal (Yokoya et al., 2020).

3.1 The Simplified IGBP Land Cover Classification Scheme

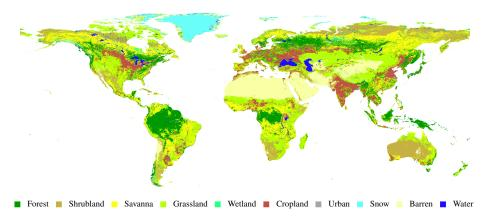
For the DFC2020 the IGBP classification scheme, which originally is comprised of 17 classes (Loveland, Belward, 1997), was aggregated to 10 less fine-grained classes (see Tab. 1). This simplified IGBP scheme is similar to the classification scheme adopted by the authors of the FROM-GLC10 dataset (Gong et al., 2019), which constitutes the first global land cover map with a resolution of 10m (at an overall validation accuracy of about 73%). Both schemes differ in only one class: While the simplified IGBP scheme contains a Savanna class, the FROM-GLC10 scheme contains a Tundra class. However, both classes are not applicable on a global scale and rather restricted to certain geographical regions: According to the Encyclopedia Britannica, a savanna "is characterized by an open tree canopy (i.e., scattered trees) above a continuous tall grass understory (the vegetation layer between the forest canopy and the ground)". Mostly found "in Africa, South America, Australia, India, the Myanmar (Burma)-Thailand region in Asia, and Madagascar", savannas thus are not a generic land cover type and therefore not a great target for purely image-based classification approaches. Above that, they are also not suitable for pixel-based classification approaches, since at a resolution of 10m no Savanna pixels exist - one will either find pixels containing trees (i.e. the Forest class in simplified IGBP terms), or grass (i.e. Grassland). At a resolution of 500m, however, the mixing of the spectral responses of sparse trees and grass understory can well lead to a distinct spectral Savanna profile.

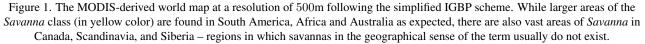
As can be seen in Fig. 1, in the MODIS-derived IGBP land cover map, which constitutes the basis of the *SEN12MS* land cover annotations, the *Savanna* class is way more widely spread than one would expect based on the above-mentioned definition, making it the largest class in the dataset (see also Section 3.2 for more details). For generic solutions to global land cover mapping, it will thus be advisable to adapt suitable strategies that either ignore training pixels with *Savanna* label, or that allow a transformation of *Savanna* into globally applicable classes such as *Grassland*, or *Forest*. Since there is certainly no one-to-one mapping between *Savanna* and the alternative classes, statistical strategies such as, e.g., the one proposed by (Malkin et al., 2019) are in need.

3.2 SEN12MS

The distribution of the pixels contained in the *SEN12MS* dataset over the 10 classes of the simplified IGBP scheme is shown in Fig. 2. While the distribution is relatively balanced in terms of the classes *Forest*, *Grassland*, *Croplands*, and *Urban*, the classes *Shrubland*, *Barren*, and *Water* are slightly less frequent. The major outliers are the classes *Wetlands* and *Snow/Ice*, which hardly exist, and the largest class *Savanna*, which accounts for almost a quarter of all pixels in the dataset.

The reason for this imbalancing are multifaceted: Firstly, wetlands, for example, are simply relatively rare in reality. Apart from that, water areas were purposefully undersampled because of the simplicity to map them, whereas urban areas were purposefully oversampled because of their heterogeneity and also their importance to geographical science. As discussed in Section 3.1, the *Savanna* class is over-represented because the





global, MODIS-derived IGBP land cover map, which constitutes the basis of the *SEN12MS* land cover annotations, contains much more savanna areas than one would expect. This has to be considered when using the dataset as basis for the development of land cover-oriented semantic segmentation models.

3.3 DFC2020

For the IEEE-GRSS 2020 Data Fusion Contest, a highresolution (GSD: 10m) dataset for validation and testing was generated in a semi-manual manner, following the simplified IGBP scheme as well. While the DFC2020 validaton and test labels and all relevant meta-information will only officially be published after the end of the contest in April 2020, the class distributions of the data are already shown in Fig. 2 for sake of comparison with SEN12MS. It can be seen that the distributions are fairly similar. The most important exception is the complete absence of the Savanna class. This is due to the fact that the DFC2020 maps were created in a semi-manual manner and on a pixel-level basis. Thus, at a resolution of 10m, Savanna cannot exist; a pixel will either be occupied by a tree (class Forest), or by Grassland. Another interesting difference between the SEN12MS and the DFC2020 datasets is the fact that the highresolution DFC2020 patches either contain a single class (e.g. in homogeneous Forest or Water areas) - or more than five classes, whereas the low-resolution MODIS-derived labels of SEN12MS mostly contain one to three classes. This is a clear hint towards the significant resolution difference.

3.4 Predicting High-Resolution Land Cover from Low-Resolution Labels

With the availability of *SEN12MS* for training and *DFC2020* for validation and/or testing, a wide range of possibilities for weakly supervised training of high-resolution land cover prediction models opens up. To make full use of them it is crucial to have a common understanding of the data structures. A summary is given in Tab. 2. While it is perfectly possible to keep all 180,662 patches of *SEN12MS* in a single dataset purely used for training, and all 6,114 patches of *DFC2020* in another dataset purely used for training, we suggest to make use of the splits proposed in this paper in future work to ensure comparability between achieved results in a benchmarking sense. The list of hold-out scenes for *SEN12MS* can be found in the appendix, and the *DFC2020* data is provided in separate validation and test packages at https://ieee-dataport.org/competitions/ 2020-ieee-grss-data-fusion-contest.

4. BASELINE RESULTS

To provide a first intuition about what is possible when using the *SEN12MS* and *DFC2020* datasets for weakly supervised learning, first results are collected in this section. They shall also serve as examples for future benchmarking purposes. While land cover maps are traditionally assessed via the *overall accuracy* (OA) measure, we propose to use the less optimistic *average accuracy* (AA) for comparison, as it gives less weight to large classes, which are rather simple to classify, e.g. *Forest* and *Water*.

To implement the considerations about the difficult *Savanna* class described in Section 3, during training of all machine learning models, *Savanna* pixels were not used.

With respect to the satellite input data, the following preprocessing was applied: The Sentinel-1 backscatter values were clipped and normalized to the interval [-25, 0], before rescaling to [0, 1]. In a similar manner, we clipped the intensity values of the Sentinel-2 top-of-atmosphere observations to $[0, 10^4]$, corresponding to a maximum of 100% surface reflectance before rescaling. It is important to note that we made only use of the 10 surface-related Sentinel-2 bands (i.e. the bands with an original resolution of 10m and 20m), while the atmosphere-related bands (with an original resolution of 60m) B1, B9 and B10 were not used.

4.1 Low-resolution vs. high-resolution labels

As a sanity check and the lower end of what is possible, the lowresolution MODIS-derived labels can simply be tested against the high-resolution DFC2020 validation set. The results are shown in the leftmost column of Tab. 3. While frequent and easy-to-determine classes such as Forest, Urban, and Water show relatively good agreement between the low-resolution labels and the high-resolution reference, less frequent classes, which are harder to identify (e.g. Shrubland, Barren, and Wetlands) cause the average accuracy to drop to a mere 37.2%. On the other hand, it seems a bit surprising that the Croplands class also shows a satisfying agreement, although empty fields could certainly be confused with Barren or crops growing up with Grassland. On the opposite, the Grassland class shows an unexpectedly bad accuracy, which may be due to a confusion with Wetlands or Croplands pixels in the highresolution reference. More details can be seen from the class

IGBP Class Number	IGBP Class Name	Simplified Class Number	Simplified Class Name	Color	
1 2 3 4	Evergreen Needleleaf Forest Evergreen Broadleaf Forest Deciduous Needleleaf Forest Deciduous Broadleaf Forest	1	Forest	009900	
5 6 7	Mixed Forest Closed Shrublands Open Shrublands	2	Shrubland	c6b044	
8 9	Woody Savannas Savanna	3	Savanna		
10	Grasslands	4	Grassland	b6ff05	
11	Permanent Wetlands	5	Wetlands	27ff87	
12 14	Croplands Cropland / Natural Vegetation Mosaics	6	Croplands	c24f44	
13	Urban and Built-up Lands	7	Urban/Built-up	a5a5a5	
15	Permanent Snow and Ice	8	Snow/Ice	69fff8	
16	Barren	9	Barren		
17	Water Bodies	10	Water	1c0dff	

Table 1. The simplified IGBP land cover classification scheme.

Dataset	Size	Comment
SEN12MS training	162,556	subset of SEN12MS dedicated to training
SEN12MS hold-out	18,106	hold-out set with low-res labels; similar spatial and temporal distribution as the overall dataset; used for validation or testing
DFC2020 validation	986	used for testing in the first phase of DFC2020, and for validation in the second phase
DFC2020 testing	5,128	used for testing in the second phase of DFC2020

Table 2. The different sub-datasets that can be built from theSEN12MS and DFC2020 data.

transition matrix shown in Fig. 3, which depicts the likelihood of a class in the high-resolution *DFC2020* data given a class in the low-resolution MODIS-derived land cover map. The good agreement of *Forest, Croplands, Urban,* and *Water* are confirmed, while the confusion-prone classes *Shrubland, Grassland, Wetlands* and *Barren* can be further interpreted. While the transition of a *Wetlands* pixel into a *Water* pixel can be relatively comprehensible, the transition of *Barren* pixels into *Water* pixels can be considered a relevant potential source for label noise.

4.2 Off-the-Shelf Models for Semantic Segmentation

To provide a baseline for future developments, Tab. 3 also contains the results for off-the-shelf models for semantic segmentation. All of them were trained on the *SEN12MS training* subset, validated with the *SEN12MS validation* subset, and tested on the *DFC2020 validation* set, which was already officially available during the writing of this paper. We implemented the ignoring of the *Savanna* pixels during training using a maskedcross-entropy loss.

• DeepLabv3 + (DLv3)

Achieving top-ranking results on various semantic segmentation benchmarks, DeepLabv3+ (Chen et al., 2018) represents a state-of-the-art semantic segmentation architecture and was, thus, used for our baseline experiments. Our implementation used a ResNet-101 backbone with ImageNet pre-trained weights as an initialization. In order for results to be comparable, we fixed the hyperparameters for training. Training was conducted for ten epochs.

• Unet

In addition to DLv3 we further applied a *Unet* type architecture (Ronneberger et al., 2015) to the segmentation task. We adopted the last layer to contain nine segmentation maps and masked the loss function to ignore the neglected tenth class. The model contains ≈ 31 million (random initialized) parameters, and is therefore significantly larger then the DLv3. Another important difference is the utilization of long skip connections in the *Unet* architecture, which is expected to have a positive influence on preserving fine spatial details.

Our Pytorch-based implementations of the two baseline networks are available at https://github.com/lukasliebel/ dfc2020_baseline.

Figure 5 shows how the test accuracy on the *DFC2020 validation* set changes over time for the different models. Since the training is carried out in on the low-resolution MODIS-derived land cover labels without any specific adaptations to cope with the situation of weak supervision, no clear trend can be observed – the evolution of the networks remains unstable. In order to fill Tab. 3, we select the checkpoint with the best test accuracy for evaluation. This should be seen as the upper bound of what is achievable with off-the-shelf semantic segmentation networks and does not allow a judgment between the models.

Class	LR-HR	DLv3 S2 only	DLv3 S1+S2	Unet S2 only	Unet S1+S2	k-means S2 only	k-means S1+S2	RF S2 only	RF S1+S2
Forest	51.6%	71.4%	61.2%	67.3%	55.4%	80.7%	93.3%	80.1%	80.1%
Shrubland	7.7%	2.3%	3.8%	0.0%	3.7%	0.3%	44.7%	0.9%	0.8%
Savanna	_	_	_	_	_	_	_	_	_
Grassland	6.7%	64.4%	48.2%	76.7%	77.2%	21.2%	49.8%	78.0%	78.2%
Wetlands	0.6%	2.4%	3.8%	3.7%	3.2%	38.2%	1.3%	0.0%	0.0%
Croplands	64.4%	53.3%	61.9%	65.7%	50.7%	33.4%	40.3%	80.7%	80.9%
Urban	71.5%	71.0%	62.8%	80.9%	73.1%	38.8%	50.7%	91.8%	91.7%
Snow/Ice	_	_	_	_	_	_	_	_	-
Barren	0.3%	0.2%	1.0%	0.6%	0.8%	0.4%	9.8%	0.0%	0.0%
Water	95.1%	88.9%	95.8%	89.4%	92.7%	73.1%	48.7%	99.9%	99.8%
Average	37.2%	44.2%	42.3%	48.1%	44.6%	35.8%	42.3%	54.0%	54.1%

Table 3. Class-wise and average accuracies achieved on the DFC2020 validation dataset for different benchmarks.

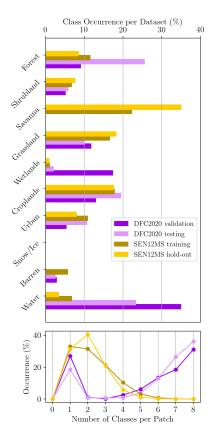


Figure 2. The distribution for the different land cover classes (top) as well as the number of different classes per image patch (bottom). Note that the *SEN12MS training* subset contains approximately 0.01% of Snow/Ice pixels.

The confusion matrix achieved by the best deep semantic segmentation network (i.e. the Unet relying on only Sentinel-2) is shown in Fig. 4.

The results show that even off-the-shelf semantic segmentation models produce results that are significantly better than the low-resolution reference. The most notable improvement is observed for the *Grassland* class, with also *Forest*, *Croplands*, *Urban*, and *Water* performing reasonably well. On the downside, *Wetlands* and *Barren* are not really mapped well, whereas *Shrubland* becomes even worse than in the low-resolution input. The main source of confusion is the *Grassland* class, which collects most predictions from *Shrubland*, *Wetlands* and *Barren* classes. With erroneous *Grassland* predictions also affecting the *Forest*, *Shrubland* and *Croplands* reference classes, this land

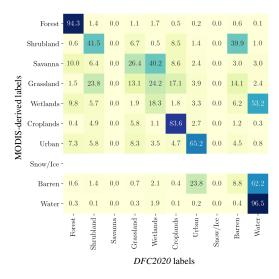


Figure 3. Class transition matrix from low-resolution, MODIS-derived labels to high-resolution *DFC2020* labels.

cover type will need more attention in future model designs.

Figure 6 provides a visual impression of the mapping quality, taking a prediction example after the first epoch. While the off-the-shelf deep semantic segmentation models are able to recover the general scene structure, fine details get completely lost.

4.3 Overfitting on the Validation Set

Besides training a generic, region-agnostic semantic segmentation network on the SEN12MS dataset, another potential solution for large-scale high-resolution land cover mapping would be to train regional classifiers on regional low-resolution labels and predict high-resolution land cover only within that region. While this is accepted practice in remote sensing, this would equal the intentional overfitting to the validation set in the machine learning context. To provide another baseline for the problem at hand (i.e. high-resolution land cover mapping based on the availability of noisy, low-resolution labels), we trained two shallow classifiers - one unsupervised, one supervised on the DFC2020 validation set. It has to be noted that only the low-resolution MODIS-derived land cover labels are used as annotations in these experiments, while the high-resolution labels are only used to calculate the evaluation metrics. The two setups are described in the following. Both used just the above-described 12 channels of Sentinel-1 and Sentinel-2 as pixel-wise input features.

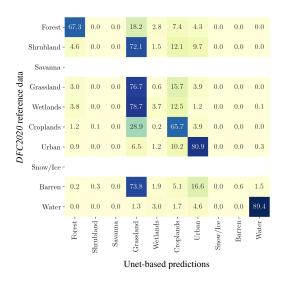


Figure 4. Confusion matrix of the Unet model using only Sentinel-2 data as input.

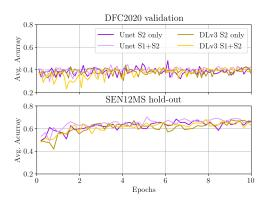


Figure 5. Comparison of the Average Accuracy metric achieved on both the *DFC2020 validation* as well as the *SEN12MS hold-out* set over the training process for the different deep semantic segmentation networks described in section 4.2. The monotonously improving trend observed on the low-resolution data is not reflected by the validation against the high-resolution land cover labels.

• *k*-means clustering

k = 9 clusters, set according to the observed number of classes in the MODIS labels of the DFC2020 validation split (excluding Savanna class). The cluster segments are learned completely unsupervised. The re-ordering of cluster labels is done via the Kuhn-Munkres algorithm (Hungarian method) (Munkres, 1957), with the given lowresolution MODIS-derived labels serving as a reference. Clustering is done with the best-fitting of 10 k-means++ initializations (Arthur, Vassilvitskii, 2007), each fitted for up to 300 iterations.

• *Random Forests (RF)* supervised training on low-resolution MODIS-derived labels of the *DFC2020 validation* set. The model consists of an ensemble of 100 trees, each with a maximum depth of 10 nodes.

As can be seen from Tab. 3, shallow classifiers doing simple pixel-wise classification clearly outperform the weak labels they were trained on. Interestingly, the supervised RF approach fails totally on some classes such as *Wetlands* while achieving near-perfect accuracy on others, like *Water*. *k*-means clustering

performs comparatively well on some classes such as *Shrubland* or *Barren*. The predicted maps displayed in Fig. 6 show a fair amount of spatial coherence, even though the classification has been conducted on a per-pixel base. Importantly, the pixelwise approach is less affected by the weak label's low spatial resolution than the CNN approaches. However, it is important to keep in mind that the shallow classifiers here have been specifically trained on the region of interest, whereas the deep models need to bridge a generalization gap in order to perform well. Thus, the pixel-based shallow learning approach is generally less suitable for large-scale (or even global) mapping.

4.4 Data Fusion

All machine learning models have used either the ten surfacerelated bands of Sentinel-2 as input, or have relied on a form of early data fusion by combining this Sentinel-2 input with the two polarimetric channels of Sentinel-1. As can be seen from Tab. 3, the fusion of Sentinel-1 and Sentinel-2 data often leads to slightly better results than what is achievable if only Sentinel-2 is used. The fact that the fusion doesn't always help to improve the metrics achieved with the deep learning models should not be misunderstood: Since Tab. 3 collects the best validation results, a fair comparison among the four deep semantic segmentation setups is not ensured.

5. DISCUSSION

The baseline results presented in Section 4 show that mapping land cover on a global scale with models learned on inaccurate and inexact training labels remains an exciting challenge. We see three main challenges in that regard, which are addressed in the following.

5.1 The Need for a Generic Land Cover Classification Scheme

Before any methodological issue, one of the main difficulties is to define classification schemes that are generic enough to be applied to every geographical region on Earth. As both (Hansen, Reed, 2010) and (Congalton et al., 2014) elaborate, differences in class definitions can lead to serious errors, contradictions, and a lack of comparability between different map products. Altough the IGBP scheme is a well-established standard that has been used for many years, it is not the optimal choice for fully automatic, global, image-based land cover mapping due to the misleading *Savanna* class. Thus, such classes must either be replaced by more generic ones, or image-based mapping has to be combined with additional geographical considerations, e.g. by using different sub-schemes in different regions of the world. As an intermediate solution, we propose to use the simplified IGBP scheme without *Savanna* class.

5.2 Challenging Classes

In addition to the general problem of land cover class definitions, it is interesting to note that two classes get consistently bad metrics throughout all classification methods (cf. Tab. 3): *Wetlands* and *Barren*. As can be seen in Fig. 2, those two classes are the least frequent in the *SEN12MS* dataset (except the understandably rare *Snow/Ice* class). On the other hand, *Wetlands* are massively over-represented in the *DFC2020 validation* set.

The problem can further be understood when looking at Figs. 1 and 6: In the MODIS-derived IGBP land cover map,

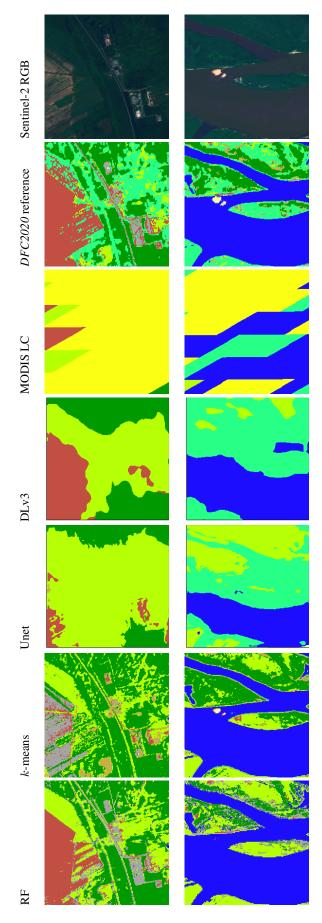


Figure 6. Land cover mapping results achieved with the baseline models for two example patches. Note that for Unet and DLv3 the models achieved after the first training epoch were used to predict the maps shown in this figure.

quite some regions in boreal latitudes are mapped as *Savanna*, while the high-resolution reference classifies some of these areas into *Wetlands*. If *Savanna* pixels are not dealt with appropriately during training, e.g. if they are simply used or excluded without any semantic transformation into other classes, this will of course negatively impact the classifiers' capabilities to correctly deal with this class confusion.

Finally, Fig. 3 shows that both classes seem to be significantly mislabeled in the low-resolution land cover maps – most of the time they are used to label pixels actually containing water.

Besides those two problematic classes it is also interesting to note that the *Shrubland* class is not well mapped by most models – besides unsupervised k-means clustering. A probable explanation for this is that k-means is more robust to the class imbalance problem.

Last, but not least, it seems very promising that the *Grassland* class is apparently not well represented by the low-resolution MODIS-derived labels, but can be well predicted by most models. This indicates the potential of the topic addressed in this paper.

5.3 Generic Models for Global Mapping

As both Tab. 3 and Fig. 6 show, the pixel-based shallow learning models trained on the low-resolution labels of the DFC2020 validation set outperformed the deep learning models trained on the SEN12MS training set. However, this has to be put into perspective: Clearly, the overfitting to a specific, small-scale dataset can provide a satisfying solution for regional mapping tasks, as even shallow models can generalize well from noisy labels to accurate predictions. If the goal, however, is a fully automatic global mapping with a once-and-for-all classifier, more generic models are in need. The results achieved for the deep semantic segmentation baselines still lack high spatial accuracy, but already indicate their potential for the task, given that only off-the-shelf architectures were used. As both training and validation were carried out with only weak supervision on lowresolution labels sampled at locations spatially disjunct from the DFC2020 data, they are able to tackle not only the generalization from low-resolution to high-resolution labels, but also from one region of the Earth to other regions. If models specifically adapted to the weakly supervised learning case were used or if at least validation could be carried out with strong supervision, i.e. high-resolution labels, a significant improvement is expected.

6. SUMMARY & CONCLUSION

In this paper, we have used the *SEN12MS* datset and the validation data provided in the frame of the IEEE-GRSS 2020 Data Fusion Contest to address the challenge of learning semantic segmentation models for global land cover mapping from inaccurate and inexact labels. While standard shallow and deep learning approaches were shown to already provide promising mapping capabilities, the results are not satisfying enough yet to consider off-the-shelf approaches for operational solutions. Therefore, we argue that specific models from the field of weakly supervised machine learning must be developed and expect that they will contribute greatly to a regular and fully automatic satellite-based monitoring of global land cover.

ACKNOWLEDGEMENTS

The authors would like to thank the Chairs of the IEEE-GRSS IADFC, Naoto Yokoya, Ronny Hänsch and Pedram Ghamisi, for making the challenge of weakly supervised learning for global land cover mapping the topic of the 2020 IEEE-GRSS Data Fusion Contest; and for numerous fruitful discussions during the design of the contest.

REFERENCES

Arthur, D., Vassilvitskii, S., 2007. k-means++: The advantages of careful seeding. *Proc. ACM-SIAM Symp. on Discrete Algorithms*, 1027–1035.

Chen, L.-C., Zhu, Y., Papandreou, G., Schroff, F., Adam, H., 2018. Encoder-decoder with atrous separable convolution for semantic image segmentation. 801–818.

Chi, M., Plaza, A., Benediktsson, J. A., Sun, Z., Shen, J., Zhu, Y., 2016. Big data for remote Sensing: challenges and opportunities. *Proc. IEEE*, 104(11), 2207-2219.

Cihlar, J., 2000. Land cover mapping of large areas from satellites: status and research priorities. *Int. J. Remote Sens.*, 21(6-7), 1093–1114.

Congalton, R. G., Gu, J., Yadav, K., Thenkabail, P., Ozdogan, M., 2014. Global land cover mapping: a review and uncertainty analysis. *Remote Sens.*, 6(12), 12070-12093.

Drusch, M., Del Bello, U., Carlier, S., Colin, O., Fernandez, V. et al., 2012. Sentinel-2: ESA's optical high-resolution mission for GMES operational services. *Remote Sens. Environ.*, 120, 25-36.

Frenay, B., Verleysen, M., 2014. Classification in the presence of label noise: a survey. *IEEE Trans. Neural Netw. Learn. Syst*, 25(5), 845-869.

Fu, K., Lu, W., Diao, W., Yan, M., Sun, H. et al., 2018. WSF-NET: weakly supervised feature-fusion network for binary segmentation in remote sensing image. *Remote Sens.*, 10(12), 1970.

Ghosh, A., Kumar, H., Sastry, P. S., 2017. Robust loss functions under label noise for deep neural networks. *Proc. AAAI*.

Gong, P., Liu, H., Zhang, M., Li, C., Wang, J. et al., 2019. Stable classification with limited sample: transferring a 30-m resolution sample set collected in 2015 to mapping 10-m resolution global land cover in 2017. *Science Bulletin*, 64(6), 370-373.

Grekousis, G., Mountrakis, G., Kavouras, M., 2015. An overview of 21 global and 43 regional land-cover mapping products. *Int. J. Remote Sens.*, 36(21), 5309-5335.

Hansen, M. C., Reed, B., 2010. A comparison of the IGBP DISCover and University of Maryland 1 km global land cover products. *Int. J. Remote Sens.*, 21(6-7), 1365-1373.

Kellenberger, B., Marcos, D., Tuia, D., 2019. When a few clicks make all the difference: improving weakly-supervised wildlife detection in UAV images. *Proc. CVPRW*.

Loveland, T., Belward, A., 1997. The international geosphere biosphere programme data and information system global land cover data set (DISCover). *Acta Astronautica*, 41(4-10), 681–689.

Malkin, K., Robinson, C., Hou, L., Soobitsky, R., Czawlytko, J. et al., 2019. Label super-resolution networks. *Proc. ICLR*.

Munkres, J., 1957. Algorithms for the assignment and transportation problems. J. Soc. Ind. Appl. Math., 5(1), 32-39.

Reed, S., Lee, H., Anguelov, D., Szegedy, C., Erhan, D., Rabinovich, A., 2015. Training deep neural networks on noisy labels with bootstrapping. *arXiv:1412.6596*.

Reichstein, M., Camps-Valls, G., Stevens, B., Jung, M., Denzler, J. et al., 2019. Deep learning and process understanding for data-driven Earth system science. *Nature*, 566, 195-204.

Robinson, C., Hou, L., Malkin, K., Soobitsky, R., Czawlytko, J. et al., 2019. Large scale high-resolution land cover mapping with multi-resolution data. *Proc. CVPR*, 12726–12735.

Rolnick, D., Veit, A., Belongie, S., Shavit, N., 2018. Deep learning is robust to massive label noise. *arXiv*:1705.10694.

Ronneberger, O., Fischer, P., Brox, T., 2015. U-net: Convolutional networks for biomedical image segmentation. 234–241.

Schmitt, M., Hughes, L. H., Qiu, C., Zhu, X. X., 2019. SEN12MS – a curated dataset of georeferenced multi-spectral Sentinel-1/2 imagery for deep learning and data fusion. *ISPRS Ann. Photogramm. Remote Sens. Spatial Inf. Sci.*, IV-2/W7, 153–160.

Sukhbaatar, S., Bruna, J., Paluri, M., Bourdev, L., Fergus, R., 2015. Training convolutional networks with noisy labels. *arXiv:1406.2080.*

Torres, R., Snoeij, P., Geudtner, D., Bibby, D., Davidson, M. et al., 2012. GMES Sentinel-1 mission. *Remote Sens. Environ.*, 120, 9-24.

Wang, S., Chen, W., Xie, S. M., Azzari, G., Lobell, D. B., 2020. Weakly supervised deep learning for segmentation of remote sensing imagery. *Remote Sens.*, 12(2), 207.

Yokoya, N., Ghamisi, P., Hänsch, R., Schmitt, M., 2020. 2020 IEEE GRSS Data Fusion Contest: Global Land Cover Mapping with Weak Supervision. *IEEE Geosci. Remote Sens. Mag.* in press.

Zhang, D., Han, J., Cheng, G., Liu, Z., Bu, S., Guo, L., 2015. Weakly supervised learning for target detection in remote sensing images. *IEEE Geosci. Remote Sens. Lett.*, 12(4), 701-705.

Zhou, Z. H., 2018. A brief introduction to weakly supervised learning. *National Science Review*, 5(1), 44–53.

Zhu, X., Goldberg, A. B., 2009. Introduction to semisupervised learning. *Synthesis lectures on artificial intelligence and machine learning*, Morgan & Claypool.

Zhu, X. X., Tuia, D., Mou, L., Xia, G., Zhang, L. et al., 2017. Deep Learning in Remote Sensing: A Comprehensive Review and List of Resources. *IEEE Geosci. Remote Sens. Mag.*, 5(4), 8-36.

APPENDIX

Hold-out scenes for SEN12MS

We suggest to use following scenes as hold-out set when working on *SEN12MS* only. The identifier _s1_ must be replaced by _s2_, or _lc_ to access the Sentinel-2 and MODIS-derived land cover instead of the Sentinel-1 data.

ROIs1158_spring/s1_63	ROIs1970_fall/s1_120
ROIs1158_spring/s1_146	ROIs1970_fall/s1_39
ROIs1158_spring/s1_97	ROIs1970_fall/s1_144
ROIs1158_spring/s1_124	ROIs1970_fall/s1_35
ROIs1158_spring/s1_15	ROIs1970_fall/s1_61
ROIs1158_spring/s1_17	ROIs1970_fall/s1_47
ROIs1868_summer/s1_43	ROIs1970_fall/s1_30
ROIs1868_summer/s1_131	ROIs1970_fall/s1_141
ROIs1868_summer/s1_19	$ROIs1017_winter/s1_64$
ROIs1868_summer/s1_104	ROIs1017_winter/s1_146
ROIs1868_summer/s1_72	ROIs1017_winter/s1_32
ROIs1868_summer/s1_15	ROIs1017_winter/s1_107
ROIs1868_summer/s1_79	ROIs1017_winter/s1_135