FAST AND ACCURATE, CONVOLUTIONAL NEURAL NETWORK BASED APPROACH FOR OBJECT DETECTION FROM UAV

Xiaoliang Wang Department of Technology College of Engineering and Technology Virginia State University Petersburg, VA, USA xwang@vsu.edu Peng Cheng Department of Technology College of Engineering and Technology Virginia State University Petersburg, VA, USA pcheng@vsu.edu Xinchuan Liu Department of Technology College of Engineering and Technology Virginia State University Petersburg, VA, USA xliu@vsu.edu Benedict Uzochukwu Department of Technology College of Engineering and Technology Virginia State University Petersburg, VA, USA buzochukwu@vsu.edu

Abstract—Unmanned Aerial Vehicles (UAVs), have intrigued different people from all walks of life, because of their pervasive computing capabilities. UAV equipped with vision techniques, could be leveraged to establish navigation autonomous control for UAV itself. Also, object detection from UAV could be used to broaden the utilization of drone to provide ubiquitous surveillance and monitoring services towards military operation, urban administration and agriculture management. As the datadriven technologies evolved, machine learning algorithm, especially the deep learning approach has been intensively utilized to solve different traditional computer vision research problems. Modern Convolutional Neural Networks based object detectors could be divided into two major categories: one-stage object detector and two-stage object detector. In this study, we utilize some representative CNN based object detectors to execute the computer vision task over Stanford Drone Dataset (SDD). State-of-the-art performance has been achieved in utilizing focal loss dense detector RetinaNet based approach for object detection from UAV in a fast and accurate manner.

Keywords—object detection, convolutional neural network, UAV, focal loss

I. INTRODUCTION

Unmanned aerial vehicles (UAVs), because of their capabilities of offering ubiquitous computing resources, have been adopted to provide services in different application scenario. Camera based vision systems could be configured over UAV to perform image processing and video streaming. Vision assisted UAV system could be leveraged to deploy navigation autonomous control for itself. For example, relying on the camera involved sensory systems, vision assisted UAV could achieve pathfinding, balance control and landing maneuvering in a adaptively controlled manner [1][2][3]. Also vision assisted UAV plays critical roles in military operations, e.g., military surveillance [4][5]. UAV equipped with computer vision techniques could be used to provide effective urban administrations. Chen et al. [6] in their work implement an UAV based Fog Computing system to leverage video

processing for urban surveillance. UAV could also rely on computer vision techniques to deploy agriculture management [7][8][9]. Within many different application scenarios of the UAVs, the methodology of object detection from UAV plays critical roles, which is required to be deployed with high accuracy and efficiency.

Previously, fixed feature extraction methodologies have been employed to serve object detection from UAV [10][11]. As its the continuing evolution recently, Convolutional Neural Network (CNN) becomes another group of popular methods, which are able to provide UAV with the ability to detect and recognize objects from long distance [12][13][14]. Although CNN based methods are able to achieve relatively high accuracy compared to those traditional computer vision methods, they are sometimes not so satisfied considering the aspect of computation speed.

SSD [15], Faster R-CNN [16], Focal Loss Dense Detector RetinaNet [17] are chosen as representative CNN object detectors in this paper to undertake the computer vision task over Stanford Drone Dataset (SDD) [18]. State-of-the-art experiment result achieved by RetinaNet indicates that CNN based object detector could be well utilized by UAV to perform object detection efficiently and precisely.

II. BACKGROUND

A. Application of Vision Assisted UAV

Vision assisted UAV could achieve navigation and autonomous control for itself. Saripalli et al. [19] in their study explored the vision based strategies for autonomous control during UAV landing period. Scaramuzza et al. [20] incorporated vision techniques into their UAV design to enhance the navigation performance. PIXHAWK [21] is a popular flight control system designed with computer vision algorithms to execute the obstacle detection during UAV operation. Kendoul et al. [22] leveraged optical flow based

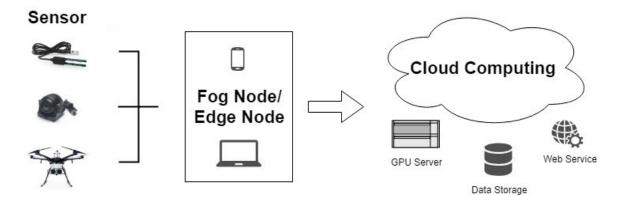


Figure 1. UAV Based Fog Computing Platform

computer vision techniques to implement self-maneuvering operations for aerial vehicle.

Vision assisted UAV could also offer video or image surveillance services in different application scenarios. Ryan et al. [23] in their work gave a general overview towards the employment of object detection involved computer vision techniques for aerial surveillance. Schneiderman [24] discussed the drone usage in military services. Avola et al. [25] deployed computer vision techniques from UAV to monitor the ever changing environment. In the work of Horton et al. [26], they make use of UAV for peach flower monitoring. Vanegas et al. [27] proposed methods to improve the effectiveness of plant pest surveillance. Albani et al. [28] developed swarm drone systems for plant (such as sugar beets and volunteer potatoes) monitoring. Lately, UAVs have also been dedicated to the service of smart cities for urban administration [29] [30].

B. Object Detection Method

Some traditional computer vision technologies, such as those handcraft feature extraction methods have been used for object detection [31] [32] [33]. There is also a series of study, which utilize handcraft features for object detection from UAV [5][34]. Until recently, deep learning has been proved to be able to achieve sophisticated result in undertaking different computer vision tasks [35]. Specifically, for the object detection task, convolutional neural network based object detectors could be divided into two categories: two-stage object detector and one-stage object detector. Compared to the one-stage object detector, two-stage object detector normally utilizes its first stage to generate the collection of Regions of Interest (RoI) proposals. Representatives of the two-stage object detector include R-CNN [36] and later evolve to Fast R-CNN [37] and Faster R-CNN [16]. For the one-stage object detector, some of the representative study includes SSD [15] and YOLO [38]. From the perspective of timing performance, one-stage detector present some faster speed result compared to two-stage detector. But one-stage detector is reported to have some sampling class imbalance issues. A large quantity of easy negatives brought about by the one-stage object detector contain much less information compared to the scarce positive samples; on the other side, those negative samples would also downgrade the efficiency of training procedures for deep learning. Focal loss [17] is introduced to solve this class imbalance issue.

C. UAV Based System Architecture

UAV could play different roles in a cyber physical system. Depending on the characteristics of the computation workload and wireless communication environment, the UAV could selectively only collect the sensory information and transmit all the data back to the ground for further processing. Rather than that, another option is allocate merely inference procedures of deep learning algorithms executed over UAV while the computation intensive training procedures would still be offloaded to the ground server. In that case, if deep learning involved procedures is decided to be executed over the resource limited devices, such as UAV, some further investigation towards the deep learning model compression [39] [40] [41] may need to be performed to minimize the computation workload over the drone.

Fog Computing [42] infrastructure is one of the platform, which could enable deep learning based procedures to be delivered over UAV, which is normally equipped with restricted computation resources. Figure 1 depicts the Fog Computing platform which involves UAV for object detection and environment monitoring. This platform mainly includes three major parts. UAV, together with cameras and sensors are regarded as the sensory infrastructure; Fog/Edge Node could be either laptop computers or mobile phones to undertake intermediate tasks which provide expedite access for end users; the remote cloud center, which possesses the GPU server, could provide training for the deep learning procedures. In such a Fog Computing system, UAV could either execute deep learning inference procedures by itself or send back all the image data to the Fog Node, which provides the further strengthened platform for the deep learning inference procedures to be executed. The cloud center may

need to send fine-tuned model to the Fog Node regularly to improve the deep learning prediction precision.

Because of its rich peripheral interfaces, UAV could also be hardware extendable. Previously, custom hardware design such as Field Programmable Gate Array (FPGA) and Digital Signal Processing (DSP) chip have also been used towards UAV to enhance its computation capability[43][44][45]. Furthermore, Application-Specific Integrated Circuit (ASIC) approach could also be explored to implement deep learning inference procedures over UAV.

Besides those fixed computation relocation strategies, the offloading procedures could also be performed in a dynamic way. An adaptive streaming method has been proposed in [6] to utilize UAV based Fog Computing platform for smart surveillances in the city.

III. EXPERIMENT

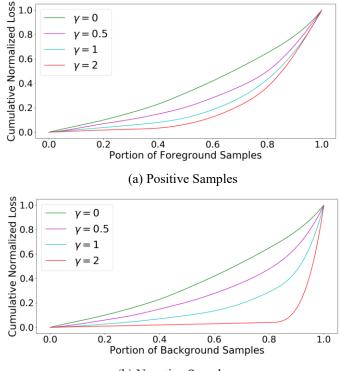
The dataset we use for experiment is the Stanford Drone Dataset (SDD) [15]. The SDD contains different categories of objects: pedestrians, bicyclists, skateboarders, cars, buses, and golf carts. We convert the video sequences in SDD to images for CNN training and testing. The algorithm we use is 1) RetinaNet proposed in [38]. The RetinaNet network architecture uses Feature Pyramid Network (FPN) [46] on top of feedforward ResNet architecture [47]. 2) Faster R-CNN, on top of ResNet architecture. 3) SSD, also on top of ResNet architecture. All of the base ResNet models are pre-trained on ImageNet [48].

TABLE I. EXPERIMENTAL PARAMETERS

Parameters	Values
Initial learning rate	0.01
Weight decay	0.0001
Momentum	0.9
γ value	2
α value	0.25

Convolutional Neural Network is implemented based on the deep learning framework MXNet [49]. A server with two Intel 10-core Xeon CPU E5-2630 and an NVIDIA Tesla K80 GPU is used for this experiment. The experimental settings are presented in Table I. Stochastic gradient descent (SGD) has been utilized for the training of all deep learning models and horizontal flipping has been employed as a data augmentation strategy. It is to be noticed that γ value and α value are within focal loss function of RetinaNet.

In order to evaluate the effectiveness of leveraging focal loss for object detection, as in [38], Cumulative Distribution Functions (CDF) of the normalized loss are employed to analyze the contribution of foreground and background samples with change of γ values. From Figure 2, it is found that as γ values increase, it exerts minor effect over positive samples; however, it imposes enormous influence over negative samples, which indicates that hard negative samples grant more weight for producing loss values under large $\boldsymbol{\gamma}$ setting.



(b) Negative Samples

Figure 2. CDF of the normalized loss for foreground and background samples under different settings of γ values

TABLE II. ACCURACY AND SPEED RESULT ON SDD.


method	category	FPS	mAP
SSD(ResNet-50)	one-stage	23.26	80.42
Faster R-CNN	two-stage	13.18	83.64
(ResNet-50)			
RetinaNet(ResNet-50)	one-stage	24.45	85.17
SSD(ResNet-101)	one-stage	21.52	81.92
Faster R-CNN	two-stage	11.27	85.33
(ResNet-101)			
RetinaNet(ResNet-101)	one-stage	22.31	86.58

Table II showed the final result generated from the comparison of three object detectors. Considering setting up a general baseline, we incorporate ResNet with different depth (50 and 100). We could find that for such SDD dataset based object detection task, RetinaNet could perform faster as well as more accurate in object detection from UAV.

Figure 3 shows the visual effect of using RetinaNet to perform the object detection over the Stanford Drone Dataset. Figure 3 (a) and Figure 3 (b) show different scenes in Stanford Drone Dataset. CNN based method performs well in identifying the objects inside the images.



(a)



(b)

Figure 3. RetinaNet Object Detection on SDD

IV. CONCLUSION

We effectively explored the use of Convolutional Neural Network based object detector, especially the lately proposed focal loss dense detector - RetinaNet for object detection from UAV. The experiment result has shown great advantages of leveraging deep learning based methods for executing computer vision tasks from UAV as opposed to other methods. For the next step of the study, we plan to investigate further the use of different implementation platforms to deploy Convolutional Neural Network based methods within UAV system. As illustrated previously, offloading computation from UAV to ground Fog node and Cloud Center or utilizing hardware design to facilitate the deep learning execution on UAV itself would both be worth testifying. With all of these methods, computation intensive deep learning procedures could be migrated to drone based systems to facilitate the real time monitoring of variable complicated situations under different environmental conditions.

REFERENCES

- [1] Frew, E., McGee, T., Kim, Z., Xiao, X., Jackson, S., Morimoto, M., Rathinam, S., Padial, J. and Sengupta, R., 2004, March. Vision-based road-following using a small autonomous aircraft. In Aerospace Conference, 2004. Proceedings. 2004 IEEE (Vol. 5, pp. 3006-3015). IEEE.
- [2] Fowers, S.G., Lee, D.J., Tippetts, B.J., Lillywhite, K.D., Dennis, A.W. and Archibald, J.K., 2007, June. Vision aided stabilization and the development of a quad-rotor micro UAV. In Computational Intelligence in Robotics and Automation, 2007. CIRA 2007. International Symposium on (pp. 143-148). Ieee.
- [3] Xu, G., Zhang, Y., Ji, S., Cheng, Y. and Tian, Y., 2009. Research on computer vision-based for UAV autonomous landing on a ship. Pattern Recognition Letters, 30(6), pp.600-605.
- [4] Haddal, Chad C., and Jeremiah Gertler. "Homeland security: Unmanned aerial vehicles and border surveillance." LIBRARY OF CONGRESS WASHINGTON DC CONGRESSIONAL RESEARCH SERVICE, 2010.
- [5] Ma'sum, M. Anwar, et al. "Simulation of intelligent unmanned aerial vehicle (uav) for military surveillance." Advanced Computer Science and Information Systems (ICACSIS), 2013 International Conference on. IEEE, 2013.
- [6] Chen, N., Chen, Y., You, Y., Ling, H., Liang, P. and Zimmermann, R., 2016, April. Dynamic urban surveillance video stream processing using fog computing. In Multimedia Big Data (BigMM), 2016 IEEE Second International Conference on (pp. 105-112). IEEE.
- [7] Honkavaara, E., Saari, H., Kaivosoja, J., Pölönen, I., Hakala, T., Litkey, P., Mäkynen, J. and Pesonen, L., 2013. Processing and assessment of spectrometric, stereoscopic imagery collected using a lightweight UAV spectral camera for precision agriculture. Remote Sensing, 5(10), pp.5006-5039.
- [8] Saari, H., Pellikka, I., Pesonen, L., Tuominen, S., Heikkilä, J., Holmlund, C., Mäkynen, J., Ojala, K. and Antila, T., 2011, October. Unmanned Aerial Vehicle (UAV) operated spectral camera system for forest and agriculture applications. In Remote Sensing for Agriculture, Ecosystems, and Hydrology XIII (Vol. 8174, p. 81740H). International Society for Optics and Photonics.
- [9] Rovira-Más, F., Zhang, Q. and Reid, J.F., 2008. Stereo vision threedimensional terrain maps for precision agriculture. Computers and Electronics in Agriculture, 60(2), pp.133-143.
- [10] Shafique, S.; Sheikh, N.M., "Simple algorithm for detection of elliptical objects in remotely sensed images for UAV applications," Applied Sciences and Technology (IBCAST), 2009 6th International Bhurban Conference on, vol., no., pp.258,264, 19-22 Jan. 2009.
- [11] Ibrahim, A.W.N.; Pang Wee Ching; Seet, G.L.G.; Lau, W.S.M.; Czajewski, W., "Moving Objects Detection and Tracking Framework for UAV-based Surveillance," Image and Video Technology (PSIVT), 2010 Fourth Pacific-Rim Symposium on , vol., no., pp.456,461, 14-17 Nov. 2010.
- [12] Martí, M., Barekatain, A., Shih, H.F., Murray, S., Matsuo, Y. and Prendinger, H., Situation Awareness for UAVs using Deep Learning techniques.
- [13] Bejiga, Mesay Belete, Abdallah Zeggada, Abdelhamid Nouffidj, and Farid Melgani. "A convolutional neural network approach for assisting avalanche search and rescue operations with uav imagery." Remote Sensing 9, no. 2 (2017): 100.
- [14] Zeggada, Abdallah, Farid Melgani, and Yakoub Bazi. "A deep learning approach to UAV image multilabeling." IEEE Geoscience and Remote Sensing Letters 14, no. 5 (2017): 694-698.
- [15] W. Liu, D. Anguelov, D. Erhan, C. Szegedy, S. Reed, C.-Y. Fu, and A. C. Berg, "SSD: Single shot multibox detector," in European conference on computer vision. Springer, 2016, pp. 21–37.
- [16] S. Ren, K. He, R. Girshick, and J. Sun, "Faster r-cnn: Towards real-time object detection with region proposal networks," IEEE transactions on pattern analysis and machine intelligence, vol. 39, no. 6, pp. 1137–1149, 2017.

- [17] T.-Y. Lin, P. Goyal, R. Girshick, K. He, and P. Dollár, "Focal loss for dense object detection," arXiv preprint arXiv: 1708.02002, 2017.
- [18] A. Robicquet, A. Sadeghian, A. Alahi, and S.Savarese, "Learning social etiquette: Human trajectory understanding in crowded scenes," in European conference on computer vision, 2016, pp. 549–565.
- [19] Saripalli, S., Montgomery, J.F. and Sukhatme, G.S., 2002. Vision-based autonomous landing of an unmanned aerial vehicle. In Robotics and automation, 2002. Proceedings. ICRA'02. IEEE international conference on (Vol. 3, pp. 2799-2804). IEEE.
- [20] Scaramuzza, D., Achtelik, M.C., Doitsidis, L., Friedrich, F., Kosmatopoulos, E., Martinelli, A., Achtelik, M.W., Chli, M., Chatzichristofis, S., Kneip, L. and Gurdan, D., 2014. Vision-controlled micro flying robots: from system design to autonomous navigation and mapping in GPS-denied environments. IEEE Robotics & Automation Magazine, 21(3), pp.26-40.
- [21] Meier, L., Tanskanen, P., Heng, L., Lee, G.H., Fraundorfer, F. and Pollefeys, M., 2012. PIXHAWK: A micro aerial vehicle design for autonomous flight using onboard computer vision. Autonomous Robots, 33(1-2), pp.21-39.
- [22] Kendoul, F., Fantoni, I. and Nonami, K., 2009. Optic flow-based vision system for autonomous 3D localization and control of small aerial vehicles. Robotics and Autonomous Systems, 57(6-7), pp.591-602.
- [23] Ryan, A., Zennaro, M., Howell, A., Sengupta, R. and Hedrick, J.K., 2004, December. An overview of emerging results in cooperative UAV control. In Decision and Control, 2004. CDC. 43rd IEEE Conference on (Vol. 1, pp. 602-607). IEEE.
- [24] Schneiderman, R., 2012. Unmanned drones are flying high in the military/aerospace sector [Special reports]. IEEE Signal Processing Magazine, 29(1), pp.8-11.
- [25] Avola, D., Foresti, G.L., Martinel, N., Micheloni, C., Pannone, D. and Piciarelli, C., 2017, August. Aerial video surveillance system for smallscale UAV environment monitoring. In Advanced Video and Signal Based Surveillance (AVSS), 2017 14th IEEE International Conference on (pp. 1-6). IEEE.
- [26] Horton, R., Cano, E., Bulanon, D. and Fallahi, E., 2017. Peach flower monitoring using aerial multispectral imaging. Journal of Imaging, 3(1), p.2.
- [27] Vanegas, F., Bratanov, D., Powell, K., Weiss, J. and Gonzalez, F., 2018. A novel methodology for improving plant pest surveillance in vineyards and crops using UAV-based hyperspectral and spatial data. Sensors, 18(1), p.260.
- [28] Albani, D., IJsselmuiden, J., Haken, R. and Trianni, V., 2017, August. Monitoring and mapping with robot swarms for agricultural applications. In Advanced Video and Signal Based Surveillance (AVSS), 2017 14th IEEE International Conference on (pp. 1-6). IEEE.
- [29] Chen, N., Chen, Y., Song, S., Huang, C.T. and Ye, X., 2016, October. Smart urban surveillance using fog computing. In Edge Computing (SEC), IEEE/ACM Symposium on (pp. 95-96). IEEE.
- [30] Chen, N., Chen, Y., Blasch, E., Ling, H., You, Y. and Ye, X., 2017, November. Enabling smart urban surveillance at the edge. In Smart Cloud (SmartCloud), 2017 IEEE International Conference on (pp. 109-119). IEEE.
- [31] P. Dollár, Z. Tu, P. Perona, and S. Belongie, "Integral channel features," 2009.
- [32] N. Dalal and B. Triggs, "Histograms of oriented gradients for human detection," in Computer Vision and Pattern Recognition, 2005. CVPR 2005. IEEE Computer Society Conference on, vol. 1. IEEE, 2005, pp. 886–893.
- [33] P. F. Felzenszwalb, R. B. Girshick, and D. McAllester, "Cascade object detection with deformable part models," in Computer vision and pattern recognition (CVPR), 2010 IEEE conference on. IEEE, 2010, pp. 2241– 2248.
- [34] Teutsch, M.; Kruger, W., "Detection, Segmentation, and Tracking of Moving Objects in UAV Videos," Advanced Video and Signal-Based Surveillance (AVSS), 2012 IEEE Ninth International Conference on , vol., no., pp.313,318, 18-21 Sept. 2012.

- [35] A. Krizhevsky, I. Sutskever, and G. E. Hinton, "Imagenet classification with deep convolutional neural networks," in Advances in neural information processing systems, 2012, pp. 1097–1105.
- [36] R. Girshick, J. Donahue, T. Darrell, and J. Malik, "Rich feature hierarchies for accurate object detection and semantic segmentation," in Proceedings of the IEEE conference on computer vision and pattern recognition, 2014, pp. 580–587.
- [37] R. Girshick, "Fast R-CNN," in Proceedings of the IEEE international conference on computer vision, 2015, pp. 1440–1448.
- [38] J. Redmon and A. Farhadi, "Yolo9000: better, faster, stronger," arXiv preprint arXiv:1612.08242, 2016.
- [39] Han, S., Pool, J., Tran, J. and Dally, W., 2015. Learning both weights and connections for efficient neural network. In Advances in neural information processing systems (pp. 1135-1143).
- [40] Han, S., Mao, H. and Dally, W.J., 2015. Deep compression: Compressing deep neural networks with pruning, trained quantization and huffman coding. arXiv preprint arXiv:1510.00149.
- [41] Hinton, G., Vinyals, O. and Dean, J., 2015. Distilling the knowledge in a neural network. arXiv preprint arXiv:1503.02531.
- [42] Bonomi, F., Milito, R., Zhu, J. and Addepalli, S., 2012, August. Fog computing and its role in the internet of things. In Proceedings of the first edition of the MCC workshop on Mobile cloud computing (pp. 13-16). ACM.
- [43] Allaire, F.C., Tarbouchi, M., Labonté, G. and Fusina, G., 2008. FPGA implementation of genetic algorithm for UAV real-time path planning. In Unmanned Aircraft Systems (pp. 495-510). Springer, Dordrecht.
- [44] Christopherson, H., Pickell, W., Koller, A., Kannan, S. and Johnson, E., 2004, September. Small adaptive flight control systems for UAVs using FPGA/DSP technology. In AIAA 3rd" Unmanned Unlimited" Technical Conference, Workshop and Exhibit (p. 6556).
- [45] Kok, J., Gonzalez, L.F. and Kelson, N., 2013. FPGA implementation of an evolutionary algorithm for autonomous unmanned aerial vehicle onboard path planning. IEEE transactions on evolutionary computation, 17(2), pp.272-281.
- [46] T.-Y. Lin, P. Dollár, R. Girshick, K. He, B. Hariharan, and S. Belongie, "Feature pyramid networks for object detection," arXiv preprint arXiv: 1612.03144, 2016.
- [47] K. He, X. Zhang, S. Ren, and J. Sun, "Deep residual learning for image recognition," in Proceedings of the IEEE conference on computer vision and pattern recognition, 2016, pp. 770–778.
- [48] Deng, J., Dong, W., Socher, R., Li, L.J., Li, K. and Fei-Fei, L., 2009, June. Imagenet: A large-scale hierarchical image database. In Computer Vision and Pattern Recognition, 2009. CVPR 2009. IEEE Conference on (pp. 248-255). Ieee.
- [49] T. Chen, M. Li, Y. Li, M. Lin, N. Wang, M. Wang, T. Xiao, B. Xu, C. Zhang, and Z. Zhang, "Mxnet: A flexible and efficient machine learning library for heterogeneous distributed systems," arXiv preprint arXiv:1512.01274,2015.