Maximizing Road Capacity Using Cars that Influence People

Daniel A. Lazar¹, Kabir Chandrasekher², Ramtin Pedarsani¹, and Dorsa Sadigh³

¹Electrical and Computer Engineering, University of California, Santa Barbara ²Electrical Engineering, Stanford University ³Computer Science & Electrical Engineering, Stanford University

Abstract—The emerging technology enabling autonomy in vehicles has led to a variety of new problems in transportation networks, such as planning and perception for autonomous vehicles. Other works consider social objectives such as decreasing fuel consumption and travel time by platooning. However, these strategies are limited by the actions of the surrounding human drivers. In this paper, we consider *proactively* achieving these social objectives by influencing human behavior through planned interactions. Our key insight is that we can use these social objectives to design local interactions that influence human behavior to achieve these goals. To this end, we characterize the increase in road capacity afforded by platooning, as well as the vehicle configuration that maximizes road capacity. We present a novel algorithm that uses a low-level control framework to leverage local interactions to optimally rearrange vehicles. We showcase our algorithm using a simulated road shared between autonomous and human-driven vehicles, in which we illustrate the reordering in action.

I. INTRODUCTION

In recent years, the field of autonomous driving has experienced significant advances in the design of planning and perception algorithms [1]–[8]. However, such techniques mainly consider a single autonomous vehicle without actually studying its societal effects such as its impact on commuter delay. On the other hand, recent work in transportation study how autonomous vehicles can achieve broader objectives such as increasing fuel efficiency and decreasing latency through techniques such as platooning [9]–[14]. The mobility benefits of platooning autonomous or semi-autonomous vehicles have been largely studied in the literature for both freeway networks [15]–[19] and urban networks [11], [20]. Another line of work has focused on designing efficient scheduling policies at intersections by leveraging the autonomy of vehicles and their communication capabilities [21]-[26]. While previous techniques are quite valuable at solely studying local or global level properties, the two paradigms can actively influence each other. This emphasizes the urgency and importance of understanding the interactions between humans and autonomous vehicles on shared roads as well as the global effects of these interactions. For example, autonomous vehicles can stabilize traffic flow by damping shock waves in congested roads [27]-[30]. However, previous techniques do not *proactively* create the circumstances that would enable them to positively impact these societal objectives: cars do

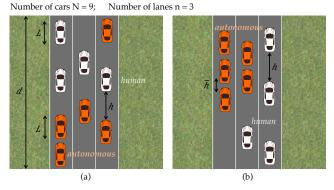


Fig. 1: Road shared by autonomous (orange) and human-driven (white) cars.

not go out of their way to platoon, and they do not find congested traffic to stabilize.

Our key insight is that we need to actively influence human behavior by designing local interactions informed by desirable societal objectives for the shared road.

For instance, by anticipating a human's impatient response, an autonomous vehicle can influence a human driver to switch lanes by slowing down in front of them [31]. Leveraging this insight, we plan to develop algorithms for *interaction-aware* and *socially-aware* autonomous vehicles that actively design their environments to reflect the most socially advantageous configurations. Specifically, in this work, we design algorithms for autonomous cars to maximizes the road capacity. They achieve this via a sequence of interactions with human drivers to reorder the vehicles on the road in order to platoon as much as possible. For instance, as shown in Fig. 1, if all autonomous cars (orange cars) on a road take interactive local actions that enforce human-driven cars (white cars) to open up some space, the autonomous cars can then leverage the opportunity to form a platoon (Fig. 1 (b)).

In this work, we build on notions of road capacity on shared roads [12] to include the idea of optimal lane allocation and vehicle ordering within a lane. We then provide theoretical results on the structure and qualities of the optimal solution. We demonstrate that the optimal allocation and ordering can practically be achieved using state-of-the-art interaction-aware controllers [2]. Our contributions in this paper are summarized as follows:

· Leveraging local interactions between autonomous and

human-driven cars to modify the road configuration in open loop to an optimal configuration.

- Precisely characterizing the optimal vehicle reordering and the price of no control, which quantifies the benefits of our algorithm.
- Implementing the controller for a mixed autonomy setting via simulation showing tight agreement with our theoretical results.

We defer proofs of all theoretical results to the appendix.

II. RUNNING EXAMPLE

In this section, we introduce a running example that describes an instance of the problem of our interest. Imagine a road shown in Fig. 1 shared by autonomous and humandriven cars. The orange cars represent autonomous cars, and the white cars represent human-driven cars.

The vehicles, autonomous or human-driven, probabilistically arrive at any of the three lanes 1, 2, 3 (where lane 1 is the leftmost lane). As we will discuss throughout the paper, the vehicles keep a headway between each other, and this headway is much smaller if two autonomous cars are following each other, i.e., $\bar{h} < h$. This reduced headway is described by the term *platooning*, which intuitively means that autonomous cars, unlike human-driven cars, are capable of coordinating with each other and driving close to each other to save space and energy.

Our goal in this work is to start with a road configuration as shown in Fig. 1 (a) and plan for the autonomous cars to navigate intelligently for the goal of converging to a configuration similar to that of Fig. 1 (b).

We theoretically construct the most efficient road configuration based on an optimal vehicle lane assignment and ordering problem and study its properties. In addition, to achieve this optimal configuration, we leverage local interactionaware controllers for autonomous cars. As shown in previous work [2], the autonomous vehicle can indirectly *affect* a human-driven car to take desirable actions that result in the ideal road configuration. In constructing these configurations, we assume that the heavy, local optimizations are solved in a distributed fashion (separately by each vehicle), and that a central controller exists which functions only to send and receive simple messages to coordinate actions among vehicles.

III. FORMALISM

Our goal in this paper is to leverage the low level interactions between autonomous and human-driven cars to arrange the vehicles in a fashion that is desirable from the road network's perspective. To achieve this goal, we plan to answer two questions:

 Assuming autonomous and human-driven vehicles can reorder themselves from any configuration to another (for example from Fig. 1 (a) to Fig. 1 (b)), what is the optimal configuration for the network? 2) How can we leverage the capability of autonomous cars to enforce this configuration?

To study this problem, we first discuss road *capacity* as a desirable property for the road network. Road capacity has been used as a common measure to be optimized for a desirable traffic network [20], [32]. We model road capacity in mixed autonomy as in our previous works [12], [13]

To model road capacity, we consider how many vehicles can be packed onto a road, with all vehicles traveling at nominal velocity and respecting their reaction time constraints. To this end, each car has a certain headway in front of it depending on the type of the car, as well as the type of the car it follows. In this model motivated by previous work in capacity modeling [12], [20], [32], [33], we assume that human-driven cars follow all vehicles at a distance of h and autonomous cars follow other autonomous cars by a distance of \bar{h} (typically $\bar{h} < h$) and follow human-driven cars with a distance of h (as shown in Fig. 1 (a)). Note that these quantities will vary by road as they depend on the nominal speed on that road. Further, the capacity on a road depends on the ordering of the vehicles on the road; we assume vehicle types are determined as the result of a Bernoulli process.

We consider the capacity on a multi-lane road to be the sum of capacities of each lane. To find lane capacity, we first find the average headway, which is a function of the *level of autonomy* of the lane, defined as $\alpha_i = \frac{y_i}{x_i+y_i} \in [0, 1]$, where x_i and y_i are respectively the volume of human-driven and autonomous vehicles in lane *i*. For instance, the level of autonomy for the leftmost lane in Fig. 1 (a) is $\alpha_1 = \frac{2}{4}$.

Let h_j be the headway in front of vehicle j, and let H_N be the total expected headway for N vehicles on road i. Then, using linearity of expectation and the Bernoulli assumption, $H_N = \sum_{j=1}^{N-1} \mathbb{E}[h_j] = (N-1)(\alpha_i^2 \bar{h} + (1-\alpha_i^2)h).$

If each vehicle has length L, then as the number of vehicles N increases, the average space taken by a vehicle approaches $\alpha_i^2 \bar{h} + (1 - \alpha_i^2)h + L$. The capacity is the number of vehicles that can be fit on a lane of length d, so

$$c(\alpha_i) = \frac{d}{\alpha_i^2 \bar{h} + (1 - \alpha_i^2)h + L} = \frac{d}{k_1 - \alpha_i^2 k_2} , \quad (1)$$

where we define two constants $k_1 \triangleq L + h$ and $k_2 \triangleq h - \bar{h}$, and $k_1 > k_2$. Note that throughout the paper we consider same parameters, d, h, \bar{h}, L , for all the lanes.

Upper Bound on Capacity. If we do not assume that the vehicles will arrive from some Bernoulli process and instead allow some arbitrary process to determine the ordering of the vehicles, the capacity model described above will no longer be accurate. Though the specific form of the capacity function will depend on the ordering, we define a capacity model that serves as an upper bound on the capacity for any ordering. This upper bound corresponds to the situation in which all autonomous cars are ordered optimally, meaning they are all adjacent and can form one long platoon.

In this case, each autonomous car has a short headway \bar{h} and each human-driven vehicle has headway h, yielding the average headway $\alpha_i \bar{h} + (1 - \alpha_i)h$. This results in the following capacity function:

$$c^{UB}(\alpha_i) = \frac{d}{\alpha_i \bar{h} + (1 - \alpha_i)\bar{h} + L} = \frac{d}{k_1 - \alpha_i k_2} . \quad (2)$$

Since for all *i* lanes $\alpha_i \in [0, 1]$, it is clear that $c^{UB}(\alpha_i) \ge c(\alpha_i)$. Further, c^{UB} serves as a tight upper bound with regards to vehicle ordering with a large number of vehicles.

A. Characterizing Optimal Lane Assignment and Ordering

We now pose optimization problems for vehicle lane choice when operating at capacity, under the capacity models in (1) and (2). We also provide theoretical results pertaining to the optimal lane assignment and attendant total road capacities. **Optimal Lane Assignment and Ordering.** Assuming that the autonomy level for each lane α_i is chosen by a system operator, we now describe the high-level optimal lane assignment problem that maximizes the total capacity of the road.

Here we consider a multi-lane road to have a total capacity that is the sum of the capacity of each lane. All lane parameters will be the same, and the only difference between capacities in the lanes is due to different lane levels of autonomy α_i .

Let $\bar{\alpha}$ denote the overall autonomy level on the road, *i.e.* the fraction all cars that are autonomous. Further, let $\boldsymbol{\alpha} = [\alpha_1, \dots, \alpha_n]^T$. Then, we define

$$C(\boldsymbol{\alpha}) \triangleq \sum_{i=1}^{n} c(\alpha_i) , \qquad (3)$$

$$G(\boldsymbol{\alpha}) \triangleq \sum_{i=1}^{n} (\alpha_i - \bar{\alpha}) c(\alpha_i) .$$
(4)

The social planner's optimization problem is as follows:

$$\boldsymbol{\alpha}^* = \arg \max_{\boldsymbol{\alpha}} C(\boldsymbol{\alpha}) \tag{5}$$

s.t.
$$G(\boldsymbol{\alpha}) = 0$$
, (6)

where $\alpha_i \in [0, 1]$ for all lanes and (6) constrains the solution to have overall autonomy level equal to $\bar{\alpha}$, the autonomy level of the traffic feeding the road. To see this, observe that $\sum_{i=1}^{n} \alpha_i c(\alpha_i)$ is the sum of autonomous cars on all lanes and has to be equal to $\bar{\alpha} \sum_{i=1}^{n} c(\alpha_i)$, which implies (6). Moreover, note that all the lanes have the same length, i.e. $d_i = d$; thus, we implicitly assume that lane utilization is at capacity.

Theorem 1: Consider an optimization problem of the form (5). Any solution will have at most one lane with mixed autonomy, *i.e.* at most one lane with $\alpha_i \in (0, 1)$.

Remark 1: This theorem formalizes the intuition that mixing autonomous and regular cars only decreases capacity, as it lessens the likelihood of adjacent autonomous vehicles, the condition necessary for platooning.

Now that we have information that narrows down the set of possible solutions, we can derive a closed-form expression for optimal lane assignment, as expressed in the following theorem.

Theorem 2: Let $\boldsymbol{\alpha}^* = [\alpha_1^*, \ldots, \alpha_n^*]^T$ be an optimum of (5), with autonomy levels ordered in decreasing order. Let *m* denote the last lane with full autonomy, *i.e.* $m = \max i$ s.t. $\alpha_i^* = 1$, where m = 0 implies that there are no lanes with full autonomy. Then,

$$m = \lfloor \frac{\bar{\alpha}n(k_1 - k_2)}{k_1 - \bar{\alpha}k_2} \rfloor$$

Remark 2: One can also derive a closed-form expression for α_{m+1}^* by solving a quadratic equation, but for the sake of brevity we omit this result.

After characterizing the optimal solution to (5), we now describe the lane assignment that minimizes total capacity. This will be used to characterize the cost of declining to optimally route vehicles, which is developed in Section III-C.

Proposition 1: Let α_* denote the worst-case lane assignment, corresponding to the minimum sum of capacities:

$$\boldsymbol{\alpha}_* = \operatorname{argmin} C(\boldsymbol{\alpha}) \text{ s.t. (6)}.$$

Then, $\boldsymbol{\alpha}_* = \mathbb{1}_n^T \bar{\boldsymbol{\alpha}}$ and $C(\boldsymbol{\alpha}_*) = nc(\bar{\boldsymbol{\alpha}})$, where $\mathbb{1}_n$ is the row vector of ones of length *n*.

See Appendix VI-C for a sketch of the proof. Intuitively, the worst-case lane assignment is when all lanes have autonomy level equal to the overall autonomy level. This means that any perturbation from uniform autonomy level allows benefits from platooning.

Upper Bound on Capacity Under Optimal Ordering. Using the upper bound capacity in (2), we now formulate an optimization problem to find the theoretical maximum capacity on a road with n lanes, with autonomy level $\bar{\alpha}$.

For reasons of readability, we use $\boldsymbol{\beta}$ when discussing autonomy levels that are solutions to the upper bound capacity maximization. As before, let $C^{UB}(\boldsymbol{\beta}) \triangleq \sum_{i=1}^{n} c^{UB}(\beta_i)$ and $G^{UB}(\boldsymbol{\beta}) \triangleq \sum_{i=1}^{n} (\beta_i - \bar{\alpha}) c^{UB}(\beta_i)$. The optimization problem is then:

$$\max_{\boldsymbol{\beta}} C^{UB}(\boldsymbol{\beta}) \tag{7}$$

t.
$$G^{UB}(\boldsymbol{\beta}) = 0$$
, (8)
 $\boldsymbol{\beta}_i \in [0, 1] \ \forall \ i$

We next present a lemma showing that the total capacity when using the upper bound on capacity is invariant to lane assignment.

s

Proposition 2: Any feasible solution to (7) has cost $nc^{UB}(\bar{\alpha})$.

This proposition follows from the ordering-invariant nature of the capacity upper bound. One can also construct a proof similar to that of Proposition 1.

Remark 3: Given that all feasible lane assignments have

the same total capacity, there are two notable lane assignments to consider. One is the uniform assignment, $\beta^* = [\bar{\alpha}, ..., \bar{\alpha}]^T$. Another is is the assignment with a maximum of one mixed lane, such as the one developed in Theorem 2 for the original capacity function. In this case, there will be same number of purely autonomous lanes, which is apparent from the proof of the theorem. However, the level of autonomy in the mixed lane will differ from that in the solution to (5). Again, for brevity we do not state the closed-form solution for this autonomy level, but it can be found by manipulating the constraint (8).

B. Local Interaction on Shared Roads

Now that we have discussed optimal vehicle arrangement, we address the second question of our interest, i.e., *how can we leverage the capability of autonomous cars to enact this optimal arrangement?*

The solution of the optimal lane assignment problem provides an optimal level of autonomy α^* based on the model of road capacity as we have discussed so far. Since the cars are driving on shared roads, we leverage the power of autonomous cars to enforce this level of autonomy by allowing them to navigate intelligently on the road.

The autonomous cars in each lane can take actions that *affect* the behavior of the human-driven cars. For instance, they can cause humans to change lanes, slow down, or speed up. These local actions can in fact create a reordering of the vehicles. Our goal is to intelligently create such reorderings in order to get closer to the optimal capacity for the road. In this section, we discuss how to initiate this local reordering.

We model the local interactions between one autonomous car and one human-driven car as a dynamical system: $x^{t+1} = f(x^t, u_A^t, u_H^t)$, where the states of the world x^t evolve based on the actions of the human-driven car u_H^t and the autonomous car u_A^t . Our goal in these local interactions is to design a controller for the autonomous car, i.e., $u_A^*(u_H^*)$, that not only achieves reaching its destination but also can affect the actions of the human-driven car. In other words, it can target specific reactions from the human-driven car. We follow the work of Sadigh et al. [2] to design such controllers by formulating the problem as a nested optimization:

$$u_A^* = \arg \max_{u_A} R_A(x, u_A, u_H^*(x, u_A)) .$$
 (9)

Here R_A denotes the autonomous car's reward function which, if optimized, outputs a sequence of actions for the autonomous car u_A^* . We assume this reward function is a combination of objectives such as avoiding collisions, keeping distance to the road boundaries, and the vehicle reaching its goal. Specific goals, such as influencing humans to switch lanes, also appear in R_A .

The optimization in 9 depends on a model of the human driving behavior that outputs u_H^* . In this work, we model

humans as agents who optimize their own reward function:

$$u_H^* = \arg \max_{u_H} R_H(x, u_A^*, u_H)$$
 (10)

Similarly, this reward function encodes the goals and objectives of the human-driven car such as collision avoidance or keeping a certain velocity and heading. The specific formulation of both R_H and R_A can be found in [3]. The reward R_H is usually learned from demonstration via techniques such as inverse reinforcement learning (IRL) [34]– [36], in which trajectories of human driving are collected in an offline setting and R_H is then computed based on the collected trajectories.

We note that optimizing the autonomous car's reward function R_A (as in (9)) can implicitly *manipulate* the actions of the human-driven car. Similarly, the actions of the humandriven car can influence the autonomous vehicle's actions. To avoid infinite regress from this endless recursion, we approximate this interaction using a Stackelberg (leaderfollower) game [37], where we assume the autonomous car plays first influencing the human driver, while the human driver *observes* actions taken by the autonomous vehicle. In practice, this approximation accurately reflects observed behavior since the autonomous vehicles replans repeatedly using a model predictive controller [2].

Though in theory this controller can be extended to autonomous vehicles influencing multiple humans in the presence of other autonomous vehicles, the nested optimization in (9) is very computationally intensive. We therefore limit our scheme to have each autonomous vehicle take into account its influence over a single human driver, while treating the actions of other drivers, as well as the actions of other autonomous vehicles, as fixed with respect to the autonomous vehicle's actions.

Through this interaction between an autonomous car and a human-driven car (9), we can intelligently design reward functions for the autonomous car R_A , which then leads to actions from the autonomous car u_A^* that help the vehicle navigate for more efficient road usage by affecting the actions of the human-driven car u_H^* . We refer to the human influenced as being *paired* with the autonomous vehicle.

C. Cost of lack of planning

We have now discussed how one can solve the optimal lane assignment problem, as well as how local interactions affect the actions of the human-driven car. Before presenting our simulation results, we first present theoretical limits on how much performance can be improved by optimally assigning lanes and optimally reordering in the mixed lane. This will allow us to gauge the efficacy of our control scheme, as well as judge when it is worthwhile to attempt more difficult vehicle manipulation. We do this by examining the magnitude of potential gains that can be achieved by these more complicated maneuvers. To this end, we introduce the following two quantities: Definition 1: The price of negligence, denoted Λ , is the maximum ratio between road capacity at optimal vehicle arrangement on a road to capacity at the worst-case lane assignment. This is formalized as follows:

$$\Lambda = \max_{\bar{\alpha}, n, L, h, \bar{h}} \frac{C^{UB}(\boldsymbol{\beta}^*)}{C(\boldsymbol{\alpha}_*)}$$

s.t. feasible network parameters.

Remark 4: Note that worst-case lane assignment in the denominator above maintains the Bernoulli assumption, *i.e.* not considering worst-case car ordering. Under worst-case ordering, autonomous and human-driven cars would be interleaved, unlike the assumption leading to the capacity model in (1).

Definition 2: The price of no control, denoted Γ , is the maximum ratio between road capacity at optimal vehicle ordering on a road and road capacity at best-case vehicle lane assignment without reordering. This is formalized as

$$\Gamma = \max_{\bar{\alpha}, n, L, h, \bar{h}} \frac{C^{UB}(\boldsymbol{\beta}^*)}{C(\boldsymbol{\alpha}^*)}$$

s.t. feasible network parameters.

With this in mind, we present our bounds on these quantities. *Theorem 3:* The *price of negligence* is bounded by

$$\Lambda \leq 2 \frac{L+h-\sqrt{(L+h)(L+\bar{h})}}{h-\bar{h}} \leq 2$$

and the price of no control is bounded by

$$\Gamma \leq \frac{2n(L+h)}{(2n-1)(L+h) + \sqrt{(L+h)(L+\bar{h})}} \leq \frac{2n}{2n-1} \, .$$

Remark 5: The derived upper bounds on Λ and Γ are achieved by setting vehicle length *L* and short headway \bar{h} to 0. Intuitively, the gain due to platooning increases as the space taken up by a platoon decreases.

Remark 6: Note that $\Gamma \leq \Lambda$, with equality when n = 1. This is because when there is only one lane, there is no gain from optimal lane assignment.

The implications of the upper bounds on price of negligence and price of no control are perhaps surprising. This means that if vehicle type is decided by a Bernoulli process, optimally ordering the vehicles will result in at most a factor of 2 increase in capacity. In a more realistic scenario, consider $L = 4, h = 30, \bar{h} = 11$. Then, $\Lambda \le 1.202$, meaning that the maximum possible improvement is approximately 20%.

Note that a 20% increase in capacity may yield far more than a 20% improvement in road latency. For example, a fourth-order polynomial is commonly used in traffic literature to describe the relationship between vehicle flow on a road and the road's latency. Consider, as in [38, Ch. 13], road latency of the form $\ell(x) = t^0 [1 + \rho(\frac{x}{c'})^{\sigma}]$, where x is the volume of traffic on the road, c' is the "practical capacity", t^0 is the free-flow travel time, and ρ and σ are typically 0.15 and 4, respectively. Using this model, under a given traffic flow, a 20% increase in capacity leads to a 50% reduction in

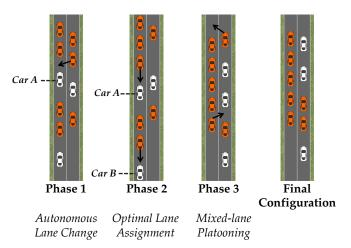


Fig. 2: Phase 1: Autonomous vehicles follow optimal lane assignment. Here, the acting autonomous car pairs with human-driven car A. Phase 2: Autonomous vehicles influence humans to follow optimal lane assignment. Here, the acting autonomous cars pair with the human-driven cars A & B. Phase 3: Autonomous vehicles platoon in the mixed lane.

latency due to congestion. In high congestion, this results in a large decrease in total latency.

IV. ACHIEVING OPTIMAL CONFIGURATION

In this section we describe our algorithm for approaching the capacity increases yielded from the optimal lane assignment and optimal vehicle ordering. We describe our algorithm and discuss the theoretical upper bound for performance at each stage. Below is a summary of the policy:

- Phase 0: Cars are initialized in an intermixed configuration and ordering in all lanes is determined by a Bernoulli process with parameter *α*.
- Phase 1: Autonomous vehicles follow optimal lane assignment.
- Phase 2: Autonomous vehicles *influence* human drivers in local interactions to follow optimal lane assignment.
- Phase 3: Autonomous vehicles start platooning in the mixed lane, if one exists.

Note that if we were to terminate the policy at phase 2, we would want the lane assignment to follow the solution to (5). However, if we terminate the policy at phase 3, the optimal lane assignment is the solution to (7). The number of purely autonomous lanes in the solutions are the same (see Remark 3), but the autonomy level in the mixed lanes will differ. We choose the optimistic assignment, which assumes that we can optimally rearrange the vehicles.

A. Phase 1: Autonomous cars follow lane assignment

In this stage, pictured in Fig. 2 (Phase 1), autonomous vehicles switch lanes to satisfy their optimal lane assignment determined by α^* , the ordered solution to (7). The human-driven vehicles are not assumed to follow the optimal lane assignment by the end of this stage.

To accomplish this, each autonomous vehicle can be directed to switch to a specific lane, if there is a strong centralized control with close sensing and communication with the vehicles. This can be accomplished in a decentralized manner as well, if the autonomous vehicles are given a vector of probabilities $q^* = [q_1^* \ q_2^* \ \dots \ q_n^*]^T$ corresponding to α^* , where q_i^* is the probability that an autonomous vehicle is assigned to lane *i*. The vehicles then sample from a generalized Bernoulli distribution with parameter q^* to determine which lane to inhabit.

However the desired lane is selected, in the process of switching lanes, each autonomous vehicle will determine its action by performing the nested optimization in (9) while including behavior of the human-driven vehicles in their path. This pairing allows the autonomous car to model the human's responses, allowing it to merge even when there is not a large space for it, by relying on trailing human-driven vehicles slowing down in response to the autonomous car.

B. Phase 2: Autonomous cars influence human lane choice

This phase takes place only if the solution to (5) yields at least one lane with all autonomous vehicles, *i.e.* $\alpha_1 = 1$. Otherwise, all influence over human-driven cars occurs in the mixed lane, which takes place during Phase 3.

If there are some lanes that under lane assignment have only autonomous vehicles, in this stage the autonomous vehicles in those lanes influence the human-driven vehicles to enforce this solution, as shown in Fig. 2 (Phase 2). Lane-by-lane, starting with lane 1, autonomous cars influence human drivers to leave their lanes. This is done by having each autonomous car check if there is a human-driven vehicle behind it; if so, it pairs with that vehicle and with the goal to influence them to merge rightward. In a decentralized manner, each autonomous vehicle in an autonomous lane monitors its surroundings, and if there are no human-driven vehicles to the left of it, it checks for a human-driven vehicle behind it. If there is one, it influences it to move to the lane on the right.

By the end of this phase, lanes designated as purely autonomous will be so, with all autonomous vehicles in these lane forming long platoons. We expect the total capacity at the end of this phase to compare to the solution of (5).

C. Phase 3: Autonomous cars platoon in the mixed lane

Though the theoretical maximum capacity under the Bernoulli assumption has been achieved at this point, if there is a lane with mixed autonomy, the capacity can be further improved by platooning the vehicles in that lane. If the mixed lane is the only lane with autonomous vehicles, i.e., $\forall i$, $\alpha_i^* < 1$, then autonomous vehicles can pair with human-driven cars behind them, leading them out of the lane, until they reach another autonomous car and platoon with it.

However, if there is a lane with full autonomy, this scheme can be more easily achieved through a series of swaps, as seen in Fig. 2 (Phase 3). If there is a lone autonomous vehicle, it can merge into the adjacent full-autonomy lane, and another car can exit the lane to join a platoon in the mixed lane. The exiting vehicle can do this by pairing with the human-driven vehicle behind the vehicle it wants to platoon with, so that it

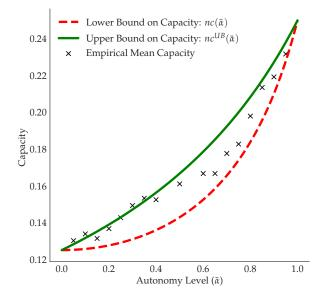


Fig. 3: **Capacity with Local Interactions**. The achieved capacity at various autonomy levels plotted against the achievable capacity with optimal local interactions (green) and baseline capacity without any local interaction.

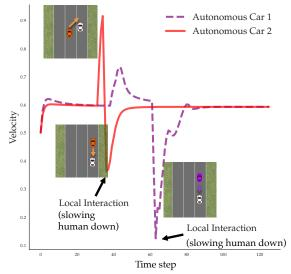


Fig. 4: **Timing of Local Interactions**. The variation in velocity of two autonomous vehicles (purple and red), each influencing a human to merge lanes. The spikes indicate an autonomous vehicle accelerating to move in front of a human, and the dips indicate the autonomous vehicles slowing down to influence the human to merge away.

will not be too cautious in switching lanes. Alternatively, the vehicle to be platooned with can slow down, and the merging vehicle will move in front of it.

By the end of this phase, total capacity will be lower bounded by the optimal capacity in (5), and upper bounded by the optimum of (7).

In this section, we discuss our autonomous driving simulation framework and compare the results of the simulation to the theoretical bounds established in Section III-A.

D. Experimental Setup

We simulate a two-lane road with 20 vehicles, at varying levels of autonomy. To determine vehicle arrangement at the start of the simulation, we create a population with desired number of vehicles of each type, shuffle it, then randomly place the vehicles into lanes, ensuring that each lane has the same number of vehicles. This begins phase 0, in which cars are intermixed as the result of a Bernoulli process. Human-driven cars are simulated as agents optimizing a reward function, specifically the rewards in [2].

E. Driving Simulator

We use a simple point-mass model for the dynamics of each vehicle, where the state of the system is: $x = [x \ y \ \theta \ v]^{\top}$. x, y represent the coordinates of the vehicle on the road, θ is its heading, and v is its velocity. We assume two control inputs $u = [u_1 \ u_2]$ each representing the steering angle and the acceleration of the vehicle. We then represent the dynamics of each vehicle as the following, where γ is the friction coefficient:

 $[\dot{x} \ \dot{y} \ \dot{\theta} \ \dot{v}] = [v \cdot \cos(\theta) \quad v \cdot \sin(\theta) \quad v \cdot u_1 \quad u_2 - \gamma \cdot v].$

F. Simulation Results

Recall the situation of Fig. 1 and note that our goal is to start in a configuration similar to the left side and end in a situation such as the right. Noting our theoretical upper and lower bounds on the effects of lane choice and ordering, we show in Fig. 3 the results of the mid-level optimization and compare it to the earlier derived upper and lower bounds. Constrained the computationally intensive nested optimization (9), we simulate 200 time steps using a setup with 20 cars at varying autonomy levels. As expected, each run lies between the two curves. We note that the few data points which exceed the upper bound are because the upper bound includes the headway of the frontmost vehicles - this is a good approximation for a large number of vehicles, but the simulation includes only 20. Note also that at lower levels of autonomy, the data points are closer to the upper bound, whereas at higher levels, the data points are closer to the lower bound. This is due to the fact that the nested optimization is done one car at a time and with only one other car in the network. We illustrate the timing of the local interactions in Fig. 4, noting that when the velocity of the autonomous cars drops dramatically, it indicates a movement intended to influence a human-driven car.

G. Implementation Details

In our implementation of the nested optimization, we used the software package Theano [39], [40] to symbolically compute all Jacobians and Hessians. Theano optimizes the computation graph into efficient C code, which is crucial for real-time applications. In our implementation, each step of our optimization is solved with a horizon length N = 5. We run the large-scale simulations with 20 cars in the network on a cluster using 4 CPU's with a maximum utilization of 36 GB RAM between them. We make the code publicly available here: https://github.com/Stanford-HRI/MultilaneInteractions.

V. DISCUSSION

Summary. We introduce a procedure to connect societal goals for shared roads to low-level interactions designed for autonomous vehicles to influence human drivers. To this end, we provide theoretical guarantees on the potential of optimally assigning lanes and re-ordering to maximize road capacity via platooning. Finally, we implement an algorithm to achieve this reordering.

Limitations. The nested optimization is extremely computationally heavy, and is natural to be run in a distributed setting in which each car runs its own nested optimization. It would be interesting to implement a fully distributed version of the algorithm and compare the results to the current implementation. Additionally, we emphasize that the simulations were not run with real humans, but rather with agents whose reward functions were learned from humans. Each human is, however, different and this could have large impacts on the performance of the algorithm. We plan to address these shortcomings in future work.

Conclusion. We demonstrate the connection between societal objectives and vehicle-level control in transportation networks and design a unifying scheme utilizing both to achieve optimal efficiency in the network.

ACKNOWLEDGEMENT

Some of the computing for this project was performed on the Sherlock cluster. We would like to thank Stanford University and the Stanford Research Computing Center for providing computational resources and support that contributed to these research results. This work was supported in part by NSF grant no. CCF-1755808 and the UC Office of the President, grant no. LFR-18-548175.

REFERENCES

- D. Sadigh, S. S. Sastry, S. A. Seshia, and A. Dragan, "Information gathering actions over human internal state," in 2016 IEEE/RSJ International Conference on Intelligent Robots and Systems (IROS), pp. 66–73, IEEE, 2016.
- [2] D. Sadigh, S. Sastry, S. A. Seshia, and A. D. Dragan, "Planning for autonomous cars that leverage effects on human actions.," in *Robotics: Science and Systems*, 2016.
- [3] D. Sadigh, Safe and Interactive Autonomy: Control, Learning, and Verification. PhD thesis, EECS Department, University of California, Berkeley, Aug 2017.
- [4] A. Gray, Y. Gao, J. K. Hedrick, and F. Borrelli, "Robust predictive control for semi-autonomous vehicles with an uncertain driver model," in *Intelligent Vehicles Symposium (IV), 2013 IEEE*, pp. 208–213, IEEE, 2013.
- [5] V. Raman, A. Donzé, D. Sadigh, R. M. Murray, and S. A. Seshia, "Reactive synthesis from signal temporal logic specifications," in *Proceedings of the 18th International Conference on Hybrid Systems: Computation and Control*, pp. 239–248, ACM, 2015.
- [6] M. P. Vitus and C. J. Tomlin, "A probabilistic approach to planning and control in autonomous urban driving," in 2013 IEEE 52nd Annual Conference on Decision and Control (CDC), pp. 2459–2464.
- [7] C. Hermes, C. Wohler, K. Schenk, and F. Kummert, "Long-term vehicle motion prediction," in 2009 IEEE Intelligent Vehicles Symposium, pp. 652–657, 2009.

- [8] R. Vasudevan, V. Shia, Y. Gao, R. Cervera-Navarro, R. Bajcsy, and F. Borrelli, "Safe semi-autonomous control with enhanced driver modeling," in *American Control Conference (ACC)*, 2012, pp. 2896– 2903, IEEE, 2012.
- [9] S. Van De Hoef, K. H. Johansson, and D. V. Dimarogonas, "Fueloptimal centralized coordination of truck platooning based on shortest paths," in *American Control Conference (ACC)*, 2015, pp. 3740–3745, IEEE, 2015.
- [10] A. Adler, D. Miculescu, and S. Karaman, "Optimal policies for platooning and ride sharing in autonomy-enabled transportation," 2016.
- [11] J. Lioris, R. Pedarsani, F. Y. Tascikaraoglu, and P. Varaiya, "Platoons of connected vehicles can double throughput in urban roads," *Transportation Research Part C: Emerging Technologies*, vol. 77, pp. 292–305, 2017.
- [12] D. Lazar, S. Coogan, and R. Pedarsani, "Capacity modeling and routing for traffic networks with mixed autonomy," in 56th Annual Conference on Decision and Control (CDC), IEEE, 2017.
- [13] D. A. Lazar, S. Coogan, and R. Pedarsani, "Routing for traffic networks with mixed autonomy," *arXiv preprint arXiv:1809.01283*, 2018.
- [14] E. Bıyık, D. A. Lazar, R. Pedarsani, and D. Sadigh, "Altruistic autonomy: Beating congestion on shared roads,"
- [15] S. E. Shladover, "Longitudinal control of automated guideway transit vehicles within platoons," *Journal of Dynamic Systems, Measurement, and Control*, vol. 100, no. 4, pp. 302–310, 1978.
- [16] J. Yi and R. Horowitz, "Macroscopic traffic flow propagation stability for adaptive cruise controlled vehicles," *Transportation Research Part C: Emerging Technologies*, vol. 14, no. 2, pp. 81–95, 2006.
- [17] J. Vander Werf, S. Shladover, M. Miller, and N. Kourjanskaia, "Effects of adaptive cruise control systems on highway traffic flow capacity," *Transportation Research Record: Journal of the Transportation Research Board*, no. 1800, pp. 78–84, 2002.
- [18] B. Van Arem, C. J. Van Driel, and R. Visser, "The impact of cooperative adaptive cruise control on traffic-flow characteristics," *IEEE Transactions on Intelligent Transportation Systems*, vol. 7, no. 4, pp. 429–436, 2006.
- [19] G. M. Arnaout and S. Bowling, "A progressive deployment strategy for cooperative adaptive cruise control to improve traffic dynamics," *International Journal of Automation and Computing*, vol. 11, no. 1, pp. 10–18, 2014.
- [20] A. Askari, D. A. Farias, A. A. Kurzhanskiy, and P. Varaiya, "Measuring impact of adaptive and cooperative adaptive cruise control on throughput of signalized intersections," arXiv preprint arXiv:1611.08973, 2016.
- [21] J. Lee and B. Park, "Development and evaluation of a cooperative vehicle intersection control algorithm under the connected vehicles environment," *IEEE Transactions on Intelligent Transportation Systems*, vol. 13, no. 1, pp. 81–90, 2012.
- [22] E. Dallal, A. Colombo, D. Del Vecchio, and S. Lafortune, "Supervisory control for collision avoidance in vehicular networks with imperfect measurements," in 2013 IEEE 52nd Annual Conference on Decision and Control (CDC), pp. 6298–6303, IEEE, 2013.
- [23] D. Miculescu and S. Karaman, "Polling-systems-based control of highperformance provably-safe autonomous intersections," in 53rd IEEE Conference on Decision and Control, pp. 1417–1423, IEEE, 2014.
- [24] A. Colombo and D. Del Vecchio, "Least restrictive supervisors for intersection collision avoidance: A scheduling approach," *IEEE Transactions on Automatic Control*, vol. 60, no. 6, pp. 1515–1527, 2015.
- [25] P. Tallapragada and J. Cortés, "Coordinated intersection traffic management," *IFAC-PapersOnLine*, vol. 48, no. 22, pp. 233–239, 2015.
- [26] Y. J. Zhang, A. A. Malikopoulos, and C. G. Cassandras, "Optimal control and coordination of connected and automated vehicles at urban traffic intersections," in 2016 American Control Conference (ACC), pp. 6227–6232, July 2016.
- [27] C. Wu, A. Kreidieh, E. Vinitsky, and A. M. Bayen, "Emergent behaviors in mixed-autonomy traffic," in *Conference on Robot Learning*, pp. 398– 407, 2017.
- [28] C. Wu, A. M. Bayen, and A. Mehta, "Stabilizing traffic with autonomous vehicles," in 2018 IEEE International Conference on Robotics and Automation (ICRA), pp. 1–7, IEEE, 2018.
- [29] S. Cui, B. Seibold, R. Stern, and D. B. Work, "Stabilizing traffic flow via a single autonomous vehicle: Possibilities and limitations," in

Intelligent Vehicles Symposium (IV), 2017 IEEE, pp. 1336–1341, IEEE, 2017.

- [30] R. E. Stern, S. Cui, M. L. Delle Monache, R. Bhadani, M. Bunting, M. Churchill, N. Hamilton, H. Pohlmann, F. Wu, B. Piccoli, *et al.*, "Dissipation of stop-and-go waves via control of autonomous vehicles: Field experiments," *Transportation Research Part C: Emerging Technologies*, vol. 89, pp. 205–221, 2018.
- [31] D. Sadigh, N. Landolfi, S. S. Sastry, S. A. Seshia, and A. D. Dragan, "Planning for cars that coordinate with people: Leveraging effects on human actions for planning and active information gathering over human internal state," *Autonomous Robots (AURO)*, vol. 42, pp. 1405– 1426, October 2018.
- [32] A. Askari, D. A. Farias, A. A. Kurzhanskiy, and P. Varaiya, "Effect of adaptive and cooperative adaptive cruise control on throughput of signalized arterials," in *Intelligent Vehicles Symposium (IV), 2017 IEEE*, pp. 1287–1292, IEEE, 2017.
- [33] D. Lazar, S. Coogan, and R. Pedarsani, "The price of anarchy for transportation networks with mixed autonomy," in *American Control Conference (ACC)*, IEEE, 2018.
- [34] P. Abbeel and A. Y. Ng, "Apprenticeship learning via inverse reinforcement learning," in *Proceedings of the twenty-first international conference on Machine learning*, p. 1, ACM, 2004.
- [35] S. Levine and V. Koltun, "Continuous inverse optimal control with locally optimal examples," *arXiv preprint arXiv:1206.4617*, 2012.
- [36] B. D. Ziebart, A. L. Maas, J. A. Bagnell, and A. K. Dey, "Maximum entropy inverse reinforcement learning.," in AAAI, vol. 8, pp. 1433– 1438, Chicago, IL, USA, 2008.
- [37] M. J. Osborne and A. Rubinstein, A course in game theory. MIT press, 1994.
- [38] Y. Sheffi, "Urban transportation networks: Equilibrium analysis with mathematical programming methods," 1985.
- [39] J. Bergstra, O. Breuleux, F. Bastien, P. Lamblin, R. Pascanu, G. Desjardins, J. Turian, D. Warde-Farley, and Y. Bengio, "Theano: a CPU and GPU math expression compiler," in *Proceedings of the Python for Scientific Computing Conference (SciPy)*, June 2010. Oral Presentation.
- [40] F. Bastien, P. Lamblin, R. Pascanu, J. Bergstra, I. J. Goodfellow, A. Bergeron, N. Bouchard, and Y. Bengio, "Theano: new features and speed improvements." Deep Learning and Unsupervised Feature Learning NIPS 2012 Workshop, 2012.

VI. APPENDIX

A. Proof of Theorem 1

Assume, for the purpose of contradiction, that there exists a solution α^* to (5) with components α_i^* , $\alpha_j^* \in (0, 1)$, where $i \neq j$. Assume without loss of generality that $\alpha_i \leq \alpha_j$. If $\alpha_i = \alpha_j$, we can construct a new solution with same total capacity in which $\alpha_i \neq \alpha_j$. This is because $\frac{\partial}{\partial \alpha_i} C(\alpha) = \frac{\partial}{\partial \alpha_j} C(\alpha)$ and $\frac{\partial}{\partial \alpha_i} G(\alpha) = \frac{\partial}{\partial \alpha_j} G(\alpha)$, so the autonomy level on road *i* can be decreased by some infinitesimal value ϵ and autonomy level on road *j* increased by ϵ , thereby maintaining the same capacity sum and satisfying the constraint.

Now that we have established an optimal solution with $\alpha_i^* < \alpha_j^*$ with $\alpha_i^*, \alpha_j^* \in (0,1)$, we explore a further perturbation of our solution. We construct a new routing $\hat{\alpha}$ with $\hat{\alpha}_i = \alpha_i^* - \epsilon_1$ and $\hat{\alpha}_j = \alpha_j^* + \epsilon_2$, where $\epsilon_1, \epsilon_2 > 0$ with these unequal infinitesimal perturbations designed such that the constraint remains satisfied. Note that this can be accomplished with nonnegative perturbations as $\frac{\partial}{\partial \alpha_i} G(\alpha) = \frac{k_2 \alpha_i^2 - 2k_2 \alpha_i \bar{\alpha} + k_1}{(k_1 - k_2 \alpha_i^2)^2} > 0$, which is positive since $k_1 > k_2$.

Since we choose the relative scaling of ϵ_1 and ϵ_2 based on their contribution to the constraint function, we can find the relative change in the objective due to the perturbations by the expression

$$\begin{aligned} &\frac{\frac{\partial}{\partial \alpha_{j}}C(\boldsymbol{\alpha})}{\frac{\partial}{\partial \alpha_{j}}G(\boldsymbol{\alpha})} - \frac{\frac{\partial}{\partial \alpha_{i}}C(\boldsymbol{\alpha})}{\frac{\partial}{\partial \alpha_{i}}G(\boldsymbol{\alpha})} \\ &= \frac{2k_{2}\alpha_{j}}{k_{2}\alpha_{j}^{2} - 2k_{2}\alpha_{j}\bar{\boldsymbol{\alpha}} + k_{1}} - \frac{2k_{2}\alpha_{i}}{k_{2}\alpha_{i}^{2} - 2k_{2}\alpha_{i}\bar{\boldsymbol{\alpha}} + k_{1}} > 0 \end{aligned}$$

since $\frac{2k_2\alpha_i}{k_2\alpha_i^2 - 2k_2\alpha_i\bar{\alpha} + k_1} > 0$ and

$$\frac{\partial}{\partial \alpha_i} \frac{2k_2\alpha_i}{k_2\alpha_i^2 - 2k_2\alpha_i\bar{\alpha} + k_1} = \frac{2k_2(k_1 - \alpha^2 k_2)}{(k_2\alpha_i^2 - 2k_2\alpha_i\bar{\alpha} + k_1)^2} > 0 ,$$

as $k_1 > k_2 > 0$. Therefore, the addition of ϵ_2 to α_j increases the objective more than the subtraction of ϵ_1 from α_i decreases it. Then, $C(\hat{\alpha}) > C(\alpha^*)$, so α^* is not an optimum, proving the theorem.

B. Proof of Theorem 2

Assume that $\bar{\alpha} < 1$, so m < n. Let $g(\alpha_i) = (\alpha_i - \bar{\alpha})c(\alpha_i)$. Then using (6),

$$0 = G(\boldsymbol{\alpha}^*) = \sum_{i=1}^n g(\alpha_i^*) = \sum_{i=1}^m g(1) + g(\alpha_{m+1}^*) + \sum_{i=m+2}^n g(0)$$

= $mg(1) + g(\alpha_{m+1}^*) + (n - m - 1)g(0)$.

We can solve for m, giving

$$m = \frac{(k_1 - k_2)(n\bar{\alpha}(k_1 - \alpha_{m+1}^*)k_2 - \alpha_{m+1}^*(k_1 - \alpha_{m+1}^*\bar{\alpha}k_2))}{(k_1 - \alpha_{m+1}^{*2})(k_1 - \bar{\alpha}k_2)}$$

One can show that $\frac{\partial m}{\partial \alpha_{m+1}^*} < 0$. Note that by definition, $\alpha_{m+1}^* \in [0,1)$ (as *m* represents the index of the first lane such that $\alpha_i \neq 1$), so we can bound *m* using these values:

$$\frac{\bar{\alpha}n(k_1 - k_2)}{k_1 - \bar{\alpha}k_2} - 1 < m \le \frac{\bar{\alpha}n(k_1 - k_2)}{k_1 - \bar{\alpha}k_2}$$

Therefore, $m = \lfloor \frac{\bar{\alpha}n(k_1-k_2)}{k_1-\bar{\alpha}k_2} \rfloor$. Note that in the case excluded at the start of the proof, when $\bar{\alpha} = 1$, this expression yields m = n, which is correct. Therefore, this expression is true for $\bar{\alpha} \in [0, 1]$.

C. Proof of Proposition 1

First note that given feasible routing vector $\boldsymbol{\alpha}$, if there exists one element $\alpha_i > \bar{\alpha}$, then there must also exist element $\alpha_j < \bar{\alpha}$. This follows from the fact that $G(\mathbb{1}_n^T \bar{\alpha}) = 0$ and $\frac{\partial}{\partial \alpha_i} G(\boldsymbol{\alpha}) > 0$, as shown in the proof of Theorem 1. Now we can prove the proposition by recursion. The base

Now we can prove the proposition by recursion. The base case is $\boldsymbol{\alpha} = \mathbb{1}_n^T \bar{\alpha}$. For any other feasible routing, there are at most *n* lane autonomy levels α_i not equal to $\bar{\alpha}$. Pick any pair of lanes *i* and *j* such that $\alpha_i > \bar{\alpha} > \alpha_j$ (which, when not in the base case, are guaranteed to exist by the fact above). Then, using the reverse of the mechanism in the proof of Theorem 1, we keep the constraint satisfied while decreasing α_i and increasing α_j , while monotonically decreasing the road capacity. This continues until either $\alpha_i = \bar{\alpha}$, $\alpha_j = \bar{\alpha}$, or both. Now we have a routing vector with lower road capacity than the original, with at most n - 1 lane autonomy levels not equal to $\bar{\alpha}$, proving the proposition.

D. Proof of Theorem 3

To prove the first statement, note that due to Proposition 2, the cost for any feasible routing for the upper bound capacity function is equivalent to $nc^{UB}(\bar{\alpha})$. For given network parameters k_1 and k_2h , we find our price of negligence:

$$\Lambda \leq \max_{\bar{\alpha} \in [0,1]} \frac{nc^{UB}(\bar{\alpha})}{nc(\bar{\alpha})} = \max_{\bar{\alpha} \in [0,1]} \frac{k_1 - \bar{\alpha}^2 k_2}{k_1 - \bar{\alpha} k_2}$$

This term is concave with respect to $\bar{\alpha}$ for $\bar{\alpha} \in [0, 1]$, with maximum at $\bar{\alpha} = \frac{k_1 - \sqrt{k_1^2 - k_1 k_2}}{k_2}$. Plugging this in,

$$\Lambda \le 2 \frac{k_1 - \sqrt{k_1^2 - k_1 k_2}}{k_2} = 2 \frac{L + h - \sqrt{(L + h)(L + \bar{h})}}{h - \bar{h}} \le 2.$$
(11)

To observe (11), note that $k_1 - 2k_2 \le \sqrt{(k_1 - k_2)k_1}$.

For the second statement, first note that if $\bar{\alpha} = 1$, the price of no control would be 1. Since $\Gamma \ge 1$, let us exclude that case. Now, assuming $\bar{\alpha} < 1$ we apply Theorem 1 and Proposition 2:

$$\Gamma \leq \frac{nc^{UB}(\bar{\alpha})}{\sum_{i=1}^{m} c(1) + c(\alpha_{m+1}^{*}) + \sum_{i=m+2}^{n} c(0)} \leq \frac{nc^{UB}(\bar{\alpha})}{c(\alpha_{1}^{*}) + (n-1)c(0)},$$
(12)

where (12) follows from the fact that $\Gamma \ge 1$ and $c(1) > c(\alpha_{m+1}^*) \ge c(0)$ so the denominator is minimized when m = 0 (meaning there are no purely autonomous lanes).

We can then solve $G(\boldsymbol{\alpha}^*) = 0$ to find an expression for $\bar{\boldsymbol{\alpha}}$ as a function of α_1^* , yielding

$$\Gamma \le \frac{n(k_1 - \alpha_1^* k_2)}{n(k_1 - \alpha_1^* k_2) - \alpha_1^* k_2 (1 - \alpha_1^*)}$$

We then consider bounding Γ^{-1} , which we show to be convex.

$$\frac{\partial^2}{\partial \alpha_1^{*2}}(1/\Gamma) = \frac{2k_2(k_1^2 + 3k_1k_2(-1 + \alpha_1^*)\alpha - k_2^2\alpha_1^{*3})}{n(k_1 - \alpha_1^{*2}k_2)^3}$$

The inner term on the numerator is convex for $\alpha_1^* \in [0, 1]$, with second derivative $6k_2(k_1 - \alpha_1^*k_2)$. Its minimum over that interval occurs at $\alpha_1^* = \frac{k_1 - \sqrt{k_1^2 - k_1k_2}}{k_2}$, yielding $\frac{\partial^2}{\partial \alpha_1^{*2}}(1/\Gamma) >$ 0. Solving $\frac{\partial}{\partial \alpha_1^*}(1/\Gamma) = 0$, we find that the minimum of this outer equation also occurs at $\alpha_1^* = \frac{k_1 - \sqrt{k_1^2 - k_1 k_2}}{k_2}$. Using this,

$$\begin{split} \Gamma &\leq \frac{4k_1n^2 - 2n(k_1 + \sqrt{k_1^2 - k_1k_2})}{4k_1n(n-1) + k_2} \\ &= \frac{2n(L+h)}{(2n-1)(L+h) + \sqrt{(L+\bar{h})(L+\bar{h})}} \\ &\leq \frac{2n}{2n-1} \,. \end{split}$$

As k_2 approaches k_1 , the above inequality becomes tight.