# A Neural Model for User Geolocation and Lexical Dialectology

Afshin Rahimi Trevor Cohn Timothy Baldwin School of Computing and Information Systems The University of Melbourne arahimi@student.unimelb.edu.au {t.cohn,tbaldwin}@unimelb.edu.au

### Abstract

We propose a simple yet effective textbased user geolocation model based on a neural network with one hidden layer, which achieves state of the art performance over three Twitter benchmark geolocation datasets, in addition to producing word and phrase embeddings in the hidden layer that we show to be useful for detecting dialectal terms. As part of our analysis of dialectal terms, we release DAREDS, a dataset for evaluating dialect term detection methods.

### 1 Introduction

Many services such as web search (Leung et al., 2010), recommender systems (Ho et al., 2012), targeted advertising (Lim and Datta, 2013), and rapid disaster response (Ashktorab et al., 2014) rely on the location of users to personalise information and extract actionable knowledge. Explicit user geolocation metadata (e.g. GPS tags, WiFi footprint, IP address) is not usually available to third-party consumers, giving rise to the need for geolocation based on profile data, text content, friendship graphs (Jurgens et al., 2015) or some combination of these (Rahimi et al., 2015b,a). The strong geographical bias, most obviously at the language level (e.g. Finland vs. Japan), and more subtly at the dialect level (e.g. in English used in north-west England vs. north-east USA vs. Texas, USA), clearly reflected in language use in social media services such as Twitter, has been used extensively either for geolocation of users (Eisenstein et al., 2010; Roller et al., 2012; Rout et al., 2013; Han et al., 2014; Wing and Baldridge, 2014) or dialectology (Cook et al., 2014; Eisenstein, 2015). In these methods, a user is often represented by the concatenation of their tweets, and the geolocation model is trained on a very small percentage of explicitly geotagged

tweets, noting the potential biases implicit in geotagged tweets (Pavalanathan and Eisenstein, 2015).

Lexical dialectology is (in part) the converse of user geolocation (Eisenstein, 2015): given text associated with a variety of regions, the task is to identify terms that are distinctive of particular regions. The complexity of the task is two-fold: (1) localised named entities (e.g. sporting team names) are not of interest; and (2) without semantic knowledge it is difficult to detect terms that are in general use but have a special meaning in a region.

In this paper we propose a text-based geolocation method based on neural networks. Our contributions are as follows: (1) we achieve state-of-the-art results on benchmark Twitter geolocation datasets; (2) we show that the model is less sensitive to the specific location discretisation method; (3) we release the first broad-coverage dataset for evaluation of lexical dialectology models; (4) we incorporate our text-based model into a network-based model (Rahimi et al., 2015a) and improve the performance utilising both network and text; and (5) we use the model's embeddings for extraction of local terms and show that it outperforms two baselines.

#### 2 Related Work

Related work on Twitter user geolocation falls into two categories: text-based and network-based methods. Text-based methods make use of the geographical biases of language use, and networkbased methods rely on the geospatial homophily of user–user interactions. In both cases, the assumption is that users who live in the same geographic area share similar features (linguistic or interactional). Three main text-based approaches are: (1) the use of gazetteers (Lieberman et al., 2010; Quercini et al., 2010); (2) unsupervised text clustering based on topic models or similar (Eisenstein et al., 2010; Hong et al., 2012; Ahmed et al., 2013); and (3) supervised classification (Ding et al., 2000; Backstrom et al., 2008; Cheng et al., 2010; Hecht et al., 2011; Kinsella et al., 2011; Wing and Baldridge, 2011; Han et al., 2012; Rout et al., 2013), which unlike gazetteers can be applied to informal text and compared to topic models, scales better. The classification models often rely on less than 1% of geotagged tweets for supervision and discretise real-valued coordinates into equalsized grids (Serdyukov et al., 2009), administrative regions (Cheng et al., 2010; Hecht et al., 2011; Kinsella et al., 2011; Han et al., 2012, 2014), or flat (Wing and Baldridge, 2011) or hierarchical k-d tree clusters (Wing and Baldridge, 2014). Network-based methods also use either real-valued coordinates (Jurgens et al., 2015) or discretised regions (Rahimi et al., 2015a) as labels, and use label propagation over the interaction graph (e.g. @-mentions). More recent methods have focused on representation learning by using sparse coding (Cha et al., 2015) or neural networks (Liu and Inkpen, 2015), utilising both text and network information (Rahimi et al., 2015a).

Dialect is a variety of language shared by a group of speakers (Wolfram and Schilling, 2015). Our focus here is on geographical dialects which are spoken (and written in social media) by people from particular areas. The traditional approach to dialectology is to find the geographical distribution of known lexical alternatives (e.g. you, yall and yinz: (Labov et al., 2005; Nerbonne et al., 2008; Gonçalves and Sánchez, 2014; Doyle, 2014; Huang et al., 2015; Nguyen and Eisenstein, 2016)), the shortcoming of which is that the alternative lexical variables must be known beforehand. There have also been attempts to automatically identify such words from geotagged documents (Eisenstein et al., 2010; Ahmed et al., 2013; Cook et al., 2014; Eisenstein, 2015). The main idea is to find lexical variables that are disproportionately distributed in different locations either via model-based or statistical methods (Monroe et al., 2008). There is a research gap in evaluating the geolocation models in terms of their usability in retrieving dialect terms given a geographic region.

We use a text-based neural approach trained on geotagged Twitter messages that: (a) given a geographical region, identifies the associated lexical terms; and (b) given a text, predicts its location.

# 3 Data

We use three existing Twitter user geolocation datasets: (1) GEOTEXT (Eisenstein et al., 2010), (2) TWITTER-US (Roller et al., 2012), and (3) TWITTER-WORLD (Han et al., 2012). These datasets have been used widely for training and evaluation of geolocation models. They are all prepartitioned into training, development and test sets. Each user is represented by the concatenation of their tweets, and labeled with the latitude/longitude of the first collected geotagged tweet in the case of GEOTEXT and TWITTER-US, and the centre of the closest city in the case of TWITTER-WORLD.<sup>1</sup> GEOTEXT and TWITTER-US cover the continental US, and TWITTER-WORLD covers the whole world, with 9k, 449k and 1.3m users, respectively as shown in Figure  $1.^2$ **DAREDS** is a dialect-term dataset novel to this research, created from the Dictionary of American Regional English (DARE) (Cassidy et al., 1985). DARE consists of dialect regions, their terms and meaning.<sup>3</sup> It is based on dialectal surveys from different regions of the U.S., which are then postprocessed to identify dialect regions and terms. In order to construct a dataset based on DARE, we downloaded the web version of DARE, cleaned it, and removed multiword expressions and highly-frequent words (any word which occurred in the top 50k most frequent words, based on a word frequency list (Norvig, 2009). For dialect regions that don't correspond to a single state or set of cities (e.g. South), we mapped it to the most populous cities within each region. For example, within the Pacific Northwest dialect region, we manually extracted the most populous cities (Seattle, Tacoma, Portland, Salem, Eugene) and added those cities to DAREDS as subregions.

The resulting dataset (DAREDS) consists of around 4.3k dialect terms from 99 U.S. dialect regions. DAREDS is the largest standardised dialectology dataset.

# 4 Methods

We use a multilayer perceptron (MLP) with one hidden layer as our location classifier, where the

<sup>&</sup>lt;sup>1</sup>The decision as to how a given user is labeled was made by the creators of the original datasets, and has been preserved in this work, despite misgivings about the representativeness of the label for some users.

 $<sup>^2</sup> The \ datasets \ can be obtained \ from \ https://github.com/utcompling/textgrounder$ 

<sup>&</sup>lt;sup>3</sup>http://www.daredictionary.com/



Figure 1: The geographical distribution of training points in GEOTEXT (left), TWITTER-US (middle) and TWITTER-WORLD (right). Each red point is a training user. The number of training users is 5.6K, 429K and 1.3M in each dataset respectively. Despite the number of training instances being higher in TWITTER-WORLD (right) compared to TWITTER-US (middle), there is greater user density in the case of the latter.

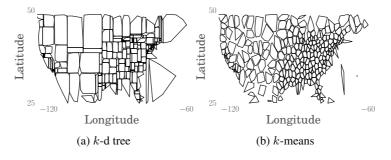


Figure 2: Discretisation of TWITTER-US training coordinates using *k*-d tree and *k*-means clustering shown by the convex hulls around the training points within each cluster.

input is  $l_2$  normalised bag-of-words features for a given user. We exclude @-mentions, words with document frequency less than 10, and stop words. The output is either a k-d tree leaf node or k-means discretisation of real-valued coordinates of training locations, the output of which is visualised for TWITTER-US in Figure 2. The hidden layer output provides word (and phrase, as bags of words) embeddings for dialectal analysis.

The number of regions, regularisation strength, hidden layer and mini-batch size are tuned over development data and set to  $(32, 10^{-5}, 896, 100)$ ,  $(256, 10^{-6}, 2048, 10000)$  and  $(930, 10^{-6}, 3720, 10000)$  for GEOTEXT, TWITTER-US and TWITTER-WORLD, respectively. The parameters are optimised using Adamx (Kingma and Ba, 2014) using Lasagne/Theano (Theano Development Team, 2016). Following Cheng (2010) and Eisenstein (2010), we evaluated the geolocation model using mean and median error in km ("Mean" and "Median" resp.) and accuracy within 161km of the actual location ("Acc@161"). Note that lower numbers are better for Mean and Median, and higher numbers better for Acc@161. While the focus of this paper is text-based user geolocation, state-of-the-art results for the three datasets have been achieved with hybrid text+network-based models, where the predictions of the text-based model are fed into a mention network as "dongle" nodes to each user node, providing a personalised geolocation prior for each user (Rahimi et al., 2015a). Note that it would, of course, be possible to combine text and network information in a joint deep learning model (Yang et al., 2016; Kipf and Welling, 2016), which we leave to future work (noting that scalability will potentially be a major issue for the larger datasets).

To test the applicability of the model's embeddings in dialectology, we created DAREDS. The output of the hidden layer of the model is used as embeddings for both location names and dialect terms. Given a dialect region name, we retrieve its nearest neighbours in the embedding space, and compare them to dialect terms associated with that location. We also compare the quality of the embeddings with pre-trained word2vec embeddings and the embeddings from the output layer of LR (logistic regression) (Rahimi et al., 2015b) as baselines. Regions in DAREDS can be very broad (e.g. *SouthWest*), meaning that words associated with those locations will be used across a large number

<sup>&</sup>lt;sup>4</sup>The results reported in Rahimi et al. (2015b; 2015a) for TWITTER-WORLD were over a superset of the dataset; the results reported here are based on the actual dataset.

	GEOTEXT		TWITTER-US			TWITTER-WORLD			
	Acc@161	Mean	Median	Acc@161	Mean	Median	Acc@161	Mean	Median
TEXT-BASED METHODS									
Proposed method (MLP + $k$ -d tree)	38	844	389	54	554	120	34	1456	415
Proposed method (MLP + $k$ -means)	40	856	380	55	581	91	36	1417	373
(Rahimi et al., 2015b) (LR)	38	880	397	50	686	159	32	1724	530
(Wing and Baldridge, 2014) (uniform)	_	_	_	49	703	170	32	1714	490
(Wing and Baldridge, 2014) (k-d tree)	—	_	_	48	686	191	31	1669	509
(Melo and Martins, 2015)	—	—	_	—	702	208	—	1507	502
(Cha et al., 2015)		581	425	—	—	—	—	—	—
(Liu and Inkpen, 2015)	_	_	_	—	733	377	—	_	—
NETWORK-BASED METHODS									
(Rahimi et al., 2015a) MADCEL-W	58	586	60	54	705	116	45	2525	279
TEXT+NETWORK-BASED METHODS									
(Rahimi et al., 2015a) MADCEL-W-LR	59	581	57	60	529	78	53	1403	111
MADCEL-W-MLP	59	578	61	61	515	77	53	1280	104

Table 1: Geolocation results over the three Twitter datasets, based on the text-based MLP with k-d tree or k-means discretisation and text+network model MADCEL-W-MLP using MLP with k-d tree for text-based predictions. We compare with state-of-the-art results for each dataset.<sup>4</sup>"—" signifies that no results were reported for the given metric or dataset.

of cities contained within that region. We generate a region-level embedding by simply taking the city names associated with the region, and feeding them as BoW input for LR and MLP and averaging their embeddings for word2vec. We evaluate the retrieved terms by computing recall of DAREDS terms existing in TWITTER-US (1071 terms) at  $k \in \{0.05\%, 0.1\%, 0.2\%, 0.5\%, 1\%, 2\%, 5\%\}$  of vocabulary size. The code and the DAREDS dataset are available at https://github. com/afshinrahimi/acl2017.

# 5 Results

### 5.1 Geolocation

The performance of the text-based MLP model with k-d tree and k-means discretisation over the three datasets is shown in Table 1. The results are also compared with state-of-the-art text-based methods based on a flat (Rahimi et al., 2015b; Cha et al., 2015) or hierarchical (Wing and Baldridge, 2014; Melo and Martins, 2015; Liu and Inkpen, 2015) geospatial representation. Our method outperforms both the flat and hierarchical text-based models by a large margin. Comparing the two discretisation strategies, k-means outperforms k-d tree by a reasonable margin. We also incorporated the MLP predictions into a network-based model based on the method of Rahimi et al. (2015a), and improved upon their work. We analysed the Median error of MLP (k-d tree) over the development users of TWITTER-US in each of the U.S. states as shown

NYC	LA	Chicago	Philadelphia
manhattan	lapd	chi	septa
ny	wiltern	uic	erked
soho	ralphs	metra	philly
mets	ucla	depaul	phillies
nycc	weho	bears	jawn
nyu	lausd	chitown	#udproblems
#electriczoo	#hollywoodbowl	cta	dickhead
yorkers	lmu	bogus	flyers
mta	asf	lbs	irked
#thingswhitepeopledo	lacma	lbvvs	erkin

Table 2: Nearest neighbours of place names.

in Figure 3. The error is highest in states with lower training coverage (e.g. Maine, Montana, Wisconsin, Iowa and Kansas). We also randomly sampled 50 development samples from the 1000 samples with highest prediction errors to check the biases of the model. Most of the errors are the result of geolocating users from Eastern U.S. in Western U.S. particularly in Los Angeles and San Francisco.

### 5.2 Dialectology

We quantitatively tested the quality of the geographical embeddings by calculating the micro-average recall of the k-nearest dialect terms (in terms of the proportion of retrieved dialect terms) given a dialect region, as shown in Figure 4. Recall at 0.5% is about 3.6%, meaning that we were able to retrieve 3.6% of the dialect terms given the dialect region name in the geographical embedding space. The embeddings slightly outperform the output layer of logistic regression (LR) (Rahimi et al., 2015b)

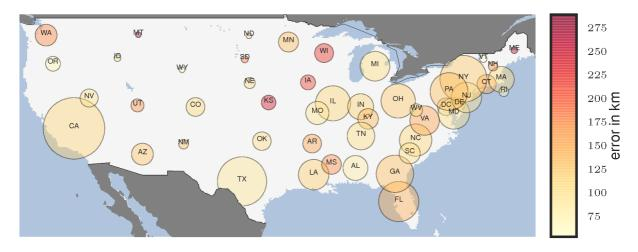


Figure 3: The geographical distribution of Median error of MLP (k-d tree) in each state over the development set of TWITTER-US. The colour indicates error and the size indicates the number of development users within the state.

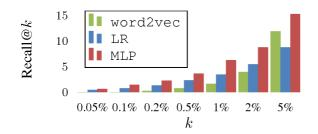


Figure 4: Micro-averaged Recall@k results for retrieving dialect terms given the dialect region name using LR embeddings, pre-trained word2vec embeddings as baselines, and our embeddings (MLP). For example at k = 0.5% of vocabulary (1292 words), recall is 3.6% for MLP compared to 2.3% for LR and less than 1% for word2vec.

and word2vec pre-trained embeddings, but there is still substantial room for improvement.

Our model is slightly better than both baselines, and can retrieve 3.6% of the correct dialect terms given the region name at 0.5% of the total vocabulary, noting the significant performance gap left for future research. It is worth noting that the retrieved terms that are not included in DAREDS are not irrelevant: many of them are toponyms (e.g. city names, rivers, companies, or companies) associated with the given region which are not of interest in dialectology. Equally, some are terms that don't exist in the DARE dictionary but might be of interest for dialectologists because language use in social media is so dynamic that they won't be captured by traditional survey-like approaches. A major shortcoming of this work is that it doesn't incorporate sense distinctions and so can't recover dialect terms that are uniformly distributed but have an idiomatic usage in a particular region.

# 6 Conclusion and Future Work

We proposed a new text geolocation model based on the multilayer perceptron (MLP), and evaluated it over three benchmark Twitter geolocation datasets. We achieved state-of-the-art text-based results over all datasets. We used the parameters of the hidden layer of the neural network as word and phrase embeddings. We performed a nearest neighbour search on a sample of city names and dialect terms, and showed that the embeddings can be used both to discover dialect terms from a geographic area and to find the geographic area a dialect term is spoken. To evaluate the geographical embeddings quantitatively, we created DAREDS, a machine-readable version of the DARE dictionary and compared the performance of dialect term retrieval given dialect region name in terms of recall (Figure 4), and compared the performance to the performance in pre-trained word2vec and LR embeddings.

### Acknowledgments

We thank the anonymous reviewers for their insightful comments and valuable suggestions. This work was funded in part by the Australian Government Research Training Program Scholarship, and the Australian Research Council.

### References

- Amr Ahmed, Liangjie Hong, and Alexander J. Smola. 2013. Hierarchical geographical modeling of user locations from social media posts. In *Proceedings* of the 22nd International Conference on World Wide Web (WWW 2013). Rio de Janeiro, Brazil, pages 25– 36.
- Zahra Ashktorab, Christopher Brown, Manojit Nandi, and Aron Culotta. 2014. Tweedr: Mining Twitter to inform disaster response. In Proceedings of the 11th International Conference on Information Systems for Crisis Response and Management (IS-CRAM 2014). University Park, USA, pages 354– 358.
- Lars Backstrom, Jon Kleinberg, Ravi Kumar, and Jasmine Novak. 2008. Spatial variation in search engine queries. In *Proceedings of the 17th International Conference on World Wide Web (WWW 2008)*. Beijing, China, pages 357–366.
- Frederic Gomes Cassidy et al. 1985. *Dictionary of American Regional English*. Belknap Press of Harvard University Press.
- Miriam Cha, Youngjune Gwon, and HT Kung. 2015. Twitter geolocation and regional classification via sparse coding. In *Proceedings of the 9th International Conference on Weblogs and Social Media* (*ICWSM 2015*). Oxford, UK, pages 582–585.
- Zhiyuan Cheng, James Caverlee, and Kyumin Lee. 2010. You are where you tweet: a content-based approach to geo-locating Twitter users. In Proceedings of the 19th ACM International Conference Information and Knowledge Management (CIKM 2010). Toronto, Canada, pages 759–768.
- Paul Cook, Bo Han, and Timothy Baldwin. 2014. Statistical methods for identifying local dialectal terms from gps-tagged documents. *Dictionaries: Journal of the Dictionary Society of North America* 35(35):248–271.
- Junyan Ding, Luis Gravano, and Narayanan Shivakumar. 2000. Computing geographical scopes of web resources. In *Proceedings of the 26th International Conference on Very Large Data Bases (VLDB 2000)*. Cairo, Egypt, pages 545–556.
- Gabriel Doyle. 2014. Mapping dialectal variation by querying social media. In *Proceedings of the 14th Conference of the EACL (EACL 2014)*. Gothenburg, Sweden, pages 98–106.
- Jacob Eisenstein. 2015. Written dialect variation in online social media. In Charles Boberg, John Nerbonne, and Dom Watt, editors, *Handbook of Dialectology*, Wiley.
- Jacob Eisenstein, Brendan O'Connor, Noah A Smith, and Eric P Xing. 2010. A latent variable model for geographic lexical variation. In *Proceedings of the* 2010 Conference on Empirical Methods in Natural

Language Processing (EMNLP 2010). Boston, USA, pages 1277–1287.

- Bruno Gonçalves and David Sánchez. 2014. Crowdsourcing dialect characterization through twitter. *PloS one* 9(11):e112074.
- Bo Han, Paul Cook, and Timothy Baldwin. 2012. Geolocation prediction in social media data by finding location indicative words. In *Proceedings of the 24th International Conference on Computational Linguistics (COLING 2012)*. Mumbai, India, pages 1045–1062.
- Bo Han, Paul Cook, and Timothy Baldwin. 2014. Textbased Twitter user geolocation prediction. *Journal* of Artificial Intelligence Research 49:451–500.
- Brent Hecht, Lichan Hong, Bongwon Suh, and Ed H Chi. 2011. Tweets from Justin Bieber's heart: the dynamics of the location field in user profiles. In *Proceedings of the SIGCHI Conference on Human Factors in Computing Systems*. Vancouver, Canada, pages 237–246.
- Shen-Shyang Ho, Mike Lieberman, Pu Wang, and Hanan Samet. 2012. Mining future spatiotemporal events and their sentiment from online news articles for location-aware recommendation system. In *Proceedings of the First ACM SIGSPATIAL International Workshop on Mobile Geographic Information Systems*. Redondo Beach, California, pages 25–32.
- Liangjie Hong, Amr Ahmed, Siva Gurumurthy, Alexander J. Smola, and Kostas Tsioutsiouliklis. 2012. Discovering geographical topics in the Twitter stream. In *Proceedings of the 21st International Conference on World Wide Web (WWW 2012)*. Lyon, France, pages 769–778.
- Yuan Huang, Diansheng Guo, Alice Kasakoff, and Jack Grieve. 2015. Understanding US regional linguistic variation with Twitter data analysis. *Computers, Environment and Urban Systems* 59:244–255.
- David Jurgens, Tyler Finethy, James McCorriston, Yi Tian Xu, and Derek Ruths. 2015. Geolocation prediction in Twitter using social networks: A critical analysis and review of current practice. In *Proceedings of the 9th International Conference on Weblogs and Social Media (ICWSM 2015)*. Oxford, UK, pages 188–197.
- Diederik Kingma and Jimmy Ba. 2014. Adam: A method for stochastic optimization. *arXiv preprint arXiv:1412.6980*.
- Sheila Kinsella, Vanessa Murdock, and Neil O'Hare. 2011. "I'm eating a sandwich in Glasgow": Modeling locations with tweets. In Proceedings of the 3rd International Workshop on Search and Mining Usergenerated Contents. Glasgow, UK, pages 61–68.
- Thomas N. Kipf and Max Welling. 2016. Semisupervised classification with graph convolutional networks. *arXiv preprint arXiv:1609.02907*.

- William Labov, Sharon Ash, and Charles Boberg. 2005. The Atlas of North American English: Phonetics, Phonology and Sound Change. Walter de Gruyter.
- Kenneth Wai-Ting Leung, Dik Lun Lee, and Wang-Chien Lee. 2010. Personalized web search with location preferences. In 2010 IEEE 26th International Conference on Data Engineering (ICDE 2010). Long Beach, USA, pages 701–712.
- Michael D Lieberman, Hanan Samet, and Jagan Sankaranarayanan. 2010. Geotagging with local lexicons to build indexes for textually-specified spatial data. In *Proceedings of the 26th International Conference on Data Engineering (ICDE 2010).* IEEE, Long Beach, USA, pages 201–212.
- Kwan Hui Lim and Amitava Datta. 2013. A topological approach for detecting Twitter communities with common interests. In Martin Atzmueller, Alvin Chin, and Denis Helic, editors, *Ubiquitous Social Media Analysis*, Springer, pages 23–43.
- Ji Liu and Diana Inkpen. 2015. Estimating user location in social media with stacked denoising autoencoders. In Proceedings of the 2015 Conference of the North American Chapter of the Association for Computational Linguistics — Human Language Technologies (NAACL HLT 2015). Denver, USA, pages 201–210.
- Fernando Melo and Bruno Martins. 2015. Geocoding textual documents through the usage of hierarchical classifiers. In *Proceedings of the 9th Workshop on Geographic Information Retrieval (GIR 2015)*. Paris, France, pages 7:1–7:9.
- Burt L. Monroe, Michael P. Colaresi, and Kevin M. Quinn. 2008. Fightin'words: Lexical feature selection and evaluation for identifying the content of political conflict. *Political Analysis* 16(4):372–403.
- John Nerbonne, Peter Kleiweg, Wilbert Heeringa, and Franz Manni. 2008. Projecting dialect distances to geography: Bootstrap clustering vs. noisy clustering. In *Proceedings of the 31st Annual Conference of the Gesellschaft für Klassifikation*. pages 647–654.
- Dong Nguyen and Jacob Eisenstein. 2016. A kernel independence test for geographical language variation. *CoRR* abs/1601.06579.
- Peter Norvig. 2009. Natural language corpus data. In Toby Segaran and Jeff Hammerbacher, editors, *Beautiful Data: The Stories Behind Elegant Data Solutions*, O'Reilly Media, pages 219–242.
- Umashanthi Pavalanathan and Jacob Eisenstein. 2015. Confounds and consequences in geotagged Twitter data. In *Proceedings of the 2015 Conference on Empirical Methods in Natural Language Processing* (*EMNLP 2015*). Lisbon, Portugal, pages 2138–2148.
- Gianluca Quercini, Hanan Samet, Jagan Sankaranarayanan, and Michael D. Lieberman. 2010. Determining the spatial reader scopes of news sources

using local lexicons. In *Proceedings of the 18th* SIGSPATIAL International Conference on Advances in Geographic Information Systems (SIGSPATIAL 2010). New York, USA, pages 43–52.

- Afshin Rahimi, Trevor Cohn, and Timothy Baldwin. 2015a. Twitter user geolocation using a unified text and network prediction model. Proceedings of the 53rd Annual Meeting of the Association for Computational Linguistics — 7th International Joint Conference on Natural Language Processing (ACL-IJCNLP 2015) pages 630–636.
- Afshin Rahimi, Duy Vu, Trevor Cohn, and Timothy Baldwin. 2015b. Exploiting text and network context for geolocation of social media users. In Proceedings of the 2015 Conference of the North American Chapter of the Association for Computational Linguistics — Human Language Technologies (NAACL HLT 2015). Denver, USA, pages 1362– 1367.
- Stephen Roller, Michael Speriosu, Sarat Rallapalli, Benjamin Wing, and Jason Baldridge. 2012. Supervised text-based geolocation using language models on an adaptive grid. In *Proceedings of the 2012 Joint Conference on Empirical Methods in Natural Language Processing and Computational Natural Language Learning (EMNLP-CONLL 2012)*. Jeju, Korea, pages 1500–1510.
- Dominic Rout, Kalina Bontcheva, Daniel Preoţiuc-Pietro, and Trevor Cohn. 2013. Where's @wally?: A classification approach to geolocating users based on their social ties. In *Proceedings of the 24th ACM Conference on Hypertext and Social Media (Hypertext 2013)*. Paris, France, pages 11–20.
- Pavel Serdyukov, Vanessa Murdock, and Roelof Van Zwol. 2009. Placing flickr photos on a map. In Proceedings of the 32nd International ACM SIGIR Conference on Research and Development in Information Retrieval. Boston, USA, pages 484–491.
- Theano Development Team. 2016. Theano: A Python framework for fast computation of mathematical expressions. *arXiv e-prints* abs/1605.02688.
- Benjamin P. Wing and Jason Baldridge. 2011. Simple supervised document geolocation with geodesic grids. In Proceedings of the 49th Annual Meeting of the Association for Computational Linguistics: Human Language Technologies-Volume 1 (ACL-HLT 2011). Portland, USA, pages 955–964.
- Benjamin P. Wing and Jason Baldridge. 2014. Hierarchical discriminative classification for text-based geolocation. In Proceedings of the 2014 Conference on Empirical Methods in Natural Language Processing (EMNLP 2014). Doha, Qatar, pages 336–348.
- Walt Wolfram and Natalie Schilling. 2015. American English: Dialects and Variation. John Wiley & Sons.

Zhilin Yang, William Cohen, and Ruslan Salakhutdinov. 2016. Revisiting semi-supervised learning with graph embeddings. *arXiv preprint arXiv:1603.08861*.