# LOCALLY-ADAPTED CONVOLUTION-BASED SUPER-RESOLUTION OF IRREGULARLY-SAMPLED OCEAN REMOTE SENSING DATA

Manuel López-Radcenco<sup>†</sup> Ronan Fablet<sup>†</sup> Abdeldjalil Aïssa-El-Bey<sup>†</sup> Pierre Ailliot<sup>\*</sup>

 <sup>†</sup> IMT Atlantique, UMR CNRS 6285 Lab-STICC, Université Bretagne Loire Technopôle Brest-Iroise CS 83818, 29238 Brest Cedex 3, France
 \* Laboratoire de Mathématiques de Bretagne Atlantique, UMR 6205, Université de Brest 6, Avenue Victor Le Gorgeu, B.P. 809, 29285 Brest Cedex, France

## ABSTRACT

Super-resolution is a classical problem in image processing, with numerous applications to remote sensing image enhancement. Here, we address the super-resolution of irregularly-sampled remote sensing images. Using an optimal interpolation as the low-resolution reconstruction, we explore locally-adapted multimodal convolutional models and investigate different dictionary-based decompositions, namely based on principal component analysis (PCA), sparse priors and non-negativity constraints. We consider an application to the reconstruction of sea surface height (SSH) fields from two information sources, along-track altimeter data and sea surface temperature (SST) data. The reported experiments demonstrate the relevance of the proposed model, especially locally-adapted parametrizations with non-negativity constraints, to outperform optimally-interpolated reconstructions.

*Index Terms*— Super-resolution, convolutional model, irregular sampling, dictionary-based decomposition, non-negativity

# 1. INTRODUCTION

Image super-resolution or upscaling is a classical problem in image processing [1, 2]. Super-resolution techniques also apply to remote sensing image enhancement problems [3]. Contrary to the classical super-resolution setting, numerous satellite remote sensing applications do not only involve low-resolution images but also irregularly-sampled high-resolution information. The later may be due to specific sampling patterns, such as along-track narrow-swath satellite data, as well as to partial occlusions caused by weather conditions [4, 5]. The availability of such partial high-resolution data supports locally-adapted super-resolution models, rather than models fully trained offline, with a view to accounting for the spacetime variabilities of the monitored processes.

In this paper, we address such image super-resolution issues from irregularly-sampled high-resolution information. Following stateof-the-art super-resolution models [6–8], we consider locallyadapted convolution-based models. Our methodological contributions are two-fold: i) the proposed convolution-based models combine both a low-resolution image and a secondary image source, ii) we explore dictionary-based representations of the convolutional operators with different types of constraints, namely orthogonality, non-negativity and sparsity constraints [9, 10]. Such dictionarybased representations and constraints are particularly appealing to resort to locally-adapted super-resolution models calibrated from a low number of high-resolution training data.

As case study, we apply the proposed framework to multi-source ocean remote sensing data, namely the reconstruction of highresolution SSH (Sea Surface Height) images from satellite-derived along-track altimeter data, a high-resolution SST (Sea Surface Temperature) image and a low-resolution SSH image. We report numerical experiments, which demonstrate the relevance of the proposed super-resolution models, especially under non-negativity constraints, compared with optimally-interpolated SSH images.

The paper is organized as follows. In Section 2 we introduce the proposed super-resolution model along with the associated calibration schemes. In Section 3, we present the application to the reconstruction of satellite-derived SSH images and described experimental results. Finally, we report concluding remarks and discuss future work in Section 4.

#### 2. MODEL FORMULATION

# 2.1. Problem statement

We aim at reconstructing a series of high-resolution images  $\{Y(t)\}_t$ at different times  $\{t_1, ..., t_T\}$  from the corresponding series of lowresolution images  $\{Y_{LR}(t)\}_t$ . In the considered application setting, we are also provided with:

- a complementary source of high-resolution images {X(t)}<sub>t</sub>, which may depict some local or global correlation with {Y(t)}<sub>t</sub>;

Figure 1 reports an example of the considered sampling patterns. We let the reader refer to Section 3 for the detailed description of the considered application to ocean remote data.

The reconstruction of high-resolution image Y(t) given low-resolution image  $Y_{LR}(t)$  is stated according to the following convolution-based model:

$$Y(t) = Y_{LR}(t) + H_Y * Y_{LR}(t) + H_X * X(t) + N(t)$$
(1)

where N is a space-time noise process.  $H_Y$  (resp.  $H_X$ ) is the twodimensional impulse response of the  $Y_{LR}$  (resp. X) component of the proposed convolutional model.  $H_Y$  and  $H_X$  are characterized by  $(2W_p + 1) \times (2W_p + 1)$  discrete representations onto the considered high-resolution grid. Importantly,  $H_Y$  and  $H_X$  are spaceand-time-varying operators and capture the space-time variabilities

This work was supported by ANR (Agence Nationale de la Recherche, grant ANR-13-MONU-0014), Labex Cominlabs project SEACS and OSTST project MANATEE.

of  $(Y, Y_{LR})$  and (Y, X) relationships. This model can be regarded as a patch-based super-resolution approach where high-resolution image Y at a given location is computed as a linear combination of  $(2 * W_p + 1) \times (2 * W_p + 1)$  patches of images X and  $Y_{LR}$  centered at the same location. Parametrization  $H_X = 0$  clearly relates to regression-based super-resolution models [6, 7].

# 2.2. Unconstrained model calibration

The calibration of model (1) amounts to the estimation of the  $(2W_p+1) \times (2W_p+1)$  matrix representations of operators  $H_Y$  and  $H_X$  at any space-time location. The availability of the irregularlysampled dataset  $\{\tilde{t}(k), \tilde{s}(k), \tilde{Y}(k)\}_k$  provides the means for this locally-adapted calibration. It may be noted that, in classical image super-resolution issue, such models are trained offline or involve nearest-neighbor techniques using a training dataset of joint lowresolution and high-resolution image patches [6, 7]. Here, we proceed as follows. For a given space-time location  $(t_0, s_0)$ , we regard all data such that  $\tilde{t}(k) \in [t_0 - D_t, t_0 + D_t]$  and  $\|\tilde{s}(k) - s_0\| \leq D_s$ as observations for model (1) at location  $(t_0, s_0)$ . Parameters  $D_t$ and  $D_s$  state respectively the spatio-temporal extent of the considered neighborhood around location  $(t_0, s_0)$ . Given the irregular sampling of the high-resolution dataset, no guarantees exist that sampling locations  $\tilde{s}(k)$  will lie within the considered  $X/Y_{LR}$  grid, and thus  $(2W_p + 1) \times (2W_p + 1)$  high-resolution X patches and low-resolution  $Y_{LR}$  patches need to be interpolated around spatiotemporal locations  $(\tilde{s}(k), \tilde{t}(k))$ . Local impulse responses  $H_X$  and  $H_Y$  are then fitted by minimizing the mean square reconstruction error  $\mathcal{E}(H_X, H_Y)$  for the high-resolution detail  $dY = Y - Y_{LR}$  at irregularly-sampled dataset positions  $(\tilde{s}(k), \tilde{t}(k))$ :

$$\mathcal{E}(H_X, H_Y) = \sum_k \left| \left| d\tilde{Y}(k) - \widehat{d\tilde{Y}}(k) \right| \right|^2$$
(2)

where 
$$d\tilde{Y}(k) = H_Y * Y_{LR} \left( \tilde{t}(k), \tilde{s}(k) \right) + H_Y * X \left( \tilde{t}(k), \tilde{s}(k) \right)$$
(3)

Assuming the number of observations is high-enough, minimization (2) resorts to a least-square estimation of operators  $H_Y$  and  $H_X$ .

#### 2.3. Dictionary-based decompositions

A critical aspect of the above least-square minimization is the number of available training data points and the underlying balance between locally-adapted and robust parametrizations. With a view to improving estimation robustness as well model interpretability, we explore dictionary-based decomposition approaches. They resort to the following decomposition of operators  $H_X$  and  $H_Y$ :

$$H_{\{X,Y\}} = \sum_{k=1}^{K} \alpha_k D_k^{\{X,Y\}}$$
(4)

where  $D_k^Y$  (resp.  $D_k^X$ ) is the k<sup>th</sup> component of the dictionary of operators for operator  $H_Y$  (resp.  $H_X$ ) and  $\alpha_k$  is the k<sup>th</sup> scalar coefficient that states the decomposition of operator  $H_Y$  (resp.  $H_X$ ) onto dictionary element  $D_k^Y$  (resp.  $D_k^X$ ). It should be noted that a joint dictionary-based representation is considered in our study, so that decomposition coefficients  $\alpha_k$  are shared by the two convolutional operators  $H_Y$  and  $H_X$ .

Following classical dictionary-based settings [11], we explore their

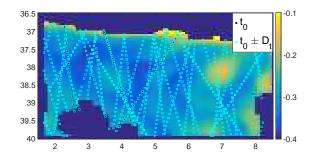


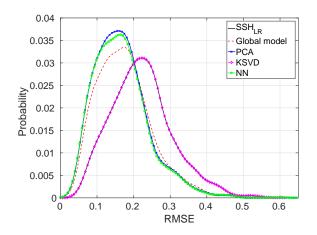
Fig. 1: Illustration of the irregular sampling of high-resolution observations associated with ocean remote sensing data: sea surface height image with the sampled along-track positions by satellite altimeters (cyan squares) in a  $\pm 10$ -day time window around April  $20^{th}$ , 2012.

applications to convolution operators. We investigate three different types of constraints for dictionary elements  $\{D_k^Y\}$  and decomposition coefficients  $\{\alpha_k\}$ : namely orthogonality, sparsity and nonnegativity constraints. The calibration of these dictionary-based settings first involve the estimation of dictionary elements  $\{D_k^Y\}$  using training data. We here assume we are provided with a representative dataset of unconstrained estimates of operators  $H_Y$  and  $H_X$ from (2), denoted by  $\{H_Y^n, H_X^n\}_n$ . More precisely, the considered dictionary-based decompositions are as follows:

- Orthogonality constraint: under this constraint, dictionary elements {D<sub>k</sub><sup>Y</sup>} form an orthonormal basis with no other constraints onto coefficients {α<sub>k</sub>}. This decomposition relates to the application of principal component analysis (PCA) [12] to dataset {H<sub>1</sub><sup>Y</sup>, H<sub>2</sub><sup>X</sup>}<sub>n</sub>. Given the trained dictionary, the estimation of decomposition coefficients {α<sub>k</sub>} comes to the projection of the unconstrained operator estimates onto dictionary elements {D<sub>k</sub><sup>Y</sup>}.
- Sparsity constraint: the sparse dictionary-based decomposition [13] resorts to complementing MSE criterion (2) with the  $L_1$  norm of coefficients  $\{\alpha_k\}$ . We apply a KSVD scheme to dataset  $\{H_Y^n, H_X^n\}_n$  to train dictionary elements  $\{D_k^Y\}$ . Given the trained dictionary, we proceed similarly to kSVD and use orthogonal matching pursuit [14] for the sparse estimation of decomposition coefficients  $\{\alpha_k\}$  for any new unconstrained operator estimate.
- Non-negativity constraint: the non-negative dictionarybased decomposition constrains coefficients {α<sub>k</sub>} to be non-negative. Given dataset {H<sup>n</sup><sub>Y</sub>, H<sup>n</sup><sub>X</sub>}<sub>n</sub>, the training of dictionary elements {D<sup>k</sup><sub>Y</sub>} resorts to the minimization of reconstruction error (2) under non-negativity constraints for the decomposition coefficients. We exploit an iterative proximal operator-based algorithm [15]. Given the trained dictionary, the estimation of decomposition coefficients {α<sub>k</sub>} comes to a least-square estimation under non-negativity constraints.

## 2.4. Locally-adapted dictionary-based convolutional models

The application of the proposed dictionary-based decompositions to the super-resolution of irregularly-sampled high-resolution images involves the following main steps. For a given dictionary-based decomposition, we first train the associated dictionaries  $\{D_k^X, D_k^Y\}$ . Considering the entire image time series, we proceed to the unconstrained estimation of operators  $H_X$  and  $H_Y$  from (2) for a variety



**Fig. 2**: Probability distribution for the relative root mean square reconstruction error (RMSE) for daily high-resolution SSH images  $\{Y(t)\}_t$ , for a global convolutional model and for locally-adapted decompositions of a global convolutional model using principal component analysis (PCA) [12], KSVD [13] and non-negative decomposition (NN) and considering K = 10 classes. The probability distribution of the RMSE for daily low-resolution SSH images  $\{Y_{LR}(t)\}_t$  is given as reference (noted as  $SSH_{LR}$ ).

of spatio-temporal neighborhoods with given parameters  $D_s^{Tr}$  and  $D_t^{Tr}$ . Parameters  $D_s^{Tr}$  and  $D_t^{Tr}$  are set such that the number of high-resolution observations is high enough to solve for least-square criterion (2). We typically sample around 1500 neighborhoods to build a representative dataset of operators  $H_X$  and  $H_Y$ .

Given the trained dictionaries, we proceed to the super-resolution of an image at a given date  $t^*$  as follows. For any given spatial location  $s^*$ , we first estimate the associated decomposition coefficients  $\{\alpha_k\}$  from the subset of high-resolution observations in a spatio-temporal neighborhood of space-time location  $(t^*, s^*)$  with parameters  $D_s^{SR}$  and  $D_t^{SR}$ . The later parameters typically define smaller spatio-temporal neighborhoods than training neighborhoods with parameters  $D_s^{T_r}$  and  $D_t^{T_r}$ . As such, estimated coefficients  $\{\alpha_k\}$  come to the projection of more local convolutional operators onto the subspace spanned by the estimated dictionaries, thus yielding a more locally-adapted model (1). This calibrated model is then applied to the reconstruction of image Y in a neighborhood of location  $(t^*, s^*)$ . To reduce the computational time, we perform this calibration of locally-adapted models for a regular subsampling of the image grid, typically  $D_s^{SR}/2$ , and use a spatial averaging of overlapping local reconstructions to obtain a single high-resolution reconstruction of image Y.

# 3. EXPERIMENTS

As case study, we consider an application to ocean remote sensing data, more particularly to the reconstruction of sea-surface height (SSH) image time series from along-track altimeter data. Satellite altimeters are narrow-swath sensors such that high-resolution altimeter data is only acquired along the satellite track path [16], resulting in an particularly scarce and irregular sampling of the ocean surface as illustrated in Fig.1. Interestingly, numerous studies have pointed out the potential contribution of high-resolution sea surface temperature (SST) images to the reconstruction of SSH images, as they share common geometrical patterns associated with the underlying

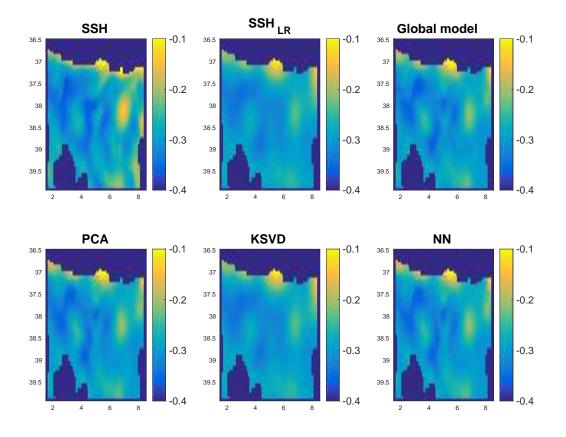
**Table 1**: Relative root mean square reconstruction error (RMSE) for daily high-resolution SSH images  $\{Y(t)\}_t$ , for a global convolutional model and for locally-adapted decompositions of a global convolutional model using principal component analysis (PCA) [12], KSVD [13] and non-negative decomposition (NN), considering K = 2, K = 5 and K = 10 classes. The RMSE value for daily low-resolution SSH images  $\{Y_{LR}(t)\}_t$  is given as reference (noted as  $SSH_{LR}$ ). Best results for each number of classes K considered are presented in bold. Results that outperform a global convolutional model are underlined.

	K = 2	K = 5	K = 10
PCA	0.1807	0.1734	0.1680
KSVD	0.2228	0.2228	0.2228
NN	0.1807	0.1734	<u>0.1666</u>
Global model			0.1755
$SSH_{LR}$			0.2228

upper ocean dynamics [17, 18]. In addition, optimally-interpolated products [16] provide a low-resolution reconstruction of the SSH image. Overall, the reconstruction of high-resolution SSH image time series resorts to a super-resolution issue from irregularly-sampled high-resolution information as stated in Section 2. It may be stressed that this case study involves a scaling factor of about 10 between the low-resolution and high-resolution data, which makes it particularly challenging compared with classical image super-resolution issues. In our experiments, we exploit a ground-truthed dataset using an observing system simulation experiment for a case study region in the Western Mediterranean Sea ( $36.5^{\circ}N$  to  $40^{\circ}N$ ,  $1.5^{\circ}E$  to  $8.5^{\circ}E$ ). A high-resolution numerical simulation of the WMOP model [19] is used to generate daily high-resolution SSH images from 2009 to 2013 for a  $1/20^{\circ}$  grid. The along-track dataset is simulated by sampling the SSH images at real along-track positions issued from from multiple altimetry missions in 2014 and 2015 (see Figure 1). Given the simulated along-track dataset, optimally-interpolated SSH fields [16], referred to as low-resolution SSH images  $Y_{LR}$ , are computed for a  $1/8^{\circ}$  grid resolution. The calibration of the proposed convolutional operators is performed by considering  $W_p = 1$ , which corresponds to  $3 \times 3$  convolutional masks. We use the following parameter setting for spatio-temporal neighborhoods:  $t_0 \pm D_t$ -day time windows with  $D_t = 10$ , and  $D_s \times D_s$  spatial neighborhoods with  $D_s^{Tr} = 7^\circ$  for the training step and  $D_s = 2^\circ$  for the locally-adapted calibration steps.

In Table 1, we report the average root mean square reconstruction error (RMSE) for daily high-resolution SSH images  $\{Y(t)\}_t$ , for a global convolutional model and for locally-adapted convolutional models, using principal component analysis (PCA) [12], KSVD [13] and non-negative dictionary-based decomposition (NN) and considering K = 2, K = 5 and K = 10 elements in the dictionaries. The reconstruction RMSE for daily low-resolution SSH images  $\{Y_{LR}(t)\}_t$  (noted as  $SSH_{LR}$ ) is given as reference.

From Table 1, locally-adapted convolutional models clearly outperform global models for  $K \ge 5$  (with the exception of the KSVDbased decomposition), which can be explained by the improved local adaptation to local spatio-temporal variabilities through locallyadapted decomposition coefficients. In this respect, the non-negative decomposition outperforms alternative approaches, with a maximum relative gain (with respect to optimally-interpolated low-resolution SSH images  $\{Y_{LR}(t)\}_t$ , at K = 10) of 25.22% for NN, 24.60% for



**Fig. 3: High-resolution SSH image** *Y* **reconstruction, April 20**<sup>th</sup>, **2012**: first row, from left to right, real high-resolution SSH image *Y*, low-resolution SSH image  $Y_{LR}$  (noted as  $SSH_{LR}$ ), reconstruction of high-resolution SSH image *Y* using global convolutional model (1); second row, reconstruction of high-resolution SSH image *Y* using a 10-class locally-adapted decomposition (4) of global convolutional model (1) using, from left to right, principal component analysis (PCA) [12], KSVD [13] and non-negative decomposition (NN).

PCA and 21.23% for a global convolutional model.

These results are further illustrated by the reconstruction of highresolution SSH image Y for sample date April  $20^{th}$ , 2012 presented in Figure 3 and by the probability distributions of daily reconstruction root mean square error for high-resolution SSH images  $\{Y(t)\}_t$ , computed for the global convolutional model and for each one of the considered locally-adapted models with K = 10, presented in Figure 2. Visually, the proposed super-resolution models clearly improve the reconstruction of finer-scale details compared to the low-resolution image. The model using non-negativity constraints seems to involve slightly sharper gradients compared with the unconstrained model. The PCA-based model appears visually less relevant, while the KSVD-based model seems unable to exploit the high-resolution information sources to enhance the low-resolution altimetry field.

# 4. CONCLUSION

In this paper, we addressed the multimodal super-resolution of irregularly-sampled high-resolution images. This issue arises in a number of remote sensing applications, where several sensors associated with different regular and irregular sampling patterns may contribute to the reconstruction of a given high-resolution image. As a case study, we considered an application to the reconstruction of high-resolution sea surface height (SSH) images. From a methodological point of view, we complement previous convolutionbased super-resolution models [7,8] with the evaluation of different dictionary-based decompositions and the use of a complementary high-resolution image source. Dictionary-based decompositions are regarded as a means to better account for spatio-temporal variabilities through more locally-adapted model calibrations. Our numerical experiments support the selection of non-negativity constraints to achieve a better local adaptation. They demonstrate the relevance of the proposed approach to achieve a better reconstruction of higherresolution details, compared with the optimally-interpolated fields. Future work includes non-local extensions of the proposed model to combine spatio-temporal and similarity-based neighborhoods as considered in regression-based super-resolution models [7, 8]. Non-linear dictionary-based decomposition seems particularly appealing to combine non-linear mapping, for instance CNN-based models [20], and locally-adapted models. As far as ocean remote sensing applications are considered, applying the proposed models to different sampling patterns, for instance along-track narrow-swath satellite data vs. wide-swath satellite data, appears to be of interest, the later possibly enabling the modeling of higher-order geometrical details.

## 5. REFERENCES

- W. C. Siu and K. W. Hung, "Review of image interpolation and super-resolution," in *Proceedings of The 2012 Asia Pacific Signal and Information Processing Association Annual Summit and Conference*, Dec 2012, pp. 1–10.
- [2] D. Glasner, S. Bagon, and M. Irani, "Super-resolution from a single image," in 2009 IEEE 12th International Conference on Computer Vision, Sept 2009, pp. 349–356.
- [3] D. Yang, Z. Li, Y. Xia, and Z. Chen, "Remote sensing image super-resolution: Challenges and approaches," in 2015 IEEE International Conference on Digital Signal Processing (DSP), July 2015, pp. 196–200.
- [4] R. Fablet and F. Rousseau, "Joint interpolation of multisensor sea surface temperature fields using nonlocal and statistical priors," *IEEE Journal of Selected Topics in Applied Earth Observations and Remote Sensing*, vol. 9, no. 6, pp. 2665–2675, June 2016.
- [5] M. E. Gheche, J. F. Aujol, Y. Berthoumieu, C. A. Deledalle, and R. Fablet, "Texture synthesis guided by a low-resolution image," in 2016 IEEE 12th Image, Video, and Multidimensional Signal Processing Workshop (IVMSP), July 2016, pp. 1–5.
- [6] R. Timofte, V. De Smet, and L. Van Gool, "Anchored neighborhood regression for fast example-based super-resolution," in *The IEEE International Conference on Computer Vision* (*ICCV*), December 2013.
- [7] R. Timofte, V. De Smet, and L. Van Gool, "A+: Adjusted anchored neighborhood regression for fast super-resolution," in *Asian Conference on Computer Vision*. Springer, 2014, pp. 111–126.
- [8] E. Agustsson, Timofte R., and L. Van Gool, "Regressor Basis Learning for Anchored Super-Resolution," in *IEEE International Conference on Pattern Recognition (ICPR)*, Cancun, Mexico, Dec. 2016.
- [9] M. Bevilacqua, A. Roumy, C. Guillemot, and M. L. Alberi Morel, "Low-complexity single-image super-resolution based on nonnegative neighbor embedding,".
- [10] J. Yang, J. Wright, T.S. Huang, and Y. Ma, "Image superresolution via sparse representation," *IEEE Transactions on Image Processing*, vol. 19, no. 11, pp. 2861–2873, Nov 2010.
- [11] B. A. Olshausen and D. J. Field, "Sparse coding with an overcomplete basis set: A strategy employed by v1?," *Vision Research*, vol. 37, no. 23, pp. 3311 – 3325, 1997.
- [12] K. Pearson, "On lines and planes of closest fit to systems of points in space," *Philosophical Magazine Series* 6, vol. 2, no. 11, pp. 559–572, 1901.
- [13] M. Aharon, M. Elad, and A. Bruckstein, "K-SVD: An algorithm for designing overcomplete dictionaries for sparse representation," *IEEE Transactions on Signal Processing*, vol. 54, no. 11, pp. 4311–4322, Nov 2006.
- [14] Y. C. Pati, R. Rezaiifar, and P. S. Krishnaprasad, "Orthogonal matching pursuit: recursive function approximation with applications to wavelet decomposition," in *Proceedings of 27th Asilomar Conference on Signals, Systems and Computers*, Nov 1993, pp. 40–44 vol.1.

- [15] P. L. Combettes and J.C. Pesquet, "Proximal Splitting Methods in Signal Processing," in *Fixed-Point Algorithms for Inverse Problems in Science and Engineering*, H.H Bauschke, R.S. Burachik, P.L. Combettes, V. Elser, D.R. Luke, and H. Wolkowicz (Eds.), Eds., pp. 185–212. Springer, 2011.
- [16] M. I. Pujol and G. Larnicol, "Mediterranean sea eddy kinetic energy variability from 11 years of altimetric data," *Journal of Marine Systems*, vol. 58, no. 3–4, pp. 121–142, Dec. 2005.
- [17] G. Lapeyre and P. Klein, "Dynamics of the upper oceanic layers in terms of surface quasigeostrophy theory," 2006.
- [18] P. Klein, B.L. Hua, G. Lapeyre, et al., "Upper ocean turbulence from high-resolution 3d simulations," 2008.
- [19] M. Juza, B. Mourre, L. Renault, S. Gómara, K. Sebastián, S. Lora, J. P. Beltran, B. Frontera, B. Garau, C. Troupin, M. Torner, E. Heslop, B. Casas, R. Escudier, G. Vizoso, and J. Tintoré, "SOCIB operational ocean forecasting system and multi-platform validation in the Western Mediterranean Sea," *Journal of Operational Oceanography*, vol. 9, no. sup1, pp. s155–s166, Feb. 2016.
- [20] C. Dong, C. C. Loy, K. He, and X. Tang, "Image superresolution using deep convolutional networks," *IEEE Transactions on Pattern Analysis and Machine Intelligence*, vol. 38, no. 2, pp. 295–307, Feb 2016.