arXiv:1606.09367v1 [cs.CV] 30 Jun 2016

Parking Stall Vacancy Indicator System Based on Deep Convolutional Neural Networks

Sepehr Valipour, Mennatullah Siam, Eleni Stroulia, Martin Jagersand School of Computing Science University of Alberta {valipour,mennatul}@ualberta.ca

Abstract—Parking management systems, and vacancyindication services in particular, can play a valuable role in reducing traffic and energy waste in large cities. Visual detection methods represent a cost-effective option, since they can take advantage of hardware usually already available in many parking lots, namely cameras. However, visual detection methods can be fragile and not easily generalizable. In this paper, we present a robust detection algorithm based on deep convolutional neural networks. We implemented and tested our algorithm on a large baseline dataset, and also on a set of image feeds from actual cameras already installed in parking lots. We have developed a fully functional system, from server-side image analysis to frontend user interface, to demonstrate the practicality of our method.

Keywords—Smart Cities, Smart Parking, Deep Learning, Internet of Things

I. INTRODUCTION

Nowadays, smart devices have found their place in many aspects of our daily routines. Sensors analyze air particles to monitor levels of pollutants; embedded devices in cars control speed, recognize obstacles and help with maneuvering; smart watches monitor physiological parameters and control our ambient environment. This trend will only be growing as constant improvements in hardware, both in computation power and price, make these devices even more ubiquitous.

Urban areas can greatly benefit from this new trend in technology [22][16]. Some of the fields that this paradigm can be applied to are transportation, lighting, surveillance and city planning. Among these, parking management with smart devices is gaining popularity [13][6]. Finding empty parking slot has become an everyday chore for many drivers in large cities. Traditional method of circling around the parking lots or streets to find a spot (Blind Search [20]) is inefficient, time consuming and frustrating. Based on an study [2] nearly 30% of traffic in cities is from cars that are cruising for parking, which, on average, lasts 7.8 minutes for each car. Parking vacancy indicators and guidance systems have multiple benefits. As a direct impact, it reduces time consumption and frustration for the driver, and as secondary effect, it alleviates overall traffic in cities and therefore reduces total fuel consumption and CO emission.

Different approaches in Parking Guidance and Information (PGI) systems vary greatly. The ultimate purpose of all PGI systems is to collect the most reliable and accurate data from parking vacancies and present them in such a way that it would be most useful for users. What set them apart are their broadcasting method, detection and optimization goals.

However, the right vehicle detector system may be the most important part of a successful PGI.

Three main parameters are to be considered when choosing a detection approach. First is reliability. A reliable detector should correctly report the status of the parking slot that it is monitoring regardless of changes in environmental parameters such as temperature, different vehicles and location. Second is the Installation cost that is attributed to cost of new equipment to be purchased per stall, difficulties in deployment and the need for limiting regular parking operation during the installment. Finally, cost of maintenance is the third factor. The number of sensing units has a direct effect on Installation and maintenance costs. A common way for detection is to use sensors such as ultrasonic, inductive loops and infrared lasers sensor, where all of which need to be installed per-stall. These sensors are usually reliable however, due to large number of parking stalls in parking lots, even minute cost for installation or maintenance per sensor can sum up to to a large amount.



Fig. 1: Free parking spaces, and proportion of total spaces are shown by our mobile app

Considering drawbacks of sensor per-stall detection approach, vision-based detectors are relatively cost efficient. The installation is simple and requires no shutdowns. Each visual node, consisting of a camera and a transmitter, can monitor many vehicles simultaneously, lowering the cost per stall. Since they can be used for other purposes such as surveillance, the infrastructure is often already installed or it can be used by other applications after deployment. Since visual nodes have no physically engaged element, they require almost no maintenance. Even with all these advantages, reliability of visual systems have crippled their wide usage in industry. Many parameters can affect visual system detection such as light intensity, camera resolution and bad weather. As a result, most of the current research in this area is devoted to improve the robustness of visual PGI systems.

In this paper we are proposing a visual parking vacancy

indicator system that utilizes deep Convolutional Neural Networks (CNN) for detection of vacant and occupied parking slots. We show the robustness of our detection system by testing it on a large dataset of labeled parking spots. To evaluate the practicality of this approach we developed the whole system from detection module to the front-end. Figure 1 illustrates how the finished application works. In what follows, we first cover some related work and background. Then the architecture of the system is explained followed by experimental results. We finish by conclusion and future work.

II. BACKGROUND AND RELATED WORK

A. Parking Guidance and Information

Efforts for improving the PGI system can be divided into three groups. Detection, presentation and optimization.

Many different sensors were used for parking vacancy detection [14][9]. For single stall detection, ultrasonic sensors[10], inductive loop detectors [9] and, more recently, in pavement wireless sensor networks [3] are popular options. Due to accessibility of cameras and processing units for them, many attempts were made to use visual feedback for vacancy detection [12] [8] [7]. A very recent work collected a large dataset of images from parking lots and applied a learning algorithm for vacancy detection with with acceptable results [5].

Variable Message Signs is a common practice for presenting space availability to drivers. These signs are usually placed on intersections and streets to inform the drivers about vacancies at nearby parking lots. An important drawback of this method is its limitation in conveying data which usually is restricted to number of vacant spots. More recent presentation methods leverage Internet to publish their data. Street Line [1] is an industrialized example of such presentation method.

Optimization methods provide the driver with a parking spot based on pre-defined or user-defined objectives such as proximity to the spot [6].

B. Convolutional Neural Networks

Traditionally, a combination of hand crafted features such as SIFT, ORB and BRISK [15] plus a classifier, commonly SVM and Random Forrest, is used for the detection and recognition task. Accordingly, most of the state of the art research in visual PGI are using these methods. However, recent advances in computer vision in past few years, specifically deep learning, have improved traditional state of the art by a large margin for many visual tasks. Object recognition in particular has improved, and accurate methods are now available for it[18] [11].

Convolutional Neural Networks (CNN) can be recognized as an extension to regular Artificial Neural Networks (ANN) [21]. The main difference between these two methods is the usage of convolutional layers and pooling layers in CNN. In the convolutional layers, the value of each hidden unit is not just a linear transformation of all the hidden units of previous layer, which is the case for fully connected layers in ANN. Instead, the value is a result of convolving a three dimensional filter with values of previous layer. The Pooling layer is a maximum spatial response filter that passes the maximum values of region in the input layer to the output. See Figure 2.

These two innovations let CNNs have more trainable layers compare to ANN, hence the name deep. Learned filters in convolutional layers are convolved with the entire feature map. Therefore, size of these filters are not commensurate to the spatial size of feature maps, as it was the case for ANN. Accordingly, it dramatically shrinks search space for each layer. Pooling layers effectively reduce the spatial size of its input by the assumption that spatially close features are corelated, which is mostly true for images, and therefore one of them can represent them all. It also makes the network less sensitive to translation of the input image. Based on these fundamental elements, many different networks have been designed and trained on large datasets for image recognition tasks. A few of the most successful ones are GoogleNet [19], VGGNet [4] and AlexNet [11].

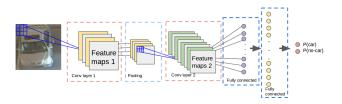


Fig. 2: Overview of a deep neural network consisted of convolutional layers, activation layer, pooling layer and fully connected layers.

III. PROPOSED ARCHITECTURE

Our proposed system is composed of three parts. First is the visual nodes, namely cameras, that are connected to the server through either local wireless network or through the Internet. The server is the second component. It includes a database, detection module, web service and event handler. The server collects images from visual nodes, feeds them to the detection module and collects and stores its output in the database and provides web service for front-end applications to get information from the database. The third element is the front-end that presents parking lots vacancies to users. Figure 3 visualizes the systems architecture. In the following each element is discussed in detail.

A. Visual Nodes

Regular color camera images are used in this project while there exist other choices such as microwave radar. As discussed, camera is a suitable choice for parking management system, due to its low maintenance, low cost per stall and ease of scalability. However, a drawback is that camera raw output images are highly sensitive to environmental parameters. Ranging from different light (time of the day) to different weather. Adding to these, we should mention camera parameters and point of view. Camera parameters include, camera intrinsic parameters, image size, imaging frequency and low level filtering such as noise cancellation. These parameters vary drastically between each camera model and manufacturer. Camera point of view is also effective in terms of what view of the stall is being observed. We realized that restricting the cameras to certain specification is not practical. Parking owners in different locations will decide on the camera types that they want to use based on their budget and local availability. Cameras point of view is also dependent on the parking's structure and contractors who install the cameras.

Therefore, the only constraints that we put on our visual nodes are:

- 1) Stalls of interest should not be visually blocked.
- 2) Cameras image output should be delivered upon server's request.

These expectations are easily satisfiable in practice. Visibility of stalls is common sense and it is generally taken into account by most surveillance systems. Second constraint, is a standard in almost all digital cameras where an embedded flash memory holds, at least, last taken image to provide on request. In our experiments, we used publicly available IP cameras in parking lots from different countries where we had no hand in installation or choosing the location or camera model.

B. Server

The server in our system has four responsibilities: First, it is to host the database. A relational database is used in this system. It stores separate tables for different parking lot where each element in the table corresponds to a stall. Each stall has four mandatory fields. 1) Stall ID. A unique number in the parking lot. 2) Stalls bounding box coordinates (in image space). Coordinates are entered through our GUI by the administrator. 3) Image blob. Cropped image of the stall from current visual feed. This will be updated by the server on fixed intervals 4) Status. A binary value indicating vacant or occupied. This is also being updated by the server from the detection method's response.

Second, it is collecting data from cameras. Cameras can be connected to the server in a local network or can be connected through Internet. If cameras do not use HTTP protocol, a local communication protocol will be used on the server. If they do, requests and responses can be done with HTTP. If the cameras are connected to Internet, there is no need for the server to be located close to visual node and a server on the cloud is a valid option.

Third, it is serving a web-service. It bridges the database to our system's front-end. The main functionality supported is retrieving status of all stalls in each parking lot.

Finally, it feeds the images from visual nodes to the detection module along with bounding boxes of stalls and receives the detection module predictions.

C. Detection Module

The detection module is responsible for reporting the occupancy status of a parking stall given the image of the stall. We use a Convolutional Neural Network for this task.

Having few constraints on the input data puts a heavy burden on the detection system. Therefore robustness and generality of the detection algorithm have the highest priority. To achieve this, choosing the right network and training procedure is crucial. The design of our network is based on VGGNet-F [4]. It has five convolutional layers where each is followed by a pooling layer and Rectified Linear activation function. It has three fully connected layers at the end that use the features from the convolutional layers for classification. The VGGNet architecture features a simple and uniform design throughout the network. Filters' kernel sizes are all 3 beside first two that are 11 and 5 respectively to reduce the network's size. VGGNet-F, which is the smallest of the VGG networks family, was chosen. Even though it is relatively small it was able to achieve 16.7% top five error on ILSVRC-2012 dataset [17]. This network is originally designed for classifying 1000 objects. We modified the last fully connected layer to output binary values for occupied or empty stall. This will reduce number of parameters of the network and decrease its effective size on the drive to 86MB. The detection module can either be placed inside the server or it can run on the cloud and only communicate with the server.

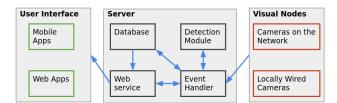


Fig. 3: System architecture. The server collects data from visual nodes, then feed them to the detection module and updates the database using this information. It serves web service that front-end applications use to access the database.

D. User Interface

The front-end of the system is a smart phone application. It conveys parking information directly to drivers. Screen shots of the application are shown in Figure 4.



Fig. 4: Screen shots of the app showing a parking lot with two cameras. Status screen shows stalls status in the parking lot.

IV. EXPERIMENTAL ANALYSIS

In this section the experimental results of the detection module and a comparison against state of the art are presented. First the dataset used in the experiments is introduced, followed by the training method and hyper parameters used. Finally the results and discussion is provided.

TABLE I: Results of Single Parking Lot training and testing, with three subsets (PUC, UFPR04, UFPR05)

	PUC			UFPR04			UFPR05		
	AUC	FPR	FNR	AUC	FPR	FNR	AUC	FPR	FNR
baseline_mean	0.9998	0.004	0.0032	0.9997	0.0044	0.0030	0.9995	0.0078	0.0059
baseline_max	0.9997	0.0053	0.0037	0.9994	0.0050	0040	0.9991	0.0083	0.0061
our_CNN	0.9997	0.0007	0.0009	0.9999	0.0001	0.0009	0.9998	0.00008	0.0071

A. Dataset

The required data for training this network should have a large number of images with cars as positive sample and near equal number of negative samples of images without a car. A diverse dataset is a key factor to have a well generalized network. The dataset should cover cars with different angles and sizes with respect to the camera and in varying weather conditions.

The dataset used in the experiments is the PKLot datasets [5]. It contains 12,417 images of three parking lots and 695,899 segmented parking spaces in these lots. Two of the parking lots are in the Federal University of Parana (UFPR) and the third is in Pontifical Catholic University of Parana (PUCPR) resulting in three sets of data (UFPR04, UFPR05, PUC). The dataset is general with different appearances for the vehicles, and different conditions such as rainy, sunny, and cloudy. To our knowledge, this is the largest dataset for this task. Figure 5 shows some of the images for empty and occupied spaces that were used in the training. Following the same procedure of the authors in [5], each set is split into 50% training and 50% testing.



Fig. 5: Examples of positive and negative samples extracted from PKLot dataset.

B. Training Method

The PKLot dataset is too specific (it only has images of cars and background) to be able to train the whole network from scratch while maintaining generality of the network. Therefore, we initialize the weights in the network from a pre-trained VGGNet-f on ILSVRC-2012 and only fine-tune the network with the data for this task. It helps the network by starting close to the global minimum and reduces the chance of getting stuck in an over-fitted local minimum.

Stochastic Gradient Decent was used for fine-tuning with learning rate of 0.01 with learning rate decay, and weight decay of 0.0005. We trained the network for 3000 iterations with mini-batch size of 128. Since the weights of convolutional layers is transferred from a pre-trained network, they should already be suitable for extracting visual features. Therefore,

TABLE V: Results of Multiple Parking Lot training and testing [Needs to be filled with correct values]

	AUC	FPR	FNR
baseline_mean	0.9993	0.0069	0.0072
baseline_max	0.9988	0.0339	0.0082
our_CNN	0.9997	0.0062	0.00137

during the training we do not change the weights for first five convolutional layers and limit the training to the top three fully connected layers.

C. Results

Three sets of experiments are presented, following the same procedure in [5] to compare against their baseline classifier:

- Single parking lot training and testing, where the network is trained on the training subsets of (PUC, UFPR04, UFPR05) and tested on the corresponding testing subset.
- Single parking lot training and multiple parking lot testing, where the network is trained on one of the training subsets and tested on the testing subsets of the other two parking lots. This experiment ensures that the network is generalized enough to be able to classify parking lots that it has not seen before.
- Multiple parking lot training and testing, where the network is trained on all training subsets, and tested on all testing subsets. This experiment provides a measure of how the network is able to cope with variability in the testing subsets.

For the quantitative evaluation ROC curves are presented along with False Positive Rate (FPR), False Negative Rate(FNR) and Area Under the Curve(AUC) of ROC curves as evaluation metrics. The experiments are compared to the baseline classifier in [5]. Specifically, the classifier with mean rule and max rule as their fusion strategy of multiple SVM classifiers. These classifiers are denoted as baseline_mean and baseline_max respectively in the results, while our method is denoted as our_CNN. Table I shows the results of the first experiment, and Tables II, III, IV show the results of the second experiment. AUC of our method is between 3 to 5% better than the previous state of the art. Table V shows the results of the last experiment. Finally, the ROC curves of different experiments is shown in Figure 6.

For the qualitative evaluation we have chosen publicly available IP cameras in parking lots that we had no physical control over. This shows our system's robustness to large variety of input data. Sample images of these ip-cameras

		UFPR04		UFPR05		
	AUC	FPR	FNR	AUC	FPR	FNR
baseline_mean	0.9589	0.0427	0.1643	0.9194	0.1574	0.1590
baseline_max	0.8826	0.0537	0.2065	0.8363	0.2186	0.1114
our_CNN	0.9994	0.009	0.0063	0.995	0.154	0.0061

TABLE II: Results of Single Parking Lot training on PUC and testing on UFPR04, UFPR05

TABLE III: Results of Single Parking Lot training on UFPR04 and testing on PUC, UFPR05

		PUC		UFPR05		
	AUC	FPR	FNR	AUC	FPR	FNR
baseline_mean	0.9713	0.2630	0.0052	0.9582	0.1765	0.0625
baseline_max	0.9522	0.1928	0.0467	0.9595	0.1458	0.0708
our_CNN	0.9989	0.0162	0.0015	0.9992	0.0347	0.0022

TABLE IV: Results of Single Parking Lot training on UFPR05 and testing on PUC, UFPR04

		PUC		UFPR04		
	AUC	FPR	FNR	AUC	FPR	FNR
baseline_mean	0.9761	0.0339	0.1826	0.9533	0.0411	0.2253
baseline_max	0.9520	0.0339	0.1826	0.9298	0.0449	0.2920
our_CNN	0.9982	0.0026	0.1397	0.9989	0	0.2886

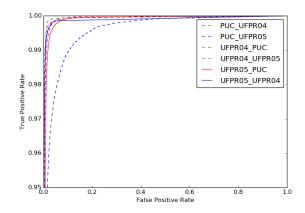


Fig. 6: Combined ROC plot of single parking lot training and multiple parking lot testing, format for data is trainLot_testLot.

with labels from our detection system is provided inf Figure 7. Figure 4 is a screen shot of the application for another ip-camera. During our experiments on these cameras, we observed about 5% missclassification.

For particular applications, transmitting online footage of cameras over internet may not be desirable due to bandwidth limits or security measures. In these cases, having a local machine that handles the processing is better suited. An immediate question that arises is what is the required computation power for the local machine. Accordingly, we made a set of experiments on different machines and recorded the inference time (the time that our detection module takes to label an image from a stall). Table VI summarizes the results.

Beside conventional architectures, we also tested the detection module on an embedded architecture. Rapsberry Pi (RPi) devices were chosen as the test platform due to their popularity



Fig. 7: Qualitative results of the detection system.

and low price. We recorded the inference time of 0.22 on this platform. To put it in a perspective, for a parking lot of 300 stalls, a single RPi can update the status of the whole parking lot in about a minute.

TABLE VI: Inference time comparison for three different specification.

Specification of the Machine	Inference Time (s)
GPU Machine (Nvidia GeForce GTX 960)	3.56e-4
CPU Machine (Intel Core i7-4790K @ 4GHz)	0.0126
CPU Machine(RPi) (4x ARM Cortex-A53 @ 1.2GHz)	0.22

V. CONCLUSION AND FUTURE WORK

In this paper we designed and implemented a novel parking management system that uses deep convolutional neural networks for stalls' status detection. We designed the network and trained it on images from the PKLot dataset. We managed to supersede the state of the art performance in this dataset. A complete system for visual Parking Guidance and Information system including, detection method, server and front-end application is implemented. The application is successfully tested on real parking lot video feeds with no modification made on the pre-existing camera installation.

In our future work, we want to expand our real world experiments so more conclusive performance results can be obtained. Another objective is to improve the dissemination of the information such that instead of broadcasting raw parking status, the system optimizes the data that each user receives based on their location and parking lot vacancies.

REFERENCES

- [1] Streetline. http://www.streetline.com/. Accessed: 2016-03-25.
- [2] Richard Arnott and Eren Inci. An integrated model of downtown parking and traffic congestion. *Journal of Urban Economics*, 60(3):418– 442, 2006.
- [3] Ravneet Bajwa, Ram Rajagopal, Pravin Varaiya, and Robert Kavaler. In-pavement wireless sensor network for vehicle classification. In *Infor*mation Processing in Sensor Networks (IPSN), 2011 10th International Conference on, pages 85–96. IEEE, 2011.
- [4] Ken Chatfield, Karen Simonyan, Andrea Vedaldi, and Andrew Zisserman. Return of the devil in the details: Delving deep into convolutional nets. arXiv preprint arXiv:1405.3531, 2014.
- [5] Paulo RL de Almeida, Luiz S Oliveira, Alceu S Britto, Eunelson J Silva, and Alessandro L Koerich. Pklot–a robust dataset for parking lot classification. *Expert Systems with Applications*, 42(11):4937–4949, 2015.
- [6] Yanfeng Geng and Christos Cassandras. New smart parking system based on resource allocation and reservations. *Intelligent Transportation Systems, IEEE Transactions on*, 14(3):1129–1139, 2013.
- [7] Ching-Chun Huang and Sheng-Jyh Wang. A hierarchical bayesian generation framework for vacant parking space detection. *Circuits* and Systems for Video Technology, IEEE Transactions on, 20(12):1770– 1785, 2010.
- [8] Hidetomo Ichihashi, Tatsuya Katada, Makoto Fujiyoshi, Akira Notsu, and Katsuhiro Honda. Improvement in the performance of camera based vehicle detector for parking lot. In *Fuzzy Systems (FUZZ), 2010 IEEE International Conference on*, pages 1–7. IEEE, 2010.
- [9] MYI Idris, YY Leng, EM Tamil, NM Noor, and Z Razak. park system: a review of smart parking system and its technology. *Inf. Technol. J*, 8(2):101–113, 2009.
- [10] Amin Kianpisheh, Norlia Mustaffa, Pakapan Limtrairut, and Pantea Keikhosrokiani. Smart parking system (sps) architecture using ultrasonic detector. *International Journal of Software Engineering and Its Applications*, 6(3):55–58, 2012.
- [11] Alex Krizhevsky, Ilya Sutskever, and Geoffrey E Hinton. Imagenet classification with deep convolutional neural networks. In *Advances in neural information processing systems*, pages 1097–1105, 2012.

- [12] Sheng-Fuu Lin, Yung-Yao Chen, and Sung-Chieh Liu. A vision-based parking lot management system. In Systems, Man and Cybernetics, 2006. SMC'06. IEEE International Conference on, volume 4, pages 2897–2902. IEEE, 2006.
- [13] Rongxing Lu, Xiaodong Lin, Haojin Zhu, and Xuemin Sherman Shen. Spark: a new vanet-based smart parking scheme for large parking lots. In *INFOCOM 2009, IEEE*, pages 1413–1421. IEEE, 2009.
- [14] Luz Elena Y Mimbela and Lawrence A Klein. Summary of vehicle detection and surveillance technologies used in intelligent transportation systems. 2000.
- [15] Mark Nixon. Feature extraction & image processing. Academic Press, 2008.
- [16] Zeydin Pala and Nihat Inanc. Smart parking applications using rfid technology. In *RFID Eurasia*, 2007 1st Annual, pages 1–3. IEEE, 2007.
- [17] Olga Russakovsky, Jia Deng, Hao Su, Jonathan Krause, Sanjeev Satheesh, Sean Ma, Zhiheng Huang, Andrej Karpathy, Aditya Khosla, Michael Bernstein, Alexander C. Berg, and Li Fei-Fei. ImageNet Large Scale Visual Recognition Challenge. *International Journal of Computer Vision (IJCV)*, 115(3):211–252, 2015.
- [18] Karen Simonyan and Andrew Zisserman. Very deep convolutional networks for large-scale image recognition. arXiv preprint arXiv:1409.1556, 2014.
- [19] Christian Szegedy, Wei Liu, Yangqing Jia, Pierre Sermanet, Scott Reed, Dragomir Anguelov, Dumitru Erhan, Vincent Vanhoucke, and Andrew Rabinovich. Going deeper with convolutions. In *Proceedings of the IEEE Conference on Computer Vision and Pattern Recognition*, pages 1–9, 2015.
- [20] Hongwei Wang and Wenbo He. A reservation-based smart parking system. In Computer Communications Workshops (INFOCOM WKSHPS), 2011 IEEE Conference on, pages 690–695. IEEE, 2011.
- [21] B Yegnanarayana. Artificial neural networks. PHI Learning Pvt. Ltd., 2009.
- [22] Andrea Zanella, Nicola Bui, Angelo Castellani, Lorenzo Vangelista, and Michele Zorzi. Internet of things for smart cities. *Internet of Things Journal, IEEE*, 1(1):22–32, 2014.