Multi-Constraint Shortest Path using Forest Hop Labeling

Ziyi Liu $\,\cdot$ Lei Li $\,\cdot$ Mengxuan Zhang $\,\cdot$ Wen Hua $\,\cdot$ Xiaofang Zhou

Received: date / Accepted: date

Abstract The Multi-Constraint Shortest Path (MCSP) problem aims to find the shortest path between two nodes in a network subject to a given constraint set. It is typically processed as a *skyline path* problem. However, the number of intermediate skyline paths becomes larger as the network size increases and the constraint number grows, which brings about the dramatical growth of computational cost and further makes the existing index-based methods hardly capable of obtaining the complete exact results. In this paper, we propose a novel high-dimensional skyline path concatenation method to avoid the expensive skyline path search, which then supports the efficient construction of hop labeling index for MCSP queries. Specifically, a set of insightful observations and techniques are proposed to improve the efficiency of concatenating two skyline path set, a *n*-*Cube* technique is designed to prune the concatenation space among multiple hops, and a constraint pruning method is used to avoid the unnecessary computation. Furthermore, to scale up to larger networks, we propose a novel *forest hop labeling* which enables the parallel label construction from different network partitions. Our approach is the first method that can achieve both accuracy and efficiency for MCSP query answering. Extensive experiments on real-life road networks demonstrate

the superiority of our method over the state-of-the-art solutions.

1 Introduction

Route planning is an important application in our daily life, and various path problems have been identified and studied in the past decades. In the real-life route planning, there are always multiple criteria depending on users' preferences. For example, a user may have a limited budget to pay the toll charge of highways, bridges, tunnels, or congestion. Some mega-cities require drivers to reduce the number of big turns (e.g., left turns in the right driving $case^1$ as they have a higher chance to cause accidents). There could be other side-criteria such as the minimum height of tunnels, the maximum capacity of roads, the maximum gradient of slopes, the total elevation increase, the length of tourist drives, the number of transportation changes, etc. However, most of the existing algorithms only optimize one objective rather than the other side-criteria, such as minimum distance [8,27], travel time of driving [25,26] or public transportation [44, 47], fuel consumption [24, 28], battery usage [1], etc. In fact, it is these criteria and their combination that endow different routes with diversified meaning and satisfy users' flexible needs. In other words, this *multi-criteria* route planning is in more generalized manner, while the traditional shortest path is only a special case. Moreover, it is an important research problem in the fields of both transportation [18, 40] and communication (Quality-of Service constraint routing) [20, 6, 42, 43].

Ziyi Liu^{*} E-mail: ziyi.liu@uq.edu.au Lei Li^{*}(🖾) E-mail: l.li3@uq.edu.au Mengxuan Zhang^{*}(🖾) E-mail: mengxuan.zhang@uq.edu.au Wen Hua^{*} E-mail: w.hua@uq.edu.au Xiaofang Zhou[†] E-mail: zxf@cse.ust.hk

^{*}School of Information Technology and Electrical Engineering, University of Queensland, QLD 4072, Australia †Department of Computer Science and Engineering, The Hong Kong University of Science and Technology, Clear Water Bay, Kowloon, Hong Kong

¹ https://www.foxnews.com/auto/new-york-city-togoogle-reduce-the-number-of-left-turns-in-maps-navigationdirections

However, we could hardly find one result that is optimal in every criterion when there are more than one optimization goals. One way to implement the multicriteria route planning is through skyline path [22, 12, 12]36], which provides a set of paths that cannot dominate each other in all criteria. However, skyline paths computation is very time-consuming with time complexity $O(c_{max}^{n-1} \times |V| \times (|V| \log |V| + |E|))$, where |V| is the vertex number, |E| is the edge number, c_{max} is the largest criteria value, and n is the number of criteria [14] $(c_{max}^{n-1}$ is the worst case skyline number). In addition, it is impractical to provide users with a large set of potential paths to let them choose from. Therefore, the Multi-Constraint Shortest Path (MCSP), as another way to consider the multiple criteria, is widely applied and studied. Specifically, it finds the best path based on one objective while requires other criteria satisfying some predefined constraints. For example, suppose we have three objectives such as distance d and costs c_1, c_2 , and we set the maximum constraints C_1 and C_2 on the corresponding costs. Then this MCSP problem finds the shortest path p whose cost $c_1(p)$ is no larger than C_1 and $c_2(p)$ is no larger than C_2 .

To the best of our knowledge, the existing MCSPalgorithms are mostly based on linear programming or graph search, and their high complexity prohibits them from scaling to the large networks [16, 20, 40]. As a special and simpler case with only one constraint, the CSP problem is the basis for solving the MCSP, which can be classified into the following categories based on exact/approximate and index-free/index-based solutions. The *exact CSP* result provides the ground-truth and satisfies the user's actual requirement [14, 13, 33, 39], but it is extremely slow to compute as a NP-H problem [10, 15]. Therefore, the approximate CSP algorithms [14, 15, 19, 32, 42 are proposed to reduce the computation time by sacrificing the optimality of the path length. However, their speedup compared with the exact solutions is very limited [23,33]. To further improve the query efficiency, a few *indexes* [41,45] have been proposed by extending the existing index structures of the shortest path problem. For example, CSP-CH [41] extends the traditional CH index [11] to support exact CSP query processing. Although the index construction time is usually long, which makes them inflexible when the weight or cost changes [51, 52, 50], the index-based methods enjoy the high efficiency of query answering. Since 2-hop labeling [5, 2, 35] is the current state-of-theart shortest path index, in this work, we aim to provide a 2-hop labeling-based index structure for exact MCSP queries with both faster index construction and more efficient query processing.

However, it is non-trivial to extend the 2-hop labeling to answer the MCSP queries. Since it is already NP-H to find the optimal labels with size of $\Omega(|V||E|^{1/2})$ for the single-criterion shortest path as proven in [5], it would be much harder for the MCSP problem due to the following reasons:



Fig. 1 Framework Overview

Firstly, since the constraints C can be of any possible combination while are unknown beforehand, the skyline path information is inevitably needed in the index to be able to deal with any scenario. However, skyline path search is very time-consuming as discussed before, and hence the existing MCSP solutions all suffer from low efficiency. Consequently, none of the existing indexes are constructed by the exact skyline path but resort to the approximate path search. The CSP-CH [41] chooses to contract a limited number of vertices and adopts heuristic testing before each skyline path expansion, which leads to a subset of the skyline shortcuts with smaller index size but slower query time. COLA [45] resorts to the graph partitioning and approximates skyline path search to reduce intermediate result size, but it sacrifices the query accuracy. Therefore, skyline path search is the bottleneck of existing methods and hinders the development of a full exact index, without which a fast exact MCSP query answering is impossible. In this work, we propose a *skyline* path concatenation algorithm to completely avoid the expensive skyline path search and construct a 2-hoplabeling index that stores the complete skyline paths without compromising query accuracy or efficiency.

Secondly, direct concatenation of two skyline paths does not necessarily generate a skyline path, and another $O(mn \log mn)$ time is needed to validate the skyline results, where m and n are the size of the two skyline path sets to be concatenated. To speed up this process, we provide several insights of the multi-dimensional skyline path concatenation, and propose an efficient concatenation method to incorporate the validation into the concatenation and meanwhile prune the concatenation space. Although the worst case complexity remains the same when all the concatenation results are all skylines, our algorithm is much more efficient in practice.

Thirdly, the skyline path computation can hardly scale to larger networks. As the path length increases in large networks, the number of skyline paths becomes larger. Consequently, both the index size and index construction time raise dramatically. To address the scalability issue, we propose the *forest hop labeling* framework which partitions the networks into multiple regions and constructs the index parallelly both within and across the regions.

Last but not least, the final index is essentially for skyline path query since it contains all the skyline path information. Hence, it would take approximately $m \times$ $n \times h$ times of skyline concatenations before answering the query, where h is the number of hops. This is much larger than the traditional 2-hop-labeling index which only needs h times of calculation. In other words, the query performance of the index deteriorates dramatically and loses the promise of its high efficiency. Therefore, we propose a n-Cube pruning technique to prune the useless concatenation as early as possible. Furthermore, we propose a *constraint-based pruning* technique for faster MCSP query answering, and also provide pruning technique for the forest label construction. As shown in the experiments, our approach can answer the MCSP query within 1 ms and the proposed pruning techniques can further reduce it by two orders of magnitude, while the existing methods are thousands of times slower. Our contributions are illustrated in Figure 1 and summarized below:

- We first propose a skyline path concatenation-based MCSP-2Hop method that avoids the expensive skyline path search to achieve efficient MCSP query answering and index construction. Several concatenation insights are further presented to reduce the concatenation space and incorporate multi-dimensional skyline validation into concatenation.
- We further propose a forest hop labeling for scalability. We also design a n-Cube pruning technique to further speed up the multi-hop concatenation during index construction and query answering, and a constraint pruning method to speed up MCSP specifically.
- We thoroughly evaluate our method with extensive experiments on real-life road networks and the results show that it outperforms the state-of-the-art methods by several orders of magnitude.

This paper extends the work [31] where we introduced the *Forest Hop Labeling* for *CSP* with only one constraint. Because path concatenation algorithm and pruning technique were only designed for one constraint, its multi-constraint version in [31] was only a straightforward and slow solution. Therefore, in this paper, we generalize the path concatenation methods into multicost scenario and extend the pruning techniques to multi3

constraint scenario to achieve higher performance. Although they are the generalizations of the CSP, the problem in the multi-dimensional space is much harder than the 2-dimensional one such that CSP is only a very special case of MCSP with unique properties. Therefore, we provide new insightful properties of the high dimensional skyline path concatenation and pruning to facilitate the more efficient index construction and query answering in MCSP.

In the reminder of this paper, we first define our problem formally and introduce the essential concepts in Section 2. Section 3 and 4 present our *MCSP-2Hop* and *forest hop labeling* with their index structures and query answering methods, and Section 5 presents the speedup techniques. We report our experimental results in Section 6. Finally, Section 7 discusses related works and Section 8 concludes the paper.

2 Preliminary

2.1 Problem Definition

A road network is a *n*-dimensional graph G(V, E), where V is a set of vertices and $E \subseteq V \times V$ is a set of edges. Each edge $e \in E$ has *n* criteria falling into two categories: weight w(e) and a set of costs $\{c_i(e)\}, i \in$ [1, n - 1]. A path *p* from the source $s \in V$ to the target $t \in V$ is a sequence of consecutive vertices p = $\langle s = v_0, v_1, \ldots, v_k = t \rangle = \langle e_0, e_1, \ldots, e_{k-1} \rangle$, where $e_i =$ $(v_i, v_{i+1}) \in E, \forall i \in [0, k - 1]$. Each path *p* has a weight $w(p) = \sum_{e \in p} w(e)$ and a set of costs $\{c_i(p) = \sum_{e \in p} c_i(e)\}$. We assume the graph is undirected while it is easy to extend our techniques to the directed one. Then we define the *MCSP* query below:

Definition 1 (MCSP Query) Given a *n*-dimensional graph G(V, E), a MCSP query $q(s, t, \overline{C})$ returns a path with the minimum w(p) while each $c_i(p) \leq C_i \in \overline{C}$.

As analyzed in Section 1, it is quite slow to answer a *MCSP* query by online graph search. Therefore, in this paper, we resort to index-based method and study the following problem:

Definition 2 (Index-based MCSP Query Processing) Given a graph G, we aim to construct a hop-based index L that can efficiently answer any MCSP query $q(s, t, \overline{C})$ only with L, which is stored in a lookup table and can avoid the online searching in road networks.

Unlike the index for the shortest path queries which only needs to store the shortest distance from one vertex to another, the MCSP index needs to cover all the possible constraints of each criteria C_i . In addition, we observe that the *MCSP* paths are essentially a subset of the *multi-dimensional skyline* paths, which is introduced as follows.

2.2 Multi-Dimensional Skyline Path

Like the *dominance* relation of the skyline query in the 2-dimensional space [37], we first define the *dominance* relation between any two paths with the same source and destination:

Definition 3 (Multi-Dimensional Path Dominan -ce) Given two paths p_1 and p_2 with the same s and t, p_1 dominates p_2 iff $w(p_1) \leq w(p_2)$ and $c_i(p_1) \leq c_i(p_2), \forall i \in [1, n-1]$, and at least one of them is the strictly smaller relation.

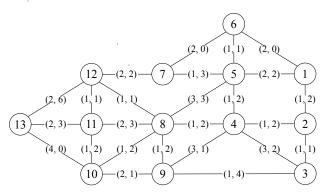


Fig. 2 An Example of Skyline Path in 2D Graph. Edge Labels are $(w(e), c_1(e))$.

Definition 4 (Multi-Dimensional Skyline Path) Given two paths p_1 and p_2 with the same s and t, they are skyline paths if they cannot dominate each other.

In this paper, we use P(s,t) to denote the set of skyline paths from s to t. We denote a path p as a skyline path \overline{p} if it is in a skyline path set. Consider the 2-dimensional example in Figure 2, we enumerate four paths from v_5 to v_9 :

1. $p_1 = \langle v_5, v_4, v_9 \rangle, w(p_1) = 4, c_1(p_1) = 3$ 2. $p_2 = \langle v_5, v_8, v_9 \rangle, w(p_2) = 4, c_1(p_2) = 5$ 3. $p_3 = \langle v_5, v_4, v_8, v_9 \rangle, w(p_3) = 3, c_1(p_3) = 6$ 4. $p_4 = \langle v_5, v_8, v_4, v_9 \rangle, w(p_3) = 7, c_1(p_3) = 6$

According to the definition, we can identify that p_2 is dominated by p_1 , and p_4 is dominated by the other three paths. Hence, p_2 and p_4 are not skyline paths. Meanwhile, as p_1 and p_3 cannot dominate each other, we obtain two skyline paths from v_5 to v_9 : $P(v_5, v_9) =$ $\{\overline{p}_1, \overline{p}_3\}$. Next we prove that skyline paths are essential for building any *MCSP* index: **Theorem 1** The skyline paths between any two vertices are complete and minimal for all the possible MCSP queries.

Proof. We first prove the completeness. Suppose the skyline paths from s to t are $\{\overline{p}_1, \ldots, \overline{p}_k\}$, then each cost dimension c_i can be divided into k + 1 intervals: $[0, c_i^1), [c_i^1, c_i^2), \ldots, [c_i^k, \infty)$, where each c_i^j is the j^{th} cost value of criterion c_i sorted increasingly, and the entire space can be decomposed into $(k + 1)^{(n-1)}$ subspaces. Then for the subspaces with any interval falling into $[0, c_i^1)$, there is no valid path satisfying all the constraints at the same time. For the subspaces with no interval falling into $[0, c_i^1)$, there is always at least one path dominating all the constraints in it, and the one with the smallest distance is the result.

Next we prove this skyline path set is minimal. Suppose we remove any skyline path $\overline{p}_j = \{c_i^j\}$ from the skyline result set. Then the *MCSP* query whose constraint is within the subspace of $[c_1^j, c_1^{j+1}) \times [c_2^j, c_2^{j+1}) \times \cdots \times [c_k^j, c_k^{j+1})$ will have no valid path. Hence, \overline{p}_j cannot be removed and the skyline path set is minimal for all the *MCSP* queries between *s* and *t*.

In summary, building an index for *MCSP* query is equivalent to building the index for multi-dimensional skyline path query.

2.3 2-Hop Labeling

2-hop labeling is an index method that does not involve any graph search during query answering. It answers the shortest distance query by table lookup and summation. Specifically, $\forall u \in V$, we assign a label set $L(u) = \{v, w(v, u)\}$ to store the minimum weights between a set of hop vertices v to u. To answer a query q(s,t), we first determine the intermediate hop set $H = L(s) \cap L(t)$. Then we can find the minimum weight via the hop set: $\min_{h \in H} \{w(s, h) + w(h, t)\}$. In this work, we select H2H [35], the state-of-the-art 2-hop labeling, to support MCSP query since it can avoid graph traversal in both index construction and query processing. Specifically, Tree Decomposition [38] is the cornerstone of H2H, which maps a graph into a tree structure. We introduce it briefly as follows.

Definition 5 (Tree Decomposition) Given a graph G, its tree decomposition T is a rooted tree in which each node $X \in V$ is a subset of V. T has the following tree properties:

- 1. $\bigcup_{X_i \in V} X_i = V;$
- 2. $\forall (u, v) \in E, \exists X_i \text{ such that } \{u, v\} \subseteq X_i;$
- 3. $\forall v \in V$, the set $\{X | v \in X\}$ forms a subtree of T.

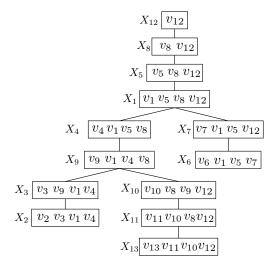


Fig. 3 Tree Decomposition Example

For instance, Figure 3 shows the tree decomposition of the example graph in Figure 2. The first vertex in each tree node is its representative vertex. This structure has a *Cut Property* that can be used to assign labels: $\forall s, t \in V$ and X_s, X_t are their corresponding tree nodes without an ancestor/descendent relation, their cuts are in their lowest common ancestor (LCA) node [4], which is the lowest tree node that has both X_s and X_t . For example, the tree nodes of v_2 and v_7 are X_2 and X_7 , and their *LCA* is $X_1 = \{v_1, v_5, v_8, v_{12}\}$. Then these four vertices form a cut between v_2 and v_7 . If s is t's descendant, then t can be viewed as a cut between itself and s. Therefore, the LCA of a vertex pair contains all the cuts between them. Accordingly, we assign labels to a vertex with all its ancestors in T_G . It should be noted that the vertices in each tree node are also in its label because of the Ancestor Property: $\forall X_v \in T_G, X_u (u \in$ $X_v \setminus \{v\}$ is an ancestor of X_v in T_G . For example, v_6 has labels of $\{v_7, v_1, v_5, v_8, v_{12}\} \supseteq \{v_1, v_5, v_7\}.$

3 MCSP-2Hop Labeling

In this section, we first present the *MCSP-2Hop* index structure and query processing, followed by the index construction, correctness proof and path retrieval.

3.1 Index Structure

Unlike the traditional 2-hop labeling whose label is only a vertex and its corresponding distance value, MCSP-2Hop's label is a set of skyline paths. Specifically, for each vertex $u \in V$, it has a label set $L(u) = \{(v, P(u, v))\}$, where v is the hop vertex $(\{v\} \text{ is } u$'s hop set) and P(u, v) is the skyline path set. We use L = $\{(L(u))|\forall u \in V\}$ to denote the set of all the labels. If L can answer all the *MCSP* queries in G, then we say L is a *MCSP-2Hop* cover. The detailed labels of the example graph in Figure 2 are shown in Table 1, with the rows being the vertices and columns being the hops. With the help of the tree decomposition in Figure 3, we can see each vertex stores all its ancestors on tree as labels. For example, X_{12}, X_8 and X_5 are the ancestors of X_1 , then they appear in v_1 's labels. Because X_2, X_{13} , and X_6 are the leaves, they will not appear in any vertex's labels. Some cells have several values because they are skyline paths. The details of the index construction will be presented in Section 3.3.

3.2 Query Processing

Given a *MCSP* query $q(s, t, \overline{C})$, we can answer it with the *MCSP-2Hop* in the same way like the single-criteria scenario: we first determine the common intermediate hop set $H = L(s) \cap L(t) = \{h|h \in X(LCA(s,t))\}$ by retrieving the vertices in the *LCA* of *s* and *t*, where LCA(s,t) returns the *LCA* of *X_s* and *X_t*. Then for each $h_i \in H$, we compute its candidate set $P_c(h_i)$ by concatenating the paths $P(s,h_i)$ and $P(h_i,t)$. By taking the union of $P_c(h_i)$ from all hops in *H*, we obtain the candidate set $P_c(H)$:

$$P_c(H) = \{P_c(h_i) | \{P(s, h_i) \oplus P(h_i, t)\}\}, \forall h_i \in H$$
$$= \bigcup \{p_j \oplus p_k\}, \forall p_j \in P(s, h_i) \land p_k \in P(h_i, t)$$

where \oplus is *path concatenation* operator that takes the sum of paths' weights and the corresponding costs. Each $P_c(h_i)$ contains all the pairwise skyline concatenation results, and $P_c(H)$ is their union.

During the concatenation, we maintain the current optimal result (i.e., the shortest one satisfying the constraint C) and keep updating it. Finally, after all the candidates are generated and validated, we return the optimal one as the MCSP result. For example, given a query $q(v_9, v_7, \{6\})$, the LCA of v_9 and v_7 in the tree is X_1 , and it contains vertices $H = \{v_1, v_5, v_8, v_{12}\}.$ For hop v_1 , $L(v_9)[v_1] = \{(3,7), (5,5)\}$ and $L(v_7)[v_1] =$ $\{(3,5),(4,0)\}$. Therefore, we can get four candidates $P_c(v_1) = \{(6, 12), (7, 7), (8, 10), (9, 5)\}.$ Only (9, 5) has a cost smaller than 6, so (9, 5) is the current best result. For hop v_5 , we can get candidates $P_c(v_5) = \{(4, 9), (5, 6), (5,$ (6,7), (7,4). Then (5,6) replaces (9,5) as it has smaller weight and meet the constraint condition as well. For hop v_8 , we can get candidates $P_c(v_8) = \{(4,5)\}$, and the current best result is updated to (4, 5). Finally, for hop v_{12} , we obtain the candidate $P_c(v_{12}) = \{(4,5)\}$, which is equal to the current best result. The final result is (4, 5).

	v_3	v_7	v_{11}	v_{10}	v_9	v_4	v_1	v_5	v_8	v_{12}
v_2	(1, 1)				(2, 5), (4, 3)	(1, 2)	(1, 2)	(2, 4), (4, 3)	(2, 4)	(3, 5), (7, 4)
v_3					(1, 4), (6, 3)	(2, 3), (3, 2)	(2, 3)	(3, 5), (4, 4)	(2, 6), (3, 5) (4, 4)	(3, 7), (4, 6) (5, 5)
v_6		(2, 0)					(2, 0)	(1, 1)	(3, 5), (4, 4) (5, 3)	(4, 2)
v_7							(3, 5), (4, 0)	(1, 3), (3, 1)	(3, 3)	(2, 2)
v_{13}			(2, 3) (5, 2)	$(3, 5) \\ (4, 0)$	$(4, 9), (5, 6) \\ (6, 1)$	(4, 9), (5, 7) (6, 4), (9, 2)	$\begin{array}{c} (6, 13), (7, 11) \\ (8, 8), (9, 6) \\ (12, 5) \end{array}$	$\begin{array}{c} (5, 11), (6, 9) \\ (7, 6), (8, 5) \\ (10, 4) \end{array}$	(3, 7), (4, 5) (5, 2)	(2, 6), (3, 4) (6, 3)
v ₁₁				(1, 2)	(3, 3)	(3, 4)	$(5, 8) \\ (7, 3)$	(4, 6), (5, 5) (6, 4)	(2, 2)	(1, 1)
v_{10}					(2, 1)	(2, 4), (5, 2)	$\begin{array}{c} (4, 8), (6, 7) \\ (7, 6), (8, 5) \end{array}$	(3, 6), (4, 5) (6, 4)	(1, 2)	(2, 3)
v_9						(2, 4), (3, 1)	(3, 7), (5, 5)	(3, 6), (4, 5)	(1, 2)	(2, 3)
v_4							(2, 4), (4, 3)	(1, 2)	(1, 2)	(2, 3)
v_1								(2, 2), (3, 1)	$\begin{array}{c} (3, 6), (5, 5) \\ (6, 4), (7, 3) \end{array}$	(4, 7), (6, 2)
v_5									(2, 4), (3, 3)	(3, 5), (4, 4) (5, 3)
v_8										(1, 1)
v_{12}									(1, 1)	

Table 1 MCSP-2Hop Labels of 2D Graph

As shown in the above example, although only 4 hops are needed, we actually run 10 path concatenation operations. Specifically, unlike the 2-hop labeling of the single-criterion case where only |H| times of adding is needed, the concatenation of the skyline paths makes hop computation much more time-consuming. Suppose the label of s to h has m skyline paths and the label of h to t has n skyline paths. Then for each intermediate hop, we have to compute mn times, and the total time complexity grows to O(mn|H|) instead of O(|H|). Therefore, pruning over this large amount of computation is crucial to the query performance and we will elaborate it in Section 5.

3.3 Index Construction

The index construction is made up of two phases: a bottom-up *Skyline Tree Decomposition* that gathers the skyline shortcuts, creates the tree nodes and forms the tree, and a top-down *Skyline Label Assignment* that populates the labels with query answering, as shown in Algorithm 1. It should be noted that both of these two phases do not involve the expensive skyline path search and only use the skyline path concatenation.

3.3.1 Skyline Tree Decomposition

We contract the vertices in the degree-increasing order, which is created by *Minimum Degree Elimination*[12, 29]. For each $v \in V$, we add a skyline shortcut p'(u, w)to all of its neighbor pairs (u, w) by $p(u, v) \oplus p(v, w)$. If (u, w) does not exist, then we use $p'_s(u, w)$ as its skyline path p(u, w) directly. Otherwise, we compute the skyline of p(u, w) and p'(u, w) in a linear time sortmerge way, which sorts the two path sets based on

Algorithm 1: MCSP-2Hop Construction **Input:** Graph G(V, E)Output: MCSP-2Hop Labeling L 1 // Tree Node Contraction while $v \in V$ has the minimum degree and $V \neq \phi$ do 2 $X_v = N(v), r(v) \leftarrow$ Iteration Number з for $(u, w) \leftarrow N(v) \times N(v)$ do 4 5 $P(u, w) \leftarrow Skyline(p(u, v) \oplus p(v, u), (u, w));$ $E \leftarrow E \cup (P(u, w)), V \leftarrow V - v,$ 6 $E \leftarrow E - (u, v) - (v, w);$ 7 // Tree Formation for v in r(v) increasing order do 8 $| u \leftarrow min\{r(u)|u \in X(v)\}, X_v.Parent \leftarrow X_u$ 9 10 // Label Assignment 11 $X_v \leftarrow \text{Tree Root}, Q.insert(X_v)$ 12 while $X_v \leftarrow Q.pop()$ do for $u \in \{u | X_u \text{ is ancestor of } X_v\}$ do 13 $P(v,u)) \leftarrow Skyline(P(v,w) \oplus P(w,u)), \forall w \in$ 14 $X_v;$ $L(v) \leftarrow (u, P(v, u));$ 15

16 Q.insert(
$$X_u$$
.children), $L \leftarrow L \cup L(v)$;

w first and obtain the new skyline paths by comparing them in the distance-increasing order. After that, a tree node X(v) is formed with v and its neighbors N(v), and all their corresponding skyline paths from vto N(v). The tree node X(v) is assigned an order r(v)according to the order when v is contracted. After contracting v, v and its edges are removed from G and the remaining vertices' degree are updated. Then we contract the remaining vertices in this way until none remains. The time complexity of the contraction phase is $O(|V|(max(|X_i|)^2 \cdot n \cdot c_{max}^{2(n-1)} \log c_{max} + \log |V|))$, where $max(|X_i|)$ is the tree width, c_{max} is the longest edge cost (including weights) and c_{max}^{n-1} determines the worst case of skyline path number, and $c_{max}^{2(n-1)}\log c_{max}^{2(n-1)}$ is concatenation complexity.

We use the graph in Figure 2 as an example. Firstly, we contract v_2 with $N(v_2) = \{v_1, v_3, v_4\}$. Because there is no edge between v_1 and v_3 , we add a shortcut (v_1, v_3) with by $w = w(v_1, v_2) + w(v_2, v_3) = 2$ and $c = c(v_1, v_2) + w(v_2, v_3) = 2$ $c(v_2, v_3) = 3$. Similarly, there is no edge between v_1 and v_4 , so we add a new edge (v_1, v_4) with $w = w(v_1, v_2) + w(v_1, v_2)$ $w(v_2, v_4) = 2$ and $c = c(v_1, v_2) + c(v_2, v_4) = 4$. As for v_4 and v_3 , we first generate a shortcut by $p(v_4, v_2) \oplus$ $p(v_2, v_3) = (2, 3)$. Then because there already exists an edge (3, 2) from v_4 to v_3 , we compute the new skyline paths between the shortcut and the edge, and get the new skyline paths $p(v_4, v_3) = \{(3, 2), (2, 3)\}$. After that, we remove v_2 from the graph, leaving v_1 's degree changed to 4, v_4 's degree remaining 5, and v_3 's degree remaining 3. We also obtained a tree node $X(v_2, v_3, v_1, v_4)$ with the skyline paths from v_2 to $N(v_2)$ and order $r(v_2) = 1$. This procedure runs on with the next vertex with the smallest degree. When all the vertices finished contraction, we have an order of $: v_2, v_3, v_6, v_7, v_{13}, v_{11}, v_{12}, v_{13}, v_{14}, v_{15}, v_{15$ $v_{10}, v_9, v_4, v_1, v_5, v_8, v_{12}.$

After that, we connect all the nodes to form a tree by connecting each tree node to its smallest order neighbor. For example, X_{10} has a neighbor set of $\{v_9, v_9, v_{12}\}$ and X_9 has the smallest order of them, so X_{10} is connected to X_9 as its child node.

3.3.2 Skyline Label Assignment

It should be noted the obtained tree preserves all the skyline path information of the original graph because every edge's information are preserved in the shortcuts. In fact, we can view it as a *superset* of the MCSP-CH result. Therefore, we can assign the labels with skyline search on this tree directly. However, it would be very time-consuming as the Sky-Dijk is much slower than Dijkstra's. To this end, we use the top-down label cascading assignment method that takes advantages the existing labels with query answering to assign labels to the new nodes.

Specifically, a label L(u) stores all the skyline paths from u to its ancestors. Therefore, we start from the root of the tree to fill all the labels. For root itself, it has no ancestor so we just skip it. Next for its child u, because the root is the only vertex in X(u) other than u, we add the root to u's label. Then for any tree node X(v), it is guaranteed that all its ancestors have obtained their labels. Then for any of its ancestor a_i , we compute its skyline paths by taking the skyline paths from $\{p(v, u) \oplus p(u, a_i) | \forall u \in X(v)\}$. The time complexity of the label assignment phase is $O(|V|max(|X_i|) \cdot n \cdot$ $c_{max}^{2n-2} \log c_{max}$), where *h* is the tree height. The space complexity of the labels is $O(h \cdot |V| \cdot c_{max}^{n-1})$.

For example in Figure 3, suppose we have already obtained the labels of X_1, X_5, X_8 , and X_{12} , and we are computing the labels of $X(v_4)$, which has an ancestor set of $\{v_{12}, v_8, v_5, v_1\}$. We take the computation of $L(v_4)[v_{12}]$ as example. X_4 has three vertices $\{v_1, v_5, v_8\}$ apart from v_4 , so we compute the skyline paths via these tree hops. To show the process clearly, we do not apply the pruning first.

$$\begin{aligned} P_c(h_1) &= p(v_4, v_1) \oplus p(v_1, v_{12}) \\ &= \{(2, 4), (4, 3)\} \oplus \{(4, 7), (6, 2)\} \\ &= \{(6, 11), (8, 6), (8, 10), (10, 5)\} \\ P_s(h_1) &= \{(6, 11), (8, 6), (10, 5)\} \\ P_c(h_5) &= p(v_4, v_5) \oplus p(v_5, v_{12}) \\ &= \{(1, 2)\} \oplus \{(3, 5), (4, 4), (5, 3)\} \\ &= \{(4, 7), (5, 6), (6, 5)\} \\ P_s(h_5) &= \{(4, 7), (5, 6), (6, 5)\} \\ P_c(h_8) &= p(v_4, v_8) \oplus p(v_8, v_{12}) \\ &= \{(1, 2)\} \oplus \{(1, 1)\} = \{(2, 3)\} \\ P_s(h_8) &= \{(2, 3)\} \end{aligned}$$

Because (2, 3) dominates all the others, we put (2, 3) into the label of $L(v_4)[v_{12}]$.

3.4 Correctness

In this section, we show that the MCSP-2Hop constructed in Algorithm 1 is correct, i.e., the MCSP query between any source vertex s and target vertex t can be correctly answered.

As proved in Theorem 1, the skyline paths between s and t are enough to answer any MCSP query, so we only need to prove the candidate set $P_c(H)$ covers all the skyline paths between s and t. Firstly, we introduce the following lemma:

Lemma 1 If a path p is a skyline path, the sub-paths on p are all skyline paths.

Proof. The proof of it can be found in [41]. \Box

Theorem 2 $P_c(h)$ covers all the skyline paths from s to t that travel via hop h.

Proof. Suppose p^* is a skyline path from s to t via h and $p^* \notin P_c(h)$. According to Lemma 1, p^* 's sub-paths $p^*(s,h)$ and $p^*(h,t)$ are also skyline paths from s to h and from h to t. If $p^*(s,h) \notin P(s,h)$ or $p^*(h,t) \notin P(h,t)$, it contradicts the definition that P(s,h) contains all the skyline paths from s to h, and similar for P(h,t). Therefore, $P_c(h)$ covers all the skyline paths from s to t via h.

Next we need to prove the union of all the hops $h \in H$ covers all the skyline paths between s and t. Because our 2-hop labeling is based on the graph cut, we only need to prove the following theorem:

Theorem 3 If the hop set H is the set of cuts between s and t, then $P_c(H) = \bigcup_{h_i \in H} P_c(h_i)$ covers all the skyline paths from s to t.

Proof. Similar to Theorem 2, we also prove it with contradiction. Suppose p^* is a skyline path and $p^* \notin P_c(H)$. Because H is the graph cut set, p^* has to travel through one of the cut vertex $h_i \in H$, which has a candidate set $P_c(h_i)$. However, $p^* \notin P_c(h_i)$ contradicts with Theorem 2. So every skyline path from s to t exists in $P_c(H)$. \Box

Finally, we prove the labels generated by Algorithm 1 is a *MCSP-2Hop*.

Theorem 4 L constructed by Algorithm 1 is MCSP-2Hop, that is $\forall (v, P(u, v)) \in L(u), (u, v \in V)$, the path set P(u, v) covers skyline paths between u, v.

Proof. Firstly, we define graph G(v) as the assembly of tree nodes from X_v to the root of skyline tree decomposition T_G . It can be easily obtained that G(v) is skyline preserved by referring to the distance preserved property of tree decomposition in [35]. Next, we prove that P(u, v) covers skyline paths between u, v through induction. We suppose that height h of tree root is zero and the height of one tree node is its parent's height plus one. For the root with h = 0, its label are MCSP-2Hop. For X_v with height h = 1, the labels in L(v)is also MCSP-2Hop because of the skyline preserved property. Then suppose that labels in L(v) with height h = i(i > 1) is MCSP-2Hop, we attempt to prove that labels in L(u) with h = i+1 are also MCSP-2Hop. Since G(u) is skyline preserved with $X_u \setminus \{u\}$ being u's neighbor set in G(u), then all the skylines paths must pass through vertices in this set. According to the top-down label assignment, the labels is obtained by concatenating the two paths with $X_u \setminus \{u\}$ being the hops, so the computed labels in L(u) are also MCSP-2Hop. Therefore, L constructed by Algorithm 1 is MCSP-2Hop. \Box

3.5 Path Retrieval

To retrieve the actual result path, we need to preserve the intermedia vertex in the labels. Specifically, during the *Tree Node Contraction* phase, we need to store the contracted vertex of each skyline path in each shortcut. During the path retrieval, suppose one of the skyline results is the concatenation of $s \to h$ and $h \to t$, then they are actually two shortcuts so we only need to insert the intermediate vertices recursively until all no shortcut remains to recover the original path.

4 Forest Hop Labeling

Due to the nature of skyline, the *MCSP-2Hop* size could be orders of magnitude larger than the distance labels, especially when the paths are long. Therefore, we present our *Forest Hop Labeling* to reduce the index size by partitioning the graph into regions and building a small tree for each region, and a boundary tree between regions.

4.1 Graph Partition

We partition G into a set $C = \{G_1, G_2, \ldots, G_{|C|}\}$ of vertex-disjoint subgraphs such that $\bigcup_{i \in [1, |C|]} G_i = G$. If an edge appears in two different subgraphs, it is a *Boundary Edge*, and its end vertices are called *Boundary Vertex*. Graph partitioning is a well-studied problem and we could use any existing solutions. In our implementation, we use the state-of-art *Natural Cut* method [7], because such an approach can create only a small number of boundary vertices.

4.2 Inner Partition Tree

Conceptually, we build a small tree (MCSP-2Hop) for each partition and these procedures can run in parallel. However, these trees cannot be constructed directly with only the subgraph information because the actual paths may take a detour out of the current partition and come back later. Therefore, we need to precompute the all-pair boundary results for each partition because these boundaries form the cut of a partition naturally and their all-pair results can cover all the detours. In other word, a complete graph of the boundaries is overlapped to the partition with each edge is a skyline path set. This procedure is also fast because we only need to run several search space reduced Sky-*Dijks* in parallel. When forming the tree nodes, we also follow the degree elimination order. However, we postpone the boundary contraction to the last phase because they are also part of the boundary tree and we can utilize them for faster query answering later on. The inner tree's time complexity is $O(|C||V_i|(max(|X_i|) \cdot n \cdot$ $c_{max}^{2n-2} \log c_{max}(max(|X_j|) + h_i) + \log |V_i|)$, where $|V_i|$ is the vertex set of subgraph G_i , h_i is the inner tree height, and X_j is the tree node belongs to G_i . As for the node number, tree width, tree height, and c_{max} for most of the sub-graphs are much smaller, it is much faster than the original big tree. As the constructions are dependent, they can run in parallel to achieve higher performance. The total inner tree label size is $O(|C| \times |V_i| \cdot |h_i| \cdot c_{max}^{n-1})$.

4.3 Boundary Tree

When we have a query from different partitions, we need inter-partition information to help answer it. One way is precomputing the all-pair boundary results. However, unlike the previous one, this all-pair result is much larger and harder to compute because it contains boundaries of all the partition and they are far away from each other. To avoid the expensive long-range *Sky-Dijk*, we also resort to the concatenation-based *MCSP-2Hop* to build a boundary tree.

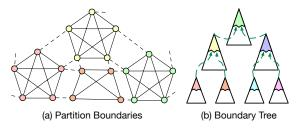


Fig. 4 Forest Hop Labeling

The boundary tree is built on a graph that contains all the boundary edges and all the partition-boundary all-pair edges, as shown in Figure 4-(a). Although we can still use the same degree elimination order to contract the vertices, its randomness ignores the property that these boundaries are the cuts of the partitions. As a result, the inner partition trees and the boundary tree has no relation and they can hardly interchange information. Therefore, we contract the boundaries in the unit of partition instead of degree: the boundaries from the same partition are contracted together in the same order of their inner tree. In this way, we can attach the inner partition trees to the boundary tree as shown in Figure 4-(b). Furthermore, only the new shortcuts need skyline concatenation while the existing ones can be inherited directly.

In terms of label assignment, we can populate the labels only to the boundaries and we call it *boundary label*. It has smaller index size but requires 6-hop in query answering. The boundary tree construction takes $O|B|(max(|X_j|) \cdot n \cdot c_{max}^{2n-2} \log c_{max}(max(|X_i|) + h_B) + \log |B|)$ and its label size is $O(h_B \cdot |B| \cdot c_{max}^{n-1})$, where B is the boundary set and h_B is the boundary tree height. We can further push down the boundary labels

to the inner labels and we call them *extended labels*. Specifically, for each inner partition tree, its ancestors in the boundary tree are also added to its labels. For example in Figure 4-(b), the green region have labels in every small tree, while the yellow region only appear in the yellow, red, and orange tree. The extended label assignment takes an extra $O(|C||V_i|(max(|X_j| \cdot c_{max}^{2n-2} \log c_{max}(max(|X_j|) + h_i + h_B)) + \log |V_i|))$ time and $O(h_B \cdot |V - B| \cdot c_{max}^{n-1})$ space.

4.4 Query Processing

Depending on the locations of the two query points s and t, we discuss the following situations:

- 1. s and t are in the same partition: Because the all-pair boundary information is considered during construction, we can use the local partition tree directly to answer it.
- 2. *s* and *t* are all boundaries: It can be answered with the boundary label directly.
- 3. s is in one partition and t is another's boundary: If we only have the boundary label, then we need to first find the results from s to its boundaries within the local label, then concatenate the results from these boundaries to t using the boundary labels, and it takes 4 hops. If we have the extended labels, we can use it as a 2-hop label directly.
- 4. s and t are in different partitions: If we only have the boundary label, then we need to first find the results from s to its boundaries within the local label, then concatenate the results from these boundaries to t's boundaries using the boundary labels, and finally concatenate these results to t with t's local labels. Obviously, this is a 6-hop procedure. Similar to the previous case, if we have the extended labels, we can use it as a 2-hop label directly. More advanced query processing techniques will be presented in the next section.

5 Skyline Path Concatenation

In this section, we present insights of the skyline path concatenation that speedup the index construction and query processing. Specifically, we first discuss how to concatenate two skyline path sets via single hop in Section 5.1, which is used in the *tree node contraction* phase of index construction. Then we extend to multiple hops in 5.2, which is used in the *label assignment* phase of index construction and query processing. Finally, we explain how to efficiently answer *MCSP* in Section 5.3 and how to apply these techniques to *forest labels* in Section 5.4. $\begin{array}{l} P_1 = p_{<i} \, (s,h) \oplus \, p'_{<j}(h,t) \\ P_2 = p_{>i} \, (s,h) \oplus \, p'_{>j}(h,t) \\ P_3 = p_{<i} \, (s,h) \oplus \, p'_{>j}(h,t) \\ P_4 = p_{>i} \, (s,h) \oplus \, p'_{<j}(h,t) \end{array}$

Fig. 5 Concatenated Path Category

5.1 Single Hop Skyline Path Concatenation

Given two sets of skyline paths P(s, h) and P(h, t) with sizes of m and n, it takes two operations (O(mn)) time path concatenation and $O(mn \log mn)$ time skyline path validation) to obtain the skyline result. Because the mnconcatenation is inevitable, we aim to speedup the validation by exploring the concatenation properties first. In the following, we first present the observations and algorithms for the 2D skyline path concatenation as it is simpler and has some unique characteristics. Then we generalize to the multi-dimensional case.

5.1.1 2D Skyline Path Concatenation Observations

The 2D skyline dataset has a unique characteristic compared with the multi-dimensional skyline dataset: when we sort all the data in the weight-increasing order, their costs are naturally sorted in the decreasing order. Therefore, we have the following four observations to help improve the concatenation efficiency. We first dig into the simplest 1-n / m-1 skyline concatenation. The following property proves that we do not need validation for this simple case:

Property 1 (1-n / m-1 Skyline) $\forall p \in P(s,h), p \oplus P(h,t)$ can generate n = |P(h,t)| paths that cannot dominate each other. Similarly, $\forall p' \in P(h,t), P(s,h) \oplus p'$ can generate m = |P(s,h)| paths that cannot dominate each other.

Proof. We only need to prove the first half. Suppose we choose p(w, c) from P(s, h). Because P(h, t) is the skyline path set, we select any two paths from it: $p_1(w_1, c_1)$ and $p_2(w_2, c_2)$. Suppose $w_1 \leq w_2$ and $c_1 \geq c_2$, then this relation still holds because $w_1 + w \leq w_2 + w$ and $c_1 + c \geq c_2 + c$.

Next we explore the *m*-*n* concatenation case. Suppose all the skyline paths are sorted in the weightincreasing order. We define $p_i(s,h) = (w_i, c_i)$ $(i \in [1, m])$ as the i^{th} skyline path in P(s,h), $p'_j(h,t) = (w'_j, c'_j)$ $(j \in [1, n])$ as the j^{th} skyline path in P(h, t), and p_i^j as the concatenation path of $p_i(s,h)$ and $p'_j(h,t)$. Therefore, p_1^1 is the concatenation of the first skyline path in P(s,h) and the first path in P(h,t), and P_m^n is the concatenation of the last skyline path in P(s,h) and the last one in P(h, t). Then they have the following property:

Property 2 (Endpoint Skyline) p_1^1 and p_m^n are two endpoints of the concatenation results and they are skyline paths.

Proof. $p_1^1 = p_1(s,h) \oplus p'_1(h,t) = p(w_1 + w'_1, c_1 + c'_1)$. Because w_1 is the smallest in $p_1(s,h)$ and w'_1 is the smallest in $p'_1(h,t)$, $w_1 + w'_1$ is still the smallest weight in P_c . Similarly, $p_m^n = p_m(s,h) \oplus p'_n(h,t) = p(w_m + w'_n, c_m + c'_n)$ has the smallest cost in P_c . Therefore, no other path in P_c can dominate p_1^1 and p_m^n .

Finally, we explore the domination relations among the paths between the endpoints. Given any concatenated path p_i^j , we can classify the other paths (except the ones generated by p_i and p'_j) into four categorizes as shown in Figure 5. The following two properties provide the dominance relations between p_i^j and these four path sets.

Property 3 (Side-Path Irrelevant) The concatenated path p_i^j cannot be dominated by the paths in P_1 and P_2 .

Proof. $\forall p_k \in p_{<i} \text{ and } p'_k \in p'_{<j}, c_k > c_i \text{ and } c'_k > c_j.$ Therefore, $c_k + c'_k > c_i + c'_j$, so P_1 cannot dominate p_i^j . Similarly, $\forall p_k \in p_{>i}$ and $p'_k \in p'_{>j}, w_k > w_i$ and $w'_k > w_j$. Therefore, $w_k + w'_k > w_i + w'_j$, so P_2 cannot dominate p_i^j .

Property 4 (Cross-Path Relevant) p_i^j is a skyline path iff it is not dominated by any path in P_3 and P_4 .

Proof. $\forall p_k \in p_{\leq i}$ and $p'_k \in p'_{>j}$, we have $c_k > c_i$ and $c'_k < c_j$, $w_k > w_i$ and $w'_k < w_j$, so $c_k + c'_k$ has no relation with $c_i + c'_j$, and $w_k + w'_k$ has no relation with $w_i + w'_j$. Therefore, paths in P_3 has the possibility to dominate p^j_i , and same for P_4 . In other words, it is the paths in P_3 and P_4 that determines if p^j_i could be a skyline path or not.

5.1.2 Efficient 2D Skyline Path Concatenation

The above properties enable us to reduce the validation operations and speed up the 2D concatenation. The following theorem further reduces the comparison number in the validation operation:

Theorem 5 Suppose the concatenated paths are coming in the weight-increasing order. We have k skyline paths and a new path p_{k+1} comes with weight larger than w_k . If p_k cannot dominate p_{k+1} , then p_{k+1} must be a skyline path. *Proof.* p_{k+1} cannot be dominated by latter paths because $w_{k+1} \leq w_j, \forall j > k+1$. p_k has the smallest cost of the current skyline paths. If $c_k \geq c_{k+1}$, then the other paths' cost are also larger than c_{k+1} . Therefore, if p_k cannot dominate p_{k+1} , then no future path can dominate it.

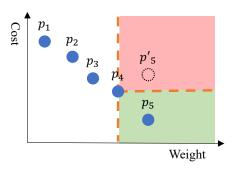


Fig. 6 Next Skyline Path Validation

For example in Figure 6, we have a set of skyline paths $\{p_1, p_2, p_3, p_4\}$ sorted in the weight-increasing order and p_5 is the next concatenated path with the next smallest weight. Therefore, p_5 can only locate in the right regions of p_4 . If p_5 is in the red region, it is dominated by p_4 and discarded; If p_5 is in the green region, it will become the next skyline path.

Based on Theorem 5, we propose an efficient skyline path concatenation as shown in Algorithm 2. As proved in Property 2, $p_1^1 = p_1(s, h) \oplus p'_1(h, t)$ is definitely a skyline result and we put it into the result set P_s . Because the next path with the smallest weight is either p_1^2 or p_2^1 , we put them in a priority queue Q as candidates. Then we iterate the candidate queue until it is empty. Each time we retrieve the top path p_i^j in Q and compare it with the last path in P_s . If p_i^j is not dominated, we put p_i^j into P_s . Then we generate the next two candidates p_{i+1}^j and p_i^{j+1} if they exist. However, we do not insert them into Q directly as they could be dominated by the last path in P_s already, or they could have already been generated by other paths. Therefore, we use the LazyInsert to identify the next set of candidates that are not dominated (Line 16 and 25) and not generated (Line 12 and 21) recursively. In this way, the pruning power of the current skyline path is maximized, and we could have a Q of smaller size and eliminate the redundancy.

Correctness: Firstly, because we generate and test both p_{i+1}^j and p_i^{j+1} of all p_i^j even if some of them are not inserted into Q, we have produced all mn candidates. Secondly, because Q is sorted by weight, and both p_{i+1}^j and p_i^{j+1} have larger weight than p_i^j , we visit the p_i^j from Q in the weight-increasing order. Therefore,

Algorithm 2: Efficient 2D Skyline Path Concatenation **Input:** Sorted Skyline Path Set P(s, h) and P'(h, t)**Output:** Skyline Concatenated Path $P_s \subseteq P(s,h) \oplus P'(h,t)$ 1 $p_1^1 \leftarrow p_1(s,h) \oplus p_1'(h,t); P_s.insert(p_1^1);$ **2** $p_1^2 \leftarrow p_1(s,h) \oplus p_2'(h,t); Q.insert(p_1^2);$ **3** $p_2^1 \leftarrow p_2(s,h) \oplus p_1'(h,t); Q.insert(p_2^1);$ while !Q.empty() do 4 $p_i^j \leftarrow Q.pop(); p_{max} \leftarrow P_s[|P_s| - 1];$ 5 if $c_i^j \leq c_{max}$ then 6 $P_s.insert(p_i^j);$ 7 LazyInsert(i, j);8 9 return P_s ; 10 **Procedure** LazyInsert(i, j) $\mathbf{if} \ i+1 < m \ \mathbf{then}$ 11 if p_{i+1}^j is visited then 12 LazyInsert(i+1, j);13 break: 14 $p_{i+1}^j \leftarrow p_{i+1}(s,h) \oplus p_j'(h,t);$ 15 if $c_{i+1}^j > c_{max}$ then 16 LazyInsert(i+1, j);17 18 else $Q.insert(p_{i+1}^j)$ 19 $\begin{array}{c|c} \mathbf{if} \ j+1 < n \ \mathbf{then} \\ & | \ \mathbf{if} \ p_i^{j+1} \ is \ visited \ \mathbf{then} \end{array}$ 20 21 LazyInsert(i, j+1);22 break: 23 $p_i^{j+1} \leftarrow p_i(s,h) \oplus p_{j+1}'(h,t);$ $\mathbf{24}$ if $c_i^{j+1} > c_{max}$ then 25 26 LazyInsert(i, j + 1);else 27 $Q.insert(p_i^{j+1})$ 28

according to Theorem 5, Algorithm 2 returns a set of concatenated skyline paths.

Complexity: The maximum depth of Q is log(mn), so it takes $O(mn \log(mn))$ to pop out all the elements. Since we just check the dominant relation once for each connecting path, the skyline validation time for each path is constant. Although the worst case time complexity of concatenating all the skyline paths via h is still $O(mn \log(mn))$, the LazyInsert pruning can keep the size of Q small in practice.

5.1.3 Multi-Dimensional Skyline Path Concatenation

Although the previous observations, theorems, and algorithms efficiently reduce the complexity of skyline path validation in 2D road networks, they take the advantages of the 2D skyline path cost being natural ranking when sorted in weight-increasing order, which does not hold in the higher dimensional space. For instance,

Table 2 An Example of 4D Skyline Paths

P_c	w	c_1	c_2	c_3
p_1	2	4	10	2
p_2	2	4	9	3
p_3	3	7	7	10
p_4	5	3	9	3
p_5	6	6	8	4

in algorithm 2, when a new path p_i^2 is concatenated, its weight must be no less than all the skyline paths in P_s . Thus, we only need to compare the cost of p_i^2 with the cost of the ranked last path in P_s , which has the minimum cost. However, this skyline validation method will be not feasible when each path has multiple costs, as we can not guarantee the ordering of costs for a weightsorting multi-skyline path set. For example in Table 2, it has five 4D skyline paths. Even though we sort them by the weigh-increasing order, the remaining three costs have no order at all. To reduce the comparison number of skyline validation in paths with multiple costs, we first investigate into the order properties of the multidimensional skyline paths:

Definition 6 (Cost Rank) Given a set of skyline paths in a *n*-dimensional graph, we sort them in each of the cost c_i in the increasing order. Then $r_i[p_k]$ denotes the rank of path p_k in cost c_i .

For example, in Table 2, we have a set of skyline paths $\{p_1, p_2, p_3, p_4, p_5\}$. On each dimension, we rank the paths with increasing order, which is shown in Figure 7 (ignore p_6 at this stage). Then $r_1[p_4] = 1$ because p_4 has the smallest value in cost c_1 . Similarly, $r_2[p_5] = 2$ and $r_3[p_4] = 3$. For each path p, it has a rank in each dimension, and the following *distinct criterion* is the one we are most interested in:

Definition 7 (Distinct Criterion) Among the *n* rankings of a path *p* in *G*, its *Distinct Criterion* is the one with the highest rank denoted as $c_{dc}[p]$.

For example, p_3 's distance criterion is c_2 as it is the smallest compared its ranking in other criteria: $r_w[p_3] = 3$, $r_1[p_3] = 5$, and $r_3[p_3] = 5$. Similarly, the distinct criterion of p_1 is w, $c_{dc}[p_2]$ is c_3 , $c_{dc}[p_4]$ is c_1 , and $c_{dc}[p_5]$ is c_2 . Then we utilize the distinct criterion to further investigate the dominant relation in the high-dimensional space:

Lemma 2 Suppose we already have k skyline paths, and we aim to test a new path p_{k+1} with weight nosmaller than the existing ones. After inserting into the existing criteria sorting lists, we can obtain the ranks m_i of p_{k+1} in each criteria c_i . Suppose p_{k+1} is ranked last among all the paths with the same value. Then all the paths $P_i^{>m}$ that have ranking lower than m_i have larger value than p_{k+1} in criteria c_i , and they cannot dominate p_{k+1} .

Proof. Because the dominance relation requires smaller value, they cannot dominate p_{k+1} .

For example in Figure 7, we insert a new path $p_6 = (8, 5, 8, 9)$. As p_6 has greater weight than the five existing paths, it must be ranked last on dimension w. Then, we find the ranks of p_6 on other dimensions, which are highlighted in red. p_6 is ranked 4, 3 and 5 in c_1 , c_2 and c_3 . Then along criteria c_2 , paths $P_c^{>3} = \{p_2, p_4, p_1\}$ have lower ranking and larger values than p_4 , so they cannot dominate p_6 . We can have the following lemma by taking complementary set of Lemma 2.

Lemma 3 Following Lemma 2, all the paths $P_i^{\leq m}$ that have ranking higher in criteria c_1 than p_{k+1} are possible to dominate p_{k+1} .

2 For example in Figure 7, $P_1^{\leq 4} = \{p_4, p_1, p_2\}$ can possibly dominate because they rank higher than p_6 along c_1 . Now we have the sufficient and necessary requirement for p_{k+1} being a new skyline path:

Theorem 6 Following Lemma 3, p_{k+1} is a skyline path if and only if none of the m-1 higher ranking paths $P_i^{\leq m}$ in any criteria c_i can dominate p_{k+1} .

Proof. Because the paths $P_i^{\leq m}$ have either equal or smaller values than p_{k+1} along criteria c_i , then the other paths $P_i^{>m}$ have larger values and cannot dominate p_{k+1} . Therefore, if none of the paths in $P_i^{\leq m}$ can dominate p_{k+1} , then no existing skyline path can dominate p_{k+1} , so p_{k+1} is a skyline path.

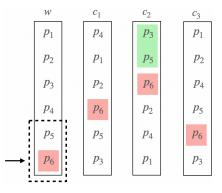


Fig. 7 Next Skyline Path Validation in Multi-dimensions. New $p_6 = (8, 5, 8, 9)$.

Although any criterion can work for Theorem 6, not all of them have the same quality. For instance, along the dimension w, p_{k+1} is ranked last and has k possible dominating paths, so we have to compare p_{k+1} with all k previous paths. Therefore, using the criterion with the least number of possible dominating path would be beneficial, and the distinct criterion $c_{dc}[p]$ is guaranteed to have the smallest $P_i^{\leq m}$ as p_{k+1} ranks highest along it. Then we have the following tighter condition:

Theorem 7 p_{k+1} is a skyline path if and only if none of the m-1 higher ranking paths $P_i^{\leq m}$ in the distinct criteria $c_{dc}[p]$ can dominate p_{k+1} .

The complexity of using Theorem 7 is $O((|P_{r_{dc}[p_{k+1}]}^{\leq m}|+logk) \times n)$. It requires obtaining all the ranks first and comparing with all the criteria. One way to improve the efficiency is converting the value comparison to the dominating path set intersection:

Theorem 8 Suppose we have obtained all the $P_i^{\leq m_i}$, then p_{k+1} is a skyline path $\Leftrightarrow \bigcap_{i \in [1,n]} P_i^{\leq m_i} = \phi$

Proof. Suppose $\exists p_i \in \bigcap_{i \in [1,n]} P_i^{\leq m_i}$, then p_i has higher rank than p_{k+1} in all criteria, so p_i dominates p_{k+1} and p_{k+1} is not a skyline path.

As the intersection result cannot become larger, we can compute the result in the $|P_i^{\leq m_i}|$ increasing order to keep reducing the intermediate result size. This order can also be used in the value testing method. To further reduce the sorting complexity, we apply the *lazy comparison* to only continue the sorting on the criteria when needed. We first introduce the hierarchical approximate rank as follows:

Definition 8 (Hierarchical Approximate Rank) Given a set of *m* sorted numbers *S* and a query value *q*, *q*'s rank binary search at level h_0 is $HA_0(q) = m/4$ if q < S[m/2] and $HA_0(q) = m/2$ if $q \ge S[m/2]$. Suppose we are at level h_i and the current *HA-Rank* is $HA_i(q)$, then for the next level h_{i+1} , we have the following three scenarios: 1) $HA_{i+1}(q) = (2HA_i(q) -$ 1)/2 if $q < S[HA_i(q)]$; 2) $HA_{i+1}(q) = HA_i(q)$ if $q \ge$ $S[HA_i(q)]$ and $q < S[HA_{i-1}(q)]$; and 3) $HA_{i+1}(q) =$ $(2HA_i(q)+1)/2$ if $q \ge S[HA_i(q)]$ and $q \ge S[HA_{i-1}(q)]$. Regardless of the level number, the *HA-Rank* are compared with their values.

The intuition behind it is that we set the HA-Rank optimistically. When q is smaller than the value at the current HA-Rank, we set it to a smaller HA-Rank; when q is not smaller than the value at the current HA-Rank but smaller than the previous one, we keep the current HA-Rank; when q is not smaller than the values at the current HA-Rank; when q is not smaller than the values at the current HA-Rank; when q is not smaller than the values at the current HA-Rank and the previous one, we set it to a larger rank.

Now in our case of k *n*-dimensional skyline paths, we sort them using the *HA-Rank* with query value p_{k+1} .

Specifically, each time we update the *HA-Rank* of the criterion that has the highest *HA-Rank* value until one criterion has reached the actual data. Then this criterion is p_{k+1} 's distinct criterion, and we have also got p_{k+1} 's rank on it. We can keep sorting to get the 2^{nd} , 3^{rd} till the last distinct criterion if keeps searching on. Algorithm 3 shows the details of the validation using the lazy comparison with *HA-Rank*.

Algorithm 3: Multi-Dimension Skyline Path
Intersection Validation
Input: <i>n</i> -Dimensional Skyline Paths $\{p_1, \ldots, p_k\},\$
new path p_{k+1}
Output: If p_{k+1} is a skyline path
1 $(c,m) \leftarrow HA_Sort(p_{k+1}); \triangleright c$ is the distinct criteria
and m is its corresponding rank;
2 $P' \leftarrow P_c^{\leq m};$
3 counter $\leftarrow 1$;
4 while $P' \neq \phi$ and counter $< n \operatorname{do}$
5 $(c',m') \leftarrow HA_Sort(p_{k+1});$
$6 \qquad P' \leftarrow P' \bigcap P_{c'}^{\leq m'};$
$\begin{array}{c} 6 \\ P' \leftarrow P' \bigcap P_{c'}^{\leq m'}; \\ 7 \\ counter \leftarrow counter + 1; \end{array}$
s if $P' \neq \phi$ then
9 return p_{k+1} is a skyline path
10 else
11 return p_{k+1} is not a skyline path

However, the efficiency of Algorithm 3 depends on the number of the paths having higher or equal ranking than the new coming path p_{k+1} . If p_{k+1} ranks very low on distinct criterion, then we may compare a large amount of skyline paths, which is still time consuming. Thus, we provide a pruning technique to identify the non-skyline earlier with the help of the following theorem.

Theorem 9 Suppose we have obtained all the $P_i^{>m_i}$, then p_{k+1} is not a skyline path $\Leftrightarrow |\bigcup_{i \in [1,n]} P_i^{\leq m_i}| < k$.

Proof. We proof it by contraction. Suppose p_{k+1} is a skyline path and there are k-1 skyline paths having lower ranking than p_{k+1} on at least one criterion. As p_{k+1} has the larger weight than these k paths. We only need to consider the rankings on the criteria of costs. Except p_{k+1} , k paths are considered in the rankings. Thereby, it must has at least one skyline path p_i , $\forall i \leq k$, having higher or equal ranking than p_{k+1} on all the criteria of costs. According to definition 3, p_i can dominate p_{k+1} . Since the assumption is false, Theorem 9 is true.

Therefore, when $c_{dc}[p_{k+1}]$ is very low like falling into the last quarter, we can use Theorem 9 to do the validation instead of using the intersection. We can further terminate earlier when the distinct criteria is smaller than a threshold according to the following theorem:

Theorem 10
$$p_{k+1}$$
 is not a skyline path $\Leftrightarrow r_{dc}[p_{k+1}] > k+1-\frac{k}{n-1} = k(1-\frac{1}{n-1}).$

Proof. Because $r_{dc}[p_{k+1}]$ has the highest rank, then p_{k+1} 's ranks on other criteria cannot be higher. In other words, there are at most $k+1-r_{dc}[p_{k+1}]$ paths in each $P_i^{>m_i}$. Therefore, if $(k+1-r_{dc}[p_{k+1}]) \times (n-1) < k$, then $\sum |P_i^{>m_i}| < k \Rightarrow |\bigcup_{i \in [1,n]} P_i^{\leq m_i}| < k$.

Although Theorem 10 seems loose at the first glance, it becomes power when k is big and n is small. For instance, when n is 4 and k is 10,000, then when $r_{dc}[p_{k+1}]$ is larger than $10000 \times (1 - \frac{1}{4-1} = 6667)$, we can prune p_{k+1} safely.

5.2 Multiple Hop Skyline Path Concatenation

In the previous subsections, we have illustrated how to identify all the skyline paths from s to t when h_i is the unique intermediate hop. However, the intersection of s' out-label and t's in-label may contain multiple hops. In this case, the identified skyline paths via h_i could be dominated by the skyline paths via other intermediate hops. Therefore, after we produce all the skyline paths via each intermediate hop, we need further validation on these path sets. Obviously, it is very time-consuming due to the large concatenation number and time complexity. Therefore, in this section, we introduce some pruning methods to screen the skyline paths via different hops before the actual concatenation to reduce total concatenation number. We first introduce the Rectangle Pruning for 2-dimensional graph in Section 5.2.1, and then generalize it to n-Cube pruning for n-dimensional graph in Section 5.2.2.

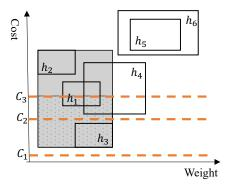


Fig. 8 Multiple Skyline Rectangles and CSP Query Rectangle (Shaded)

5.2.1 Rectangle Pruning for 2D Graph

Given two skyline path sets P(s, h) and P(h, t), according to Property 2, p_1^1 and p_m^n are the two end points and they can determine a rectangle $[w_1^1, w_m^n] \times [c_1^1, c_m^n]$ (p_1^1, p_2^1) as the top-left and p_m^n as the bottom-right) such that all the other skyline paths must locate in it. Therefore, we can use this rectangle to approximate the skyline paths distribution of a hop without computing them. In other word, this rectangle is a MBR (Minimum Bounding Rectangle) for all the skyline paths via h. For example in Figure 8, suppose we have the skyline rectangles of six hops and each of them is identified with only two computations for the two endpoints. Among these end points, we find one with the smallest weight and another one with the smallest cost, then we can obtain a new *hop rectangle* that guarantees the all the skyline results must be inside it (the shaded area formed by top-left of h_2 and the bottom-right of h_3). We only consider the rectangles of hops that intersect or inside query rectangle as our final concatenated hops. For instance, as the rectangle h_5 and h_6 are outside the query rectangle, we can prune them directly. For h_4 , we further consider the paths with weight less than $w(p_n.h_3)$. Finally, all the paths in h_1 , h_2 and h_3 need actual concatenations. The detailed pruning procedure is described in Algorithm 4. The time complexity is $O(max|X_i|)$ as $max|X_i|$ is max size of H.

For example, in the label assignment example of Section 3.3.2, we first compute three rectangles of the corresponding hops: $h_1 : [6, 11] \times [10, 5]; h_5 : [4, 7] \times [6, 5]; h_8 : (2, 3)$. Because (2, 3) dominates the other two rectangles, we prune h_1 and h_5 and return (2, 3) directly as the skyline path.

Algorithm 4: Rectangle-based Hop Pruning					
Input: The Hop Set H in LCA of s and t					
Output: Pruned hop set H'					
1 $TL \leftarrow (\infty, 0), BR \leftarrow (0, \infty);$ \triangleright Two end-point					
2 foreach $h_i \in H$ do					
3 $P(s,h_i) \leftarrow L(s)[h_i], P(h_i,t) \leftarrow L(t)[h_i];$					
4 $p_1^1 \leftarrow p_1(s, h_i) \oplus p_1(h_i, t);$ \triangleright Top Left					
5 $p_m^n \leftarrow p_m(h_i, t) \oplus p_n(h_i, t);$ \triangleright Bottom Right					
6 if $p_1^1.w < TL.w$ then					
7 $\[\] TL \leftarrow p_1^1;$					
s if p_m^n). $c < BR.c$ then					
9 $BR \leftarrow p_m^n;$					
10 $\begin{bmatrix} Rectangle[h_i] \leftarrow (p_1^1, p_m^n); \end{bmatrix}$					
11 $R \leftarrow (TL, BR);$					
12 foreach $h_i \in H$ do					
13 if $R \cap Rectangle[h_i] \neq \phi$ then					
14					
15 return H' ;					

5.2.2 n-Cube Pruning for n-Graph

Different from the 2D scenario, in the multi-dimensional road networks, such rectangles can not be found, as the Property 2 cannot hold for the concatenated skyline paths with over 2 criteria. This is caused by the fact that the path with the largest weight does not necessarily have the largest cost in each dimension. For instance in Table 2, p_5 has the largest w but it does not have the largest cost in any of the three cost dimensions. Therefore, we can only find a hop rectangle in each 2D subspace, i.e., hop rectangles based on all two criteria combinations. By intersecting the projection of these faces, we obtain a hypercube that encloses all the concatenated skyline paths. For better description of the pruning in *n*-graph, we first map the *n*-graph to a *n*-dimensional space: Given a *n*-dimensional graph G(V, E) and *n*-dimensional space $D^n = \{d_0, d_1, \dots, d_{n-1}\},\$ for arbitrary path p, we use dimension d_0 to describe the value of w(p), and d_i to describe the value of $c_i(p)$, where $i \in [1, n-1]$. Now we are ready to describe the *n*-Cubes.

Definition 9 (Skyline Path Set Intervals) Given a path set P_c and its corresponding space D^n , $\forall d_i \in D^n$, its lower-bound $Min(d_i)$ is the smallest value of all path $p \in P_c$ on dimension d_i . Similarly, its upperbound $Max(d_i)$ is the largest value of all path on d_i . An interval $I_i = [Min(d_i), Max(d_i)]$ covers all the path values in P_c on dimension d_i .

Definition 10 (*n*-Cube) Given a path set P_c , a *n*-cube $\Gamma^n(P_c) = \{I_0, I_1, ..., I_{n-1}\}$ covers all the skyline paths in P_c .

We use the following *supremum* and *infimum* to assist the pruning:

Definition 11 (*n***-Cube Supremum and Infimum)** For a *n*-cube Γ^n , its supremum $Sup[\Gamma^n(P_c)] = \{Max(d_0), ..., Max(d_{n-1})\}$ is a set that contains the upper-bounds of P_c on each dimension, and its infimum $Inf[\Gamma^n(P_c)] = \{Min(d_0), ..., Min(d_{n-1})\}$ is a set that contains the lower-bounds of P_c .

For instance in Table 2, there are five skyline paths in P_c . We use d_0 to denote skyline path values on criterion w, and d_1 to d_3 to denote the values on the criteria from c_1 to c_3 . As the smallest value on d_0 is 2 and the largest on is 6, we can find a set $I_0 = [2,6]$ to contain the five skyline path values on d_0 . By the same token, we obtain $I_1 = [3,7]$, $I_2 = [7,10]$, and $I_3 =$ [2,10]. Therefore, we can identify a 4-cube $\Gamma^4(P_c) =$ $\{[2,6],[3,7],[7,10],[2,10]\}$ for the example skyline paths. Note that this 4-cube can cover all skyline path values in table 2. In addition, $Inf[\Gamma^4(P_c)] = \{2, 3, 7, 2\}$ and $Sup[\Gamma^4(P_c)] = \{6, 7, 10, 10\}$. Naturally, we have the following property:

Property 5 Given a set of *n*-dimensional skyline paths P_c , its *n*-cube $\Gamma^n(P_c)$ contains all the paths in P_c .

Similar to the 2D scenario, we first create the ncube for each hop to approximate the concatenation result space. According to definition 10, to identify a *n*-cube of hop h_k , we need to computing both the lowest bound and the highest bound on each dimension. Specifically, we compute the concatenated skyline path $p_{Min(d_i)}$ with the smallest value on dimension d_i . Suppose p has the smallest value on d_i in $P(s, h_k)$ and p' has the smallest value on d_i in $P(t, h_k)$. Then $Min(d_i)$ can be obtained by concatenating p and p'. If $p_{Min(d_i)}$ is a unique path that has the smallest value on d_i , we can easily prove that $p_{Min(d_i)}$ must be a concatenated skyline path. Thus, the d_i value of $p_{Min(d_i)}$ must be the lower-bound of d_i for all the concatenated skyline paths. We can use the same way to compute the upper-bound by finding $Max(d_i)$ in both $P(s, h_k)$ and $P(t, h_k)$. However, different to the 2D case, we can not guarantee that the concatenated path with the largest value on d_i is a *n*-dimensional skyline path. Therefore, the obtained upper-bounds are actually looser than the actual bounds. For ease of presentation, we refer to ncube of concatenated skyline path set via h_k as $\Gamma(h_k)$, and $\Gamma(h_k) \supseteq \Gamma(P(s, h_k) \oplus P(h_k, t))$. Also, we refer to $Sup[\Gamma^n(h_k)]$ and $Inf[\Gamma^n(h_k)]$ as $Sup(h_k)$ and $Inf(h_k)$, if no special instructions on dimensions are needed.

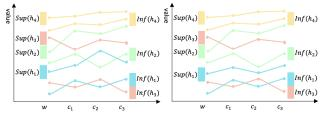


Fig. 9 Supremum and Infimum for Hops (left) and Supremum Shrinking(right)

Because the *n*-cube is a hypercube, it is difficult to clearly demonstrate a range of skyline paths in an example plot like as the hop rectangle in 2D. Nevertheless, if we treat the dimensions as *x*-coordinates and supremum/infimum values on each dimension as *y*-coordinates, we are able to map a *n*-cube to a 2D plot in the form of two polylines. For instance, Figure 9 (left) shows four 4-cubes, each represented by two polylines with the same color. In the following, we discuss the *n*-cube pruning with the help of Figure 9. Property 6 (n-Cube Dominance) Given any two ncube Γ_i and Γ_j , if $Sup[\Gamma_i]$ dominates $Inf[\Gamma_j]$, then Γ_i dominates Γ_j and all the paths in Γ_j are also dominated by the paths in Γ_i .

For example in Figure 9, the polyline $Sup(h_4)$ is over the supremum of other three 4-cube. Therefore, all the paths in $\Gamma(h_4)$ have greater value on each dimension than the paths in other 4-cubes. However, as the polylines of other three 4-cubes are intersected with each other, we need further pruning method on them.

As discussed previously, the infimum of each estimated hop's *n*-cube $\Gamma(h_i)$ is fixed, but the supremum is loose. Therefore, it is promising to further prune more hops by shrinking the supremums, which could be achieved by concatenating the skyline paths on some hops earlier. For instance in Figure 9, if we first compute all the concatenated skyline paths on h_1 , we can obtain a fixed $Sup(h_1)$, which is shrunken to the position in Figure 9 (right). Thus, $\Gamma(h_2)$ can be pruned directly by $\Gamma(h_1)$. Thereby, it is important to determine an efficient concatenating order for the hops, which is defined as follows.

Definition 12 (*n*-Cube Comparison) Given two of *n*-Cubes Γ_i and Γ_j that cannot dominate each other. We use $|Inf^{\leq}[\Gamma_i]|$ to denote the number of dimensions $Inf[\Gamma_i]$ is smaller, and $|Inf^{\leq}[\Gamma_j]|$ to denote Γ_j 's. Then we say $\Gamma_i < \Gamma_j$ if $|Inf^{\leq}[\Gamma_i]| > |Inf^{\leq}[\Gamma_j]|$. The draw of comparison can be settled by comparing the supremum. The further draw is settled by comparing infimum dimensions in the decreasing order, and the one with first smaller dimension lower-bound is smaller.

The intuition behind this order is that if a hop has lower infimum, it has higher change contain skyline paths. Especially, the hop with the lowest infimum must contain skyline paths. Moreover, a n-cube with a lower infimum has higher chance to prune more n-cubes after it shrinks. Based on this observation, we have the following order the n-cubes.

Definition 13 (*n***-Cube Concatenation Priority)** Given a set of *n*-Cubes that cannot dominate each other, their concatenation order is the same as their increasing infimum order.

For instance, because all the lowest bounds of $Inf(h_1)$ are lower than $Inf(h_2)$, we need to concatenate skyline paths on h_1 before h_2 . $\Gamma_1 < \Gamma_3$ because $|Inf^{<}[\Gamma_1]| =$ $|Inf^{<}[\Gamma_3]|$ but $|Sup^{<}[\Gamma_1]| > |Sup^{<}[\Gamma_3]|$. Finally, $\Gamma_3 <$ Γ_2 because $|Inf^{<}[\Gamma_3]| < |Inf^{<}[\Gamma_2]|$. Therefore, the three 4-Cubes should be concatenated in the order of Γ_1 , Γ_3 , and Γ_2 . It should be noted that this order can be change dynamically when any *n*-cube is pruned or when any supremum is fixed. The detailed procedure is shown in Algorithm 5.

Algorithm 5: <i>n</i> -Cube Hop Pruning					
Input: The Hop Set H in LCA of s and t					
Output: Skyline Paths Set $P_{s,t}$					
1 $P_{s,t} \leftarrow \phi;$					
2 foreach $h_i \in H$ do					
s for each $d_j \in D^n$ do					
$\begin{array}{c c} 4 \\ 5 \end{array} Inf[\Gamma_i][j] \leftarrow p_1(s,h_i).d_j + p'_1(h_i,t).d_j; \\ Sup[\Gamma_i][j] \leftarrow p_n(s,h_i).d_j + p'_m(h_i,t).d_j; \end{array}$					
5 $[Sup[\Gamma_i][j] \leftarrow p_n(s,h_i).d_j + p'_m(h_i,t).d_j;$					
$6 [\Gamma_i \leftarrow (Inf[\Gamma_i], Sup[\Gamma_i]);$					
7 $\hat{\Gamma} \leftarrow \text{n-Cube-Sort}(\{\Gamma_i\});$					
s $Sup[\hat{\Gamma}] \leftarrow [-1] \times n;$					
9 foreach $arGamma_i\in\hat{arGamma}$ do					
10 if $Sup[\hat{\Gamma}]$ dominates $Inf[\Gamma_i]$ then					
11 Continue;					
12 $P_{s,t} \leftarrow Skyline(P_{s,t}, P(s,h_i) \oplus P(h_i,t));$					
13 foreach $d_j \in D^n$ do					
14 if $Sup[\hat{\Gamma} < Max(P_{s,t}.d_j)$ then					
15 $\[\] Sup[\hat{\Gamma} \leftarrow Max(P_{s,t}.d_j); \]$					
16 return $P_{s,t}$;					

Finally, the rectangle pruning in the 2D scenario can be viewed as a special case of the *n*-Cube pruning with n = 2. Although its supremum is fixed initially, its performance can also be improved with the 2-Cube concatenation priority.

5.3 Constraint Skyline Path Concatenation

In this section, we further dig into the concatenation when the query constraints \overline{C} are provided. Similar to the previous sections, we also first discuss the easier 2D case and then generalize it to the *n* dimensional case.

5.3.1 CSP Concatenation

We first deal with the CSP query q(s, t, C). As illustrated in Figure 8, the query rectangle is further reduced to a smaller one by applying an upper-bound of C (like the dotted area created by C_3). If C is smaller than the lowest cost (like C_1), then the result is empty. If there exists one rectangle whose upper-left point is the only left most point in the query rectangle (like C_2 and h_3), we return this point directly. Otherwise, there must be some partial rectangles. We first find the most upper-left point in the query region and denote it as p^* and use for the current best point (w^* as its weight). Then for all the partial rectangles whose left boundary is larger than w^* , we can prune them directly (e.g., h_4

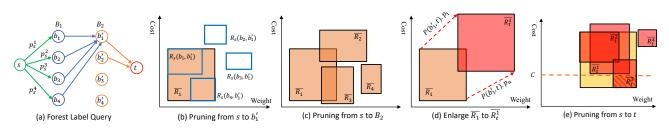


Fig. 10 Constraint Shortest Path Query with Forest Labels

is pruned by h_3). After that, we enumerate the candidates in the remaining partial rectangles (like h_1) in a similar way like Algorithm 2. The difference is we only start testing when the sub-path's cost is smaller than C, and stop if either the current minimum weight is larger than w^* or we obtain the first one whose cost is no larger than C. Traversal from multiple partial hops can run in parallel as they have the same termination condition and do not interfere each other.

5.3.2 MCSP Concatenation

Different from the *n*-Cube in Section 5.2.2, the supremums that are larger than the constraint \overline{C} can be replaced by \overline{C} during query answering. Besides, a *n*-Cube can be further pruned by the following property.

Property 7 Given a *n*-Cube and a set of query constraints \overline{C} , *n*-Cube can be pruned if any of its infimum is larger than the corresponding cost.

Then for the concatenation of each *n*-Cube, because the paths are concatenated in the distance-increasing order, we only need to concatenate the first one that satisfies \overline{C} for each hop. Within each hop concatenation, the paths in the labels are also pruned when any of its cost does not satisfy \overline{C} . When have the first candidate, its distance can also be used to prune the remaining concatenations for other hops.

5.4 Forest Constraint Skyline Path Concatenation

5.4.1 Rectangle Pruning for 2D Graph

In this section, we present how to apply the above techniques to answer MCSP with forest labels. The extended labels can use the methods in Section 5.3 directly. As for the forest labels, we break it into three parts as shown in Figure 10-(a): 1) from s to its boundary B_1 , 2) from B_1 to B_2 , and 3) from B_2 to t. However, different from the previous query that needs concatenation, the skyline results of 1) and 3) can be retrieved from their sub-trees directly because their boundaries are all their ancestors. As for the boundaries results, we first obtain their rectangles, then obtain the approximate results from s to B_2 by viewing each boundary in B_1 as a hop. For example in Figure 10-(b), we get a candidate rectangle $\bar{R_1}$ from s to b'_1 by pruning the multi-hop of B_1 . By applying the same procedure to the boundaries B_2 in parallel, we can have a set of candidate rectangles as shown in Figure 10-(c). After that, these rectangles will be "enlarged and moved" to the new locations by viewing the first and last skyline paths of each B_2 to t as a vector as shown in Figure 10-(d). Then we have a final set of rectangles $\bar{R_t}$ that approximate the skyline path space from s to t. Finally, we can apply the constraint C to shrink the search to a small area (shaded area in Figure 10-(e)) and conduct the actual concatenation similar as Section 5.3.

5.4.2 n-Cube Pruning for n-Graph

Similar to the 2D scenario, the query processing is the same as the steps in Figure 10-(a). However, the rectangle pruning will be displaced by n-cube pruning. When pruning from s to b'_1 , we construct an n-cube for each hop in B_1 . According to Property 6, we can prune the dominated *n*-cubes. Then, we approximate the concatenation result space from s to b'_1 by updating an infimum and a supremum depending on the undominated *n*-cubes in B_1 . If it is the case, we compare their infimums to find the lowest value on each dimension and compare their supremums to find the highest values. For example in Figure 10-(a), assume we are considering 4-cube. For the four hops in B_1 , we have $\Gamma_1 =$ $\{[4,7], [5,7], [5,8], [1,9]\}, \Gamma_2 = \{[3,6], [4,6], [4,7], [3,10]\},\$ $\Gamma_3 = \{[8, 12], [8, 10], [9, 12], [10, 13]\}, \text{ and } \Gamma_4 = \{[7, 12],$ $[8,10],[9,14],[12,14]\}$, \varGamma_3 and \varGamma_4 can be pruned in terms of Property 6. By viewing the infimums and supermums of Γ_1 and Γ_2 , a new infimum from s to b'_1 is $\{3, 4, 4, 1\}$ and a new supremum is $\{7, 7, 8, 10\}$. Afterwards, we enlarge the *n*-cube from s to b'_1 by adding on the infimum and the supremum of the n-cube from B_2 to t. For instance, assume the n-cube from b'_1 to t is $\Gamma'_1 = \{[3,5], [2,6], [5,9], [1,4]\}$, we can get the concatenation result space from s to b'_1 to t as n-cube, which has the infimum $\{6, 6, 9, 2\}$ and the supremum

{12, 13, 17, 14}. We can use the same way to compute the *n*-cubes from *s* to *t* via other hops in B_2 . We prune the dominated *n*-cubes from *s* to *t* and update a infimum and a supremum as the concatenation result space from *s* to *t* by viewing the remaining *n*-cubes. We can apply the constraints \overline{C} as the final supremum to shrink the *n*-cube from *s* to *t*.

6 Experiment

6.1 Experimental Settings

We implement all the algorithms in C++ with full optimizations. The experiments are conducted in a 64-bit Ubuntu 18.04.3 LTS with two 8-cores Intel Xeon CPU E5-2690 2.9GHz and 186GB RAM.

Datasets. All the tests are conducted in three real road networks obtained from the 9th DIMACS Implementation Challenge ². Specifically, NY is a dense grid-like urban area with 264,246 vertices, 733,846 edge, and several partitions connected by bridges. BAY has a shape of doughnut around the San Francisco Bay with 321,270 vertices, 800,172 edges, and several bridges connecting the banks. COL has an uneven vertex distribution (dense around Denver but sparse elsewhere) with 435,666 vertices and 1,057,0666 edges. We use the road length as the weight w and travel time as the first cost to test the performance of CSP. We also generate two cost sets that have random and negative correlation with the distance for each network, and generate three more positive correlation costs for MCSP tests.

Algorithms. We extend the following state-of-theart exact *CSP* algorithms to their *MCSP* versions [53]: *Sky-Dij* [14], *cKSP* [9], *eKSP* [39], *CSP-CH* [41], *COLA* [45] with α =1. We denote our methods as *C2Hop* and *F2Hop*. The straightforward version (as implemented in [31]) is denoted as *F2Hop-S*.

Query Set. For each dataset, we randomly generate five sets of OD pairs Q_1 to Q_5 and each has 1000 queries. Specifically, we first estimate the diameter d_{max} of each network [34]. Then each Q_i represents a category of OD pairs falling into the distance range $[d_{max}/2^{6-i}, d_{max}/2^{5-i}]$. For example, Q_1 stores the OD pairs with distances in range $[d_{max}/32, d_{max}/16]$ and Q_5 are the OD pairs within $[d_{max}/2, d_{max}]$. Then we assign the query constraints C to these OD pairs. Firstly, we compute the cost range $[C_{min}, C_{max}]$ for each OD. This is because if $C < C_{min}$, the optimal result can not be found then the query is invalid; and if $C > C_{max}$, the optimal results is the path with the shortest distance. Furthermore, in order to test the constraint influence on the query performance, we generate five constraints for each OD pair: $C = r \times C_{max} + (1 - r) \times C_{min}$, with r = 0.1, 0.3, 0.5, 0.7 and 0.9. When r is small, C is closer to the minimum cost; and when r is big, C is closer to the maximum cost. This constraint generation method is applied on all the cost dimensions.

6.2 Index Size and Construction Time

In this section, we first test the influence of the partition sizes and boundary contraction orders on index size and construction time. We use the 2-Graph as for the test and select the best ones for the higher dimensional tests. Specifically, we test the F2Hops and COLA with three different partition sizes for each graph (2k, 4k, and6k), C2Hop and CSP-CH with no partition. In terms of contraction order, F2Hop-D uses the degree elimination order with boundary label, F2Hop-PB uses the partition order with boundary label, and F2Hop-PE uses the partition order with the extended label. As shown in Figure 11, F2Hop all have smaller index sizes and shorter construction time than C2Hop because of the smaller tree sizes and parallel construction. Specifically among the F2Hops, F2Hop-PB is the fastest and smallest F2Hop because it has the smallest number of labels to construct, and F2Hop-PE is the largest and slowest because it has the largest number of labels. It also shows that the partition order performs better than the degree elimination order in the boundary tree. Among the baseline methods, COLA also has a small index but it takes the longest time to construct because it uses Sky-Dijk search. CSP-CH takes the shortest time to construct the smallest index. In the following tests, we use 4k as the default partition and PB as the boundary order and boundary label.

Next, we test the index size and construction time in the higher dimensional graphs and the results are shown in Figure 12. Because COLA already takes more than 10^4 seconds in the 2-dimensional graph, we do not test it in the higher dimensional graphs. As for the F2Hopand F2Hop-S, they construct the same index so their index sizes are the same and we show them together as F2Hop Size. As for the construction time, because they use different strategies so we distinguish them. Specifically, F2Hop is faster than F2Hop-S by less than $10\times$. CSP-CH is faster in 2-dimensional but the construction time soars up in 3-dimensional, and takes longer than 10^5 in higher dimensions so we do not show CSP-CH's performance on 4 and 5-graphs. This is caused by the explosion of the skyline path numbers on the entire graph, while our F2Hop methods reduce it with forest. As for the construction time F2Hops, 3-graph takes an order of magnitude longer time than 2-graph,

² http://users.diag.uniroma1.it/challenge9/download.shtml

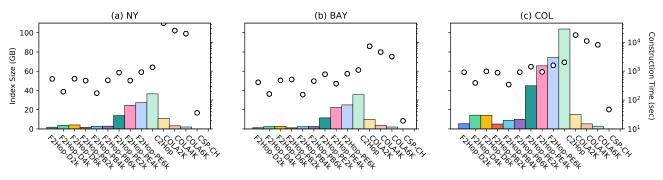


Fig. 11 Index Size (Bar) and Construction Time (Ball) of Different Partition Sizes, Boundary Contraction Orders, and Algorithms in 2-Graph

and 4-graph takes another order of magnitude longer time than 3-graph. This phenomenon demonstrates the influence of dimension number of costs on the MCSPproblem. However, compared with the 2 to 3 and 3 to 4, 5-graph's construction time is longer but is still on the same order of 4-graph. This is because the increase of skyline path slows down in higher dimensions.

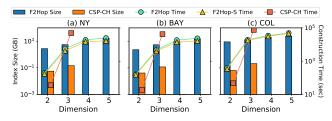


Fig. 12 Index Size (Bar) and Construction Time (Ball) of n-Graphs

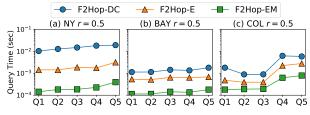


Fig. 13 Effectiveness of Skyline Concatenation of CSP $\,$

6.3 Effectiveness of Skyline Concatenation

In this section, we study the effectiveness of our proposed skyline concatenation methods: F2Hop-DC uses the classic *Divide-and-Conquer*, F2Hop-E uses our *Efficient concatenation* for *CSP*, and F2Hop-EM further applies the *Multi-hop pruning* based on *F2Hop-E*. As shown in Figure 13, *F2Hop-E* is faster than *F2Hop-DC*,

while F2Hop-EM is the fastest. This validates the effectiveness of our concatenation methods. Therefore, we only use F2Hop-EM as the concatenation algorithm in the latter experiments. Among the networks, although NY is relatively small, it is denser than the other two so the query performance is worse. BAY is always faster because it has smaller label size thanks to its ring-shape topology. COL's Q_1 is worse than its Q_2 and Q_3 because the shorter queries have higher chance to fall into the dense Denver city and the mid-range query have higher chance to fall into the mountains and canyons.

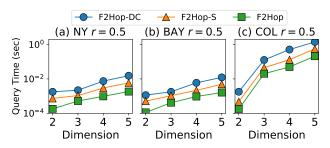


Fig. 14 Effectiveness of Skyline Concatenation in MCSP

For the higher dimensional cases, we further test our MCSP concatenation techniques and compare with the techniques for CSP. The query sets are Q_3 with r = 0.5. As shown in Figure 14, we can further achieve a nearly one order of magnitude faster concatenation speed.

6.4 Query Performance

6.4.1 Query Distance

Figure 15 (a)-(c) show the query processing time of different algorithms in distance-increasing order with r = 0.5. Firstly, all *CSP-2Hop* methods outperform the others by several orders of magnitude. Among them, *C2Hop* is the fastest that runs in 10^{-5} seconds because

it has the largest label size and only needs one multihop concatenation. F2Hop-PE is only slightly slower because it also has a large index size. F2Hop-PB is slower running in 10^{-3} seconds but it has the smallest index size and is the fastest to construct. Secondly, all the algorithms' running time increase as the distance increases. Compared to the other methods, the CSP-2Hop methods are more robust as their running time only increase slightly. Among the comparing methods, when the ODs are near to each other, like Q_1 and Q_2 , all of them can finish in 10 seconds. When the distance further increases, some of them soar up to thousands of seconds. Specifically, cKSP is always the slowest one because it uses the pruned *Dijkstra* search to generate and test the k shortest paths in the distance-increasing order. Therefore, when the OD is far away from each other, there could enumerate a huge number of possible paths. The second slowest is *Sky-Dij*, which has a huge amount of intermediate skyline paths to expand before reaching the destination. eKSP is slightly faster than them because it avoids the expensive *Dijkstra* search and uses the path concatenation instead. CSP-CH is faster as expected, but its performance also deteriorates dramatically in Q_4 and Q_5 . Finally, COLA also tends to be stable because its query time is bounded by the inner-partition search, and inter-boundary results are precomputed regardless of the actual distance. In summary, our CSP-2Hop is orders of magnitude faster and also robust in terms of different distances.

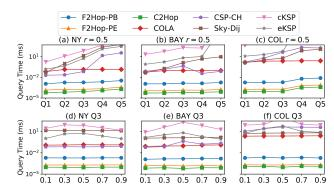


Fig. 15 CSP Query Performance of Distance and Ratio

6.4.2 Constraint Ratio

Figure 15 (d)-(f) show the influence of the constraint ratio r, and there are several interesting trends. Firstly, CSP-2Hop is still robust and fastest under different r. Secondly, the baseline methods fall into two trends: Sky-Dij and CSP-CH that grows as the r increases, while cKSP and eKSP have a hump shape. It should

be noted that because the time is shown in logarithm, a very small change over 10^2 in the plot actually has a very large difference. The reason of the increase trend is that Sky-Dij and CSP-CH expand the search space incrementally until they reach the destination, during which they accumulate a set of partial skyline paths. Therefore, when the r is small, partial skyline path set is also small because most of the infeasible ones are dominated. When r is big, the partial skyline path set becomes larger so it runs slower. As for the hump trend, the two KSP algorithms test the complete paths iteratively in the distance-increasing order. Therefore, when r is big, more paths would satisfy this constraint, so there is higher chance to enumerate only a few paths to find the result. In fact, they are even faster than CSP-CH in Q_4 and Q_5 when r = 0.9 (not shown here). On the other hand, when r is small, large amounts of infeasible paths are pruned during the enumeration so the running time is also short. But when r is not big or small, the pruning power becomes weak and the actual result is much longer than the shortest path, they have to enumerate tens of thousands of path to find it, so query performance deteriorates.

6.4.3 MCSP Query

We test the *MCSP* queries with Q_3 and r = 0.5. As shown in Figure 16, *F2Hop* are still orders of magnitude faster than the baseline. The performance of *eKSP* looks stable because it is an enumeration-based method and we terminate the enumeration when more than 10*k* paths have been tested. Its current performance is at the cost of failing answer some queries and bounded by 10*k* enumeration.

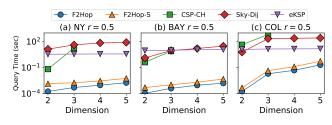


Fig. 16 MCSP Query Performance

6.4.4 Cost Correlation

We use the 2-dimensional index size and construction time to demonstrate the influence of the correlation. As shown in Figure 17, the positive correlation has the smallest index size and smallest construction time, and the negative correlation has the largest index size and longest construction time. This phenomenon is also caused by the *skyline* itself instead of our index structure. When the criteria have negative correlations, the skyline number tends to increase to the worst square case. As a result, the query time increases dramatically for the baselines, while ours only increases slightly.

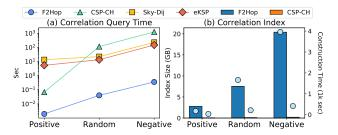


Fig. 17 Performance under Different Correlations (Bar: Size; Ball: Time)

7 Related Work

7.1 Shortest Path and Skyline Path

Dijkstra's [8] is the fundamental shortest path algorithm that uses the best-first strategy to find the shortest paths from source to all the other vertices in the distance-increasing order. Sky-Dijk³ [14] is the first algorithm for skyline path query that expands the search space incrementally like the Dijkstra's but each vertex might be visited multiple times with one for each skyline result. Dominance relation can be applied to prune the search space. [22] further incorporates landmark [21] to estimate the lower bounds, and prunes the search space with dominance relations. [12] utilizes the skyline operator to find a set of skyline destinations.

7.2 Constrained Shortest Path

As the single constraint shortest path CSP is the basis of MCSP, we discuss the four kinds of CSP algorithms depending on the exact/approximate and index-free/index classification.

Exact Index-Free CSP. [17] is the first work studies CSP and solves it with dynamic programming. [13] converts it to an *integer linear programming (ILP)* problem and solves it with a standard *ILP* solution. However,

both of them are not scalable to large real-life road networks. Among the practical solutions, the *Skyline Dijkstra* algorithm can be utilized to answer *CSP* queries by setting a constraint on the cost during the skyline search. Another practical solution to answer *CSP* is through *k-Path* [49], which tests the top-*k* paths one by one until satisfying *C. Pulse* [33] improves this procedure by applying constraint pruning, but its *DFS* search strategy limits its performance. *cKSP* [9] uses the pruned *Dijkstra* search in its *k*-path generation and incorporates the skyline dominance relation to prune the infeasible ones. *eKSP* [39] further replaces *cKSP*'s search with sub-path concatenation to speed up *k*-path generation.

Approximate Index-Free CSP. The approximation allows the result length being not longer than $(1 + \alpha)$ times of the optimal path. The first approximate solution is also proposed by [14] with a complexity of $O(|E|^2 \frac{|V|^2}{\alpha - 1} \log \frac{|V|}{\alpha - 1})$, and [32] improves it to O(|V||E| $(\log \log \frac{w_{max}}{w_{min}} + \frac{1}{\alpha - 1})$. Lagrange Relaxation is applied by [13, 19, 3] to obtain the approximation result with $O(|E| \log^3 |E|)$ iterations of path finding. As shown in [23] and [33], these approximate algorithms are even orders of magnitude slower than the k-Path-based exact algorithms. CP-CSP [42] approximates the Skyline Dijkstra by distributing the approximation power $\sqrt[n]{\alpha}$ to the edges. However, this approximation ratio would decrease to nearly 1 when the graph is big, so its performance is only slightly better than Sky-Dijk.

Exact Index-Based CSP. There are many shortest path indexes, but only CH [11] has been extended to CSP [41], with its shortcuts being *skyline paths*. Consequently, its construction and query answering are both Sky-Dijk-based and suffers from long index construction, large index size, and slow query answering. Hence, CSP-CH only keeps a limited number of skyline paths in each shortcut to reduce the construction time, but its query performance suffers.

Approximate Index-Based CSP. The only approximate index method is COLA [45], which partitions the graph into regions and precomputes approximate skyline paths between regions. Similar to CP-CSP, the approximate paths are also computed in the Sky-Dijk fashion. In order to avoid the diminishing approximation power $\sqrt[n]{|V|}$, it views α as a budget and concentrates it on the important vertices. Similar pruning technique is also applied in the time-dependent path finding [25]. In this way, the approximation power is released so it has faster construction time and smaller index size.

 $^{^3\,}$ It was called MinSum-MinSum problem as skyline was not used in 1980s.

7.3 Multi-Constraint Shortest Path

Most of the existing MCSP algorithms have very high complexity and cannot scale to real-life networks. For instance, [16] has a very high complexity of $O(|V|^5 c_{max}$ $\log(|V|c_{max}))$. [20] applies a heuristic-based approximation algorithm with no approximation bound, a backward *Dijkstra*'s for feasibility check and a forward *Dijkstra*'s to connect the results. However, it can only scale to small graph with 200 vertices. [40] takes seconds on the graphs with only 100 vertices. [22,48] restricts the skyline path to the pre-defined "preference function", so they cannot be utilized to answer MCSP problem. [53] compares and conducts experiments on the skylinebased and k-shortest path-based methods.

7.4 2-Hop Labeling

The 2-hop labeling index [5] answers distance query without any search. PLL [2,52] and PSL [29] are designed for *small-world* networks since several large degree vertices work as gateways to help reduce the search. *Tree-Decomposition*-based methods H2H [35] and *TEDI* [46] are suitable for road networks because of the low average degree and the small tree width. *CT-Index* [30] combines H2H and PLL to deal with the periphery and core of a graph separately.

8 Conclusion

In this paper, we have proposed forest-based skyline path index structure to answer the MCSP query efficiently. Moreover, we have proposed several skyline path concatenation methods to support index construction and query answering. The new path concatenation paradigm enables indexing and storing the complete exact skyline paths. A range of pruning techniques have been developed for the single pair concatenation, multiple hop concatenation, MCSP query answering, and forest query answering. Extensive evaluations on real-life road networks have demonstrated that our new methods can outperform the state-of-the-art MCSP approaches by several orders of magnitude, and our pruning techniques can provide a further 10x speedup.

Acknowledgements This work is partially supported by the Australian Research Council (grants DP200103650 and LP180100018)..

References

1. J. D. Adler and P. B. Mirchandani. Online routing and battery reservations for electric vehicles with swappable batteries. Transportation Research Part B: Methodological, 70:285–302, 2014.

- T. Akiba, Y. Iwata, and Y. Yoshida. Fast exact shortestpath distance queries on large networks by pruned landmark labeling. In *SIGMOD*, pages 349–360. ACM, 2013.
- W. M. Carlyle, J. O. Royset, and R. Kevin Wood. Lagrangian relaxation and enumeration for solving constrained shortest-path problems. *Networks: An International Journal*, 52(4):256-270, 2008.
- L. Chang, J. X. Yu, L. Qin, H. Cheng, and M. Qiao. The exact distance to destination in undirected world. *VLDB Journal*, 21(6):869–888, 2012.
- E. Cohen, E. Halperin, H. Kaplan, and U. Zwick. Reachability and distance queries via 2-hop labels. SIAM Journal on Computing, 32(5):1338–1355, 2003.
- H. De Neve and P. Van Mieghem. A multiple quality of service routing algorithm for pnni. In 1998 IEEE ATM Workshop Proceedings, pages 324–328, 1998.
- D. Delling, A. V. Goldberg, I. Razenshteyn, and R. F. Werneck. Graph partitioning with natural cuts. In *IPDPS*, pages 1135–1146, 2011.
- E. W. Dijkstra. A note on two problems in connexion with graphs. *Numerische mathematik*, 1(1):269–271, 1959.
- J. Gao, H. Qiu, X. Jiang, T. Wang, and D. Yang. Fast top-k simple shortest paths discovery in graphs. In *CIKM*, pages 509–518, 2010.
- M. R. Garey and D. S. Johnson. Computers and intractability, volume 174. freeman San Francisco, 1979.
- R. Geisberger, P. Sanders, D. Schultes, and D. Delling. Contraction hierarchies: Faster and simpler hierarchical routing in road networks. In WEA, pages 319–333. Springer, 2008.
- Q. Gong, H. Cao, and P. Nagarkar. Skyline queries constrained by multi-cost transportation networks. In *ICDE*, pages 926–937. IEEE, 2019.
- G. Y. Handler and I. Zang. A dual algorithm for the constrained shortest path problem. *Networks*, 10(4):293– 309, 1980.
- P. Hansen. Bicriterion path problems. In Multiple criteria decision making theory and application, pages 109– 127. Springer, 1980.
- R. Hassin. Approximation schemes for the restricted shortest path problem. *Mathematics of Operations re*search, 17(1):36–42, 1992.
- J. M. Jaffe. Algorithms for finding paths with multiple constraints. *Networks*, 14(1):95–116, 1984.
- H. C. Joksch. The shortest route problem with constraints. Journal of Mathematical analysis and applications, 14(2):191–197, 1966.
- N. Jozefowicz, F. Semet, and E.-G. Talbi. Multi-objective vehicle routing problems. *European journal of opera*tional research, 189(2):293–309, 2008.
- A. Juttner, B. Szviatovski, I. Mécs, and Z. Rajkó. Lagrange relaxation based method for the qos routing problem. In *INFOCOM*, volume 2, pages 859–868. IEEE, 2001.
- T. Korkmaz and M. Krunz. Multi-constrained optimal path selection. In *INFOCOM*, volume 2, pages 834–843, 2001.
- H.-P. Kriegel, P. Kröger, P. Kunath, M. Renz, and T. Schmidt. Proximity queries in large traffic networks. In ACM GIS, pages 1–8, 2007.
- H.-P. Kriegel, M. Renz, and M. Schubert. Route skyline queries: A multi-preference path planning approach. In *ICDE 2010*, pages 261–272. IEEE, 2010.

- 23. F. Kuipers, A. Orda, D. Raz, and P. Van Mieghem. A comparison of exact and ε-approximation algorithms for constrained routing. In *NETWORKING*, pages 197–208. Springer, 2006.
- 24. L. Li, W. Hua, X. Du, and X. Zhou. Minimal onroad time route scheduling on time-dependent graphs. *PVLDB*, 10(11):1274–1285, 2017.
- L. Li, S. Wang, and X. Zhou. Time-dependent hop labeling on road network. In *ICDE*, pages 902–913, April 2019.
- L. Li, S. Wang, and X. Zhou. Fastest path query answering using time-dependent hop-labeling in road network. *TKDE*, 2020.
- L. Li, M. Zhang, W. Hua, and X. Zhou. Fast query decomposition for batch shortest path processing in road networks. In *ICDE*, 2020.
- L. Li, K. Zheng, S. Wang, W. Hua, and X. Zhou. Go slow to go fast: minimal on-road time route scheduling with parking facilities using historical trajectory. *The VLDB Journal*, 27(3):321–345, 2018.
- W. Li, M. Qiao, L. Qin, Y. Zhang, L. Chang, and X. Lin. Scaling distance labeling on small-world networks. In SIGMOD, pages 1060–1077, 2019.
- W. Li, M. Qiao, L. Qin, Y. Zhang, L. Chang, and X. Lin. Scaling up distance labeling on graphs with core-periphery properties. In *SIGMOD*, pages 1367–1381, 2020.
- Z. Liu, L. Li, M. Zhang, W. Hua, P. Chao, and X. Zhou. Efficient constrained shortest path query answering with forest hop labeling. In *ICDE*. IEEE, 2021.
- D. H. Lorenz and D. Raz. A simple efficient approximation scheme for the restricted shortest path problem. *Operations Research Letters*, 28(5):213-219, 2001.
- 33. L. Lozano and A. L. Medaglia. On an exact method for the constrained shortest path problem. *Computers Operations Research*, 40(1):378 – 384, 2013.
- 34. U. Meyer and P. Sanders. δ -stepping: a parallelizable shortest path algorithm. Journal of Algorithms, 49(1):114–152, 2003.
- D. Ouyang, L. Qin, L. Chang, X. Lin, Y. Zhang, and Q. Zhu. When hierarchy meets 2-hop-labeling: Efficient shortest distance queries on road networks. In *SIGMOD*, pages 709–724, 2018.
- D. Ouyang, L. Yuan, F. Zhang, L. Qin, and X. Lin. Towards efficient path skyline computation in bicriteria networks. In *DASFAA*, pages 239–254. Springer, 2018.
- D. Papadias, Y. Tao, G. Fu, and B. Seeger. An optimal and progressive algorithm for skyline queries. In SIG-MOD, pages 467–478, 2003.
- N. Robertson and P. D. Seymour. Graph minors. ii. algorithmic aspects of tree-width. *Journal of algorithms*, 7(3):309–322, 1986.
- 39. A. Sedeño-Noda and S. Alonso-Rodríguez. An enhanced k-sp algorithm with pruning strategies to solve the constrained shortest path problem. *Applied Mathematics* and Computation, 265:602 – 618, 2015.
- N. Shi, S. Zhou, F. Wang, Y. Tao, and L. Liu. The multicriteria constrained shortest path problem. *Transporta*tion Research Part E: Logistics and Transportation Review, 101:13–29, 2017.
- 41. S. Storandt. Route planning for bicycles—exact constrained shortest paths made practical via contraction hierarchy. In *ICAPS*, 2012.
- 42. G. Tsaggouris and C. Zaroliagis. Multiobjective optimization: Improved fptas for shortest paths and nonlinear objectives with applications. *Theory of Computing* Systems, 45(1):162–186, 2009.

- P. Van Mieghem and F. A. Kuipers. On the complexity of qos routing. *Computer communications*, 26(4):376–387, 2003.
- 44. S. Wang, W. Lin, Y. Yang, X. Xiao, and S. Zhou. Efficient route planning on public transportation networks: A labelling approach. In *SIGMOD*, pages 967–982, 2015.
- 45. S. Wang, X. Xiao, Y. Yang, and W. Lin. Effective indexing for approximate constrained shortest path queries on large road networks. *PVLDB*, 10(2):61–72, 2016.
- 46. F. Wei. Tedi: efficient shortest path query answering on graphs. In *Graph Data Management: Techniques and Applications*, pages 214–238. IGI Global, 2012.
- H. Wu, J. Cheng, S. Huang, Y. Ke, Y. Lu, and Y. Xu. Path problems in temporal graphs. *PVLDB*, 7(9):721– 732, 2014.
- Y. Yang, H. Zhang, H. Gao, and X. Wang. An efficient index method for the optimal path query over multi-cost networks. World Wide Web, pages 1–23, 2021.
- J. Y. Yen. Finding the k shortest loopless paths in a network. management Science, 17(11):712–716, 1971.
- M. Zhang, L. Li, W. Hua, R. Mao, P. Chao, and X. Zhou. Dynamic hub labeling for road networks. In *ICDE*. IEEE, 2021.
- 51. M. Zhang, L. Li, W. Hua, and X. Zhou. Stream processing of shortest path query in dynamic road networks. *TKDE*, 2020.
- M. Zhang, L. Li, W. Hua, and X. Zhou. Efficient 2-hop labeling maintenance in dynamic small-world networks. In *ICDE*. IEEE, 2021.
- 53. X. Zhang, Z. Liu, M. Zhang, and L. Li. An experimental study on exact multi-constraint shortest path finding. In ADC 2021, Dunedin, New Zealand, pages 166–179. Springer, 2021.