Finding a Largest-Area Triangle in a Terrain in Near-Linear Time^{*}

Sergio Cabello[†]

Arun Kumar Das[‡] Sandip Das[‡]

Joydeep Mukherjee[§]

April 11, 2023

Abstract

A terrain is an x-monotone polygon whose lower boundary is a single line segment. We present an algorithm to find in a terrain a triangle of largest area in $O(n \log n)$ time, where n is the number of vertices defining the terrain. The best previous algorithm for this problem has a running time of $O(n^2)$.

Keywords: terrain; inclusion problem; geometric optimization; hereditary segment tree.

1 Introduction

An *inclusion problem* asks to find a geometric object inside a given polygon that is optimal with respect to a certain parameter of interest. This parameter can be the area, the perimeter or any other measure of the inner object that plays a role in the application at hand. Several variants of the inclusion problem come up depending on the parameter to optimize, the constraints imposed in the sought object, as well as the assumptions we can make about the containing polygon. For example, computing a largest-area or largest-perimeter convex polygon inside a given polygon is quite well studied [5, 15, 17]. A significant amount of work has also been done on computing largest-area triangle inside a given polygon [3, 7, 13, 20]. In the last few years, there have been new efficient algorithms for the problems of finding a largest-area triangle [23, 18], a largest-area or a largest-perimeter rectangle [4], and a largest-area quadrilateral [21] inside a given convex polygon. In this paper, we propose a deterministic $O(n \log n)$ -time algorithm to find a largestarea triangle inside a given terrain, which improves the best known running time of $O(n^2)$, presented in [10]. These problems find applications in stock cutting [8], robot motion planning [22], occlusion culling [17] and many other domains of facility location and operational research. In general, geometric optimization problems, such as *inclusion*, *enclosure*, *packing*, *covering*, and location-allocation, often are considered in the area of Operations Research [2, 12, 19].

A polygon P is *x*-monotone if it has no vertical edge and each vertical line intersects P in an interval, which may be empty. An *x*-monotone polygon has a unique vertex with locally minimum *x*-coordinate, that is, a vertex whose two adjacent vertices have larger *x*-coordinate;

^{*}A preliminary version of this work was presented at WADS 2021 [6].

[†]Faculty of Mathematics and Physics, University of Ljubljana, Slovenia, and Institute of Mathematics, Physics and Mechanics, Slovenia. sergio.cabello@fmf.uni-lj.si. Supported by the Slovenian Research Agency (P1-0297, J1-9109, J1-1693, J1-2452, N1-0218).

[‡]Advanced Computing and Microelectronics Unit, Indian Statistical Institute, India. arund4260gmail.com and sandipdas@isical.ac.in.

[§]Dept. of Computer Science, Ramakrishna Mission Vivekananda Educational and Research Institute, India. joydeep.m1981@gmail.com.

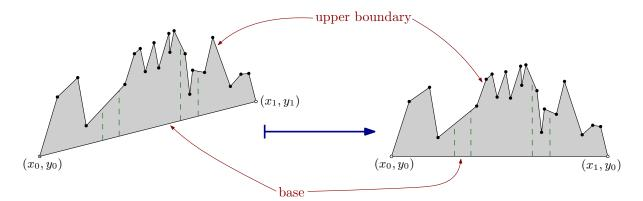


Figure 1: Two terrains. The right one is obtained from the left one by a shear transformation to make the base horizontal

see for example [11, Lemma 3.4]. Similarly, it has a unique vertex with locally maximum x-coordinate. If we split the boundary of an x-monotone polygon at the unique vertices with maximum and minimum x-coordinate, we get the *upper boundary* and the *lower boundary* of the polygon. Each vertical line intersects each of those boundaries at most once.

A terrain is an x-monotone polygon whose lower boundary is a single line segment, called the *base* of the terrain. The upper boundary of the terrain is connecting the endpoints of the base and lies above the base: each vertical ray from the base upwards intersects the upper boundary at exactly one point. Figure 1 shows two examples of terrains.

In this work, we focus on the problem of finding inside a terrain a triangle of largest area. We will show that when the terrain has n vertices, such a largest-area triangle can be computed in $O(n \log n)$ time. This is an improvement over the algorithm of Das et al. [10], which has a running time of $O(n^2)$. It should be noted that we compute a single triangle with largest area, even if there are more optimal solutions.

To obtain our new algorithm we build on the approach and geometric insights of [10]. More precisely, in that work, there is a single type of optimal solution that takes $O(n^2)$ time, while all the other cases can be handled in $O(n \log n)$ time. We show that the remaining case also can be solved in $O(n \log n)$ time combining shortest path trees in polygons [16], hereditary segment trees [9], search for row maxima in monotone matrices [1], and additional geometric insights.

Our new time bound, $O(n \log n)$, is a significant improvement over the best previous result. Nevertheless, it could be that the problem is solvable in linear time. We only know that the problem cannot be solved in sublinear time because we need to scan all the vertices of the polygon. Indeed, any vertex of the terrain that is not scanned could be arbitrarily high and be the top vertex of a triangle with arbitrarily large area. Even if we assume that, say, the base and the highest vertex is also specified with the input, or the vertex that is furthest vertically from the base, it could be that the second highest vertex is the top vertex of the triangle of largest area. We leave closing this gap between $O(n \log n)$ and $\Omega(n)$ as an interesting open problem for future research.

2 Preliminaries

Without loss of generality, we will assume that the base of the terrain is horizontal. The general case reduces to this one, as follows. If the endpoints of the base are (x_0, y_0) and (x_1, y_1) with $x_0 \neq x_1$, then the shear mapping $(x, y) \mapsto (x, y - (x - x_0)\frac{y_1 - y_0}{x_1 - x_0})$ transforms the base to the horizontal segment connecting (x_0, y_0) to (x_1, y_0) . Since the mapping also transforms each

vertical segment to a vertical segment, the terrain gets mapped to a terrain with a horizontal base. See Figure 1. Because the determinant of the Jacobian matrix of this affine transformation is 1, the area of any measurable region of the plane is invariant under the transformation. Therefore, it suffices to find the triangle of largest area in the resulting polygon.

For simplicity in the description of the algorithm, we will assume the following general position: no three vertices in the terrain are collinear. This property is also invariant under shear transformations. The assumption can be lifted using simulation of simplicity [14]. More precisely, we can assume that each vertex $v_i = (x_i, y_i)$ is replaced by a vertex $v'_i = (x_i, y_i + \epsilon^i)$ for a sufficiently small $\epsilon > 0$. These transformations break all collinearities if ϵ is sufficiently small. The replacement is not actually performed, but simulated. More precisely, whenever the vertices v_i , v_j and v_k are collinear, which means that

$$\begin{vmatrix} 1 & x_i & y_i \\ 1 & x_j & y_j \\ 1 & x_k & y_k \end{vmatrix} = 0,$$

the relative position of v'_i, v'_j and v'_k , after the replacements, is given by the sign of the determinant

$$\begin{vmatrix} 1 & x_i & y_i + \epsilon^i \\ 1 & x_j & y_j + \epsilon^j \\ 1 & x_k & y_k + \epsilon^k \end{vmatrix} = \begin{vmatrix} 1 & x_i & y_i \\ 1 & x_j & y_j \\ 1 & x_k & y_k \end{vmatrix} + \begin{vmatrix} 1 & x_i & \epsilon^i \\ 1 & x_j & \epsilon^j \\ 1 & x_k & \epsilon^k \end{vmatrix} = \begin{vmatrix} 1 & x_i & \epsilon^i \\ 1 & x_j & \epsilon^j \\ 1 & x_k & \epsilon^k \end{vmatrix}$$
$$= \epsilon^i \cdot \begin{vmatrix} 1 & x_j \\ 1 & x_k \end{vmatrix} - \epsilon^j \cdot \begin{vmatrix} 1 & x_i \\ 1 & x_k \end{vmatrix} + \epsilon^k \cdot \begin{vmatrix} 1 & x_i \\ 1 & x_j \end{vmatrix}$$
$$= \epsilon^i (x_k - x_j) - \epsilon^j (x_k - x_i) + \epsilon^k (x_j - x_i).$$

For example, if i < j and i < k, then $\epsilon^i \gg \epsilon^j$ and $\epsilon^i \gg \epsilon^k$ whenever ϵ is positive and sufficiently small. Since the x-coordinates of vertices of a terrain are distinct, we get in this case, $i < \min\{j,k\}$, that the relative position of v'_i , v'_j and v'_k is given by the sign of $x_k - x_j$. The other cases are similar.

Finally, let us introduce some notation for the vertices. A vertex of a terrain is *convex* if the internal angle between the edges incident to this vertex is less than π radians. If the angle is greater than π radians, then the vertex is *reflex*. Angles of π radians do not occur because of our assumption of no 3 collinear points. The endpoints of the base of the terrain are called *base vertices*. The one with smallest x-coordinate is the *left base vertex* and is denoted by B_{ℓ} . The base vertex with largest x-coordinate is the *right base vertex* and is denoted by B_r . The base vertices are convex.

3 Previous geometric observations

In this section, we state several observations and properties given in [10], without repeating their proofs here. The first one shows that to search for an optimal solution we can restrict our attention to certain types of triangles.

A triangle contained in the terrain with an edge on the base of the terrain is a *grounded* triangle. For a grounded triangle, the vertex not contained in the base of the terrain is the *apex*, and the edges incident to the apex are the *left side* and the *right side*; the right side is incident to the vertex of the base with larger x-coordinate.

Lemma 1 (Lemmas 1 and 2, Corollary 1 in [10]). In each terrain there is a largest area triangle T satisfying all of the following properties:

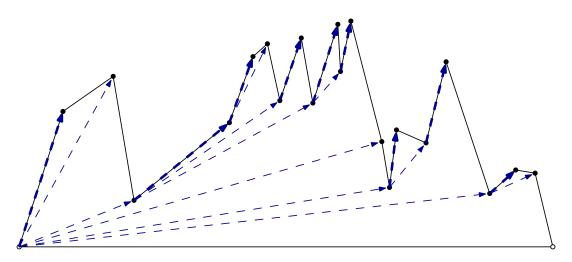


Figure 2: The tree T_{ℓ} with blue dashed arcs. Edges of T_{ℓ} contained in an edge of the polygon are thicker to make them visible.

- (a) the triangle T is grounded;
- (b) the apex of T lies on the boundary of the terrain or each of the left and right sides of T contains two vertices of the terrain.

From now on, we restrict our attention to triangles that satisfy the properties of Lemma 1, and select one with largest area. Note that property (b) splits into two cases. An option is that the apex of the grounded triangle is on the boundary of the terrain. The other option is that each of the edges incident to the apex contains two vertices of the terrain; those vertices may be base vertices. The first case is already solved in $O(n \log n)$ time; this is the content of the following lemma.

Lemma 2 (Implicit in [10]; see the paragraph before Theorem 1). Given a terrain with n vertices, we can find in $O(n \log n)$ time the grounded triangle with largest area that has its apex on the boundary of the terrain.

The key insight to obtain Lemma 2 is to decompose the upper boundary of the terrain into O(n) pieces with the following property: for any two points p, q in the same piece of the upper boundary, the largest grounded triangle with apex at p and the largest grounded triangle with apex at q have the same vertices of the terrain on the left and right sides. One can then write a close formula for the area of the largest grounded triangle when the apex moves along a piece, and find its maximum in O(1) time per piece. We refer to [10] for further details.

It remains the case when the apex is *not* contained on the boundary of the terrain. This means that each side of the optimal triangle contains two vertices of the terrain. Because the triangle is grounded, there are two options for each of the sides: either both vertices contained in a side are reflex vertices, or one vertex is reflex and the other is a vertex of the base.

Recall that B_{ℓ} is the left endpoint of the base of the terrain. Consider the visibility graph of the vertices of the terrain and let T_{ℓ} be the shortest path tree from the vertex B_{ℓ} in the visibility graph. We regard T_{ℓ} as a geometric object, that is, a set of segments connecting vertices of the terrain. We orient the edges in T_{ℓ} away from the root, consistent with the direction that the shortest path from B_{ℓ} would follow them. See Figure 2 for an example.

Consider an (oriented) edge $p \to q$ of T_{ℓ} ; the point p is closer to B_{ℓ} than q is. It may be that $p = B_{\ell}$. The forward prolongation of $p \to q$ is the segment obtained by extending the directed segment $p \to q$ inside the terrain until it reaches the boundary of the terrain. The

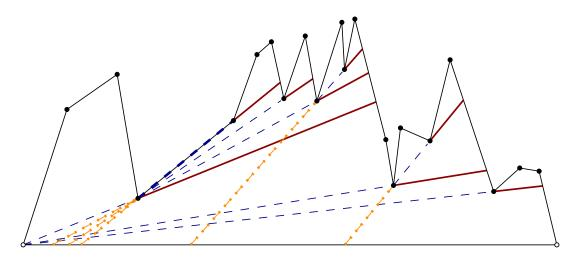


Figure 3: Forward and some backward prolongations in the example of Figure 2. The set L, of non-empty forward prolongations of the edges of $E(T_{\ell})$, is in solid, thick red. The edges of T_{ℓ} defining L are in dashed blue. In dashed-dotted orange is the set of backward prolongations for the edges defining L.

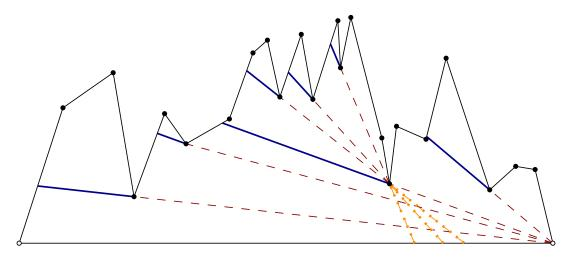


Figure 4: Forward and some backward prolongations for T_r in the example of Figure 2. The set R, of non-empty forward prolongations of the edges of $E(T_r)$, is in solid, thick blue. The edges of T_r defining R are in dashed red. In dashed-dotted orange is the set of backward prolongations for the edges defining R.

interior of the segment pq is not part of the prolongation. The forward prolongation may be empty. However, if the forward prolongation of $p \to q$ is non-empty, then q is a reflex vertex and the line supporting $p \to q$ is tangent to the boundary of the polygon at q. Each point on the forward prolongation is further from B_{ℓ} than q is. Let L be the set of non-zero-length forward prolongations of segments $p \to q$ of T_{ℓ} . See Figure 3. The *backward prolongation* of an edge $p \to q$ of T_{ℓ} is the extension of $p \to q$ from p in the direction $q \to p$ until it reaches the boundary of the terrain. The backward prolongation of $p \to q$ is empty if and only if $p = B_{\ell}$.

A similar construction is done to obtain a shortest-path tree T_r from the right endpoint B_r of the base of the terrain, the prolongations of its edges, and the set R of non-empty forward prolongations for the edges of T_r . See Figure 4.

Using that the terrain is an x-monotone polygon and the lower boundary is a single segment,

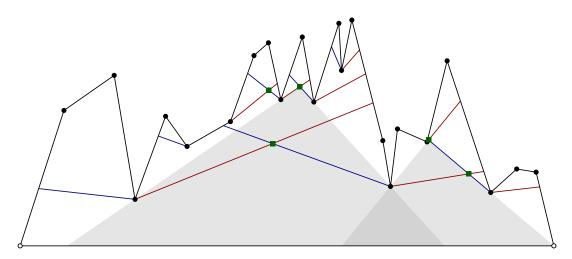


Figure 5: The candidate apices for the example of Figure 2 are marked with green boxes. Two of the triangles they define are shaded.

one obtains the following properties.

Lemma 3 (Lemmas 3, 4 and 5 in [10]). The backward prolongation of each edge of $E(T_{\ell}) \cup E(T_r)$ has an endpoint on the base of the terrain; it may be a vertex of the base. The segments in $E(T_{\ell})$ have positive slope and the segments in $E(T_r)$ have negative slope.

If the apex of the grounded triangle with largest area is not on the boundary of the terrain, then there is an edge s_{ℓ} of L and an edge s_r of R such that: the left side of the triangle is collinear with s_{ℓ} , the right side of the triangle is collinear with s_r , and the apex of the triangle is the intersection $s_{\ell} \cap s_r$.

4 New algorithm

We are now going to describe the new algorithm. In fact, we describe the missing piece in the previous approach of [10]. Because of Lemma 1, it suffices to search the grounded triangle of largest area. We have two cases to consider: the apex may be on the boundary of the terrain or not. The first case can be handled using Lemma 2. To approach the second case, we use Lemma 3: in such a case the apex of the triangle belongs to $A = \{s_{\ell} \cap s_r \mid s_{\ell} \in L, s_r \in R\}$. We refer to A as the set of candidate apices. See Figure 5. Each candidate apex $s_{\ell} \cap s_r$ defines uniquely a triangle because its sides must be collinear with s_{ℓ} , s_r and the base of the terrain.

We start providing a simple property for L and R.

Lemma 4. The edges of L are pairwise interior-disjoint and can be computed in O(n) time. The same holds for R.

Proof. Consider the forward prolongation $qt \in L$ of the oriented edge $p \to q$ of T_{ℓ} . The shortest path from B_{ℓ} to any point on qt consists of the shortest path from B_{ℓ} to q followed by a portion of qt. It follows that the edges of L are contained in shortest paths from B_{ℓ} and thus they are pairwise disjoint. (They cannot overlap because of our assumption on general position.)

Guibas et al. [16] show how to compute in O(n) time the shortest path tree T_{ℓ} from B_{ℓ} and the forward extensions L. This is the extended algorithm discussed after their Theorem 2.1, where they decompose the polygon into regions such that the shortest path to any point in the region goes through the same sequence of vertices of the polygon.

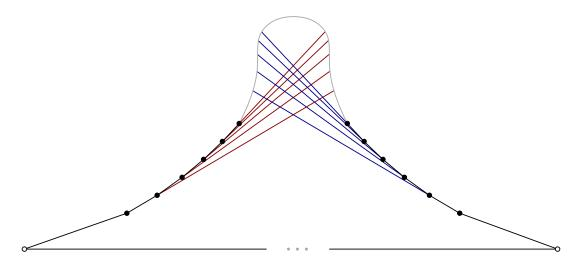


Figure 6: Example showing that we may have a quadratic number of candidate apices.

We use Lemma 4 to compute L and R in linear time. We will start using ℓ or ℓ_i for a generic segment of L and r or r_j for a generic segment of R. Note that $L \cup R$ has O(n) segments. However, the set A of candidate apices may have quadratic size, as can be seen in the schematic construction of Figure 6. To get our improved running time we treat them implicitly.

We use a hereditary segment tree, introduced by Chazelle et al. [9], as follows. We decompose the x-axis into intervals using the x-coordinates of the endpoints of the segments in $L \cup R$. We disregard the two unbounded intervals, that is, the leftmost and the rightmost intervals. The resulting intervals are called the *atomic intervals*. See Figure 7 for an example where the atomic intervals are marked as $1, 2, \ldots, 11$. We make a height-balanced binary tree \mathcal{T} such that the *i*-th leaf represents the *i*-th atomic interval from left to right; see Figure 8. For each node v of the tree \mathcal{T} , we define the interval I_v as the union of all the intervals stored in the leaves of \mathcal{T} below v. Alternatively, for each internal node v, the interval I_v is the union of the intervals represented by its two children. In the two-dimensional setting, the node v represents the vertical strip bounded by the vertical lines passing through the end points of I_v . Let us denote this strip by J_v . In Figure 7, the vertical strip J_v is highlighted for the node v of Figure 8 that is highlighted.

Consider a node v of \mathcal{T} and denote by w its parent. We maintain in v four lists of segments: L_v, R_v, L_v^h and R_v^h . The list L_v contains all the segments $\ell \in L$ such that the x-projection of ℓ contains I_v but does not contain I_w . Similarly, R_v contains the segments $r \in R$ whose projection onto the x-axis contains I_v but does not contain I_w . We call L_v and R_v the standard lists. The list L_v^h contains the members of L_u for all proper descendants u of v in \mathcal{T} , that is, all descendants of v excluding v itself. Similarly, R_v^h contains the members of R_u for all proper descendants u of v in \mathcal{T} . We call L_v^h and R_v^h the hereditary lists. We put only one copy of a segment in a hereditary list of a node, even if it is stored in more than one of its descendants. See Figure 8 for an example. The standard lists and the hereditary lists for a node are stored explicitly at the node.

Chazelle et al. [9] noted that

$$\sum_{v \text{ node of } \mathcal{T}} \left(|L_v| + |R_v| + |L_v^h| + |R_v^h| \right) = O(n \log n).$$
(1)

Indeed, each single segment s of $L \cup R$ appears in $O(\log n)$ standard lists, namely in at most two nodes at each level. Moreover, the nodes that contain the segment s in their standard lists have $O(\log n)$ ancestors in total, namely the search nodes on the search path in \mathcal{T} to the extreme

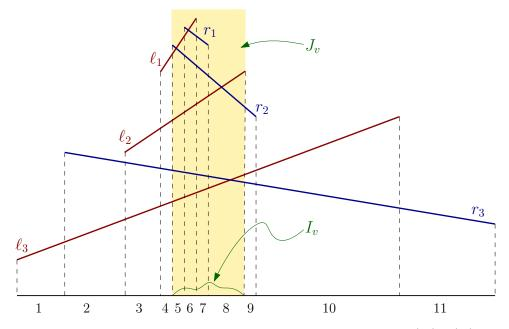


Figure 7: Example showing the atomic intervals for a case with |R| = |L| = 3.

atomic intervals contained in projection of s. It follows that each segment $s \in L \cup R$ appears in $O(\log n)$ hereditary lists.

For each node v of \mathcal{T} we define the intersections

$$A_v = \{\ell \cap r \mid \ell \in L_v, r \in R_v, x(\ell \cap r) \in I_v\} \cup$$
$$\{\ell \cap r \mid \ell \in L_v^h, r \in R_v, x(\ell \cap r) \in I_v\} \cup$$
$$\{\ell \cap r \mid \ell \in L_v, r \in R_v^h, x(\ell \cap r) \in I_v\}.$$

The set A_v is the set of *candidate apices defined by the node* v. Note that in the definition of A_v we exclude the case when $\ell \in L_v^h$ and $r \in R_v^h$.

Lemma 5. The set of candidate apices, A, is the disjoint union of the sets A_v , where v iterates over the nodes of \mathcal{T} .

Proof. Consider a candidate apex $a \in A$. Because the segments of L (and R) are interior disjoint by Lemma 4, there is exactly one segment $\ell \in L$ and one segment $r \in R$ that intersect and give the apex $a = \ell \cap r$. Let u be the leaf of \mathcal{T} such that the x-coordinate of $a = \ell \cap r$ is contained in I_u . Let π be the path in \mathcal{T} from u to the root of \mathcal{T} .

We walk the path π from u upwards until the first node v with the property that $\ell \in L_v \cup L_v^h$ and $r \in R_v \cup R_v^h$ is reached. Since at the root r we have $L_r^h = L$ and $R_r^h = R$, such a node vexists. It cannot be that $\ell \in L_v^h$ and $r \in R_v^h$ because otherwise both ℓ and r would be in the lists of the child of v in π . Moreover, the intersection point $a = \ell \cap r$ has its x-coordinate in I_v because $x(\ell \cap r) \in I_u \subseteq I_v$. It follows that $a = \ell \cap r \in A_v$.

To argue that the union is disjoint, we first note that only nodes w along π satisfy that $x(\ell \cap r) \in I_w$. Therefore, only for the nodes w of π can A_w contain $\ell \cap r$. For each proper descendant w of v along π , we have $\ell \notin L_w$ or $r \notin R_w$ because of the definition of v as the lowest node of π satisfying $\ell \in L_v \cup L_v^h$ and $r \in R_v \cup R_v^h$. Therefore, $a = \ell \cap r$ does not belong to A_w for any descendant w of v along π . For each ascendant w of v along π , we will have $\ell \in L_w^h$ and $r \in R_w^h$, and therefore because of the definition of A_w we have $a \notin A_w$ for those ascendants. \Box

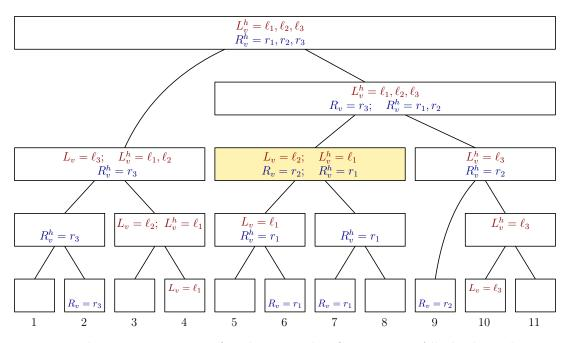


Figure 8: Hereditary segment tree for the example of Figure 7. All the lists that are not indicated are empty.

We have to find the best apex in A. Since $A = \bigcup_v A_v$ because of Lemma 5, it suffices to find the best apex in A_v for each v. (We do not need to use that the union is disjoint.) For this we consider each v separately and look at the interaction between the lists L_v and R_v , the lists L_v^h and R_v , and the lists R_v^h and L_v .

4.1 Interaction between two standard lists

Consider a fixed node v and its standard lists L_v and R_v . The *x*-projection of each segment in $L_v \cup R_v$ is a superset of the interval I_v , and thus no endpoint of such a segment lies in the interior J_v . See Figure 9 to follow the discussion in this section.

Since the segments in L_v are pairwise interior-disjoint (Lemma 4) and they cross the vertical strip J_v from left to right, we can sort them with respect to their *y*-order within the vertical strip J_v . We sort them in decreasing *y*-order. Henceforth, we regard L_v as a sorted list. Thus, L_v contains $\ell_1, \ldots, \ell_{|L_v|}$ and, whenever $1 \le i < j \le |L_v|$, the segment ℓ_i is above ℓ_j . We do the same for R_v , also by decreasing *y*-coordinate. Thus, R_v is a sorted list $r_1, \ldots, r_{|R_v|}$ and, whenever $1 \le i < j \le |R_v|$, the segment r_i is above r_j .

Because of Lemma 3, each segment s of $L \cup R$ can be prolonged inside the terrain until it hits the base of the terrain. Indeed, such a prolongation contains an edge of $E(T_{\ell}) \cup E(T_r)$ by definition. Let b(s) be the point where the prolongation of s intersects the base of the terrain.

Lemma 6. If $1 \le i < j \le |L_v|$, then $b(\ell_i)$ lies to the right of $b(\ell_j)$. If $1 \le i < j \le |R_v|$, then $b(r_i)$ lies to the left of $b(r_j)$.

Proof. Let s_i be the longest segment that contains ℓ_i and is contained in the terrain; let s_j be the longest segment that contains ℓ_j and is contained in the terrain. Thus $b(\ell_i)$ is an endpoint of s_i and $b(\ell_j)$ is an endpoint of s_j . Assume, for the sake of reaching a contradiction, that $b(\ell_i)$ lies to the left of $b(\ell_j)$. This means s_i and s_j are disjoint, and thus s_i is completely above s_j for any x-coordinate that they share. Then s_j cannot go through any vertex of the terrain to the left of J_v , as such a vertex would be below s_i , which is contained in the terrain. By construction

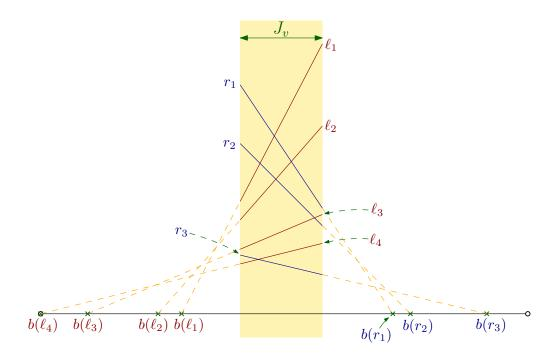


Figure 9: Interaction between two standard lists. The segments in solid may be longer, but the part contained in J_v is contained in the segment. The dashed portion may contain part of the segment and contains the whole backward prolongation of the segment.

of the hereditary segment tree, I_v is a proper subset of the x-projections of ℓ_j and none of the endpoints of ℓ_j belongs to interior of J_v . This means that the left endpoint of the segment ℓ_j should be to the left of J_v . Since the left endpoint of ℓ_j has to be a vertex of the terrain, we arrive at the contradiction.

The argument for segments of R is similar.

Once
$$L_v$$
 and R_v are sorted, we can detect in $O(|L_v| + |R_v|)$ time which segments of L_v do
not cross any segment of R_v inside J_v . Indeed, we can merge the lists to obtain the order π_ℓ of
 $L_v \cup R_v$ along the left boundary of J_v and the order π_r along the right boundary of J_v . Then
we note that ℓ_i does not intersect any segment of R_v inside J_v if and only if the ranking of ℓ_i is
the same in π_ℓ and in π_r . We remove from L_v the segments that do not cross any segment of
 R_v inside J_v . To avoid introducing additional notation, we keep denoting to the resulting list
as L_v .

Within the same running time $O(|L_v| + |R_v|)$ time we can find for each $\ell_i \in L_v$ an index $\psi(i)$ such that ℓ_i and $r_{\psi(i)}$ intersect inside J_v . Indeed, if ℓ_i crosses some segment of R_v inside J_v , then it must cross one of the segments of R_v that is closest to ℓ_i in the order π_ℓ (the predecessor or the successor from R_v on the left boundary of J_v). These two candidates for all ℓ_i can be computed with a scan of the order π_ℓ . In the example of Figure 9, we would have $\psi(1) = \psi(2) = 2$, $\psi(3) = 2$ and $\psi(4) = 3$.

Consider the $|L_v| \times |R_v|$ matrix $M = (M[i, j])_{i,j}$ defined as follows. If ℓ_i and r_j intersect in J_v , then M[i, j] is the area of the grounded triangle with apex $\ell_i \cap r_j$ and sides containing ℓ_i and r_j . If ℓ_i and r_j do not intersect in J_v , and $j < \psi(i)$, then $M[i, j] = j\varepsilon$ for an infinitesimal $\varepsilon > 0$. In the remaining case, when ℓ_i and r_j do not intersect in J_v but $\psi(i) < j$, then $M[i, j] = -j\varepsilon$ for the same infinitesimal $\varepsilon > 0$. Thus, a generic row of M, when we walk it from left to right, has small positive increasing values until it reaches values defined by the area of triangles, and then it starts taking small negative values that decrease. The value $\varepsilon > 0$ can be treated symbolically

and does not need to take any explicit value; it is only important that $n\varepsilon$ is positive and smaller than any area of any triangle we consider.

The matrix M is not constructed explicitly, but we work with it implicitly. Given a pair of indices (i, j), we can compute M[i, j] in constant time. In the example of Figure 9, if we denote by $\alpha(\ell_i, r_j)$ the area of the triangle with apex $\ell_i \cap r_j$, when the intersection exists, then we have

$$M = \begin{bmatrix} \alpha(\ell_1, r_1) & \alpha(\ell_1, r_2) & -3\varepsilon \\ \alpha(\ell_2, r_1) & \alpha(\ell_2, r_2) & -3\varepsilon \\ \varepsilon & \alpha(\ell_3, r_2) & -3\varepsilon \\ \varepsilon & 2\varepsilon & \alpha(\ell_4, r_3) \end{bmatrix}$$

Note that within each row of M the non-infinitesimal elements are contiguous. Indeed, Whether a segment of L_v and a segment of R_v intersect in J_v depends only on the orders π_ℓ and π_r along the boundaries of J_v , which is the same as the order along the lists L_v and R_v . It also follows that the entries of M defined as areas of triangles form a staircase such that in lower rows it moves towards the right.

The following property shows that M is *totally monotone*. In fact, the lemma restates the definition of totally monotone matrix.

Lemma 7. Consider indices i, i', j, j' such that $1 \le i < i' \le |L_v|$ and $1 \le j < j' \le |R_v|$. If M[i', j] > M[i', j'], then M[i, j] > M[i, j'].

Proof. If $\ell_{i'}$ and r_j do not intersect, then M[i', j] > M[i', j'] can only occur when $\ell_{i'}$ and $r_{j'}$ do not intersect and $\psi(i') < j'$. In this case, within the strip J_v we have ℓ_i above $\ell_{i'}$ and above $r_{j'}$. This means that ℓ_i cannot intersect $r_{j'}$ and we must have also $\psi(i) < j'$. We conclude that M[i, j] > M[i, j'].

If ℓ_i and $r_{j'}$ do not intersect, we use the contrapositive. Assuming that $M[i, j] \leq M[i, j']$, then because of the order within the *i*th row it must be that ℓ_i does not intersect r_j nor $r_{j'}$ and $j < j' < \psi(i)$. That is, in this case, within J_v the segment r_j is above $r_{j'}$ which is above ℓ_i . Since $\ell_{i'}$ is within J_v below ℓ_i , we then have $M[i', j'] = M[i, j'] \geq M[i, j] = M[i', j]$.

It remains the interesting case, when $\ell_{i'}$ and r_j intersect and also ℓ_i and $r_{j'}$ intersect. Using that ℓ_i is above $\ell_{i'}$, that r_j is above $r_{j'}$, that $\ell_{i'}$ intersects r_j , and that ℓ_i intersects $r_{j'}$, we conclude that ℓ_i also intersects r_j and that $\ell_{i'}$ also intersects $r_{j'}$. For this we just have to observe the relative order of the endpoints of the segments restricted to the boundaries of J_v . Equivalently, we get that the entries M[i, j] and M[i', j'] are defined by areas of triangles because the staircase is moving to the right when we look at lower rows.

Next we use elementary geometry, as follows. See Figure 10. Because of Lemma 6, the extensions of ℓ_i and $\ell_{i'}$ inside the terrain intersect in a point to the left of J_v , which we denote by p_{ℓ} . Similarly, the extensions of r_j and $r_{j'}$ intersect in a point p_r to the right of J_v .

For each $(\alpha, \beta) \in \{i, i'\} \times \{j, j'\}$, let $a_{\alpha,\beta}$ be the intersection point of ℓ_{α} and r_{β} . Thus, we have defined four points, namely $a_{i,j}, a_{i,j'}, a_{i',j}, a_{i',j'}$. We have argued before that these four points indeed exist, and they lie in J_v .

We define the following areas

$$\begin{aligned} A_{1} &= \operatorname{area}(\triangle(b(\ell_{i'}), b(\ell_{i}), p_{\ell},)), & A_{2} &= \operatorname{area}(\triangle(p_{\ell}, a_{i',j'}, a_{i,j'})) \\ A_{3} &= \operatorname{area}(\diamond(a_{i,j'}, a_{i',j'}, a_{i',j}, a_{i,j})), & A_{4} &= \operatorname{area}(\diamond(b(\ell_{i}), b(r_{j}), p_{r}, a_{i',j'}, p_{\ell})) \\ A_{5} &= \operatorname{area}(\triangle(a_{i',j'}, p_{r}, a_{i',j})), & A_{6} &= \operatorname{area}(\triangle(b(r_{j}), b(r_{j'}), p_{r})). \end{aligned}$$

The condition M[i', j] > M[i', j'] translates into

$$A_1 + A_4 + A_5 = M[i', j] > M[i', j'] = A_1 + A_4 + A_6,$$

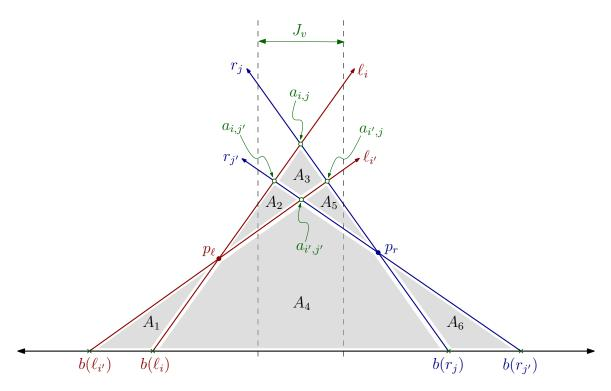


Figure 10: Scenario in the proof of Lemma 7.

which implies that $A_5 > A_6$. We then have

$$M[i,j] = A_2 + A_3 + A_4 + A_5 > A_2 + A_3 + A_4 + A_6 > A_2 + A_4 + A_6 = M[i,j'],$$

we wanted to show.

as we wanted to show.

For each index i with $1 \leq i \leq |L_v|$, let $\varphi(i)$ be the smallest index of columns where the maximum in the *i*th arrow of M is attained. Thus, $M[i, \varphi(i)] = \max\{M[i, j] \mid 1 \le j \le |R_v|\}$. Since M is totally monotone, we can compute the values $\varphi(i)$ for all $1 \le i \le |L_v|$ simultaneously using the SWAMK algorithm of Aggarwal et al. [1]. This step takes $O(|L_v| + |R_v|)$ time.

For the node v of \mathcal{T} , we return the maximum among the values $M[i,\varphi(i)]$ where i = $1, \ldots, |L_v|$. In total we have spent $O(|L_v| + |R_v|)$ time, assuming that L_v and R_v were already in sorted form.

Interaction between a standard list and a hereditary list 4.2

Consider now a fixed node v, its standard list L_v and its hereditary list R_v^h . The x-projection of each segment in L_v is a superset of the interval I_v , and thus no endpoint of such a segment lies in the interior of J_v . However, the x-projection of a segment in R_v^h has nonempty intersection with the interval I_v , but it is not a superset of I_v . This implies that each segment of R_v^h has at least one of its endpoints in the interior of J_v . See Figure 11 to follow the discussion in this section.

Like before, we assume that the members of L_v are sorted by decreasing y-order within J_v and use $\ell_1, \ldots, \ell_{|L_v|}$ to denote them from top to bottom. See figure

Lemma 8. Each segment r from the hereditary list R_v^h has the following properties.

(a) If r intersects some $\ell \in L$ inside J_v , then r intersects the right boundary of J_v and, at the right boundary of J_v , r is below ℓ .

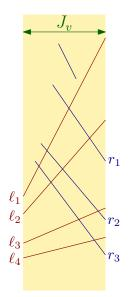


Figure 11: Interaction between the standard list L_v and the hereditary list R_v^h . The segments in solid may be longer, but the part contained in J_v is as shown.

- (b) If r intersects some $\ell \in L$ inside J_v , then the left endpoint of r is contained in J_v and is above ℓ_1 .
- (c) If r intersects ℓ_i inside J_v , then for each $i' \leq i$ the segment r intersects $\ell_{i'}$ inside J_v .

Proof. First we show that no endpoint of r can be present in the strip J_v and below any segment of L_v . For this, we note that both endpoints of r are on the boundary of the terrain: the rightmost endpoint is a vertex of the terrain and the leftmost endpoint is on the boundary of the terrain by definition. Since the terrain is x-monotone, it follows that the vertical upwards rays from both endpoints of r are outside the terrain, while the segments of L_v are contained in the terrain.

Now we show the property in (a). Assume that r intersects some $\ell \in L$ inside J_v . For the sake of reaching a contradiction, assume that r has the right endpoint inside J_v . Then, because the slope of r is negative, the slope of ℓ is positive, and the x-projection of ℓ covers I_v , the right endpoint of r is below ℓ and inside J_v . This contradicts the property in the previous paragraph. Since r intersects the right boundary of J_v , r crosses ℓ inside J_v , and the left endpoint of r is above r, at the right boundary of J_v the segment ℓ has to be above r.

For property (b), we use that each segment r of the hereditary list R_v^h must have an endpoint in the interior of J_v . Therefore, if r intersects some $\ell \in L$ inside J_v , it must have the left endpoint in the interior of J_v because the right endpoint is on the right boundary of J_v or to its right because of (a). Moreover, by the property in the first paragraph, the left endpoint must be above each segment of L_v .

For (c), we use that the slope of each segment of L is positive and the slope of each r is negative. Therefore, if r crosses ℓ_i in J_v , because they both intersect the right boundary of J_v , in the right boundary of J_v it must be ℓ_i above r. It follows that, on the right boundary of J_v , the segment r is also below $\ell_{i'}$ because the segments in L are interior disjoint. On the other hand, because the left endpoint of r has to be above ℓ_i inside J_v , the segments r and $\ell_{i'}$ have to cross inside J_v .

We proceed as follows. Assume that the segments of R_v^h are sorted by y-coordinate along their intersection with the right boundary of J_v . Any segment of R_v^h that is above ℓ_1 at the right boundary of J_v can be discarded because, by Lemma 8(a), it does not intersect any segment of L_v . If no elements of R_v^h remain, then no segment of L_v intersects any segment of R_v^h inside J_v and we have finished. Otherwise, let r_1, \ldots, r_k be the remaining segments of R_v^h , sorted from top to bottom at the right boundary of J_v . We can also prune the segments of L_v that do not intersect r_k because they do not intersect any segment of R_v^h . Let us keep using L_v for the resulting set, to avoid introducing additional notation. Recall Figure 11.

We now use an argument similar to the one for the standard lists in Section 4.1. We consider a matrix $|L_v| \times k$ matrix $M = (M[i,j])_{i,j}$ defined as follows. If ℓ_i and r_j intersect in J_v , then M[i,j] is the area of the grounded triangle with apex $\ell_i \cap r_j$ and sides containing ℓ_i and r_j . If ℓ_i and r_j do not intersect in J_v , then $M[i,j] = j\varepsilon$ for an infinitesimal $\varepsilon > 0$. This finishes the description of M; there is no need to consider different cases because r_k crosses all remaining segments of L_v . at each row of M, we always have some areas at the left side because of Lemma 8(c). In the example of Figure 11, if we denote by $\alpha(\ell_i, r_j)$ the area of the triangle with apex $\ell_i \cap r_j$, when the intersection exists, then we have

$$M = \begin{bmatrix} \alpha(\ell_1, r_1) & \alpha(\ell_1, r_2) & \alpha(\ell_1, r_3) \\ \alpha(\ell_2, r_1) & \alpha(\ell_2, r_2) & \alpha(\ell_2, r_3) \\ \varepsilon & \alpha(\ell_3, r_2) & \alpha(\ell_3, r_3) \\ \varepsilon & 2\varepsilon & \alpha(\ell_4, r_3) \end{bmatrix}$$

The same argument that was used to prove Lemma 7 shows that this matrix M is also totally monotone property.

Lemma 9. Consider indices i, i', j, j' such that $1 \le i < i' \le |L_v|$ and $1 \le j < j' \le k$. If M[i', j] > M[i', j'], then M[i, j] > M[i, j'].

Proof. The same arguments as in the proof of Lemma 7 works. One only needs to notice that, whenever M[i', j] is defined by an area, because $\ell_{i'}$ and r_j intersect, then Lemma 8 implies that, for all j' > j, the segment $\ell_{i'}$ also intersects $r_{j'}$ inside J_v and the segment ℓ_i intersects both r_j and r'_j inside J_v . That is, when M[i', j] is defined by an area, then M[i, j] is defined by an area for each $i \leq i'$ and each $j' \geq j$. This suffices to argue that the crossings used in the proof of Lemma 7 exist and use the same arguments.

Using again the SWAMK algorithm of Aggarwal et al. [1], we can find a largest area grounded triangle with apices given by the members of the sorted lists L_v and R_v^h in $O(|L_v| + |R_v^h|)$ time. We can also handle the interaction between R_v and L_v^h in a similar fashion. This finishes the description of the interaction between a standard and a hereditary list in a node v.

4.3 Putting things together

At each node v of \mathcal{T} , we handle the interactions between the standard lists L_v, R_v , as discussed in Section 4.1, and twice the interactions between a standard list and a hereditary list (L_v, R_v^h) is one group, and L_v^h, R_v is another group), as discussed in Section 4.2. Taking the maximum over all nodes of \mathcal{T} , we find an optimal triangle whose apex lies in A because of Lemma 5. At each node v we spend $O(|L_v| + |R_v| + |L_v^h| + |R_v^h|)$, assuming that the lists are already sorted.

To get the lists sorted at each node, we can use the same technique that Chazelle et. al [9] used to improve their running time. We define a partial order in the segments of L: a segment $\ell \in L$ is a predecessor of $\ell' \in L$ if they share some x-coordinate and ℓ is above ℓ' at the common x-coordinate, or if they do not share any x-coordinate and ℓ is to the left of ℓ' . One can see that this definition is transitive and can be extended to a total order. This partial order can be computed in $O(|L| \log |L|)$ time with a sweep-line algorithm and extended to a total order

using a topological sort. Once this total order for L is computed at the root, it can be passed to its descendants in time proportional to the lists. The restriction of this order to any node vof \mathcal{T} gives the desired order for L_v , L_v^h . A similar computation is done for R separately.

Theorem 10. A triangle of largest area inside a terrain with n vertices can be found in $O(n \log n)$ time.

Proof. The computation of the total order extending the above-below relation takes $O(n \log n)$ for L and for R. After this, we can pass the sorted lists to each child in time proportional to the size of the lists. Thus, we spend additional $O(|L_v| + |R_v| + |L_v^h| + R_v^h|)$ time per node v of the hereditary tree to get the sorted lists.

Once the lists at each node v of the hereditary tree are sorted, we spend $O(|L_v| + |R_v| + |L_v^h| + R_v^h|)$ time to handle the apices of A_v , as explained above. Using the bound in equation (1), the total time over all nodes together is $O(n \log n)$.

5 Conclusions

We have provided an algorithm to find a triangle of largest area contained in a terrain described by n vertices in $O(n \log n)$ time. The obvious open problem is whether the problem can be solved in linear time or there is superlinear lower bound. It would also be interesting to identify other classes of polygons where the largest-area triangle can be computed in near-linear time.

References

- A. Aggarwal, M. Klawe, S. Moran, P. Shor, and R. Wilber. Geometric applications of a matrix-searching algorithm. *Algorithmica*, 2:195–208, 1987.
- [2] G. Altay, M. H. Akyüz, and T. Oncan. Solving a minisum single facility location problem in three regions with different norms. *Annals of Operations Research*, 321(1):1–37, 2023.
- [3] J. E. Boyce, D. P. Dobkin, R. L. S. D. III, and L. J. Guibas. Finding extremal polygons. SIAM J. Comput., 14(1):134–147, 1985.
- [4] S. Cabello, O. Cheong, C. Knauer, and L. Schlipf. Finding largest rectangles in convex polygons. *Comput. Geom. Theory Appl.*, 51:67–74, 2016.
- [5] S. Cabello, J. Cibulka, J. Kynčl, M. Saumell, and P. Valtr. Peeling potatoes near-optimally in near-linear time. SIAM J. Comput., 46(5):1574–1602, 2017.
- [6] S. Cabello, A. K. Das, S. Das, and J. Mukherjee. Finding a largest-area triangle in a terrain in near-linear time. In *Proceedings of the 17th International Symposium Algorithms and Data Structures, WADS 2021*, volume 12808 of *Lecture Notes in Computer Science*, pages 258–270. Springer, 2021.
- S. Chandran and D. Mount. A parallel algorithm for enclosed and enclosing triangles. Int. J. Comput. Geometry Appl., 2:191–214, 1992.
- [8] C. K. Chang, J. S.and Yap. A polynomial solution for the potato-peeling problem. Discrete & Computational Geometry, 1(2):155–182, 1986.
- [9] B. Chazelle, H. Edelsbrunner, L. Guibas, and M. Sharir. Algorithms for bichromatic linesegment problems polyhedral terrains. *Algorithmica*, 11:116–132, 1994.

- [10] A. K. Das, S. Das, and J. Mukherjee. Largest triangle inside a terrain. *Theoretical Computer Science*, 858:90–99, 2021.
- [11] M. de Berg, O. Cheong, M. J. van Kreveld, and M. H. Overmars. *Computational Geometry: Algorithms and Applications.* Springer, 3rd edition, 2008.
- [12] P. M. Dearing and M. E. Cawood. The minimum covering Euclidean ball of a set of Euclidean balls in \mathbb{R}^n . Annals of Operations Research, 322(2):631–659, 2023.
- [13] D. P. Dobkin and L. Snyder. On a general method for maximizing and minimizing among certain geometric problems. In *Proceedings of the 20th Annual Symposium on Foundations* of Computer Science, FOCS 1979, pages 9–17, 1979.
- [14] H. Edelsbrunner and E. P. Mücke. Simulation of simplicity: a technique to cope with degenerate cases in geometric algorithms. ACM Trans. Graph., 9(1):66–104, 1990.
- [15] J. E. Goodman. On the largest convex polygon contained in a non-convex n-gon, or how to peel a potato. *Geometriae Dedicata*, 11(1):99–106, 1981.
- [16] L. J. Guibas, J. Hershberger, D. Leven, M. Sharir, and R. E. Tarjan. Linear-time algorithms for visibility and shortest path problems inside triangulated simple polygons. *Algorithmica*, 2:209–233, 1987.
- [17] O. Hall-Holt, M. J. Katz, P. Kumar, J. S. B. Mitchell, and A. Sityon. Finding large sticks and potatoes in polygons. In *Proceedings of the 17th Annual ACM-SIAM Symposium on Discrete Algorithms, SODA 2006*, pages 474–483, 2006.
- [18] Y. Kallus. A linear-time algorithm for the maximum-area inscribed triangle in a convex polygon, 2017. Preprint available at https://arxiv.org/abs/1706.03049.
- [19] R. E. Korf, M. D. Moffitt, and M. E. Pollack. Optimal rectangle packing. Annals of Operations Research, 179(1):261–295, 2010.
- [20] E. Melissaratos and D. Souvaine. Shortest paths help solve geometric optimization problems in planar regions. *SIAM Journal on Computing*, 21(4):601–638, 1992.
- [21] G. Rote. The largest contained quadrilateral and the smallest enclosing parallelogram of a convex polygon, 2019. Preprint at https://arxiv.org/abs/1905.11203.
- [22] C. D. Tóth, J. O'Rourke, and J. E. Goodman. Handbook of Discrete and Computational Geometry. CRC press, 2017.
- [23] I. van der Hoog, V. Keikha, M. Löffler, A. Mohades, and J. Urhausen. Maximum-area triangle in a convex polygon, revisited. *Information Processing Letters*, 161:105943, 2020.