

The Obnoxious Facilities Planar p -Median Problem

Pawel Kalczynski and Zvi Drezner
 Steven G. Mihaylo College of Business and Economics
 California State University-Fullerton
 Fullerton, CA 92834.
 e-mail: pkalczynski@fullerton.edu; zdrezner@fullerton.edu

Abstract

In this paper we propose the planar obnoxious facilities p -median problem. In the p -median problem the objective is to find p locations for facilities that minimize the weighted sum of distances between demand points and their closest facility. In the obnoxious version we add constraints that each facility must be located at least a certain distance from a partial set of demand points because they generate nuisance affecting these demand points. The resulting problem is extremely non-convex and traditional non-linear solvers such as SNOPT are not efficient. An efficient solution method based on Voronoi diagrams is proposed and tested. We also constructed the efficient frontiers of the test problems to assist the planners in making location decisions.

Key Words: Location; Obnoxious Facilities; Continuous Location; Voronoi Diagrams.

1 Introduction

Obnoxious location problems involve locating one or more facilities as far as possible from a set of communities (Goldman and Dearing, 1975a,b; Shamos and Hoey, 1975). Most papers investigate the problem on networks or in discrete space (Batta and Chiu, 1988; Church and Garfinkel, 1978; Church and Meadows, 1979; Colmenar et al., 2016; Drezner et al., 2009; Erkut and Neuman, 1989; Welch and Salhi, 1997); location in the interior of a network (Drezner et al., 2009; Drezner and Wesolowsky, 1996); location on the plane (Drezner and Wesolowsky, 1983a; Hansen et al., 1981; Shamos and Hoey, 1975; Welch et al., 2006); location on the sphere (Drezner and Wesolowsky, 1983b). Applications may include nuisance generated by the facilities such as airports, pollution generating industrial facilities, prisons, and other affecting residents living in a set of communities. Another type of applications assume that the nuisance is generated by the communities and the facilities should be located at locations with minimum nuisance. For example, the location of

schools or hospitals which require a low noise level caused by a set of points or locating a telescope as far as possible from light sources. In most of these applications the nuisance propagates “by air” and not along network links and thus are best modeled using Euclidean distances.

While facilities may cause nuisance to demand points, commercial facilities aim to provide the best service possible. The commonly used objective is minimizing the weighted sum of distances between demand points to their closest facility. This model is termed the p -median model (Daskin, 1995; Daskin and Maass, 2015; Kariv and Hakimi, 1979b) also called the multi-source Weber problem (Brimberg et al., 2000; Kuenne and Soland, 1972). Recent references for the planar p -median problem are (Drezner et al., 2016; Drezner and Salhi, 2017). Recently, Drezner et al. (2018) proposed the single facility median problem, the Weber problem (Drezner et al., 2002; Love et al., 1988; Weber, 1909; Wesolowsky, 1993), with a minimum distance D requirement between the facility and demand points. In this paper we investigate the multiple facility model in the plane that requires a minimum distance D between some demand points and facilities.

In many applications demand points are getting services from the facilities but the facilities are also “obnoxious” which means they also create nuisance to some or all demand points. This is addressed in many papers by having negative weights (for example, Drezner and Wesolowsky, 1991; Maranas and Floudas, 1993; Tellier and Polanski, 1989) in the Weber location problem (Weber, 1909). In this paper we propose to treat obnoxious facilities by requiring a minimum distance between obnoxious facilities and some demand points. Two sets of points exist in the plane. The set N_d includes points that generate demand $w_i > 0$ for $i \in N_d$, and the set N_o includes points that the facility is obnoxious to them. The set of all points is $N = N_d \cup N_o$. It is possible that $N_d = N_o$ when all points generate demand and are also negatively affected by the facilities, or $N_d \cap N_o = \emptyset$, and all possibilities in between. The objective is to minimize the total distance traveled between demand points in N_d and their closest facility while locating the facilities at least a distance D from points in N_o . This is a better approach than locating facilities with attraction and repulsion. Let say that a demand point generates demand and is also negatively affected by the facilities. Should the weight of such a demand point be reduced by some negative value? How do we quantify the weight reduction? It is more realistic to minimize the total cost (generated by points in N_d)

to satisfy the demand but require a minimum distance between facilities and demand points in N_o that are negatively affected by the facilities. Many other objectives such as squared Euclidean distance, p -center, competitive facilities locations can yield useful models by adding the minimum distance requirement.

A related field of research is location among forbidden regions. In forbidden regions models, a facility is not allowed to be located in some regions in the plane. Demand points may be located there and travel is allowed through such regions. Therefore, the distance measure is not altered. Papers that consider forbidden regions solve problems with convex objectives (Aneja and Parlar, 1994; Batta et al., 1989; Butt and Cavalier, 1996; Hamacher and Schöbel, 1997; Katz and Cooper, 1981). The optimal solution without forbidden regions can be found. If it is not in a forbidden region, this is the optimal solution. For convex problems it is shown that if the unconstrained solution is in a forbidden region, then the optimal solution is on the boundary of a forbidden region. This property does not necessarily hold for non-convex objectives. For example, the second best local optimum for the unconstrained problem may be feasible and better than all solutions on the boundaries of the forbidden regions.

The paper is organized as follows. In the next section we investigate the sensitivity of the solution to the value of the minimum distance D . In Section 3 we show how to identify the feasible domain. In Section 4 we detail the proposed solution algorithm. In Section 5 we test the solution algorithm and compare it to standard non-linear solvers on a set of test problems. In Section 6 we find and depict the efficient frontier. We conclude the paper and propose ideas for future research in Section 7.

2 The Effect of the value of D on the Solution Approach

In order to simplify the presentation we assume in the following discussion, unless specified otherwise, that $N_o = N_d = N$ meaning that every point generates demand and is also negatively affected by the facilities. In Figure 1 increasing values of D are depicted. When $D = 0$, no distance constraints are included in the model and the obnoxious p -median problem is the standard one. As D increases, small circles surrounding each demand point form infeasible regions. If D is quite




Figure 1: Configuration of 100 communities in N_o and various values of D




Figure 2: Infeasible areas for $n = 100$, $D = 0.95$, and 50 Voronoi points

small the feasible region is well connected and solving the unconstrained p -median problem may constitute a good starting solution for a follow-up phase incorporating the obnoxious constraints.

When D is large, the whole convex hull of the demand points becomes infeasible and the solution is to locate the facilities at the periphery of the infeasible region.

The most challenging problem seems to be moderate values of D . As D increases, the feasible region decreases and becomes a union of disconnected areas. If a starting solution includes a facility in one of these disconnected feasible areas, standard non-linear procedures will not move such a facility to another feasible area. To get a “good” solution the feasible areas for the facilities need to be properly selected.

3 Finding the Feasible Areas

Table 1: The first 50 Voronoi points ($n = 100$)

i	x_i	y_i	D_i	i	x_i	y_i	D_i
1	0.00000	3.61453	1.66317	26	0.00000	6.55464	1.06636
2	0.00000	4.20781	1.58368	27	1.48262	3.06965	1.06367
3	10.00000	2.57239	1.54282	28	2.81536	5.46099	1.04744
4	8.02745	10.00000	1.51738	29	7.49008	9.35686	1.04029
5	4.40903	7.87825	1.50887	30	8.72091	2.38579	1.03312
6	10.00000	2.61785	1.50845	31	1.52648	3.10114	1.02905
7	8.01192	9.83008	1.48404	32	6.58788	5.10980	1.02189
8	0.57979	3.21438	1.35640	33	6.57244	5.02285	1.01770
9	4.38806	8.52444	1.34780	34	1.22238	10.00000	1.01729
10	4.38830	8.52487	1.34754	35	2.19860	7.28931	1.01632
11	2.88799	6.75677	1.33824	36	5.61395	2.90214	1.01100
12	4.09488	7.69328	1.33587	37	10.00000	1.21758	1.00960
13	5.11154	7.42616	1.32914	38	2.85770	5.42785	1.00813
14	2.85594	6.33755	1.28668	39	2.48189	10.00000	1.00538
15	7.75331	9.43913	1.26415	40	2.86769	5.42369	0.99864
16	2.76281	6.11411	1.24170	41	9.04853	6.86445	0.99270
17	5.17172	7.25598	1.24036	42	9.55826	6.84567	0.99187
18	9.03540	2.57075	1.17843	43	2.17176	7.35019	0.98631
19	3.68326	7.33910	1.14609	44	0.78639	4.70746	0.98361
20	8.77401	2.50362	1.13482	45	5.89198	2.55987	0.96952
21	0.00000	10.00000	1.11488	46	7.71137	7.91767	0.96482
22	3.65520	0.00000	1.10668	47	5.63950	2.97363	0.96324
23	2.96654	0.00000	1.10096	48	1.87471	8.25026	0.95853
24	0.00000	8.28398	1.09517	49	7.82576	0.00000	0.95394
25	10.00000	6.70342	1.08818	50	4.69156	2.92776	0.95169




Figure 3: Infeasible areas for $n = 500$, $D = 0.42$, and 245 Voronoi points

Drezner et al. (2018) proposed the “Big Arc Small Arc” algorithm for solving the single facility location problem. All feasible arcs on the periphery of circles are found and evaluated by a global optimization algorithm. A lower bound is found on each feasible arc and if the best found solution is higher than the lower bound, the arc is divided into two arcs and the iterations continue until the difference between the best found solution and the lowest lower bound is less than $\epsilon > 0$. This approach is similar to many global optimization algorithms widely used to solve non-convex location problems: Big Square Small Square (Hansen et al., 1981), Big Region Small Region (Hansen et al., 1995), Big Triangle Small Triangle (Drezner and Suzuki, 2004; Suzuki, 2019), Big Cube Small




Figure 4: Infeasible areas for $n = 1000$, $D = 0.3$, and 473 Voronoi points

Cube (Schöbel and Scholz, 2010), Big Segment Small Segment (Berman et al., 2011). If the optimal location of the facility is not feasible (if it is feasible it is optimal for the constrained problem), then the optimal solution must be on a feasible arc of a circle. However, for multiple facilities this property does not necessarily hold because the problem is not convex. Some facilities may be located on feasible arcs and some may be located in “open” feasible areas. We therefore propose a different approach for heuristically solving the multiple facility version of this problem.

In order to find the distinct feasible areas we employ the concept of the Voronoi diagram (Aurenhammer et al., 2013; Okabe et al., 2000; Suzuki and Okabe, 1995; Voronoï, 1908) based on

the points in N_o . The plane is partitioned into triangles (termed Delaunay triangulation; Lee and Schachter, 1980) so that the centers of the triangles are equidistant from the three vertices of the triangles and are termed Voronoi points. These Voronoi points can be found by Mathematica (Wolfram, 1999) and other available software (Ohya et al., 1984; Sugihara and Iri, 1992). Each point (a vertex of a triangle) is closest to a Voronoi point located at that triangle. There are V Voronoi points. Voronoi point V_j is at distance D_j from the closest demand point in N_o for $j = 1, \dots, V$. The Voronoi points can be sorted from the largest minimum distance down creating a list of distances $D_1 \geq D_2 \geq \dots \geq D_V$. Shamos and Hoey (1975) used this scheme to find the location for a facility which is farthest from all demand points by choosing the Voronoi point with minimum distance D_1 . Drezner et al. (2019b) used the list of Voronoi points to heuristically solve a multiple obnoxious facilities problem.

In Figures 2-4 the infeasible areas are depicted for the problems used in the computational experiments with $n = 100$ demand points and $D = 0.95$, $n = 500$ and $D = 0.42$, and $n = 1000$ with $D = 0.3$. The Voronoi points are marked by black dots. One may have the impression that many Voronoi points are inside the gray infeasible regions. However, they are located in very small feasible regions so that the white area is smaller than the black dot. It will be very difficult for conventional approaches to identify such small feasible areas without identifying the Voronoi points.

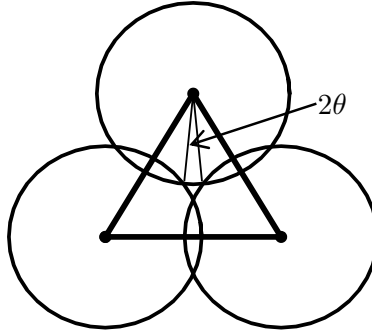


Figure 5: The triangle example

To illustrate this phenomenon consider an equilateral triangle, whose vertices are demand points, depicted in Figure 5 for which the distance to the Voronoi point D_i is $1.05D$. The radii of the circles

(infeasible areas) are D . The feasible area is at the center of the triangle outside the circles. The bottom side of the long narrow triangle is $2D \sin \theta$. The distance to the center of the tiny triangle (the Voronoi point) is at distance D_i from the top vertex. Therefore, $D(1 - \cos \theta) + D_i - D = \frac{1}{\sqrt{3}}D \sin \theta$ leading to the relationship $\frac{1}{\sqrt{3}} \sin \theta + \cos \theta = \frac{D_i}{D}$. Multiplying by $\frac{\sqrt{3}}{2}$ and solving for θ :

$$\frac{1}{2} \sin \theta + \frac{\sqrt{3}}{2} \cos \theta = \frac{\sqrt{3}D_i}{2D} \rightarrow \sin\left(\frac{\pi}{3} + \theta\right) = \frac{\sqrt{3}D_i}{2D} \rightarrow \theta = \arcsin\left\{\frac{\sqrt{3}D_i}{2D}\right\} - \frac{\pi}{3}.$$

Note that if $D_i > \frac{2}{\sqrt{3}}D$ the circles do not intersect.

The area of the small triangle is $\sqrt{3}D^2 \sin^2 \theta$. The area of the part of the circle which is inside the triangle (non-feasible) is $D^2\theta - D^2 \sin \theta \cos \theta$. The area A of the feasible region is therefore

$$\begin{aligned} A &= \sqrt{3}D^2 \sin^2 \theta - 3[D^2\theta - D^2 \sin \theta \cos \theta] = D^2 \left\{ \sqrt{3} \sin^2 \theta - 3[\theta - \sin \theta \cos \theta] \right\} \\ &= 2\sqrt{3}D^2 \sin \theta \left[\frac{1}{2} \sin \theta + \frac{\sqrt{3}}{2} \cos \theta \right] - 3\theta D^2 = 3D[D_i \sin \theta - D\theta]. \end{aligned} \quad (1)$$

Assuming a small θ , $\theta \approx \sin \theta \approx \sqrt{3} \frac{D_i - D}{D}$ and thus by approximating equation (1):

$$A \approx 3\sqrt{3}(D_i - D)^2. \quad (2)$$

For example, for $D = 1$ $D_i = 1.05$, the exact area is 0.013727 and the approximated area is 0.012990. For $D = 1$ $D_i = 1.01$ the areas are 0.000525 and 0.000520. The exact results were confirmed by simulating randomly generated one billion points.

The largest distance d_{\max} between the Voronoi point and the feasible area is

$$d_{\max} = \frac{D}{\sqrt{3}} \sin \theta \approx D_i - D. \quad (3)$$

For $D = 0.95$ and $n = 100$ there are 10 Voronoi points satisfying $0.95 < D_i < 0.95 \times 1.05 = 0.9975$ (see Table 1). These points are at most at distance 0.05 from the boundary of their feasible area and clearly appear as black points surrounded by a gray area in Figure 2. Recall that the square size is 10 by 10, and such a distance is $\frac{1}{200}$ of the square's side. The side of the square in the figure is about 4 inches and thus this distance is 0.02 inches or 0.5 millimeters.

4 The Proposed Solution Algorithm

We propose to find all the Voronoi points, identify which ones are feasible, find the p feasible Voronoi points that yield the best value of the objective function, and use these points as a starting solution for non-linear solvers.

All the Voronoi points for which $D_i \geq D$ form a region of feasible area (if $D_i = D$ the region is one point). Actually, if $D > D_1$, the whole convex hull of demand points is infeasible. Suppose that the first $m \geq p$ sorted Voronoi points satisfy $D_i \geq D$. We propose to find the p -median solution for facilities located at p of these m Voronoi points and use it as a starting (feasible) solution for non-linear optimization procedures. This is a discrete p -median problem that can be solved by the following Mixed Binary Linear Program (MBLP) or Binary Linear Program (BLP) (Daskin, 1995).

Let d_{ij} is the distance between demand point i and potential location (Voronoi point) j . We minimize the value of the objective function by the best selection of the set P of the p out of the m potential locations. The standard formulation for the discrete p -median problem is:

$$\min_P \left\{ \sum_{i \in N_d} w_i \min_{j \in P} \{d_{ij}\} \right\} \quad (4)$$

Let $x_j \in \{0, 1\}$ be a binary variable. $x_j = 1$ if location j is selected and zero otherwise. For MBLP $0 \leq y_{ij} \leq 1$ are continuous variables for $i \in N_d$, $j = 1, \dots, m$. For BLP $y_{ij} \in \{0, 1\}$. The MBLP/BLP optimization problem is:

$$\min \left\{ \sum_{i \in N_d} \sum_{j=1}^m [w_i d_{ij}] y_{ij} \right\} \quad (5)$$

subject to:

$$\begin{aligned} \sum_{j=1}^m x_j &= p \\ y_{ij} &\leq x_j && \text{for } i \in N_d; j = 1, \dots, m \\ \sum_{j=1}^m y_{ij} &= 1 && \text{for } i \in N_d \\ x_j &\in \{0, 1\} \end{aligned}$$

$$\text{For MBLP:} \quad y_{ij} \geq 0$$

$$\text{For BLP:} \quad y_{ij} \in \{0, 1\}$$

Note that this formulation can be used for any distance measure. In the solution $y_{ij} \in \{0, 1\}$ because for each demand point $y_{ij} = 1$ for the closest facility and all others are zeros. If there is a tie in the minimum distance, y_{ij} can be non-integer but the objective function is the same as the integer solution. Therefore, an equivalent formulation is to require that y_{ij} are binary variables yielding a BLP formulation. The MBLP and BLP formulations were solved by CPLEX (CPLEX, IBM ILOG, 2009). The BLP performed faster and thus was used in the computational experiments.

We concentrate on medium values of D which are the most difficult to solve. We therefore ignore the possibility that a facility will be located outside the convex hull. It may be an issue if m is not much larger than p . It is of course an issue if $m < p$. It is possible to add all feasible intersection points which are outside the convex hull of demand points. However, this may increase the size of the BLP (5) so it will have to be solved heuristically rather than optimally.

5 Computational Experiments

In all the computational experiments it is assumed that $N_d = N_o = N$. The number of demand points is denoted by n . CPLEX (CPLEX, IBM ILOG, 2009) and SNOPT (Gill et al., 2005) were run on an Amazon EC2 instance with 32 CPUs and 70 GB of RAM. The BLP was implemented with the OPL and run on IBM's CPLEX Optimization Studio 12.8 environment. We used the default CPLEX MIP solver settings. The unconstrained p -median problem algorithm was coded in Fortran using double precision arithmetic. The programs were compiled by an Intel 11.1 Fortran Compiler with no parallel processing. They were run on a desktop with the Intel i7-6700 3.4GHz CPU processor and 16GB RAM.

To allow for easy replication in future comparisons, we tested randomly generated instances by the method proposed in Drezner et al. (2019a,b). A sequence of integer numbers in the open range $(0, 100,000)$ is generated. A starting seed r_1 , which is the first number in the sequence, is selected. The sequence is generated by the following rule for $k \geq 1$:

- Set $\theta = 12219r_k$.
- Set $r_{k+1} = \theta - \lfloor \frac{\theta}{100000} \rfloor \times 100000$, i.e., r_{k+1} is the remainder of dividing θ by 100000.

For the x coordinates we used $r_1 = 97$ and for the y -coordinates we used $r_1 = 367$. To define the coordinates in a 10 by 10 square, r_k is divided by 10000.

The 50 Voronoi points (out of the $V = 202$ Voronoi points) with the largest values of D_i for the $n = 100$ problem are depicted in Table 1. These are all the Voronoi points whose $D_i \geq 0.95$ miles (in a 10 by 10 square mile). Recall that all Voronoi points for which $D_i \geq D$ are feasible.

For the p -median problem we use all $w_i = 1$. 1000 points are generated and the first n points selected. Three value of n were tested, $n = 100, 500, 1000$ with corresponding values of $D = 0.95, 0.42, 0.3$. These values of D yielded 50, 245, and 473 feasible Voronoi points, respectively. See Figures 2-4.

We first solved the unconstrained p -median for $p = 2, 3, 4, 5, 10, 15, 20$, and $n = 100, 500, 1000$ demand points, by the best available heuristic solution method (Drezner and Drezner, 2020). Each instance was solved 10 times from randomly generated starting solutions and the best solution was found in all 10 replications for every instance. Then we found by solving BLP (5) the optimal obnoxious p median solutions when facilities are restricted to the set of feasible Voronoi points. These solutions where used as starting solutions for applying SNOPT (Gill et al., 2005) once. The SNOPT results using the BLP results as starting solutions serve as bench mark values for the obnoxious p -median solutions.

We then applied SNOPT from 1000 randomly generated starting solutions for each instance. This process took about 1000 times longer and yielded very poor results. These results of random starting solutions (feasible or not) are not reported. We therefore randomly generated 100,000 random points and selected a subset of these getting a set of feasible points for each n . We then solved the obnoxious p -median problem by SNOPT using randomly selected p points from the subset of feasible points as starting solutions. This approach produced significantly better results than those obtained by randomly generating 1000 starting solutions, whether feasible or not. However, run times are still 1000 longer than starting from Voronoi points.

The results of these experiments are depicted in Table 2. Using the BLP (5) results as starting solutions performed best both in terms of run times and quality of results. Run times (not reported) are about 1000 times shorter. The random results matched the BLP starting solution results in

Table 2: Objective Function Results

p	(1)	(2)	(3)	(4)	(5)
$n = 100$					
2	288.99	293.66	292.62	292.62	0.00%
3	228.67	242.10	241.15	242.20	0.44%
4	192.25	209.54	207.52	210.63	1.50%
5	164.60	188.00	185.80	191.06	2.83%
10	100.76	142.60	139.40	148.54	6.56%
15	74.47	131.57	126.23	133.79	5.99%
20	59.48	127.48	119.48	133.69	11.89%
$n = 500$					
2	1476.06	1501.01	1497.92	1497.96	0.00%
3	1154.12	1175.26	1169.50	1181.80	1.05%
4	950.36	965.45	964.11	974.19	1.05%
5	856.12	879.95	874.82	908.34	3.83%
10	575.67	619.30	614.91	667.67	8.58%
15	449.89	515.68	508.18	574.97	13.14%
20	382.69	452.57	445.04	510.57	14.72%
$n = 1000$					
2	2912.11	2945.71	2943.87	2948.43	0.15%
3	2304.30	2324.58	2323.52	2367.86	1.91%
4	1920.37	1922.81	1921.37	1954.25	1.71%
5	1731.63	1752.09	1750.51	1798.90	2.76%
10	1177.97	1219.96	1215.08	1367.36	12.53%
15	942.47	993.98	988.84	1110.75	12.33%
20	798.55	868.66	863.50	996.90	15.45%

- (1) For reference: unconstrained solution.
(2) For reference: best value at Voronoi points.
(3) SNOPT result run once from (2) solution.
(4) Best of 1000 SNOPT runs (random feasible points).
(5) % of (4) solution above (3) solution.

only one instance out of 21 instances and are as much as 15% higher.

The reason for the under-performance of randomly selecting feasible points is that there are many very small feasible areas. The black dots in Figures 2-4 represent Voronoi points which are all feasible but many look like they are located in an infeasible gray area. When a Voronoi point distance to the closest demand point is D_i , see Figure 5, the feasible area by equation (2) is approximately $5(D_i - D)^2$. For $D = 0.95$ and $D_i = 0.96$ the area is about 5×10^{-4} which is about 1/200,000 of the area of the 10 by 10 square. There are three Voronoi points for which $D_i < 0.96$,

see Table 1. The feasible area has an area of about 5. Therefore, the probability that the generated feasible point is in that small area is about 10^{-4} . Even when 1,000 random feasible points are generated, the chance that even one point is in such a feasible area is very low (9.5%). Therefore, if a good solution has some facilities located in such small areas, it is likely to be missed even when 1000 random feasible starting solutions are used. Even if a particular small area is selected, it is unlikely that the additional required areas for locating other facilities will all be selected as well. When the Voronoi points are used, there is a candidate location in every feasible area and the BLP selects the best set of candidate locations. Note also that if the good solution has a point in a small area, the final location of this facility is very close to the Voronoi point, equation (3), and thus the value of the objective function changes very little and the “correct” feasible regions are likely to be selected by the BLP.

6 The Efficient Frontier

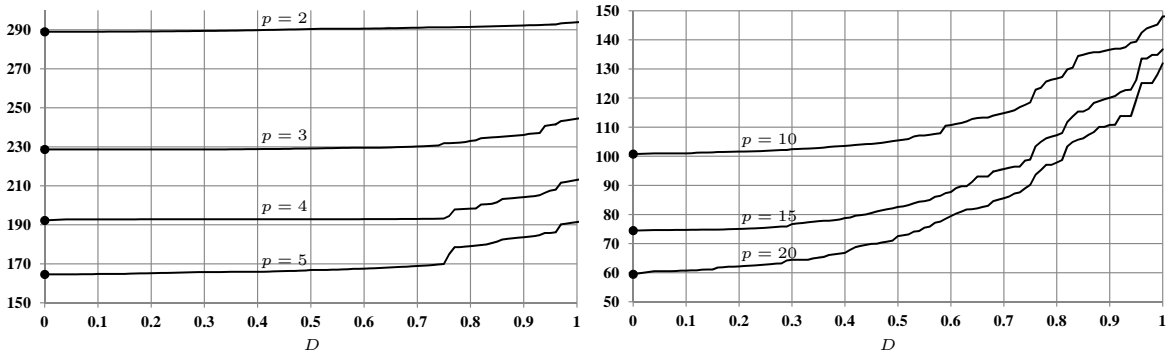


Figure 6: The Efficient Frontiers for $n = 100$

An interesting useful tool to support our model is the efficient frontier. For each D we find the best solution and the efficient frontier will give the planner a trade-off between the minimum distance D and the total cost. They may choose the best strategy by their own judgment. We constructed the efficient frontiers by applying SNOPT on the best Voronoi points. The efficient frontiers for $n = 100, 500, 1000$ are depicted in Figures 6-8. As the number of facilities p increases,

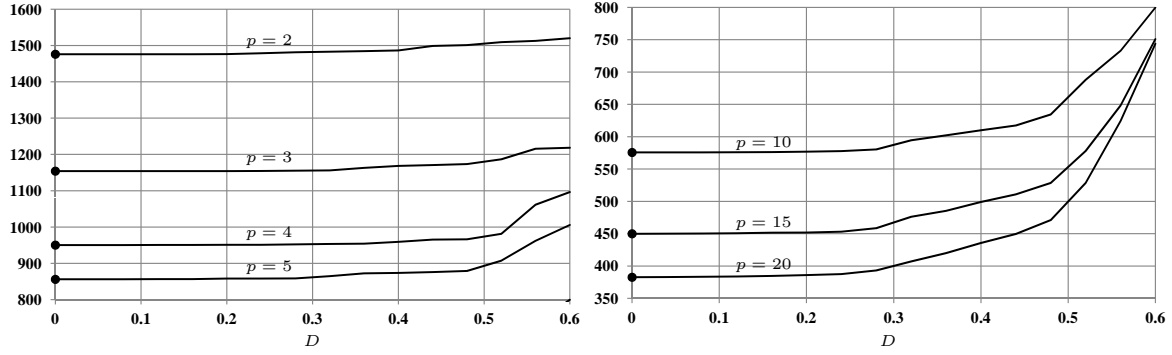


Figure 7: The Efficient Frontiers for $n = 500$

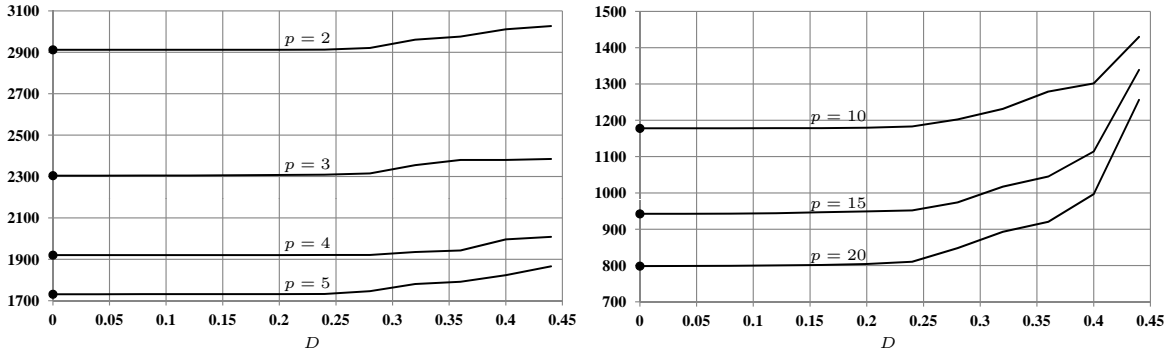


Figure 8: The Efficient Frontiers for $n = 1000$

the deterioration of the value of the objective function is faster when D increases.

For example, in Figure 6 the efficient frontiers for $p = 2, 3, 4, 5, 10, 15, 20$, $n = 100$ are depicted. Suppose that the plan is to build $p = 15$ facilities. When no minimum distance constraints are imposed ($D = 0$, the black circle in the figure), the objective function is 74.47 (see Table 2). When a minimum distance of $D = 0.2$ is required, the objective function increases a bit to 75.04 which can be easily justified. When the planner wishes not to exceed a cost of 80 (see Figure 6), a minimum distance $D = 0.43$ is possible yielding an objective of 79.81. $D = 0.44$ has an objective of 80.03. If the planner is forced not to have facilities closer than $D = 1$ mile from the demand points, the objective function is almost doubled to 136.74, and for $D = 1.1$ it increases to 173.46. The planner has to apply his best judgment and select the best trade-off option.

7 Conclusions

In this paper we proposed the obnoxious facilities p -median problem. A minimum given distance D between facilities and a partial set of demand points is required. The objective is to find p locations for facilities that minimize the weighted sum of distances between demand points and their closest facility subject to the minimum distance requirement. The resulting problem is extremely non-convex and traditional non-linear solvers applied in a multi-start approach do not perform well. An efficient solution method based on Voronoi diagrams is proposed and tested. It significantly outperformed standard non-linear solvers both in run times and quality of the solutions.

We also constructed the efficient frontiers of the test problems to assist planners in making location decisions. As expected, when the minimum required distance between facilities and demand points increases, the objective function deteriorates. The planner can use the efficient frontier in order to select the best trade-off solution.

7.1 Suggestions for Future Research

The obnoxious p -median problem can be formulated for other distance measures such as Manhattan (ℓ_1) distances, general ℓ_p distances or location on the sphere. The methodology developed in this paper can be applied to such problems as long as the Voronoi points for such metrics can be obtained.

In a network environment we can replace the Voronoi points by the centers of links connecting demand points negatively affected by the facility that are at least $2D$ long. If such a link is less than $2D$ long, the whole link is infeasible.

Locating obnoxious facilities minimizing other objectives can also apply the Voronoi points approach. For example, the obnoxious p -center problem is defined in a similar fashion. In the standard p -center problem (Calik et al., 2015; Chen and Chen, 2009; Kariv and Hakimi, 1979a), rather than minimizing the sum of the weighted distances to the closest facility, the objective is minimizing the maximum weighted distance to the closest facility. The BLP formulation is changed to minimizing L and adding constraints $w_i d_{ij} y_{ij} \leq L$. The MBLP formulation cannot be used because we must have $y_{ij} \in \{0, 1\}$.

The conditional version of the problem (Berman and Simchi-Levi, 1990; Minieka, 1980; Ogryczak and Zawadzki, 2002) can be useful in many circumstances. This means that several facilities already exist in the area and p additional facilities need to be located. Each demand point receives its services from the closest facility which may already exist or is a new one. The objective is to minimize total cost subject to distance constraints. The BLP formulation is modified so that the existing facilities are assigned $x_j = 1$ and are no longer variables, and the new facilities are restricted to the Voronoi points. An interesting variant is that some of the existing facilities violate the distance constraints and should be considered for removal.

References

- Aneja, Y. and Parlar, M. (1994). Algorithms for Weber facility location in the presence of forbidden regions and/or barriers to travel. *Transportation Science*, 28:70–76.
- Aurenhammer, F., Klein, R., and Lee, D.-T. (2013). *Voronoi Diagrams and Delaunay Triangulations*. World Scientific, New Jersey.
- Batta, R. and Chiu, S. (1988). Optimal obnoxious paths on a network: Transportation of hazardous materials. *Operations Research*, 36:84–92.
- Batta, R., Ghose, A., and Palekar, U. (1989). Locating facilities on the Manhattan metric with arbitrarily shaped barriers and convex forbidden regions. *Transportation Science*, 23:26–36.
- Berman, O., Drezner, Z., and Krass, D. (2011). Big segment small segment global optimization algorithm on networks. *Networks*, 58:1–11.
- Berman, O. and Simchi-Levi, D. (1990). The conditional location problem on networks. *Transportation Science*, 24:77–78.
- Brimberg, J., Hansen, P., Mladenović, N., and Taillard, E. (2000). Improvements and comparison of heuristics for solving the uncapacitated multisource Weber problem. *Operations Research*, 48:444–460.
- Butt, S. and Cavalier, T. (1996). An efficient algorithm for facility location in the presence of forbidden regions. *European Journal of Operational Research*, 90:56–70.
- Calik, H., Labbé, M., and Yaman, H. (2015). p -center problems. In *Location Science*, pages 79–92. Springer.
- Chen, D. and Chen, R. (2009). New relaxation-based algorithms for the optimal solution of the continuous and discrete p -center problems. *Computers & Operations Research*, 36:1646–1655.
- Church, R. L. and Garfinkel, R. S. (1978). Locating an obnoxious facility on a network. *Transportation Science*, 12:107–118.

- Church, R. L. and Meadows, B. (1979). Location modelling using maximum service distance criteria. *Geographical Analysis*, 11:358–373.
- Colmenar, J. M., Greistorfer, P., Martí, R., and Duarte, A. (2016). Advanced greedy randomized adaptive search procedure for the obnoxious p -median problem. *European Journal of Operational Research*, 252:432–442.
- CPLEX, IBM ILOG (2009). V12. 1: User’s Manual for CPLEX. *International Business Machines Corporation*, 46(53):157.
- Daskin, M. S. (1995). *Network and Discrete Location: Models, Algorithms, and Applications*. John Wiley & Sons, New York.
- Daskin, M. S. and Maass, K. L. (2015). The p -median problem. In Laporte, G., Nickel, S., and da Gama, F. S., editors, *Location science*, pages 21–45. Springer.
- Drezner, T., Drezner, Z., and Kalczynski, P. (2019a). The planar multifacility collection depots location problem. *Computers and Operations Research*, 102:121–129.
- Drezner, T., Drezner, Z., and Schöbel, A. (2018). The Weber obnoxious facility location model: A Big Arc Small Arc approach. *Computers and Operations Research*, 98:240–250.
- Drezner, T., Drezner, Z., and Scott, C. H. (2009). Location of a facility minimizing nuisance to or from a planar network. *Computers & Operations Research*, 36:135–148.
- Drezner, Z., Brimberg, J., Salhi, S., and Mladenović, N. (2016). New local searches for solving the multi-source Weber problem. *Annals of Operations Research*, 246:181–203.
- Drezner, Z. and Drezner, T. D. (2020). Biologically inspired parent selection in genetic algorithms. *Annals of Operations Research*, 287:161–183.
- Drezner, Z., Kalczynski, P., and Salhi, S. (2019b). The multiple obnoxious facilities location problem on the plane: A Voronoi based heuristic. *OMEGA: The International Journal of Management Science*, 87:105–116.
- Drezner, Z., Klamroth, K., Schöbel, A., and Wesolowsky, G. O. (2002). The Weber problem. In Drezner, Z. and Hamacher, H. W., editors, *Facility Location: Applications and Theory*, pages 1–36. Springer, Berlin.
- Drezner, Z. and Salhi, S. (2017). Incorporating neighborhood reduction for the solution of the planar p -median problem. *Annals of Operations Research*, 258:639–654.
- Drezner, Z. and Suzuki, A. (2004). The big triangle small triangle method for the solution of non-convex facility location problems. *Operations Research*, 52:128–135.
- Drezner, Z. and Wesolowsky, G. O. (1983a). Location of an obnoxious facility with rectangular distances. *Journal of Regional Science*, 23:241–248.
- Drezner, Z. and Wesolowsky, G. O. (1983b). Minimax and maximin facility location problems on a sphere. *Naval Research Logistics Quarterly*, 30:305–312.

- Drezner, Z. and Wesolowsky, G. O. (1991). The Weber problem on the plane with some negative weights. *INFOR*, 29:87–99.
- Drezner, Z. and Wesolowsky, G. O. (1996). Obnoxious facility location in the interior of a planar network. *Journal of Regional Science*, 35:675–688.
- Erkut, E. and Neuman, S. (1989). Analytical models for locating undesirable facilities. *European Journal of Operational Research*, 40:275–291.
- Gill, P. E., Murray, W., and Saunders, M. A. (2005). SNOPT: An SQP algorithm for large-scale constrained optimization. *SIAM Review*, 47:99–131.
- Goldman, A. J. and Dearing, P. M. (1975a). Concepts of optimal location for partially noxious facilities. *Bulletin of the Operational Research Society of America*, 23:B85.
- Goldman, A. J. and Dearing, P. M. (1975b). Concepts of optimal location for partially noxious facilities. *ORSA/TIMS National Meeting, Chicago*.
- Hamacher, H. W. and Schöbel, A. (1997). A note on center problems with forbidden polyhedra. *Operations research letters*, 20:165–169.
- Hansen, P., Jaumard, B., and Krau, S. (1995). An algorithm for weber’s problem on the sphere. *Location Science*, 3:217–237.
- Hansen, P., Peeters, D., and Thisse, J.-F. (1981). On the location of an obnoxious facility. *Sistemi Urbani*, 3:299–317.
- Kariv, O. and Hakimi, S. L. (1979a). An algorithmic approach to network location problems. I: The p -centers. *SIAM Journal on Applied Mathematics*, 37:513–538.
- Kariv, O. and Hakimi, S. L. (1979b). An algorithmic approach to network location problems. II: The p -medians. *SIAM Journal on Applied Mathematics*, 37:539–560.
- Katz, I. and Cooper, L. (1981). Facility location in the presence of forbidden regions i: Formulation and the case of Euclidean distance with one forbidden circle. *European Journal of Operational Research*, 6:166–173.
- Kuenne, R. E. and Soland, R. M. (1972). Exact and approximate solutions to the multisource Weber problem. *Mathematical Programming*, 3:193–209.
- Lee, D. T. and Schachter, B. J. (1980). Two algorithms for constructing a Delaunay triangulation. *International Journal of Parallel Programming*, 9:219–242.
- Love, R. F., Morris, J. G., and Wesolowsky, G. O. (1988). *Facilities Location: Models & Methods*. North Holland, New York, NY.
- Maranas, C. D. and Floudas, C. A. (1993). A global optimization method for Weber’s problem with attraction and repulsion. In Hager, W. W., Hearn, D. W., and Pardalos, P. M., editors, *Large Scale Optimization: State of the Art*, pages 259–293. Kluwer, Dordrecht.
- Minieka, E. (1980). Conditional centers and medians on a graph. *Networks*, 10:265–272.

- Ogryczak, W. and Zawadzki, M. (2002). Conditional median: a parametric solution concept for location problems. *Annals of Operations Research*, 110:167–181.
- Ohya, T., Iri, M., and Murota, K. (1984). Improvements of the incremental method of the Voronoi diagram with computational comparison of various algorithms. *Journal of the Operations Research Society of Japan*, 27:306–337.
- Okabe, A., Boots, B., Sugihara, K., and Chiu, S. N. (2000). *Spatial Tessellations: Concepts and Applications of Voronoi Diagrams*. Wiley Series in Probability and Statistics. John Wiley.
- Schöbel, A. and Scholz, D. (2010). The big cube small cube solution method for multidimensional facility location problems. *Computers & Operations Research*, 37:115–122.
- Shamos, M. and Hoey, D. (1975). Closest-point problems. *Proceedings 16th Annual Symposium on the Foundations of Computer Science*, pages 151–162.
- Sugihara, K. and Iri, M. (1992). Construction of the voronoi diagram for “one million” generators in single-precision arithmetic. *Proceedings of the IEEE*, 80:1471–1484.
- Suzuki, A. (2019). Big triangle small triangle method for the weber problem on the sphere. In Eiselt, H. A. and Marianov, V., editors, *Contributions to Location Analysis - In Honor of Zvi Drezner’s 75th Birthday*, pages 109–123. Springer.
- Suzuki, A. and Okabe, A. (1995). Using Voronoi diagrams. In Drezner, Z., editor, *Facility Location: A Survey of Applications and Methods*, pages 103–118. Springer, New York.
- Tellier, L. N. and Polanski, B. (1989). The 1-median problem: Frequency and different solution types and extension to repulsive forces and dynamic processes. *Journal of Regional Science*, 29:387–405.
- Voronoi, G. (1908). Nouvelles applications des paramètres continus à la théorie des formes quadratiques. deuxième mémoire. recherches sur les paralléloèdres primitifs. *Journal für die reine und angewandte Mathematik*, 134:198–287.
- Weber, A. (1909). *Über den Standort der Industrien, 1. Teil: Reine Theorie des Standortes*. English Translation: *on the Location of Industries*. University of Chicago Press, Chicago, IL. Translation published in 1929.
- Welch, S. and Salhi, S. (1997). The p obnoxious facility network location problem with facility interaction. *European Journal of Operational Research*, 102:302–319.
- Welch, S. B., Salhi, S., and Drezner, Z. (2006). The multifacility maximin planar location problem with facility interaction. *IMA Journal of Management Mathematics*, 17:397–412.
- Wesolowsky, G. O. (1993). The Weber problem: History and perspectives. *Location Science*, 1:5–23.
- Wolfram, S. (1999). *The MATHEMATICA® book, version 4*. Cambridge University Press.