Embedding Assignment-Routing Constraints through Multi-Dimensional Network Construction for Solving the Multi-Vehicle Routing Problem with Pickup and Delivery with Time Windows

Monirehalsadat Mahmoudi

School of Sustainable Engineering and the Built Environment, Arizona State University, Tempe, Arizona

85281, mmahmoudi@asu.edu

Junhua Chen

School of Traffic and Transportation, Beijing Jiaotong University, Beijing, P. R. China 100044,

cjh@bjtu.edu.cn

Xuesong Zhou

School of Sustainable Engineering and the Built Environment, Arizona State University, Tempe, Arizona 85281, <u>xzhou74@asu.edu</u>

Abstract

The multi-Vehicle Routing Problem with Pickup and Delivery with Time Windows (m-VRPPDTW) is a challenging version of the Vehicle Routing Problem (VRP). In this paper, by embedding many complex assignment-routing constraints through constructing a multi-dimensional network, we intend to reach optimality for local clusters derived from a reasonably large set of passengers on real world transportation networks. More specifically, we introduce a multi-vehicle state-space-time network representation in which only the non-dominated assignment-based hyper paths are examined. In addition, by the aid of passengers' cumulative service patterns defined in this paper, our solution approach is able to take control of symmetry issue, a common issue in the combinatorial problems. At the end, extensive computational results over the instances proposed by Ropke and Cordeau (2009) and a randomly generated data sets from the Phoenix subarea (City of Tempe) show the computational efficiency and solution optimality of our developed algorithm.

Keywords: multi-vehicle routing problem with pickup and delivery with time windows, forward dynamic programming, state-space-time network, clustering algorithm.

1. Introduction

The vehicle routing problem with pickup and delivery with time windows (VRPPDTW) is a combinatorial optimization problem that searches for an optimal set of routes for a fleet of vehicles to serve a set of transportation requests. Each request is a combination of pickup at the origin and drop-off at the destination within particular time windows.

Several applications of the VRPPDTW can be found in the field of road, sea, and air cargo routing and scheduling. For instance, Bell et al. (1983), Savelsbergh and Sol (1998), Yang, Jaillet, and Mahmassani (2004), and Nowak, Ergun, and White (2008) studied the application of VRPPDTW in road transportation; Psaraftis et al. (1985), Fisher and Rosenwein (1989), and Christiansen (1999) examined the application of this problem in the maritime transportation; and Solanki and Southworth (1991), Solomon et al. (1992), Rappoport et al. (1992), and Rappoport et al. (1994) focused on the application of VRPPDTW in air transportation. Further applications of the VRPPDTW focus on transportation of the elderly or handicapped (Jaw et al. 1986; Ioachim et al. 1995; and Toth and Vigo, 1997); school bus routing and scheduling (Swersey and Ballard, 1983 and Bramel and Simchi-Levi, 1995); robot motion planning (Chalasani and Motwani, 1999 and Coltin, 2014); and dynamic ride-sharing (Berbeglia, Cordeau, and Laporte 2010 and Agatz et al. 2012).

Several algorithms have been suggested for solving the multi-vehicle routing problem with pickup and delivery with time windows (m-VRPPDTW). For instance, Dumas, Desrosiers, and Soumis (1991) used a set-partitioning model to minimize the total travel cost considering tight vehicle capacity constraints, as well as, time windows and precedence constraints. They proposed a column generation (CG) scheme with a constrained shortest path as a sub-problem to construct admissible routes. Savelsbergh and Sol (1998) developed a branch-and-price algorithm to minimize the total number of vehicles needed to serve all transportation requests as the primary objective, and minimize the total distance traveled as the secondary

objective. In addition, Lu and Dessouky (2004), Cordeau (2006), and Ropke, Cordeau, and Laporte (2007) proposed branch-and-cut algorithms to minimize the total routing cost. Ropke and Cordeau (2009) also presented a branch-and-cut-and-price algorithm in which the lower bounds are controlled by a CG scheme and strengthened by introducing several valid inequalities to the problem. Baldacci, Bartolini, and Mingozzi (2011) proposed a new exact algorithm based on a set-partitioning formulation improved by additional cuts to minimize the total routing cost. In a recent clustering algorithm proposed by Häme and Hakula (2015), the multi-vehicle routing solution is obtained by calling a recursive single-vehicle algorithm, based on the passenger-to-vehicle assignment from the first clustering stage.

A number of studies have focused on solving the VRPPDTW by the dynamic programming (DP) approach. For instance, the classical work by Psaraftis (1980) presented an exact backward DP solution algorithm for the single-VRPPDTW to minimize a weighted combination of the total service and waiting time for customers with $O(n^2 3^n)$ complexity. Psaraftis (1980) proposed a passengers' service state representation that was adapted from the path representation for the Traveling Salesman Problem (TSP) proposed by Bellman (1962) and Held and Karp (1962). Psaraftis (1983) further modified the algorithm to a forward DP approach with the same space complexity. Desrosiers, Dumas, and Soumis (1986) proposed a forward DP algorithm for the single-VRPPDTW to minimize the total distance traveled to serve all customers. Recently, by the aid of Lagrangian relaxation solution framework, Mahmoudi and Zhou (2016) have proposed a forward DP solution-based algorithm to minimize the total routing costs of the single vehicle sub-problems on a three-dimensional state-space-time network. Their time-dependent singlevehicle state is jointly defined by the customers' carrying state, the current node being visited, and the time to embed time windows and vehicles capacity constraints in a well-structured high-dimensional network. Furthermore, their special three-dimensional network representation for the m-VRPPDTW reduces the space complexity of the DP solution algorithm from the exponential order 3^n to the polynomial order $\sum_{k=0}^{Cap_{v_u}} C_k^n$, in which Cap_{v_u} is single vehicle *u*'s capacity.

Although several algorithms have been proposed to solve VRPPDTW, this problem even for single vehicle cases is still classified as one of the toughest problems of combinatorial optimization (Azi, Gendreau, and Potvin 2007; Hernández-Pérez and Salazar-González 2009; and Häme 2011). Generally, in the most commonly used exact approaches for solving the m-VRPPDTW, column generation and branch-and-cut, generating additional columns and cuts for real world transportation networks are still computationally-challenging tasks. Moreover, dealing with several constraints especially non-linear constraints related to the validity of the time and load variables in the classical m-VRPPDTW model, prompted us to look at this challenging problem from a different angle.

In this research, we intend to prebuild the m-VRPPDTW constraints, i.e. passenger's preferred departure/arrival time windows and vehicles' capacity constraints, on a three-dimensional state-space-time network in which time and load are explicitly added as new dimensions to the physical transportation network. We will further show that our time-expanded network structure in comparison to the classical network representation performs better in terms of handling passengers' desired pickup and drop-off time windows. We will also show that our multi-dimensional network structure not only can handle large-scale transportation networks with links whose routing cost (travel time) may vary over the time of day (depend on the real-time traffic conditions), but also can perform on the networks in which routing cost of the links is load dependent (e.g. HOV or HOT lanes).

Since our proposed multi-vehicle passengers' cumulative service state-space-time network representation is only able to solve the m-VRPPDTW to optimality for a limited number of passengers due to the exponential order of passengers' cumulative service state (i.e. 3^n), in order to handle a real world transportation network with a large set of customers, we must split the large-sized primary m-VRPPDTW into a number of small-sized sub-problems in which passengers with the most compatibility are clustered together. Note that in order to find well-matched customers, we utilize the three-dimensional space (XY plane)-time network representation and apply a rational rule to explore potential matchings. To define passengers' cumulative service patterns within each cluster, we utilize the path representation schema for the Traveling Salesman Problem (TSP) proposed by Bellman (1962) and Held and Karp (1962). We further

develop a forward DP solution-based approach across multiple vehicles to reach the optimality within the cluster.

As a final point, by introducing passengers' cumulative service patterns in the m-VRPPDTW, we are able to tackle the symmetry issue which is a common issue in the combinatorial problems. For instance, suppose vehicles u and u' are identical in terms of starting and ending depots, work shift, and capacity. Despite the fact that from the practical point of view, it does not matter if passenger j is served by vehicle u or u', the computational procedure may spend plenty of time exploring regions which are symmetric to the parts that have already been examined. One of the common and effective methods of handling symmetries is to introduce symmetry breaking constraints to the main problem to impose the system, not to search within symmetric solutions (Walsh 2012 and Raviv, Tzur, and Forma 2013). In this paper, by the aid of our passengers' cumulative service patterns, we are able to impose the symmetry breaking constraints implicitly to assignment-routing paths in a well-structured state-space-time network.

The rest of the paper is organized into the following sections. Section 2 contains a precise mathematical description of the m-VRPPDTW in the state-space-time network. In Section 3, we describe our suggested clustering procedure. Section 4 presents our new multi-commodity network flow programming model for the m-VRPPDTW. Section 5 describes our proposed forward DP solution algorithm followed by a comprehensive discussion about the space and time complexity of the algorithm. Section 6 discusses how to improve the vehicles' performance and assignment of vehicles to passengers. Section 7 provides computational results over the instances proposed by Ropke and Cordeau (2009) and the real world data sets from the Phoenix subarea (City of Tempe) to demonstrate the solution optimality of our developed algorithm coded by C++. We conclude the paper in section 8 with discussions on possible extensions.

2. Problem Statement Based on Service State-Space-Time Network Representation

The main thrust of this paper is how to construct a network so the assignment and routing problems can be seamlessly integrated. Let *n* denote the number of passengers requested for service. We define the m-VRPPDTW on a transportation network, denoted by directed graph G(N, A), where *N* is the set of nodes

(e.g. intersections or freeway merge points) and A is the set of directed links with different types (e.g. freeway segments, arterial streets, or ramps). Each directed link has time-dependent travel time. In this paper, we assume that all vehicles start and end their route at the same location. In addition, in order to distinguish the transportation nodes from passengers' origin and destination and the vehicles' origin and destination depot, dummy nodes corresponding to the passengers' pickup and drop-off locations and the starting and ending depots are added to the transportation network (Mahmoudi and Zhou, 2016). Figure 1(a) presents an illustrative three-node transportation network with bi-directional links in which the number written on each link denotes the travel time in terms of minutes. Figure 1(b) shows the same transportation network for dummy nodes corresponding to two passengers' pickup and drop-off locations, $o_{p_1}, o_{p_2}, d_{p_1}$, d_{p_2} , and origin and destination depots, o_v and d_v for two vehicles are added. Moreover, passenger j has a preferred time window for departure from his origin, $[a_{p_i}, b_{p_i}]$, and a desired time window for arrival at his destination, $[a'_{p_j}, b'_{p_j}]$, where $a_{p_j}, b_{p_j}, a'_{p_j}$, and b'_{p_j} are passenger p_j 's earliest preferred departure time from his origin, latest preferred departure time from his origin, earliest preferred arrival time at his destination, and latest preferred arrival time at his destination, respectively. Furthermore, vehicle u must start its route from node o_v at time $t = e_{v_u}$ and ends its route at node d_v at time $t = l_{v_u}$, where e_{v_u} and l_{v_u} are vehicle u's earliest departure time from the origin depot and the latest arrival time to the destination depot, respectively. For notional simplicity, we denote $e_{v_u} = 0$ and $l_{v_u} = T$. Note that if a vehicle arrives at an activity location (a passenger' pickup/drop-off location) early, it should wait until the passenger's pickup/drop-off time window starts, while arriving late to these nodes is not permitted. In addition, if a vehicle arrives at its ending depot earlier than l_{ν_n} , it should wait until its planning horizon ends, and arriving later than l_{v_u} is not allowed. In the m-VRPPDTW, vehicle u, considering its capacity Cap_{v_u} and the total routing cost, may serve as many passengers as possible provided that all passengers are served in their preferred time windows. Interested readers are referred to Mahmoudi and Zhou (2016) on details about how to add dummy nodes and time window constraints to a physical transportation network.

In the classical study by Psaraftis (1980), he presented an exact backward DP solution algorithm for the single-VRPPDTW to minimize a weighted combination of the total service and waiting time for customers. Psaraftis (1983) further developed a forward recursion scheme in his DP solution algorithm to deal with customers' time windows. However, his approach is not easy to be used for the m-VRPPDTW. In his paper, the state representation, $(L, k_1, k_2, ..., k_j, ..., k_n)$, consists of L, the location currently being visited, and $k_1, k_2, ..., k_j, ..., k_n$, where k_j is the service status of passenger j. In this representation, L = 0, L = j, and L = j + n denote starting depot, passenger j 's origin, and passenger j 's destination, respectively. The service status of passenger j is chosen from the set {1,2,3}, where 3 means passenger j is still waiting to be picked up, 2 means passenger j has been picked up, but the service has not been completed, and 1 means passenger j has been successfully delivered. The passengers' cumulative service state representation (in terms of $k_1, k_2, ..., k_n$) requires a space complexity of $O(3^n)$.

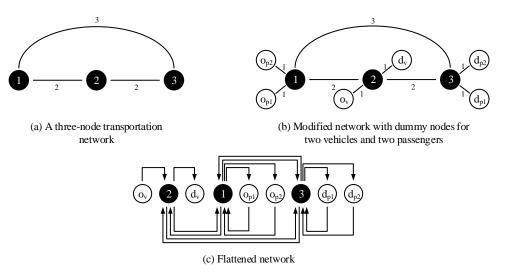


Figure 1(a) A three-node transportation network; (b) The transportation network with the corresponding dummy nodes; (c) The flattened network.

2.1. Task Assignment Path

In our study, we adapt the Bellman-Held-Karp path representation scheme to define the passengers' service patterns, which consists of two terms: the control/decision term i (the node currently being visited) and the cumulative service (only visit) state term $k_1, k_2, ..., k_i, ..., k_n$. More specifically, we extend the control term i to i and t (the node currently being visited at time t), and the cumulative service (visit) state term to the

cumulative service state (pickup and drop-off) in order to handle vehicle capacity constraints, as well as, time windows and precedence constraints. As a result, the complete state representation (i, t, s) consists of control/decision term (i, t), the node currently being visited (node *i*) at time *t*, and the passengers' cumulative service state $s = [k_{p_1}, k_{p_2}, ..., k_{p_j}, ..., k_{p_n}]$ in which the status of passenger *j*, k_{p_j} , is chosen from the set {0,1,2}. In this set, 0 means passenger *j* is still waiting to be picked up, 1 means passenger *j* has been picked up but service has not been completed, and 2 means passenger *j* has been successfully delivered. It should be noted that our schema is different from the set of {1,2,3} used by Psaraftis (1980), as 0 in our case can better denote the unserved status of a passenger across different vehicle layers. Moreover, each passenger must be served exactly once. Figure 2 illustrates all possible task assignment paths for the two-vehicle two-passenger example.

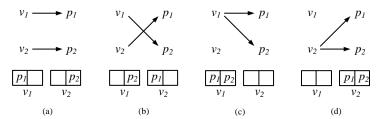
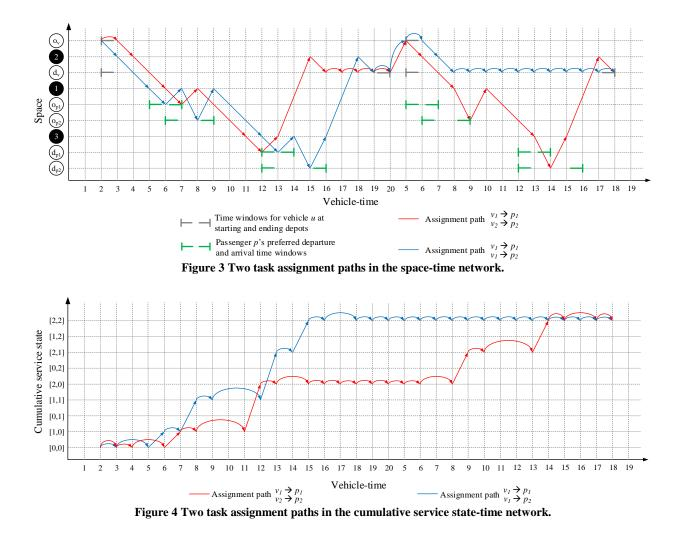


Figure 2(a) vehicle v_1 is assigned to passenger p_1 and vehicle v_2 to passenger p_2 ; (b) vehicle v_1 is assigned to passenger p_2 and vehicle v_2 to passenger p_1 ; (c) vehicle v_1 is assigned to both passengers p_1 and p_2 ; (d) vehicle v_2 is assigned to both passengers p_1 and p_2 .

2.2. Three-Dimensional Service State-Space-Time Network Construction

To construct the three-dimensional service state-space-time network, we initially build the two-dimensional space-time network illustrated in Figure 3 and service state-time network shown by Figure 4. To avoid more complexity in these networks, only those arcs constituting the shortest paths from the origin depot to the destination depot are demonstrated. In Figures 3 and 4, the red path is representative of the task assignment path in which vehicle v_1 is assigned to passenger p_1 and vehicle v_2 to passenger p_2 , while the blue path, is representative of the task assignment path in which vehicle v_1 is assignment path in which vehicle v_1 serves both passengers p_1 and p_2 . In the latter path, the passengers share their ride with each other.



According to the definition of the passengers' cumulative service state, there are a limited number of feasible transitions from state *s* to *s'*, since several transitions from state *s* to *s'* violate the activities precedence constraints (e.g. pickup should be performed before drop-off) and/or vehicles' capacity constraints. Figure 5 illustrates a number of feasible and infeasible state transitions. State transitions illustrated in Figure 5(a), 5(b) and 5(d) are feasible, while 5(c) is infeasible due to the violation of passenger p_1 's activity precedence constraint. If the maximum vehicle capacity is 1, state transition 5(d) will also be infeasible.

s 0 0	s 1 2	s 1 2	s 0 1
¥	¥	¥	Ļ
s' 1 0	s' 2 2	s' 0 2	s' <u>1</u> 1
(a)	(b)	(c)	(d)

Figure 5 (a) Feasible state transition in which passenger p_1 is picked up, while passenger p_2 's service has not started yet; (b) Feasible state transition in which p_1 is dropped off, while p_2 has been already served; (c) infeasible state transition; (d) feasible state transition in which p_1 is picked up, while p_2 is present in the vehicle (this state transition will be infeasible if the maximum vehicle capacity is 1).

Figure 6 illustrates a number of important network constructs in our proposed multi-vehicle hyper network. A unique block is generated for each vehicle and several interior layers comprising all passengers' cumulative service states are added along the vehicle time horizon within each block. A passenger's cumulative service state transition (pickup or drop-off) occurs if a vehicle moves from one cumulative service state to another. Moreover, each block consists of two exterior layers, so-called opening and ending layers, whose task is to transmit the information related to the passengers' cumulative service state from the ending layer of current block/vehicle to the opening layer of the next block/vehicle. Figure 6 displays the constructed service state-space-time network. In the example with two passengers, there are a total of 2^2 states (with $k_{p_j} = 0$ or 2) on the exterior layers (opening/ending), and a total of 3^2 states (with $k_{p_j} =$ 0, 1, or 2) on the interior ones. Similar to a runner in a relay race, vehicle v_1 transmits the information related to the passengers' cumulative service state from node d_v on its ending layer at time l_{v_1} to the next vehicle's origin depot, o_v , on its opening layer at time e_{v_2} .

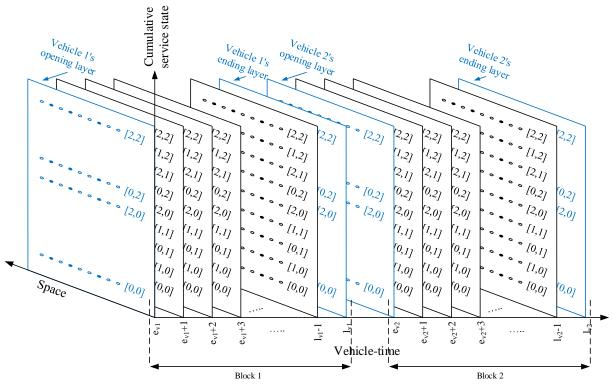


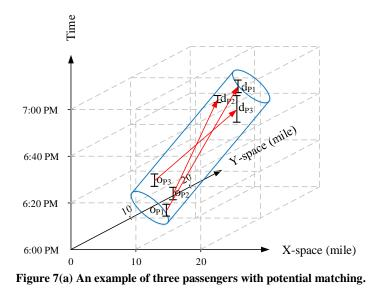
Figure 6 Three-dimensional service state-space-time network for two passengers and two vehicles.

3. Finding Potential Matchings to Cluster Transportation Requests

As we mentioned before, since our proposed network representation is only able to solve the m-VRPPDTW to optimality for a limited number of passengers, in order to handle a large set of customers, we suggest the traditional cluster-first, route-second approach. We break the large-sized primary m-VRPPDTW into a number of small-sized sub-problems in which passengers with the most compatibility are clustered together. Note that in general, since each passenger has one spot for being picked up and another for being dropped off, as well as, specific departure and arrival time windows, finding high-quality clusters without having some levels of routing information is a difficult task (Desaulniers et al. 2002). However, in order to find the most well-matched customers, thanks to the explicit definition of time dimension in our network, we utilize the three-dimensional space (XY plane)-time network representation and further apply an effective rule to explore potential matchings.

Step 1. Calculating the Dissimilarity Measure. We calculate the space-time distance between each passenger's origin/destination to other passengers' origin/destination. In order to find the space-time

distance, we initially set the middle time of the passenger's departure/arrival time window as the passenger's departure/arrival time. We also use the predefined value of time (\$/min) and value of distance (\$/mile) to weight the time (min) and space (mile) in a uniform way for the sake of space-time distance calculation. Let $f_{jj'}$ and $h_{jj'}$ denote the space-time distances between o_{p_j} to $o_{p_{j'}}$ and d_{p_j} to $d_{p_{j'}}$, respectively. We calculate $r_{jj'} = max\{f_{jj'}, h_{jj'}\}$ to use it as a measure of dissimilarity between passengers p_j and $p_{j'}$. Figure 7 illustrates an example in which three passengers have potential matching and may be defined in a same cluster.



Step 2. Assigning Passengers to Clusters. As we mentioned in Step 1, we use $r_{jj'}$ as a measure of dissimilarity between passengers p_j and $p_{j'}$. In this step, each passenger is observed as an individual cluster. As a result, we can obtain the level of dissimilarity between passenger j and cluster q by r_{jq} . It is clear that the dissimilarity between passenger j and his corresponding individual cluster is equal to 0. We first define α as the maximum number of passengers solvable by the DP algorithm for one cluster. We will explain how to calculate the value of α in Section 5.2. Variable y_q equals 1 if cluster q exists, and 0 otherwise. Variable z_{jq} is also equal to 1 if passenger j is assigned to cluster q, and 0 otherwise. We intend to not only minimize the mismatches between passengers of cluster q ($\sum_j \sum_q r_{jq} z_{jq}$), but also minimize the

total number of clusters ($\sum_{q} y_{q}$) such that the ride-sharing concept is supported as well. We impose a large cost, let say M, for any selected cluster. As we discussed before, our proposed network is able to solve the m-VRPPDTW to optimality for a limited number of passengers, i.e. $n \leq \alpha$ (constraints (2)); in addition, passenger j should be assigned to exactly one cluster (constraint (3)). Therefore, we will have:

$$Min\sum_{j}\sum_{q}r_{jq}\,z_{jq}+\sum_{q}My_{q}\tag{1}$$

$$\sum_{j} z_{jq} \le \alpha y_q \quad \forall q \tag{2}$$

s.t.

$$\sum_{q} z_{jq} = 1 \qquad \forall j \tag{3}$$

$$z_{ig} = \{0,1\}; \ y_g = \{0,1\}$$
(4)

The above integer programming problem can be solved by any commercial solver such as CPLEX, GAMS, or Gurobi. In our experiments, we use GAMS Distribution 23.00.

Step 3. Assigning Vehicles to Clusters. Step 2 provides a number of clusters containing a various number of passengers. Let n_q denote the total number of passengers assigned to cluster q. To avoid infeasibility, we consider n_q , number of vehicles for cluster q, to ensure that there are enough vehicles available for serving all the demands. Moreover, for simplicity, we assume that all vehicles are identical in terms of capacity, time horizon (starting at t = 0 and ending with t = T), and the origin/destination depot.

In the next section, we will present our proposed time-discretized multi-commodity network flow model.

4. Time-Discretized Multi-Commodity Network Flow Programming Model

Based on the constructed service state-space-time network that can capture vehicles' capacity constraints, as well as, passengers' desired departure and arrival time windows and precedence constraints, we now start constructing a multi-commodity network flow programing model for the local clusters derived from the original m-VRPPDTW. Table 1 lists the notations for the sets, indices, and parameters in the m-VRPPDTW.

Table 1 Sets, indices and para	meters in the m-VRPPDTW.
--------------------------------	--------------------------

Symbol	Definition
n_q	Total number of passengers requested for service in cluster q
α	the maximum number of passengers solvable by the DP algorithm for one cluster
V^q	Set of vehicles in cluster q, where $V^q = \{v_1^q, v_2^q, \dots, v_{n_q}^q\}$
(i, i [′])	Index of physical link between adjacent nodes i and i'
TT(i, i', t)	Link travel time from node <i>i</i> to node i' starting at time <i>t</i>
Т	Vehicles' time horizon ending time
s, s [′]	The corresponding passengers' cumulative service states at vertexes (i, t) and $(i^{'}, t^{'})$
Cap_{v_u}	Maximum capacity of vehicle u
<i>o</i> _{<i>p</i>_{<i>j</i>}}	Dummy node for passenger j 's origin (pickup node for passenger j)
d_{p_j}	Dummy node for passenger j 's destination (delivery node for passenger j)
$\begin{bmatrix} a_{p_j}, b_{p_j} \\ a'_{p_j}, b'_{p_j} \end{bmatrix}$	Departure time window for passenger <i>j</i> 's origin
$\left[a_{p_{j}}^{\prime},b_{p_{j}}^{\prime} ight]$	Arrival time window for passenger <i>j</i> 's destination
0 _v	Dummy node for vehicles' origin
d_{v}	Dummy node for vehicles' destination
$C_{i,i^{\prime},t,t^{\prime},s,s^{\prime}}(v_u)$	Routing cost of arc (i, i', t, t', s, s') traveled by v_u

We use i, t, s to represent the space-time-service state vertex, and the corresponding arc which is i, i', t, t', s, s'. The model uses binary variables $x_{i,i',t,t',s,s'}(v_u)$ equal to 1 if and only if space-time-service state arc (i, i', t, t', s, s') is used by vehicle v_u ($v_u \in V^q$), and 0 otherwise. The m-VRPPDTW can be mathematically modeled as follows:

$$Min \sum_{(v_u, i, i', t, t', s, s')} \{ c_{i, i', t, t', s, s'}(v_u) \times x_{i, i', t, t', s, s'}(v_u) \}$$
(5)

s.t.

— Flow balance constraint for the starting node of cluster q

$$\sum_{i',t',s'} x_{i,i',t,t',s,s'}(v_u) = 1$$
(6)

, where
$$v_u = v_1^q$$
, $i = o_v$, $t = 0$, and $s = [0,0, ..., 0]$.

— Flow balance constraint for the ending node of cluster q

$$\sum_{i,t,s} x_{i,i',t,t',s,s'}(v_u) = 1$$
(7)
, where $v_u = v_{nq}^q$, $i' = d_v$, $t' = T$, $s' = [2,2,...,2]$.

— Flow balance constraint at intermediate vertexes positioned at interior layers of cluster q

$$\sum_{v_{u},i',t',s'} x_{i,i',t,t',s,s'}(v_u) - \sum_{v_{u},i',t',s'} x_{i',i,t',t,s',s}(v_u) = 0 \qquad \forall i,t,s \qquad (8)$$

— Flow balance constraint at intermediate vertexes positioned at exterior layers of cluster q

$$x_{i,i',t,t',s,s'}(v_u) = x_{i,i',t,t',s,s'}(v_{u+1}) \qquad i = d_v; i' = o_v; t = T; t' = 0; s = s'; \forall s, v_u \in V^q$$
(9)

— Binary definitional constraint

$$x_{i,i',t,t',s,s'}(v_u) \in \{0,1\} \qquad \forall v_u, i, t, s, i', t', s'$$
(10)

This problem is a typical time-dependent shortest path problem which can be solved by computationally efficient algorithms, e.g. time-dependent forward dynamic programming. In section 5, we will present our proposed forward DP solution algorithm for solving the m-VRPPDTW followed by a comprehensive discussion about the space and time complexity of the algorithm.

5. Time-Dependent Forward Dynamic Programming and Computational Complexity

Several efficient algorithms have been suggested to solve the time-dependent shortest path problem on a network with time-dependent arc costs (Ziliaskopoulos and Mahmassani 1993 and Chabini 1998 in deterministic networks; Miller-Hooks and Mahmassani 1998 and 2000 in stochastic networks). In this section, we use a time-dependent dynamic programming (DP) algorithm to solve the time-dependent least-cost path problem obtained from section 4.

5.1. Time-Dependent Forward Dynamic Programming Algorithm

Assume that the unit of time as one minute. Let $L_{i,t,s}(v_u)$ denote the label of vertex (i, t, s) in vehicle v_u 's block; $TT_{i,i',t}$ denote the travel time of link (i, i') leaving from node *i* at time *t*; and term "pred" stands for the predecessor. Algorithm 1 described below presents the time-dependent forward dynamic programming. The condition " $L_{i,t,s}(v_u) + c_{i,i',t,t',s,s'}(v_u) < L_{i',t',s'}(v_{u'})$ " corresponds to the Bellman optimality condition.

```
// Algorithm 1: Time-dependent forward dynamic programming algorithm for each cluster q \in Q for each vehicle u, v_u \in V^q do begin

// initialization

L_{...,(.)} := +\infty;

node pred of vertex (...,.) := -1;

time pred of vertex (...,.) := -1;

state pred of vertex (...,.) := -1;

vehicle pred of vertex (...,.) := -1;

for each time t \in [0,T] do

begin

for each state s do
```

begin for each link (i, i') do begin derive downstream state s' based on the capacity-feasible state transition on link (i, i')derive arrival time $t' = t + TT_{i,i',t}$; if $(L_{i,t,s}(v_u) + c_{i,i',t,t',s,s'}(v_u) < L_{i',t',s'}(v_{u'}))$ begin $L_{i',t',s'}(v_{u'}) := L_{i,t,s}(v_u) + c_{i,i',t,t',s,s'}(v_u); // \text{ label update}$ node pred of vertex $(v_{u'}, i', t', s') := i;$ time pred of vertex $(v_{u'}, i', t', s') := t;$ state pred of vertex $(v_{u'}, i', t', s') := s;$ vehicle pred of vertex $(v_{n'}, i', t', s') := v_n$; end: end; // for each link end: // for each state end; // for each time end; // for each vehicle

5.2. On the Computational Complexity of the Algorithm

Let \mathcal{N} denote the set of nodes including both physical transportation and dummy nodes, \mathcal{A} denote the set of links, and \mathcal{T} denote the set of time stamps covering all vehicles' time horizons. Therefore, the space complexity of our proposed DP algorithm for each cluster is $O(\alpha 3^{\alpha} |\mathcal{T}||\mathcal{A}|)$, which can be interpreted as the maximum number of steps to be performed in the four-loop structure, corresponding to the sequential loops for vehicles, time, service states, and links for each cluster.

Our experiments were performed on an Intel Workstation running two Xeon E5-2680 processors clocked at 2.80 GHz with 20 cores and 192GB RAM running Windows Server 2008 x64 Edition. Let's assume that $|\mathcal{T}| = 10^3$ and $|\mathcal{A}| = 10^3$. In the innermost loop of algorithm 1, five data are supposed to be recorded: $L_{i',t',s'}(v_{u'})$, node pred of vertex $(v_{u'},i',t',s')$, time pred of vertex $(v_{u'},i',t',s')$, state pred of vertex $(v_{u'},i',t',s')$, and vehicle pred of vertex $(v_{u'},i',t',s')$. As a result, $5\alpha 3^{\alpha} \times 10^6$ bytes of memory are required. In order to find the maximum value of α for any machine that runs our algorithm, it is sufficient to find the solution for this inequality: $5\alpha 3^{\alpha} \times 10^6 \leq the total available memory$. For the machine we are running our experiments on, 192GB RAM is available; therefore, the maximum value of α is 7. Note that due to the existence of time and state dimensions in our model, the calculated α is not very large. However, by embedding many complex assignment-routing constraints through constructing a multidimensional network, we are able to reach optimality for local clusters derived from a reasonably large set of passengers on real world transportation networks.

Note that in a transportation network, the typical out-degree of a node is about 2-4. According to this fact, a much smaller size of links in comparison with the counterpart in a complete graph, that is $|\mathcal{N}||\mathcal{N}|$ is expected. Moreover, space complexity is related to the size of nodes for coding cost label vector, rather than to the size of arcs. We can have very efficient Hash Table data structure to store the non-zero cost elements for the high-dimensional arc sets, as typically only a very small set of transportation links (such as HOV or HOT) are load-dependent (Wang, Dessouky, and Ordonez 2015), where we need to check the cumulative loading states $s = [k_{p_1}, ..., k_{p_nq}]$ to determine the arc cost. In most cases, we only need to store a time-dependent travel time vector in terms of $c_{i,i',t,t'}(v_u)$ on link (i, i') and for vehicle u. Moreover, not all 3^{α} passengers' cumulative service states are examined for each vehicle of a cluster, and in fact, the actual number is much smaller than this because each vehicle transmits the information related to the passengers' cumulative service state to the next vehicle. In the next section, we will describe how the vehicles' performance can be improved.

6. Improving Vehicles' Performance

Our clustering procedure brings up the question: "Can a vehicle perform in more than one cluster?" The answer is yes. In fact, if the space-time vertex at which $v_{u'}^{q'}$ picks up its first passenger is reachable for the space-time vertex at which v_u^q drops off its last customer, then v_u^q is able to perform the service tasks of $v_{u'}^{q'}$. Therefore, the efficiency of the vehicles during their work shift will be improved. Figure 8 illustrates this procedure by an example in which seven passengers clustered in three groups are served by one vehicle.

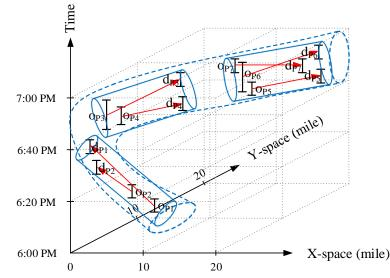
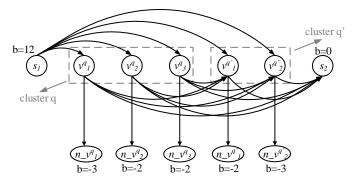


Figure 8 An illustration of three transportation request clusters performed by one vehicle

Figure 9(a) illustrates an example of twelve passengers clustered into two groups, q and q'. Cluster q includes seven passengers, while cluster q' includes five. As we can see, vehicles v_1^q , v_2^q , and v_3^q are the occupied vehicles of cluster q which serve three, two, and two passengers, respectively. Vehicles $v_1^{q'}$ and $v_2^{q'}$ are also the occupied vehicles of cluster q' and serve two and three passengers, respectively. Node $n_v v_u^q$ is representative of the demand served by vehicle v_u^q . Figure 9(b) shows the vehicles' performance improvement rule in which vehicles v_2^q and v_3^q performs vehicles $v_1^{q'}$ and $v_2^{q'}$'s tasks, respectively. For the link connecting source node s_1 to v_u^q , we define a large cost (i.e. 10⁴) plus the cost of traveling from the depot to the space-time vertex at which v_u^q picks up its first passenger in order to force each vehicle to perform as many tasks as possible. The cost of routing from node v_u^q to $v_{u'}^q$ is equivalent to the cost of traveling from the space-time vertex at which v_u^q drops off its last customer to the space-time vertex at which v_u^q drops off its last passenger to the destination depot. Note that in this network, v_u^q is connected to $v_{u'}^{q'}$ if and only if v_u^q can perform $v_{u'}^{q'}$'s service tasks.



(a) Network construction to combine subsets of vehicles to improve system-wide performance

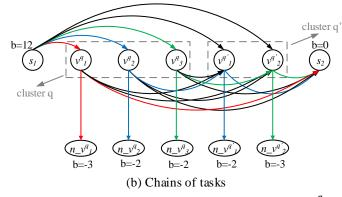


Figure 9(a) Constructing a network to improve the vehicles' performance; (b) Vehicles v_2^q and v_3^q performs vehicles $v_1^{q'}$ and $v_2^{q'}$'s tasks, respectively. (b represents flow balance constraint coefficient)

Let c_{ij} denote the cost of routing from node *i* to node *j*. We associate with each node *i*, a number b_i which indicates its supply or demand depending on whether $b_i > 0$ or $b_i < 0$. Node $n_v_u^q$ represents the requests served in cluster *q* by vehicle v_u^q . Then integer variable x_{ij} represents the amount of flow from node *i* to node *j*. The minimum cost flow problem can be formulated as follows:

$$Min \sum_{i} \sum_{j} c_{ij} x_{ij}$$
(11)

$$\sum_{j} x_{ij} - \sum_{j} x_{ji} = b_i \tag{12}$$

$$0 \le x_{ij} \le n \quad \forall i, j \tag{13}$$

, where $b_{s_1} = n$, $b_{n_v_u^q} = -n_v_u^q$ for $\forall v_u^q$, $b_{s_2} = 0$, and $b_{v_u^q} = 0$ for $\forall v_u^q$. From a Column Generation solution framework perspective (Dumas, Desrosiers, and Soumis, 1991), our approach only examines the chains containing optimal routes of multiple vehicles as "tall" columns, in comparison with the commonly

used single-vehicle "short" columns in CG scheme. Thus, our algorithms can be viewed as an adaption of CG algorithm that operates on a small set of "tall" columns with passenger-to-vehicle assignment-routing solutions.

7. Computational Experiments

The time-dependent DP described in this paper was coded in C++ platforms, and passengers' grouping problems and vehicles' performance improvement procedure were solved from GAMS Distribution 23.00. The experiments were performed on an Intel Workstation running two Xeon E5-2680 processors clocked at 2.80 GHz with 20 cores and 192GB RAM running Windows Server 2008 x64 Edition. In this section, we initially examine our proposed model on instances proposed by Ropke and Cordeau (2009) which is publicly available at http://www.diku.dk/~sropke/ followed by the randomly generated instances on the real-world City of Tempe transportation network to demonstrate the computational efficiency, as well as, solution optimality of our developed algorithm.

Ropke and Cordeau (2009) data set is the modified version of instances employed by Ropke, Cordeau, and Laporte (2007) initially introduced by Savelsbergh and Sol (1998). In this data set, passenger *j*'s origin and destination are denoted by node *j* and node n + j, respectively. In addition, the coordinates (x and y) of passengers' origin and destination are randomly generated and uniformly distributed over a [0,50] × [0,50] square. A single depot is located in [25,25]. The load of each passenger is randomly generated from [5, *Cap_v*], where *Cap_v* is the maximum capacity of the vehicles (in these instances the vehicles' capacity is assumed to be the same). Moreover, [0,1000] is considered the vehicles' time horizon (vehicles' time horizon is assumed to be identical). Feasible departure/arrival time windows are also randomly generated for each passenger.

Six groups of instances are examined by considering different values of vehicle' capacity, different length of departure/arrival time windows, and different passengers' load. The values of vehicles' capacity in instances AA, BB, CC, and DD are 15, 20, 15, and 20; and the length of passengers' departure/arrival

time windows are 60, 60, 120, and 120, respectively. In addition, as we mentioned before, in these four instances, the load of each passenger is randomly generated from $[5, Cap_v]$. In instances XX and YY, the value of vehicles' capacity is 15, while the length of passengers' departure/arrival time windows are 60 and 120, respectively. In addition, the load of each passenger is assumed to be 1. In instances XX and YY, due to the large value of vehicles' capacity (i.e. 15) in comparison to the load of each passenger (i.e. 1), more levels of complexity are expected. To the best of our knowledge, very few papers have published the results of instances XX and YY. Table 2 presents the results obtained from running our algorithm on Ropke and Cordeau (2009) instances. Figure 10 illustrates the position of passengers' origin and destination and the routes of vehicles v_1 - v_4 in data set AA30. The ratio of $\frac{value of time (\$/min)}{value of distance (\$/mile)}$ is supposed to be 1.

	Number	Number of	Routing	Computation		Number	Number of	Routing	Computation
Name	of groups	required vehicles	cost	time(s)	Name	of groups	required vehicles	cost	time(s)
AA30	5	4	41,316	25.60	DD30	5	4	41,426	41.40
AA35	5	5	51,506	44.20	DD35	5	5	51,614	68.20
AA40	6	6	61,759	44.67	DD40	6	5	51,851	68.00
AA45	7	6	62,029	52.57	DD45	7	5	51,960	72.86
AA50	8	6	62,213	54.25	DD50	8	6	62,131	70.25
AA55	8	8	82,405	95.63	DD55	8	6	62,358	121.38
AA60	9	8	82,629	94.44	DD60	9	7	72,521	113.78
AA65	10	7	72,783	98.30	DD65	10	7	72,825	120.60
AA70	10	8	82,950	143.70	DD70	10	8	83,034	173.60
AA75	11	8	83,044	141.82	DD75	11	9	93,255	165.45
BB30	5	4	41,267	28.40	XX30	5	4	41,093	101.40
BB35	5	5	51,580	38.20	XX35	5	5	51,313	174.60
BB40	6	5	51,785	60.83	XX40	6	5	51,540	166.33
BB45	7	6	61,950	71.86	XX45	7	7	71,719	156.29
BB50	8	7	72,164	89.50	XX50	8	6	61,707	126.88
BB55	8	8	82,483	122.75	XX55	8	6	61,839	254.25
BB60	9	11	112,988	122.22	XX60	9	6	62,033	299.44
BB65	10	10	103,211	122.90	XX65	10	6	62,531	286.40
BB7 0	10	11	113,534	160.40	XX70	10	7	72,775	400.10
BB75	11	11	113,558	154.18	XX75	11	8	82,960	388.73
CC30	5	5	51,358	44.20	YY30	5	4	41,195	76.20
CC35	5	5	51,578	51.80	YY35	5	5	51,363	187.60
CC40	6	5	51,695	49.50	YY40	6	6	61,608	161.33
CC45	7	5	51,955	53.57	YY45	7	6	61,806	176.14
CC50	8	7	72,154	51.38	YY50	8	6	61,966	203.88
CC55	8	10	102,460	90.88	YY55	8	7	72,121	274.13
CC60	9	8	82,546	84.89	YY60	9	6	62,321	276.56
CC65	10	9	92,803	102.90	YY65	10	7	72,464	327.30
CC70	10	9	92,963	149.30	YY70	10	7	72,586	419.60
CC75	11	9	93,220	149.00	YY75	11	9	92,679	397.64
The two alphabetical letters in the instances names are representative of vehicles' canacity, length of passengers' time windows, and load of passengers									

Table 2 Results obtained from running	our algorithm on Ro	pke and Cordeau	(2009) instances.
---------------------------------------	---------------------	-----------------	-------------------

The two alphabetical letters in the instances names are representative of vehicles' capacity, length of passengers' time windows, and load of passengers, while the double-digit number after alphabetical letters demonstrates the total number of passengers in that data set.

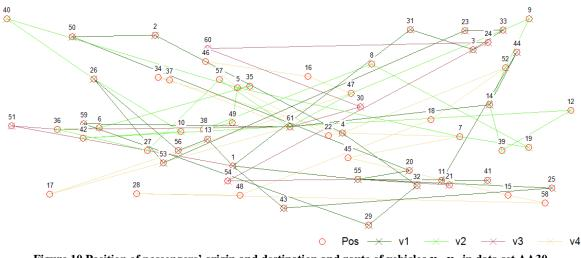


Figure 10 Position of passengers' origin and destination and route of vehicles v_1 - v_4 in data set AA30.

Based on the real world City of Tempe transportation network illustrated in Figure 11 with 1160 transportation nodes and 2493 links, we test our algorithm on randomly generated transportation request instances in order to demonstrate the computational efficiency of our model. In this examination, the vehicles' capacity is assumed to be 3, the vehicles' planning horizon is supposed to be [0,700], and the load of each passenger is assumed to be 1. The ratio of $\frac{value \ of \ time \ (\$/min)}{value \ of \ distance \ (\$/mile)}$ is also assumed to be 1. Table 3 presents the results from City of Tempe.

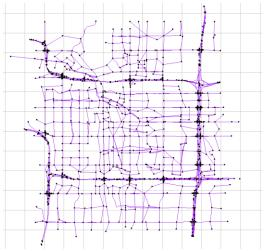


Figure 11 City of Tempe with 1160 nodes and 2493 links.

Table 3 Results from Tempe with 1160 nodes and 2493 links.

Test case	Number of passengers	Number of groups	Number of required vehicles	Routing cost	Computation time (s)
1	50	8	9	92,053	279
2	60	9	9	92,325	299
3	100	15	15	154,144	443
4	150	22	24	246,172	592
5	200	29	29	298,013	943
6	300	43	46	471,849	1233
7	400	58	53	547,230	2043

8. Conclusions

In this research, by extending the work pioneered by Bellman (1962), Held and Karp (1962) and Psaraftis (1980) on using the dynamic programing method to solve TSP and VRP, we embed many complex m-VRPPDTW constraints on a three-dimensional state-space-time network. In this hyper network construct, elements of time and load are explicitly added as new dimensions to the physical transportation network. In order to handle a real world large-scale transportation network with a large set of customers, we must split the large-sized primary m-VRPPDTW into a number of small-sized sub-problems in which passengers with the most compatibility are clustered together. We use a time-dependent forward dynamic programming algorithm to solve the time-dependent state-dependent least-cost assignment-path problem for the local clusters derived from the original m-VRPPDTW. In addition, in order to improve the vehicles' performance, we apply a number of rational rules to perform several tasks by a small set of vehicles. At the end, extensive computational results over the standard data sets and randomly generated data sets from the Phoenix subarea (City of Tempe) show the computational efficiency and solution optimality of our developed algorithm.

Future work may concentrate on building a computational engine to establish a wrapper for the dynamic programming algorithms with the inputs of a transportation network and possible state transition matrixes, and the output of various vehicle-path assignment and routing solutions. This can be embedded into a column generation approach in order to reduce the complexity of solving set covering problems, by providing a smaller number of columns to select from. We will also refine the dynamic programming algorithm with reduced search space to avoid full enumeration of different service states across the entire planning horizon. Another interesting extension of our state-space-time framework can be building a more

practically useful and robust model with some levels of travelers/carriers' behavior in better passengers' and vehicles' clustering, as oppose to simple and efficient trade-off between time and distance. Our research team is also working on adding different degrees of synchronizations and transfers to extend this solution framework in order to support synchronized transfers and transshipments in intermodal networks.

Acknowledgments

This paper is mainly supported by National Science Foundation – United States under Grant No. CMMI 1538105 "Collaborative Research: Improving Spatial Observability of Dynamic Traffic Systems through Active Mobile Sensor Networks and Crowdsourced Data". The City of Tempe data set was prepared through a Federal Highway Administration project O&ITS-13-08 titled "AMS Testbed Development and Evaluation to Support DMA and ATDM Programs". The second author is partially supported by National High Technology Research and Development Program of China (No.2015AA016404). Finally, we would like to thank our colleague, Alisa Bonz at Arizona State University for her help in editing this paper. The work presented in this paper remains the sole responsibility of the authors.

References

Agatz N, Erera A, Savelsbergh M, Wang X (2012) Optimization For dynamic ride-sharing: A review. *European Journal of Operational Research*, 223(2): 295–303.

- Azi N, Gendreau M, Potvin JY (2007) An exact algorithm for a single vehicle routing problem with time windows and multiple routes. *European Journal of Operational Research*, 178(3): 755–766.
- Baldacci R, Bartolini E, Mingozzi A (2011) An exact algorithm for the pickup and delivery problem with time windows. *Operations Research*, 59(2): 414-426.
- Bell W, Dalberto L, Fisher, ML, Greenfield A, Jaikumar R, Kedia P, Mack R, Prutzman P (1983) Improving the distribution of industrial gases with an on-line computerized routing and scheduling optimizer. *Interfaces*, 13: 4–23.

- Bellman R (1962) Dynamic programming treatment of the traveling salesman problem. *Journal of the Association for Computing Machinery*, 9: 61-63.
- Berbeglia G, Cordeau JF, Laporte G (2010) Dynamic pickup and delivery problems. *European Journal of Operational Research*, 202(1): 8–15.
- Bramel J, Simchi-Levi D (1995) A location based heuristic for general routing problems. *Operations Research*, 43: 649–660.
- Chabini I (1998) Discrete dynamic shortest path problems in transportation applications: Complexity and algorithms with optimal run time. *Transportation Research Record: Journal of the Transportation Research Board*, 1645: 170-175.
- Chalasani P, Motwani R (1999) Approximated capacitated routing and delivery problems. SIAM *Journal on Computing*, 28: 2133–2149.
- Christiansen M (1999) Decomposition of a combined inventory routing and time constrained ship routing problem. *Transportation Science*, 33: 3–16.
- Coltin B (2014) Multi-Agent Pickup and Delivery Planning with Transfers. PhD thesis, The Robotics Institute, Carnegie Mellon University, CMU-RI-TR-14-05.
- Cordeau, JF (2006) A branch-and-cut algorithm for the dial-a-ride problem. *Operations Research*, 54(3): 573-586.
- Desaulniers G, Desrosiers J, Erdmann A, Solomon MM, Soumis F (2002) The VRP with pickup and delivery. P. Toth, D. Vigo, eds. The Vehicle Routing Problem. SIAM Monographs on Discrete Mathematics and Applications, Vol. 9. SIAM, Philadelphia, PA, 225-242.
- Desrosiers J, Dumas Y, Soumis F (1986) A dynamic programming solution of the large-scale single-vehicle dial-a-ride problem with time windows. *American Journal of Mathematical and Management Sciences*, 6: 301-325.
- Dumas Y, Desrosiers J, Soumis F (1991) The pickup and delivery problem with time windows. *European Journal of Operational Research*, 54: 7–22.

- Fisher M L, Rosenwein MB (1989) An interactive optimization system for bulk-cargo ship scheduling. Naval Research Logistic Quarterly, 35: 27–42.
- Häme L (2011) An adaptive insertion algorithm for the single-vehicle dial-a-ride problem with narrow time windows. *European Journal of Operational Research*, 209(1): 11–22.
- Häme L, Hakula H (2015) A maximum cluster algorithm for checking the feasibility of dial-d-ride instances. *Transportation Science*, 49(2): 295-310.
- Held M, Karp RM (1962) A dynamic-programming approach to sequencing problems. *Journal of the Society for Industrial and Applied Mathematics*, 10(1): 196-210.
- Hernández-Pérez H, Salazar-González JJ (2009) The multi-commodity one-to-one pickup-and-delivery traveling salesman problem. *European Journal of Operational Research*, 196(3): 987–995.
- Jaw J, Odoni A, Psaraftis HN, Wilson N (1986) A heuristic algorithm for the multi-vehicle advance-request dial-a-ride problem with time windows. *Transportation Research Part B: Methodological*, 20: 243– 257.
- Ioachim I, Desrosiers J, Dumas Y, Solomon MM, Villeneuve D (1995) A request clustering algorithm for door-to-door handicapped transportation. *Transportation Science*, 29: 63–78.
- Lu Q, Dessouky M (2004) An exact algorithm for the multiple vehicle pickup and delivery problem. *Transportation Science*, 38(4): 503–514.
- Mahmoudi M, Zhou X (2016) Finding optimal solutions for vehicle routing problem with pickup and delivery services with time windows: A dynamic programming approach based on state-space-time network representations. *Transportation Research Part B: Methodological*, 89: 19-42.
- Miller-Hooks ED, Mahmassani HS (1998) Least possible time paths in stochastic, time-varying networks. *Computers and Operations Research*, 25, 1107–1125.
- Miller-Hooks ED, Mahmassani, HS (2000) Least expected time paths in stochastic, time-varying transportation networks. *Transportation Science*, 34 (2), 198–215.
- Nowak M, Ergun Ö, White C (2008) Pickup and delivery with split loads. *Transportation Science*. 42(1): 32–43.

- Psaraftis HN (1980) A dynamic programming approach to the single-vehicle, many-to-many immediate request dial-a-ride problem. *Transportation Science*, 14(2): 130–154.
- Psaraftis HN (1983) An exact algorithm for the single-vehicle many-to-many dial-a-ride problem with time windows. *Transportation Science*, 17(3): 351-357.
- Psaraftis HN, Orlin JB, Bienstock D, Thompson PM (1985) Analysis and solution algorithms of sealift routing and scheduling problems: Final report. Technical Report 1700-85, MIT, Sloan School of Management, Cambridge, MA.
- Rappoport HK, Levy LS, Golden BL, Toussaint K (1992) A planning heuristic for military airlift. Interfaces, 22:73–87.
- Rappoport HK, Levy LS, Toussaint K, Golden BL (1994) A transportation problem formulation for the MAC airlift planning problem. *Annals of Operations Research*, 50: 505–523.
- Raviv T, Tzur M, Forma IA (2013) Static repositioning in a bike-sharing system: models and solution approaches. *EURO Journal on Transportation and logistics*, 2: 187-229.
- Ropke S, Cordeau JF, Laporte G (2007) Models and branch-and-cut algorithms for pickup and delivery problems with time windows. *Networks*, 49(4): 258–272.
- Ropke S, Cordeau JF (2009) Branch and cut and price for the pickup and delivery problem with time windows. *Transportation Science*, 43(3): 267–286.
- Savelsbergh M, Sol M (1998) Drive: Dynamic routing of independent vehicles. *Operations Research*, 46(4): 474-490.
- Solanki RS, Southworth F (1991) An execution planning algorithm for military airlift. *Interfaces*, 21: 121–131.
- Solomon MM, Chalifour A, Desrosiers J, Boisvert J (1992) An application of vehicle routing methodology to large-scale larvicide control programs. *Interfaces*, 22: 88–99.
- Swersey A, Ballard W (1983) Scheduling school buses. Management Science, 30: 844–853.
- Toth P, Vigo D (1997) Heuristic algorithms for the handicapped persons transportation problem. *Transportation Science*, 31: 60–71.

- Walsh T (2012) Symmetry breaking constraints: Recent results. In Proceedings of the Twenty-Sixth AAAI Conference on Artificial Intelligence, 2192-2198.
- Wang X, Dessouky M, Ordonez F (2015) A Pickup and delivery problem for ridesharing considering congestion. *Transportation Letters The International Journal of Transportation Research*, doi: 10.1179/1942787515Y.0000000023.
- Yang J, Jaillet P, Mahmassani HS (2004) Real-time multivehicle truckload pickup and delivery problems. *Transportation Science*, 38: 135–148.
- Ziliaskopoulos AK, Mahmassani HS (1993). Time-dependent, shortest-path algorithm for real-time intelligent vehicle highway system application. *Transportation research record*, 1408: 94-100.