Supernovae and Other Transients in the OGLE-IV Magellanic Bridge Data*

S. Kozłowski¹, A. Udalski¹, Ł. Wyrzykowski^{1,2}, R. Poleski^{1,3}, P. Pietrukowicz¹, J. Skowron¹, M. K. Szymański¹, M. Kubiak¹, G. Pietrzyński^{1,4}, I. Soszyński¹ and K. Ulaczyk¹

- Warsaw University Observatory, Al. Ujazdowskie 4, 00-478 Warszawa, Poland e-mail:(simkoz,udalski,lw,rpoleski,pietruk,jskowron,msz,mk,pietrzyn,soszynsk,kulaczyk) @astrouw.edu.pl
 - ² Institute of Astronomy, University of Cambridge, Madingley Road, Cambridge CB3 0HA, UK
 - ³ The Ohio State University, 140 W. 18th Avenue, Columbus, OH 43210, USA
- ⁴ Departamento de Astronomia, Universidad de Concepción, Casilla 160-C, Concepción, Chile

Received January 17, 2013

ABSTRACT

We analyze two years (mid-2010 to mid-2012) of OGLE-IV data covering \approx 65 deg² of the Magellanic Bridge (the area between the Magellanic Clouds) and find 130 transient events including 126 supernovae (SNe), two foreground dwarf novae and another two SNe-like transients that turned out to be active galactic nuclei (AGNs). We show our SNe detection efficiency as a function of SN peak magnitude based on available SNe rate estimates. It is 100% for SNe peak magnitudes I < 18.8 mag and drops to 50% at $I \approx 19.7$ mag. With our current observing area between and around the Magellanic Clouds (\approx 600 deg²), we expect to find 24 SNe peaking above I < 18 mag, 100 above I < 19 mag, and 340 above I < 20 mag, annually. We briefly introduce our on-line near-real-time detection system for SNe and other transients, the OGLE Transient Detection System.

Key words: supernovae: general – Magellanic Clouds – Surveys

1. Introduction

Supernovae (SNe) are gigantic stellar explosions marking the ultimate death of massive stars. They are extremely luminous, often outshining all stars of the host galaxy for a short period of time, making them excellent probes of the distant Universe, to $z \approx 1.7$ for SNe Type Ia (Riess *et al.* 2001), $z \approx 2.4$ for SNe Type II (Cooke *et al.* 2009), and $z \approx 3.9$ for super-luminous SNe (Cooke *et al.* 2012). Type Ia SNe, exploding white dwarfs, can be used as "standardizable" candles (*e.g.*, Phillips 1993). This yardstick redefined our view of the Universe, playing a

^{*}Based on observations obtained with the 1.3-m Warsaw telescope at the Las Campanas Observatory of the Carnegie Institution for Science.

major role in discovering the accelerating expansion of the Universe (e.g., Riess et al. 1998, Perlmutter et al. 1999). Recent studies use total samples of ≈ 600 SNe Type Ia to constrain evolution of the Universe (e.g., Conley et al. 2011, Suzuki et al. 2012). Our understanding of the progenitors of SNe Type Ia, their hosts, and the connection between them remains limited as illustrated by the continuing debate over the relative roles of the single-degenerate (SD) and double-degenerate (DD) channels for producing them.

While core collapse SNe (ccSNe – Type II and Ibc) may also be "standardizable" candles (*e.g.*, Hamuy and Pinto 2002, Poznanski, Nugent and Filippenko 2010), they are primarily studied as probes of the evolution and death of massive stars (*e.g.*, Woosley and Weaver 1986, Smartt 2009) and for their role in providing the "feedback" that regulates star formation (*e.g.*, Silk 2005). Some important open questions are the death of higher mass progenitors of ccSNe (Kochanek *et al.* 2008, Smartt *et al.* 2009, Jennings *et al.* 2012), correlations of properties with metallicity (Prieto, Stanek, and Beacom 2008, Kozłowski *et al.* 2010b, Stoll *et al.* 2011), apparent correlations of pre-SN outbursts with the SN (*e.g.*, Pastorello *et al.* 2007) and the nature of the so-called SN impostors (Smith *et al.* 2011, Kochanek, Szczygieł and Stanek 2012). Many of these issues can be addressed by unbiased surveys for ccSNe.

In the early days of the Optical Gravitational Lensing Experiment (OGLE), we also searched for SNe in parallel with our successful microlensing searches (Udalski *et al.* 1993). Due to the small area of the CCD camera and the limited number of observing nights awarded on the 1.0 m Swope telescope this was not a competitive survey. We returned to the problem while implementing "The New Objects in the OGLE-III Sky" real-time system (NOOS; Udalski 2003) as part of the larger area OGLE-III survey, using the 1.3 m Warsaw telescope, discovering several dozen SNe over the years 2003–2005 (*e.g.*, Udalski 2004a,b).

In its fourth phase, the OGLE survey (OGLE-IV), also conducted on the 1.3 m Warsaw telescope, uses a 32 CCD mosaic camera covering $1.4 \, \mathrm{deg^2}$. One of the OGLE-IV survey goals is to find variable stars in a wide area ($\approx 600 \, \mathrm{deg^2}$) around and between the Magellanic Clouds in order to study the spatial distribution of stars including Cepheids and RR Lyr stars (Soszyński *et al.* 2013, in preparation). On average, these areas have low stellar density and many galaxies are readily detected in our images (see Soszyński *et al.* 2012). With an observing cadence of 2–3 days, we find not only "regular" variable stars but also all types of transient events and active galactic nuclei (AGNs). While the OGLE-IV survey of the Magellanic Clouds was not specifically designed to find SNe, we are finding large numbers of them as a by-product (*e.g.*, Wyrzykowski, Udalski and Kozłowski 2012). Our goal is not to directly compete with dedicated SNe surveys, such as the Catalina Real-Time Transient Survey (CRTS; Drake *et al.* 2009), the Palomar Transient Factory (Law *et al.* 2009), the Supernova Legacy Survey (Astier *et al.* 2006), the Lick Observatory Supernova Search (LOSS, Li *et al.* 2011a,b), the Hubble Space Telescope Cluster

Supernova Survey (Suzuki *et al.* 2012), the CANDELS survey (Grogin *et al.* 2011, Koekemoer *et al.* 2011), but simply to contribute to the SN field with discoveries.

In this paper, we are interested in finding SNe amongst the variable OGLE-IV objects in the vicinity of the Magellanic Clouds. In Section 2, we describe the collected data, their analysis, and the methods to find SNe. The expected SNe numbers from known SNe rates as well as our detection efficiency is presented in Section 3. In Section 4, we describe the method of discriminating SNe from AGNs. A brief introduction to our near-real-time transient detection system can be found in Section 5. The paper is summarized and the data availability is described in Section 6.

2. Observational Data

The OGLE-IV survey is conducted with the 1.3 m Warsaw telescope located at the Las Campanas Observatory in Chile, operated by the Carnegie Institution for Science. In the current, fourth phase of the OGLE survey, the telescope is equipped with a mosaic camera composed of 32 CCD detectors, each having 2048×4102 pixels, totaling 268 mega-pixels. The new camera covers approximately $1.4~\rm deg^2$ of the sky with a scale of $0.26~\rm arcsec/pixel$. In this paper, we analyze the first

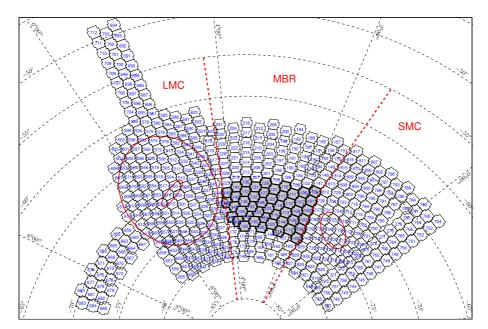


Fig. 1. Area of the Magellanic Clouds that has been monitored by OGLE-IV since 2012 is shown. Each labeled square-like shape corresponds to one 1.4 deg 2 OGLE-IV field. The early (2010–2012) monitored area of the Magellanic Bridge, analysis of which we report in this paper, is marked with thick lines ($\approx 65~\text{deg}^2$). The total current observed area is $\approx 600~\text{deg}^2$. We schematically show the SMC (ellipse on the right) and the LMC's size and its bar (large and small ellipses on the left, respectively). Two nearly vertical dashed lines divide the LMC (*left*), MBR (*middle*), and SMC (*right*) areas.

two years (mid-2010 to mid-2012) of the Magellanic Bridge OGLE-IV data. This region consists of 47 slightly overlapping fields, covering a total of \approx 65 deg² (Fig. 1). The median number of *I*-band points per \approx 8-month-long season is 91, with an average cadence of 2.7 days. The seasonal gaps last \approx 4 months.

The CCD frames are reduced on-the-fly at the telescope with the best-available bias and flat-field images. They are then fed to our own automatic difference image analysis (DIA technique; Woźniak 2000) photometric pipeline (Udalski *et al.* 2008). Each image of a given field is aligned to the corresponding template (reference) image, an average of high quality images, and the template is convolved and scaled to match the point spread function (PSF) flux and background, and then subtracted. The only remaining objects on the resulting difference image are real transient and variable objects, asteroids, satellite trails, cosmic rays, and noise.

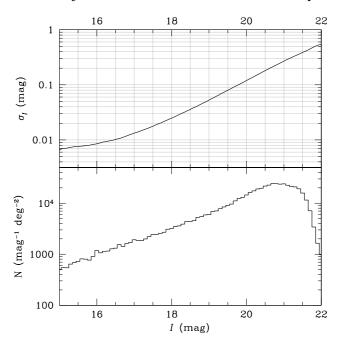


Fig. 2. Data statistics for central OGLE-IV MBR fields (MBR118 and MBR123). *Top:* Smoothed (three 0.05 mag bins) median dispersion for non-variable light curves as a function of *I*-band magnitude. *Bottom:* Histogram of the number of detected objects per magnitude per deg 2 . The detection of objects on the template image is complete to $I \approx 20.7$ mag. It then flattens out to $I \approx 21.3$ mag, and drops quickly to zero at about $I \approx 22.0$ mag. Transients from the database of new objects (appearing from below background) therefore come from progenitors/galaxies fainter than this limit.

The OGLE pipeline builds two databases. The first one is directly dependent on the template image. We detect all objects on the template image and then create light curves for each source by adding the flux measured for it on the difference image to the template flux. This is our standard database. The second database consists of new objects that are detected only on the difference images and have no counterparts on the template image within 0." 5. In Fig. 2, we present the OGLE-

IV data quality – the median magnitude dispersion for non-variable objects as a function of magnitude and the number of detected objects on template images as a function of magnitude in low stellar density Magellanic Bridge fields.

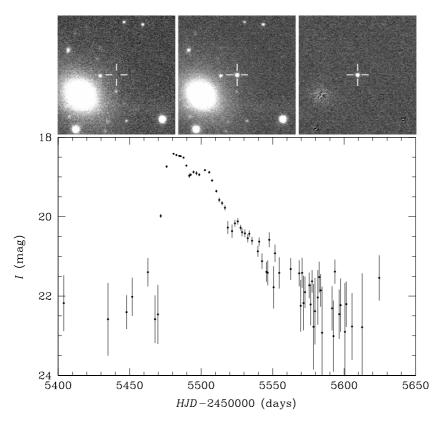


Fig. 3. *Top:* Finding chart for supernova OGLE-2010-SN-037 (MBR108.29.613). Each image covers $60'' \times 60''$. The *left image* shows the galaxy before the SN explosion, the *middle image* shows the SN at its peak (marked with cross hair), and the *right image* shows the difference image. The SN is located 21." 5 away from the elliptical galaxy 2MASX J02064540–7246329 at z=0.057. *Bottom:* OGLE-IV light curve for OGLE-2010-SN-037. It peaked at I=18.41 mag on 2010, October 11. The estimated absolute magnitude peak was $M_I \approx -18.7$ mag. Both the shape of the light curve and the peak absolute magnitude point to the SN Type Ia.

To search for SNe in the standard database, we adopted several parts of the method used in Wyrzykowski *et al.* (2009). For each epoch with magnitude $I_i \pm \Delta I_i$, we compute the significance of its variability by

$$\sigma_i = \frac{I_{\text{med,B}} - I_i}{\sqrt{\Delta I_i^2 + \sigma_B^2}} \tag{1}$$

with respect to the variability in an outer window B, spanning half of the data, and window A centered on the analyzed epoch. Here $I_{\text{med,B}}$ and σ_{B} are the median and dispersion calculated in window B. We then searched for "bumps" defined as four

(three) consecutive data points with significance higher than 1.5 (1.8). The 63 201 light curves showing such bumps were then inspected visually. In the database of new objects, there were 8677 objects with at least three detections. We produced full light curves at the locations of these objects and then inspected them visually. We also carefully checked the template, original and subtracted images around peak and at the baseline.

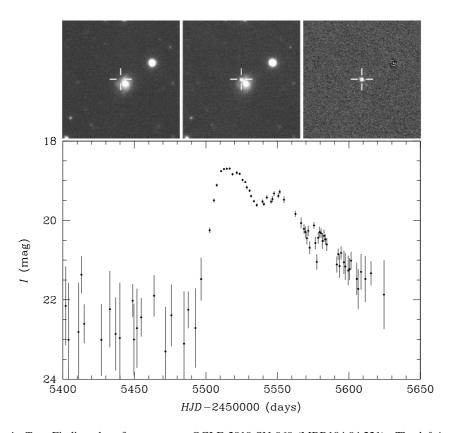


Fig. 4. *Top:* Finding chart for supernova OGLE-2010-SN-060 (MBR104.04.221). The *left image* shows the galaxy before the SN explosion, the *middle image* shows the SN at its peak (marked with cross hairs), and the *right image* shows the difference image. The SN is located 3."0 away from a spiral galaxy. The image covers $60'' \times 60''$. *Bottom:* OGLE-IV light curve for OGLE-2010-SN-060. It peaked at I = 18.69 mag on 2010, November 14. The shape of the light curve resembles that of SN Type Ia.

In this study we were interested in finding "all plausible" SNe and transients that would allow us to calibrate our future automatic or semi-automatic pipelines. We found 116 transients (three in overlapping fields) in the standard database and 20 in the new database, of which three were present in the standard database at slightly shifted positions. Often an extended galaxy is split into many "point" sources and the new detection is too far (>0.5) from any of the "point" sources to be recognized as an object from the standard database. Such an exploding SN

then affects several nearby sources from the standard database leading to "ghost" variables adjacent to the real variable source. There were 249 such ghost variables. The real variables were recognized by their location on the difference images. After inspecting the light curves we were left with 128 plausible SNe and two foreground dwarf novae (Table 1) based on the light curve shapes. Two spectacular SNe are presented in Figs. 3 and 4, while light curves for basic SN types and two dwarf novae are shown in Fig. 5. Out of 128 galaxies hosting plausible SNe, four have mid-infrared colors consistent with an AGN (see Section 4 for details). These four transients are faint, but two light curves seem to be consistent with SNe and have flat light curves in the present 2012/2013 OGLE-IV season, so we left them on our list of SNe. We removed from that list the two objects that showed further variability in 2012. The remaining light curves were mainly artifacts created by bright stars (moving/rotating spikes), other artifacts associated with variable stars or were caused by photometric problems.

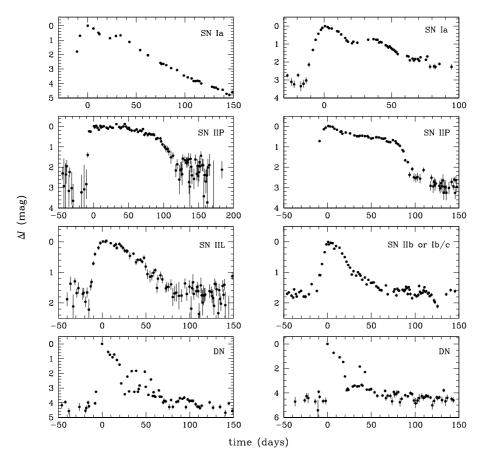


Fig. 5. OGLE-IV light curves for SNe (*three upper rows*) and dwarf novae (*bottom row*). Plausible SN types are based on the light curve shape only and are marked inside panels.

8 A.A.

T a b l e 1

OGLE-IV Transients from the OGLE-IV Magellanic Bridge Data

ID	OGLE-IV Object No	RA J2000.0	DEC J2000.0	T _{max} HJD [days]	I* Imag Imag]	Rem.
OGLE-2010-SN-002	MBR102.19.2254	01 ^h 54 ^m 28.68	-72°17′09″5	245 5378	19.77	G
OGLE-2010-SN-003	MBR110.22.1291	02h04m01s45	$-75^{\circ}21'08''2$	245 5380	20.12	G
OGLE-2010-SN-004	MBR112.03.727	02h24m29s34	$-72^{\circ}57'51''3$	245 5387	20.38	_
OGLE-2010-SN-005	MBR128.28.1045	03h11m25s82	-72°32′31″8	245 5391	18.68	G
OGLE-2010-SN-006	MBR111.14.313	02 ^h 16 ^m 14.06	$-71^{\circ}28'23''7$	245 5404	20.34	Α
OGLE-2010-SN-007	MBR125.01.1359	03 ^h 10 ^m 39 ^s 36	$-76^{\circ}38'50''9$	245 5404	20.37	_
OGLE-2010-SN-008	MBR144.22.109	03h58m37s67	$-74^{\circ}59'20''6$	245 5404	17.84	G
OGLE-2010-SN-009	MBR118.29.422	02h38m26s47	$-72^{\circ}41'02''4$	245 5405	19.92	G
OGLE-2010-SN-010	MBR122.13.1895	02h50m52s18	$-72^{\circ}35'12''5$	245 5410	20.54	_
OGLE-2010-SN-011	MBR112.20.302	02h23m08885	$-72^{\circ}27'20''_{\cdot}8$	245 5413	19.71	G
OGLE-2010-SN-012	MBR106.04.582	02h06m12s26	$-71^{\circ}09'50''1$	245 5415	19.66	G
OGLE-2010-SN-013	MBR115.29.673	02h25m25s19	$-75^{\circ}49'02''4$	245 5415	20.52	_
OGLE-2010-SN-014	MBR109.31.2418	02h00m52s95	$-73^{\circ}48'13''1$	245 5427	19.60	G
OGLE-2010-SN-015	MBR142.18.476	03h57m18s30	$-72^{\circ}29'51''9$	245 5431	20.53	_
OGLE-2010-SN-016	MBR125.26.1840	03 ^h 10 ^m 47 ^s 45	$-75^{\circ}43'38''6$	245 5435	21.11	_
OGLE-2010-SN-017	MBR110.08.1348	02 ^h 16 ^m 55 ^s 45	$-75^{\circ}37'04''9$	245 5436	21.14	G
OGLE-2010-SN-018	MBR135.03.572	03h39m40s72	$-76^{\circ}43'06''0$	245 5436	20.25	_
OGLE-2010-SN-019	MBR113.05.899	02h21m36s62	$-74^{\circ}11'30''2$	245 5438	20.23	G
OGLE-2010-SN-020	MBR131.08.1684	03h27m34s72	$-71^{\circ}18'44''2$	245 5444	20.11	G
OGLE-2010-SN-021	MBR102.07.858	01 ^h 44 ^m 43.87	-73°03′36″5	245 5445	19.52	G
OGLE-2010-SN-022	MBR108.15.690	01 ^h 59 ^m 57 ^s 91	$-73^{\circ}23'34''0$	245 5445	21.11	_
OGLE-2010-SN-023	MBR115.04.680	02h24m59s23	-76°47′15″9	245 5446	20.29	G
OGLE-2010-SN-024	MBR121.21.889	02h50m29s28	$-71^{\circ}01'31''0$	245 5446	20.00	G
OGLE-2010-SN-025	MBR142.03.946	03h53m50s18	$-72^{\circ}57'50''4$	245 5449	18.36	_
OGLE-2010-SN-026	MBR113.02.1083	02h28m08s57	$-74^{\circ}05'12''1$	245 5450	19.24	G
OGLE-2010-SN-027	MBR121.32.1621	02h44m38s05	$-70^{\circ}42'39''7$	245 5450	20.23	_
OGLE-2010-SN-028	MBR125.30.1229	03h00m36s10	$-75^{\circ}37'36''5$	245 5450	20.23	G
OGLE-2010-SN-029	MBR103.06.2532	01h43m44s64	$-74^{\circ}04'44''7$	245 5452	19.38	G
OGLE-2010-SN-030	MBR117.30.14N	02h35m04s98	-71°28′45″8	245 5462	19.36	G
OGLE-2010-SN-031	MBR136.27.269	03h39m20s40	$-70^{\circ}15'14''2$	245 5465	19.95	G
OGLE-2010-SN-032	MBR133.26.541	03h31m45s13	$-73^{\circ}19'29''0$	245 5468	20.62	_
OGLE-2010-SN-033	MBR118.27.32N	02h42m30s47	$-72^{\circ}31'23''4$	245 5469	19.17	G
OGLE-2010-SN-034	MBR109.25.2848	01h56m44s15	$-74^{\circ}07'16\rlap.{''}4$	245 5470	20.10	G
OGLE-2010-SN-035	MBR111.07.1246	02 ^h 14 ^m 38.79	$-71^{\circ}41'11''8$	245 5471	20.57	_
OGLE-2010-SN-036	MBR117.21.816	02h35m27s64	$-71^{\circ}43'29''1$	245 5476	20.36	G
OGLE-2010-SN-037	MBR108.29.613	02h06m41s18	$-72^{\circ}46'22''_{\cdot}4$	245 5481	18.41	G
OGLE-2010-SN-038	MBR115.06.597	02h19m15s00	$-76^{\circ}46'56''5$	245 5481	19.60	G
OGLE-2010-SN-039	MBR122.08.1171	03h00m49s14	$-72^{\circ}34'35''9$	245 5481	19.39	_
OGLE-2010-SN-040	MBR145.22.290	04h03m44s04		245 5484	19.62	G
OGLE-2010-SN-041	MBR138.26.198	03h44m25s87	-72°40′30″3	245 5485	20.23	G
OGLE-2010-SN-042	MBR142.15.1583	03h45m16s38		245 5485	19.35	G
OGLE-2010-SN-043	MBR144.27.1885	04 ^h 06 ^m 36 ^s 14	-74°25′20″6	245 5485	20.43	_
OGLE-2010-SN-044	MBR123.27.710	02h59m44s89		245 5491	17.29	G
OGLE-2010-SN-045	MBR130.18.1249	03h25m41s43	-75°21′51″1	245 5492	20.63	G
OGLE-2010-SN-046	MBR102.21.2068	01 ^h 49 ^m 26 ^s 92	$-72^{\circ}17'38\rlap.{''}9$	245 5493	19.97	G
OGLE-2010-SN-047	MBR136.26.177	03 ^h 40 ^m 55 ^s .79	$-70^{\circ}18'18''1$	245 5494	19.76	G

Table 1
Continued

ID	OGLE-IV Object No	RA J2000.0	DEC J2000.0	T _{max} HJD [days]	I* [mag]	Rem.
OGLE-2010-SN-048	MBR100.04.859	01 ^h 52 ^m 17 ^s .85	70026/57//1	245 5497	20.18	G
OGLE-2010-SN-049	MBR142.28.339		$-70^{\circ}30^{\circ}37.1$ $-72^{\circ}11'36''3$	245 5498	19.95	G
OGLE-2010-SN-050	MBR141.25.790		$-72^{\circ}11^{\circ}30.3$ $-71^{\circ}05'11.''9$	245 5500	20.51	G
OGLE-2010-SN-051	MBR135.30.1493		$-75^{\circ}39'37''0$	245 5503	20.51	U
OGLE-2010-SN-051	MBR143.14.123	03 ^h 50 ^m 45.59		245 5504	19.61	G
OGLE-2010-SN-053	MBR123.11.143		$-74^{\circ}01'59''6$	245 5507	18.73	
OGLE-2010-SN-054	MBR117.28.373		$-71^{\circ}29'21\rlap.{''}6$	245 5508	21.32	- G
OGLE-2010-SN-055	MBR136.03.1063	02 38 28.17 03 ^h 37 ^m 55.82		245 5508	19.61	G
OGLE-2010-SN-056	MBR119.27.1327	02 ^h 44 ^m 27 ^s .13		245 5509	19.81	G
OGLE-2010-SN-057	MBR104.30.352	02 44 27.13 01 ^h 46 ^m 19 ^s 21		245 5510	19.57	U
OGLE-2010-SN-058	MBR131.02.538	03 ^h 25 ^m 13.62		245 5515	20.59	_
OGLE-2010-SN-059	MBR127.11.262	03 ^h 07 ^m 59 ^s .86		245 5516	18.44	- G
OGLE-2010-SN-060	MBR104.04.221		$-72^{\circ}32'47''3$	245 5517	18.69	G
OGLE-2010-SN-061	MBR106.31.909	$01^{48} 24.30$ $02^{h}01^{m}52.33$		245 5526	19.71	G
OGLE-2010-SN-062	MBR108.27.33N	$02^{\text{h}}10^{\text{m}}18.20$		245 5531	17.61	U
OGLE-2010-SN-063	MBR119.02.638	02 ^h 44 ^m 52 ^s 44		245 5533	19.98	G
OGLE-2010-SN-064	MBR106.06.328		$-74^{\circ}16'44''_{\cdot}6$	245 5534	20.42	G
OGLE-2010-SN-065	MBR144.26.1005		$-71^{\circ}10^{\circ}44.0$ $-74^{\circ}28'12''0$	245 5545	19.42	G
OGLE-2010-SN-066	MBR131.05.1464	$04^{\circ}08^{\circ}12.30$ $03^{\circ}18^{\circ}01.95$		245 5547	19.42	U
OGLE-2010-SN-067	MBR100.03.953	$01^{h}52^{m}47.44$		245 5548	20.49	G
OGLE-2010-SN-067 OGLE-2010-SN-068	MBR116.13.532	$01^{\circ}32^{\circ}47.44$ $02^{h}34^{m}10.79$		245 5550	18.54	G
OGLE-2010-SN-069	MBR119.30.63N	02 34 10.79 02h39m27s11		245 5552	19.57	G
OGLE-2010-SN-069 OGLE-2010-SN-070	MBR137.27.698		$-73^{\circ}49^{\circ}23.0$ $-71^{\circ}26'13''6$	245 5554	19.57	G
OGLE-2010-SN-070	MBR127.23.18N		$-71^{\circ}44'14''4$	245 5557	18.80	G
OGLE-2010-SN-071	MBR131.28.564	$03^{\circ}02^{\circ}23.69$ $03^{\circ}22^{\circ}49.56$		245 5557	20.07	G
OGLE-2010-SN-072	MBR101.23.216	03 22 49.30 01 ^h 47 ^m 38.12		245 5563	19.42	G
OGLE-2011-SN-007	MBR135.32.2073N	03 ^h 31 ^m 31 ^s 90		245 5579	19.42	G
OGLE-2011-SN-009	MBR123.32.2468N	1		245 5582	17.80	G
OGLE-2011-SN-009 OGLE-2011-SN-010	MBR129.25.1197N			245 5592	18.49	G
OGLE-2011-SN-010	MBR109.02.53N	$03^{\circ}02^{\circ}39.90$ $02^{h}11^{m}44.30$		245 5593	17.67	G
OGLE-2011-SN-011	MBR138.04.49N	02^{11} 44.30 $03^{h}38^{m}24.06$		245 5596	18.77	G
OGLE-2011-SN-012	MBR115.24.75N		$-76^{\circ}03'06''0$	245 5608	18.39	G
OGLE-2011-SN-013	MBR100.30.381		$-69^{\circ}40'13''0$	245 5760	20.08	G
OGLE-2011-SN-014	MBR112.29.656	$02^{h}22^{m}46.39$		245 5760	19.88	G
OGLE-2011-SN-016	MBR121.06.52N	02 22 40.39 02 ^h 47 ^m 17.33		245 5761	18.58	U
OGLE-2011-SN-017	MBR127.17.641	02 47 17.33 03 ^h 13 ^m 27.68		245 5785	19.13	G
	MBR123.22.567N	$03^{\circ}13^{\circ}27.08$ $02^{\circ}53^{\circ}17.38$		245 5788	18.50	G
OGLE-2011-SN-019			$-73^{\circ}42^{\circ}34.3$ $-71^{\circ}48'25''.7$	245 5799		G
	MBR133.24.403	02 43 34.00 03 ^h 19 ^m 09 ^s .15		245 5804	21.28	G
OGLE-2011-SN-021	MBR141.24.965		$-73^{\circ}43^{\circ}30.8$ $-71^{\circ}07'56.4$	245 5804	19.88	G
OGLE-2011-SN-021 OGLE-2011-SN-022	MBR114.20.214		$-71^{\circ}07^{\circ}36.4$ $-74^{\circ}56'55''0$	245 5808	20.30	
OGLE-2011-SN-022	MBR116.17.1214		$-70^{\circ}27'39''0$	245 5811	20.30	JA
OGLE-2011-SN-023	MBR110.05.116	$02^{42} 39.19$ $02^{h}04^{m}10^{s}92$		245 5811	20.30	G
OGLE-2011-SN-024 OGLE-2011-SN-025	MBR117.22.662	02 04 10:92 02h33m32s70		245 5812	20.37	G
OGLE-2011-SN-025	MBR126.30.875		$-70^{\circ}05'25''0$	245 5812	19.81	G
OGLE-2011-SN-026 OGLE-2011-SN-027	MBR130.05.1170		$-76^{\circ}03^{\prime}23.0$ $-76^{\circ}02^{\prime}45.0$	245 5812	19.81	G
OGLE-2011-3N-02/	1/11.CU.UC17/DIM	05 15 11:01	-70 02 43.0	243 3812	17.77	U

Table 1
Concluded

Object No J2000.0 J2000.0 HJD [days] [mag] OGLE-2011-SN-028 MBR130.01.1341 03h25m49%60 -76°01′41″.1 245 5813 20.26 G OGLE-2011-SN-029 MBR145.32.271 03h59m48*72 -71°33′27″.4 245 5817 20.73 G OGLE-2011-SN-030 MBR102.16.792 01h40m52*31 -72°43′18″.7 245 5830 20.00 G OGLE-2011-SN-031 MBR144.32.438 03h54m49%04 -74°32′55″.6 245 5833 20.41 G OGLE-2011-SN-033 MBR131.30.1305 03h18m26*34 -70°44′07″.1 245 5841 20.51 G OGLE-2011-SN-033 MBR121.29.882 02h50m18*34 -70°52′25″.8 245 5842 20.12 G OGLE-2011-SN-035 MBR122.20.1109 02h53m28*21 -72°19′55″.7 245 5845 19.94 G OGLE-2011-SN-039 MBR123.04.1169 03h21m24*93 -72°56′09″.5 245 5865 20.15 G OGLE-2011-SN-040 MBR118.10.1378 02h41m49*51 -73°09′25″.1 245 5865 20.31 G
OGLE-2011-SN-029 MBR145.32.271 03h59m48*72 -71°33′27."4 245 5817 20.73 G OGLE-2011-SN-030 MBR102.16.792 01h40m52\(^{\frac{1}{2}}\)31 -72°43′18."7 245 5830 20.00 G OGLE-2011-SN-031 MBR144.32.438 03h54m49\(^{\frac{1}{2}}\)40 -74°32′55″6 245 5833 20.34 G OGLE-2011-SN-032 MBR102.08.2592 01h58m11\(^{\frac{1}{2}}\)17 -72°32′04."0 245 5839 20.41 G OGLE-2011-SN-033 MBR131.30.1305 03h18m26\(^{\frac{1}{2}}\)34 -70°44′07."1 245 5841 20.51 G OGLE-2011-SN-034 MBR121.29.882 02h50m18\(^{\frac{1}{2}}\)36 -70°44′07."1 245 5842 20.12 G OGLE-2011-SN-035 MBR126.20.189 03h08m05\(^{\frac{1}{2}}\)070°38′26″9 245 5842 20.12 G OGLE-2011-SN-036 MBR122.20.1109 02h53m23\(^{\frac{1}{2}}\)21 -72°19′55."7 245 5845 19.64 G OGLE-2011-SN-037 MBR123.02.1141 02h59m13\(^{\frac{1}{2}}\)85 -74°11′35."7 245 5866 20.15 G OGLE-2011-SN-038 MBR132.04.1169 03h21m24\(^{\frac{1}{2}}\)93 -72°56′09′5. 245 5863 20.30 - OGLE-2011-SN-039 MBR137.13.246N 03h34m02\(^{\frac{1}{2}}\)19 -72°09′25."1 245 5865 19.11 G OGLE-2011-SN-040 MBR118.10.1378 02h41m49\(^{\frac{1}{2}}\)19 -72°09′25."1 245 5866 20.31 G OGLE-2011-SN-041 MBR107.04.1444 02h05\(^{\frac{1}{2}}\)1875 -72°16′28″4 245 5870 20.54 G OGLE-2011-SN-043 MBR119.03.957 02h43m47\(^{\frac{1}{2}}\)59 -72°16′28″4 245 5871 20.09 G OGLE-2011-SN-044 MBR106.29.211 02h06\(^{\frac{1}{2}}\)375 -72°16′28″4 245 5874 19.63 G OGLE-2011-SN-045 MBR126.30.805 03h03\(^{\frac{1}{2}}\)306\(^{\frac{1}{2}}\)3078 245 5886 20.58 G OGLE-2011-SN-046 MBR138.23.558 03h03\(^{\frac{1}{2}}\)1875 -72°55′18″8 245 5874 19.63 G OGLE-2011-SN-044 MBR106.29.211 02h06\(^{\frac{1}{2}}\)3873 -72°38′51″9 245 5889 19.97 G OGLE-2011-SN-045 MBR128.30.1799 03h05\(^{\frac{1}{2}}\)4873 -72°38′51″9 245 5889 19.97 G OGLE-2011-SN-045 MBR128.30.1799 03h05\(^{\frac{1}{2}}\)4775 -72°55′18″8 245 5874 19.63 G OGLE-2011-SN-045 MBR128.30.1799 03h05\(^{\frac{1}{2}}\)33m105\(^{\frac{1}{2}}\)475 -72°06′25″1. 245 5889 19.09 G OGLE-2011-SN-045 MBR134.04.906 03h31\(^{\frac{1}{2}}\)275 06′55″1 245 5890 19.09 G OGLE-2011-SN-053 MBR134.04.906 03h31\(^{\frac{1}{2}}\)275 06′55″1 245
OGLE-2011-SN-029 MBR145.32.271 03h59m48872 -71°33′27.″4 245 5817 20.73 G OGLE-2011-SN-030 MBR102.16.792 01h40m52\(^{\frac{1}{2}}\)31 -72°43′18.″7 245 5830 20.00 G OGLE-2011-SN-031 MBR144.32.438 03h54m40\(^{\frac{1}{2}}\)60 -74°32′55″6 245 5833 20.34 G OGLE-2011-SN-033 MBR102.08.2592 01h58m11\(^{\frac{1}{2}}\)17 -72°32′04.″0 245 5839 20.41 G OGLE-2011-SN-033 MBR131.30.1305 03h18m26\(^{\frac{1}{2}}\)34 -70°44′07″1 245 5839 20.41 G OGLE-2011-SN-034 MBR121.29.882 02h50m18\(^{\frac{1}{2}}\)36°34 -70°44′07″1 245 5841 20.51 G OGLE-2011-SN-035 MBR121.29.882 02h50m18\(^{\frac{1}{2}}\)36°34 -70°52′25″8 245 5842 20.12 G OGLE-2011-SN-036 MBR122.20.1109 02h53m23\(^{\frac{1}{2}}\)21 -72°19′55″7 245 5845 19.64 G OGLE-2011-SN-037 MBR123.02.1141 02h59m13\(^{\frac{1}{2}}\)36°34 -70°19′55″7 245 5865 20.15 G OGLE-2011-SN-038 MBR132.04.1169 03h21m24\(^{\frac{1}{2}}\)93 -72°56′09″5 245 5863 20.30 - OGLE-2011-SN-039 MBR137.13.246N 03h34m02\(^{\frac{1}{2}}\)94 -72°09′25″1 245 5865 20.11 G OGLE-2011-SN-040 MBR118.10.1378 02h41m49\(^{\frac{1}{2}}\)95 -72°09′25″1 245 5866 20.31 G OGLE-2011-SN-041 MBR106.29.11 02h06m31\(^{\frac{1}{2}}\)75 -72°16′28″4 245 5871 20.09 G OGLE-2011-SN-044 MBR106.29.211 02h06m31\(^{\frac{1}{2}}\)95 -72°16′28″4 245 5874 20.12 G OGLE-2011-SN-045 MBR126.30.805 03h03m06\(^{\frac{1}{2}}\)86 -70°10′26″3 245 5886 20.58 G OGLE-2011-SN-046 MBR138.23.558 03h03m06\(^{\frac{1}{2}}\)86 -70°10′26″3 245 5874 19.63 G OGLE-2011-SN-044 MBR106.29.211 02h06m31\(^{\frac{1}{2}}\)95 -72°55′18″8 245 5874 19.63 G OGLE-2011-SN-045 MBR128.30.1799 03h05m44\(^{\frac{1}{2}}\)37 -72°38′51″1 245 5890 19.09 G OGLE-2011-SN-049 MBR128.30.1799 03h05m44\(^{\frac{1}{2}}\)37 -72°38′51″1 245 5890 19.09 G OGLE-2011-SN-049 MBR128.30.1799 03h05m44\(^{\frac{1}{2}}\)37 -72°38′51″1 245 5890 19.09 G OGLE-2011-SN-049 MBR128.30.1799 03h05m44\(^{\frac{1}{2}}\)37 -72°38′51″1 245 5890 19.09 G OGLE-2011-SN-045 MBR13.13.13.84 02h46m42\(^{\frac{1}{2}}\)57 -70°00′29″0 245 5880 20.58 G OGLE-2011-SN-053 MBR134.04.906 03h31m27\(^{\frac{1}{2}}\)88 -77°00′18″7 245 5990 1
OGLE-2011-SN-031 MBR144.32.438 03h54m49\$04 -74°32′55″.6 245 5833 20.34 G OGLE-2011-SN-032 MBR102.08.2592 01h58m11\$17 -72°32′04″.0 245 5839 20.41 G OGLE-2011-SN-033 MBR131.30.1305 03h18m26\$34 -70°44′07″.1 245 5841 20.51 G OGLE-2011-SN-034 MBR121.29.882 02h50m18\$34 -70°52′25″.8 245 5842 20.12 G OGLE-2011-SN-035 MBR126.20.189 03h08m05\$00 -70°38′26″.9 245 5842 19.94 G OGLE-2011-SN-036 MBR122.20.1109 02h53m23\$21 -72°19′55″.7 245 5845 19.64 G OGLE-2011-SN-037 MBR123.02.1141 02h59m13\$85 -74°11′35″.7 245 5856 20.15 G OGLE-2011-SN-038 MBR132.04.1169 03h21m24\$93 -72°56′09″.5 245 5863 20.30 - OGLE-2011-SN-039 MBR137.13.246N 03h34m02\$19 -72°09′25″.1 245 5865 19.11 G OGLE-2011-SN-040 MBR118.10.1378 02h41m49\$51 -73°09′12″.2 245 5866 20.31 G OGLE-2011-SN-041 MBR107.04.1444 02h05m13\$75 -72°16′28″.4 245 5870 20.54 G OGLE-2011-SN-042 MBR102.23.1484 01h45m17\$90 -72°15′32″.6 245 5871 20.09 G OGLE-2011-SN-044 MBR106.29.211 02h06m31\$94 -70°17′30″.8 245 5874 20.12 G OGLE-2011-SN-045 MBR126.30.805 03h03m06\$8 -70°10′26″.3 245 5874 19.83 G OGLE-2011-SN-046 MBR138.33.558 03h03m06\$8 -70°10′26″.3 245 5874 19.83 G OGLE-2011-SN-048 MBR138.23.558 03h03m06\$8 -70°10′26″.3 245 5874 19.83 G OGLE-2011-SN-049 MBR138.23.558 03h03m06\$8 -70°10′26″.3 245 5874 19.83 G OGLE-2011-SN-048 MBR138.23.558 03h03m06\$8 -70°10′26″.3 245 5874 19.83 G OGLE-2011-SN-049 MBR126.30.805 03h03m06\$8 -70°10′26″.3 245 5874 19.83 G OGLE-2011-SN-049 MBR126.20.211 01h53m29\$05 -73°06′55″.1 245 5879 19.87 G OGLE-2011-SN-049 MBR126.30.806 03h31m27\$83 -75°24′23″.1 245 5890 19.09 G OGLE-2011-SN-049 MBR134.04.906 03h31m27\$83 -75°24′23″.1 245 5890 19.09 G OGLE-2011-SN-050 MBR134.04.906 03h31m27\$83 -75°24′23″.1 245 5890 19.09 G OGLE-2011-SN-050 MBR131.3.276N 02h46m42\$15 -70°40′18″.7 245 5910 20.39 G OGLE-2011-SN-054 MBR102.15.317 01h44m38\$46 -72°42′46″.6 245 5929 20.75 G OGLE-2011-SN-054 MBR102.15.317 01h44m38\$46 -72°42′46″.6 245 5929 20.75 G OGLE-2012-SN-055 MBR127.02.1343 03h09m49\$04 -72°15′18″.9 245 5938 20.00 G
OGLE-2011-SN-032 MBR102.08.2592 01h58m11\$17 -72°32′04″.0 245 5839 20.41 G OGLE-2011-SN-033 MBR131.30.1305 03h18m26\$34 -70°44′07″.1 245 5841 20.51 G OGLE-2011-SN-034 MBR121.29.882 02h50m18\$34 -70°52′25″.8 245 5842 20.12 G OGLE-2011-SN-035 MBR126.20.189 03h08m05\$00 -70°38′26″.9 245 5842 19.94 G OGLE-2011-SN-036 MBR122.20.1109 02h53m23\$21 -72°19′55″.7 245 5845 19.64 G OGLE-2011-SN-037 MBR123.02.1141 02h59m13\$85 -74°11′35″.7 245 5865 20.15 G OGLE-2011-SN-038 MBR132.04.1169 03h21m24\$93 -72°56′09″.5 245 5863 20.30 - OGLE-2011-SN-039 MBR137.13.246N 03h34m02\$19 -72°09′25″.1 245 5865 19.11 G OGLE-2011-SN-040 MBR118.10.1378 02h41m49\$51 -73°09′12″.2 245 5866 20.31 G OGLE-2011-SN-041 MBR107.04.1444 02h05m13\$75 -72°16′28″.4 245 5870 20.54 G OGLE-2011-SN-042 MBR102.23.1484 01h45m17\$90 -72°01′28″.4 245 5870 20.54 G OGLE-2011-SN-043 MBR119.03.957 02h43m47\$68 -74°43′18″.6 245 5871 18.03 G OGLE-2011-SN-044 MBR106.29.211 02h06m31\$94 -70°17′30″.8 245 5874 20.12 G OGLE-2011-SN-045 MBR126.30.805 03h03m06\$86 -70°10′26″.3 245 5874 19.63 G OGLE-2011-SN-046 MBR138.23.558 03h33m19\$54 -72°55′18″.8 245 5874 19.83 G OGLE-2011-SN-048 MBR122.26.1156 02h59m04\$47 -72°00′29″.0 245 5890 19.09 G OGLE-2011-SN-050 MBR134.04.906 03h31m27\$83 -75°24′23″.1 245 5890 19.09 G OGLE-2011-SN-050 MBR131.3.276N 02h23m25\$06 -76°27′53″.3 245 5910 17.91 G OGLE-2011-SN-055 MBR131.3.276N 02h23m25\$06 -76°27′53″.3 245 5910 17.91 G OGLE-2011-SN-055 MBR131.0.94 02h46m42515 -70°40′18″.7 245 5910 20.39 G OGLE-2011-SN-053 MBR139.27.895 03h48m47\$87 -73°48′08″.8 245 5925 19.31 - OGLE-2012-SN-053 MBR139.27.895 03h48m47\$87 -73°48′08″.8 245 5925 19.31 - OGLE-2012-SN-054 MBR120.19.1297 02h49m20\$06 -75°24′09″.3 245 5938 20.00 G
OGLE-2011-SN-033 MBR131.30.1305 03h18m26834 -70°44′07″.1 245 5841 20.51 G OGLE-2011-SN-034 MBR121.29.882 02h50m18834 -70°52′25″.8 245 5842 20.12 G OGLE-2011-SN-035 MBR126.20.189 03h08m05800 -70°38′26″.9 245 5842 19.94 G OGLE-2011-SN-036 MBR122.20.1109 02h53m23821 -72°19′55″.7 245 5845 19.64 G OGLE-2011-SN-037 MBR123.02.1141 02h59m13885 -74°11′35″.7 245 5856 20.15 G OGLE-2011-SN-038 MBR132.04.1169 03h21m24893 -72°56′09″.5 245 5863 20.30 - OGLE-2011-SN-039 MBR137.13.246N 03h34m02819 -72°09′25″.1 245 5865 19.11 G OGLE-2011-SN-040 MBR118.10.1378 02h41m49851 -73°09′12″.2 245 5866 20.31 G OGLE-2011-SN-041 MBR107.04.1444 02h05m13875 -72°16′28″.4 245 5870 20.54 G OGLE-2011-SN-042 MBR102.23.1484 01h45m17890 -72°15′32″.6 245 5871 20.09 G OGLE-2011-SN-043 MBR119.03.957 02h43m47868 -74°43′18″.6 245 5871 20.09 G OGLE-2011-SN-044 MBR106.29.211 02h06m31894 -70°10′26″.3 245 5874 20.12 G OGLE-2011-SN-046 MBR138.23.558 03h33m1984 -70°10′26″.3 245 5874 19.63 G OGLE-2011-SN-048 MBR102.02.911 01h53m29805 -73°06′55″.1 245 5886 20.58 G OGLE-2011-SN-049 MBR122.26.1156 02h59m04844 -72°00′29″.0 245 5880 20.58 G OGLE-2011-SN-050 MBR134.04.906 03h31m27883 -75°24′23″.1 245 5906 18.80 G OGLE-2011-SN-051 MBR115.13.276N 02h49m2884 -72°55′18″.8 245 5929 20.75 G OGLE-2011-SN-053 MBR121.3.1.984 02h46m42815 -70°40′18″.7 245 5910 20.39 G OGLE-2011-SN-053 MBR120.15.317 01h44m38846 -72°42′46″.6 245 5929 20.75 G OGLE-2012-SN-055 MBR121.3.1.984 02h49m20806 -75°24′29″.3 245 5938 19.94 G OGLE-2012-SN-055 MBR121.3.1.984 02h49m20806 -75°24′29″.3 245 5938 19.94 G OGLE-2012-SN-055 MBR121.3.1.984 02h49m20806 -75°24′29″.3 245 5938 19.94 G OGLE-2012-SN-055 MBR127.02.1343 03h09m49804 -72°15′18″.9 245 5938 20.00 G
OGLE-2011-SN-034 MBR121.29.882 02h50m18s34 -70°52'25''.8 245 5842 20.12 G OGLE-2011-SN-035 MBR126.20.189 03h08m05s00 -70°38'26''.9 245 5842 19.94 G OGLE-2011-SN-036 MBR122.20.1109 02h53m23s21 -72°19'55''.7 245 5845 19.64 G OGLE-2011-SN-037 MBR123.02.1141 02h59m13s85 -74°11'35''.7 245 5856 20.15 G OGLE-2011-SN-038 MBR132.04.1169 03h21m24s93 -72°56'09''.5 245 5863 20.30 - OGLE-2011-SN-039 MBR137.13.246N 03h34m02s19 -72°09'25''.1 245 5865 19.11 G OGLE-2011-SN-040 MBR118.10.1378 02h41m49s51 -73°09'12''.2 245 5866 20.31 G OGLE-2011-SN-041 MBR107.04.1444 02h05m13s75 -72°16'28''.4 245 5870 20.54 G OGLE-2011-SN-042 MBR102.23.1484 01h45m17s90 -72°15'32''.6 245 5871 20.09 G OGLE-2011-SN-044 MBR103.957 02h43m47s68 -74°43'18''.6 245 5871 20.09 G OGLE-2011-SN-045 MBR126.30.805 03h03m06886 -70°10'26''.3 245 5874 20.12 G OGLE-2011-SN-046 MBR138.23.558 03h33m19s4 -70°17'30''.8 245 5874 19.63 G OGLE-2011-SN-048 MBR102.02.911 01h53m29s05 -73°06'55''.1 245 5886 20.58 G OGLE-2011-SN-049 MBR122.26.1156 02h59m04s44 -72°01'29''.0 245 5886 20.58 G OGLE-2011-SN-050 MBR134.04.906 03h31m27s83 -75°24'23''.1 245 5906 18.80 G OGLE-2011-SN-051 MBR115.13.276N 02h46m42s15 -70°40'18''.7 245 5910 20.39 G OGLE-2011-SN-053 MBR121.31.984 02h46m42s15 -70°40'18''.7 245 5910 20.39 G OGLE-2011-SN-053 MBR121.31.984 02h46m42s15 -70°40'18''.7 245 5929 20.75 G OGLE-2012-SN-055 MBR120.15.317 01h44m38s46 -72°42'46''.6 245 5929 20.75 G OGLE-2012-SN-055 MBR121.31.984 02h49m20s06 -75°24'29''.3 245 5938 19.94 G OGLE-2012-SN-055 MBR121.31.987 02h49m20s06 -75°24'29''.3 245 5938 20.00 G
OGLE-2011-SN-035 MBR126.20.189 03\$^08\$^05\$^00 -70\$^38'26".9 245 5842 19.94 G OGLE-2011-SN-036 MBR122.20.1109 02\$^53\$^323\$^21 -72\$^19'55".7 245 5845 19.64 G OGLE-2011-SN-037 MBR123.02.1141 02\$^59\$^m13\$^85 -74\$^11'35".7 245 5856 20.15 G OGLE-2011-SN-038 MBR132.04.1169 03\$^12\$^124\$^93 -72\$^56'09".5 245 5863 20.30 - OGLE-2011-SN-039 MBR137.13.246N 03\$^34\$^m02\$^19 -72\$^09'25".1 245 5865 19.11 G OGLE-2011-SN-040 MBR118.10.1378 02\$^44\$^14\$^49\$^51 -73\$^09'12".2 245 5866 20.31 G OGLE-2011-SN-041 MBR107.04.1444 02\$^405\$^m13\$^75 -72\$^16'28".4 245 5870 20.54 G OGLE-2011-SN-042 MBR102.23.1484 01\$^45\$^m17\$^90 -72\$^15'32".6 245 5871 20.09 G OGLE-2011-SN-043 MBR119.03.957 02\$^43\$^m47\$^68 -74\$^43'18".6 245 5871 18.03 G OGLE-2011-SN-044 MBR106.29.211 02\$^406\$^m31\$^94 -70\$^17'30".8 245 5874 20.12 G OGLE-2011-SN-045 MBR126.30.805 03\$^403\$^m06\$^86 -70\$^10'26".3 245 5874 19.63 G OGLE-2011-SN-046 MBR138.23.558 03\$^33\$^m19\$^54 -72\$^55'18".8 245 5874 19.83 G OGLE-2011-SN-047 MBR102.02.911 01\$^53\$^29\$^05 -73\$^06'55".1 245 5879 19.87 G OGLE-2011-SN-049 MBR128.30.1799 03\$^05\$^m44\$^73 -72\$^38'51".9 245 5886 20.58 G OGLE-2011-SN-050 MBR134.04.906 03\$^31\$^m27\$^83 -75\$^24'23".1 245 5906 18.80 G OGLE-2011-SN-051 MBR151.3.276N 02\$^23\$^25\$^06 -76\$^27'53".3 245 5910 17.91 G OGLE-2011-SN-052 MBR121.31.984 02\$^46\$^42\$^15 -70\$^40'18".7 245 5910 20.39 G OGLE-2011-SN-053 MBR139.27.895 03\$^48\$^m47\$^87 -73\$^48'08".8 245 5938 19.94 G OGLE-2012-SN-055 MBR120.15.317 01\$^44\$^m38\$^46 -72\$^24'24'6".6 245 5938 20.00 G
OGLE-2011-SN-036 MBR122.20.1109 02h53m23\cdot 21 - 72\cdot 019'55\cdot 7 245 5845 19.64 G OGLE-2011-SN-037 MBR123.02.1141 02h59m13\cdot 85 - 74\cdot 11'35\cdot 7 245 5856 20.15 G OGLE-2011-SN-038 MBR132.04.1169 03h21m24\cdot 9 3 - 72\cdot 56'09\cdot 5 245 5863 20.30 - OGLE-2011-SN-039 MBR137.13.246N 03h34m02\cdot 19 - 72\cdot 09'25\cdot 1 245 5865 19.11 G OGLE-2011-SN-040 MBR118.10.1378 02h41m49\cdot 51 - 73\cdot 09'12\cdot 2 245 5866 20.31 G OGLE-2011-SN-041 MBR107.04.1444 02h05m13\cdot 75 - 72\cdot 16'28\cdot 4 245 5870 20.54 G OGLE-2011-SN-042 MBR102.23.1484 01h45m17\cdot 90 - 72\cdot 15'32\cdot 6 245 5871 20.09 G OGLE-2011-SN-043 MBR119.03.957 02h43m47\cdot 86 - 74\cdot 43'18\cdot 6 245 5871 18.03 G OGLE-2011-SN-044 MBR106.29.211 02h06m31\cdot 94 - 70\cdot 17'30\cdot 8 245 5874 20.12 G OGLE-2011-SN-045 MBR126.30.805 03h03m06\cdot 86 - 70\cdot 10'26\cdot 3 245 5874 19.63 G OGLE-2011-SN-046 MBR138.23.558 03h33m19\cdot 54 - 72\cdot 55'12\cdot 8 245 5874 19.83 G OGLE-2011-SN-046 MBR102.02.911 01\cdot 53\cdot 29\cdot 50 - 73\cdot 6'55\cdot 1 245 5879 19.87 G OGLE-2011-SN-048 MBR122.26.1156 02h59m04\cdot 44 - 72\cdot 00'29\cdot 0 245 5890 19.09 G OGLE-2011-SN-050 MBR134.04.906 03\cdot 31\cdot 27\cdot 8 32\cdot 5890 19.09 G OGLE-2011-SN-051 MBR115.13.276N 02\cdot 23\cdot 25\cdot 6 - 76\cdot 27'53\cdot 3 245 5910 17.91 G OGLE-2011-SN-053 MBR121.31.984 02h46\cdot 42\cdot 15 - 70\cdot 40'18\cdot 7 245 5910 20.39 G OGLE-2011-SN-053 MBR139.27.895 03h48\cdot 47\cdot 8 - 72\cdot 24'24\cdot 6' 245 5925 19.31 - OGLE-2012-SN-053 MBR102.15.317 01\cdot 44\cdot 88\cdot 4 - 72\cdot 02'42'4\cdot 6' 245 5938 20.00 G OGLE-2012-SN-055 MBR127.02.1343 03\cdot 90\cdot 94\cdot 04 - 72\cdot 15'18\cdot 9 245 5938 20.00 G
OGLE-2011-SN-037 MBR123.02.1141 02 ^h 59 ^m 13 ^s .85 -74°11′35″.7 245 5856 20.15 G OGLE-2011-SN-038 MBR132.04.1169 03 ^h 21 ^m 24 ^s .93 -72°56′09″.5 245 5863 20.30 - OGLE-2011-SN-039 MBR137.13.246N 03 ^h 34 ^m 02 ^s .19 -72°09′25″.1 245 5865 19.11 G OGLE-2011-SN-040 MBR118.10.1378 02 ^h 41 ^m 49 ^s .51 -73°09′12″.2 245 5866 20.31 G OGLE-2011-SN-041 MBR107.04.1444 02 ^h 05 ^m 13 ^s .75 -72°16′28″.4 245 5870 20.54 G OGLE-2011-SN-042 MBR102.23.1484 01 ^h 45 ^m 17 ^s .90 -72°15′32″.6 245 5871 20.09 G OGLE-2011-SN-043 MBR119.03.957 02 ^h 43 ^m 47 ^s .68 -74°43′18″.6 245 5871 20.09 G OGLE-2011-SN-044 MBR106.29.211 02 ^h 06 ^m 31 ^s .94 -70°17′30″.8 245 5874 20.12 G OGLE-2011-SN-045 MBR126.30.805 03 ^h 03 ^m 06 ^s .86 -70°10′26″.3 245 5874 19.63 G OGLE-2011-SN-046 MBR138.23.558 03 ^h 33 ^m 19 ^s .54 -72°55′18″.8 245 5874 19.83 G OGLE-2011-SN-046 MBR102.02.911 01 ^h 53 ^m 29 ^s .05 -73°06′55″.1 245 5879 19.87 G OGLE-2011-SN-048 MBR128.30.1799 03 ^h 05 ^m 44 ^s .73 -72°38′51″.9 245 5886 20.58 G OGLE-2011-SN-049 MBR122.26.1156 02 ^h 59 ^m 04 ^s 44 -72°00′29″.0 245 5890 19.09 G OGLE-2011-SN-050 MBR134.04.906 03 ^h 31 ^m 27 ^s 83 -75°24′23″.1 245 5906 18.80 G OGLE-2011-SN-051 MBR115.13.276N 02 ^h 23 ^m 25 ^s 06 -76°27′53″.3 245 5910 17.91 G OGLE-2011-SN-052 MBR121.31.984 02 ^h 46 ^m 42 ^s 15 -70°40′18″.7 245 5910 20.39 G OGLE-2011-SN-053 MBR139.27.895 03 ^h 48 ^m 47 ^s 87 -73°48′08″.8 245 5925 19.31 - OGLE-2012-SN-053 MBR102.15.317 01 ^h 44 ^m 38 ^s 46 -72°42′46″.6 245 5929 20.75 G OGLE-2012-SN-054 MBR120.19.1297 02 ^h 49 ^m 20 ^s 06 -75°24′29″.3 245 5938 19.94 G OGLE-2012-SN-055 MBR127.02.1343 03 ^h 09 ^m 49 ^s 04 -72°15′18″.9 245 5938 20.00 G
OGLE-2011-SN-038 MBR132.04.1169 03h21m24s93 -72°56′09″5 245 5863 20.30 - OGLE-2011-SN-039 MBR137.13.246N 03h34m02s19 -72°09′25″1 245 5865 19.11 G OGLE-2011-SN-040 MBR118.10.1378 02h41m49s51 -73°09′12″2 245 5866 20.31 G OGLE-2011-SN-041 MBR107.04.1444 02h05m13s75 -72°16′28″.4 245 5870 20.54 G OGLE-2011-SN-042 MBR102.23.1484 01h45m17s90 -72°15′32″.6 245 5871 20.09 G OGLE-2011-SN-043 MBR119.03.957 02h43m47s68 -74°43′18″.6 245 5871 18.03 G OGLE-2011-SN-044 MBR106.29.211 02h06m31s94 -70°17′30″.8 245 5874 20.12 G OGLE-2011-SN-045 MBR126.30.805 03h03m06s86 -70°10′26″.3 245 5874 19.63 G OGLE-2011-SN-046 MBR138.23.558 03h33m19s54 -72°55′18″.8 245 5874 19.83 G OGLE-2011-SN-046 MBR102.02.911 01h53m29s05 -73°06′55″.1 245 5879 19.87 G OGLE-2011-SN-048 MBR128.30.1799 03h05m44s73 -72°38′51″.9 245 5886 20.58 G OGLE-2011-SN-049 MBR122.26.1156 02h59m04s44 -72°00′29″.0 245 5890 19.09 G OGLE-2011-SN-050 MBR134.04.906 03h31m27s83 -75°24′23″.1 245 5906 18.80 G OGLE-2011-SN-051 MBR115.13.276N 02h23m25s06 -76°27′53″.3 245 5910 17.91 G OGLE-2011-SN-053 MBR139.27.895 03h48m47s87 -73°48′08″.8 245 5925 19.31 - OGLE-2012-SN-053 MBR102.15.317 01h44m38s46 -72°42′46″.6 245 5929 20.75 G OGLE-2012-SN-054 MBR120.19.1297 02h49m20s06 -75°24′09″.3 245 5938 19.94 G OGLE-2012-SN-055 MBR127.02.1343 03h09m49s04 -72°15′18″.9 245 5938 20.00 G
$\begin{array}{cccccccccccccccccccccccccccccccccccc$
OGLE-2011-SN-040 MBR118.10.1378 02h41m49*51 -73°09′12″2 245 5866 20.31 G OGLE-2011-SN-041 MBR107.04.1444 02h05m13*75 -72°16′28″4 245 5870 20.54 G OGLE-2011-SN-042 MBR102.23.1484 01h45m17*90 -72°15′32″6 245 5871 20.09 G OGLE-2011-SN-043 MBR119.03.957 02h43m47*68 -74°43′18″6 245 5871 18.03 G OGLE-2011-SN-044 MBR106.29.211 02h06m31*94 -70°17′30″8 245 5874 20.12 G OGLE-2011-SN-045 MBR126.30.805 03h03m06*86 -70°10′26″3 245 5874 19.63 G OGLE-2011-SN-046 MBR138.23.558 03h33m19*54 -72°55′18″8 245 5874 19.83 G OGLE-2011-SN-047 MBR102.02.911 01h53m29*05 -73°06′55″.1 245 5879 19.87 G OGLE-2011-SN-048 MBR128.30.1799 03h05m44*73 -72°38′51″9 245 5886 20.58 G OGLE-2011-SN-049 MBR122.26.1156 02h59m04*44 -72°00′29″0 245 5890 19.09 G OGLE-2011-SN-050 MBR134.04.906 03h31m27*83 -75°24′23″.1 245 5906 18.80 G OGLE-2011-SN-051 MBR115.13.276N 02h23m25*06 -76°27′53″3 245 5910 17.91 G OGLE-2011-SN-053 MBR139.27.895 03h48m47*87 -73°48′08″8 245 5925 19.31 - OGLE-2012-SN-053 MBR102.15.317 01h44m38*46 -72°42′46″6 245 5929 20.75 G OGLE-2012-SN-054 MBR120.19.1297 02h49m20*06 -75°24′09″3 245 5938 19.94 G OGLE-2012-SN-055 MBR127.02.1343 03h09m49*04 -72°15′18″9 245 5938 20.00 G
$\begin{array}{cccccccccccccccccccccccccccccccccccc$
$\begin{array}{cccccccccccccccccccccccccccccccccccc$
$\begin{array}{cccccccccccccccccccccccccccccccccccc$
$\begin{array}{cccccccccccccccccccccccccccccccccccc$
OGLE-2011-SN-045 MBR126.30.805 $03^h03^m06^s$ 86 $-70^\circ10'26''3$ 245 5874 19.63 G OGLE-2011-SN-046 MBR138.23.558 $03^h33^m19^s$ 54 $-72^\circ55'18''8$ 245 5874 19.83 G OGLE-2011-SN-047 MBR102.02.911 $01^h53^m29^s$ 05 $-73^\circ06'55''.1$ 245 5879 19.87 G OGLE-2011-SN-048 MBR128.30.1799 $03^h05^m44^s$ 73 $-72^\circ38'51''.9$ 245 5886 20.58 G OGLE-2011-SN-049 MBR122.26.1156 $02^h59^m04^s$ 44 $-72^\circ00'29''.0$ 245 5890 19.09 G OGLE-2011-SN-050 MBR134.04.906 $03^h31^m27^s$ 83 $-75^\circ24'23''.1$ 245 5906 18.80 G OGLE-2011-SN-051 MBR115.13.276N $02^h23^m25^s$ 06 $-76^\circ27'53''.3$ 245 5910 17.91 G OGLE-2011-SN-052 MBR121.31.984 $02^h46^m42^s$ 15 $-70^\circ40'18''.7$ 245 5910 20.39 G OGLE-2011-SN-053 MBR139.27.895 $03^h48^m47^s$ 87 $-73^\circ48'08''.8$ 245 5925 19.31 $-$ OGLE-2012-SN-053 MBR102.15.317 $01^h44^m38^s$ 46 $-72^\circ42'46''.6$ 245 5929 20.75 G OGLE-2012-SN-054 MBR120.19.1297 $02^h49^m20^s$ 06 $-75^\circ24'09''.3$ 245 5938 19.94 OGLE-2012-SN-055 MBR127.02.1343 $03^h09^m49^s$ 04 $-72^\circ15'18''.9$ 245 5938 20.00 G
$\begin{array}{cccccccccccccccccccccccccccccccccccc$
$\begin{array}{cccccccccccccccccccccccccccccccccccc$
$\begin{array}{cccccccccccccccccccccccccccccccccccc$
$\begin{array}{cccccccccccccccccccccccccccccccccccc$
OGLE-2011-SN-050 MBR134.04.906 03h31m27.883 -75°24′23″.1 245 5906 18.80 G OGLE-2011-SN-051 MBR115.13.276N 02h23m25.806 -76°27′53″.3 245 5910 17.91 G OGLE-2011-SN-052 MBR121.31.984 02h46m42.815 -70°40′18″.7 245 5910 20.39 G OGLE-2011-SN-053 MBR139.27.895 03h48m47.87 -73°48′08″.8 245 5925 19.31 - OGLE-2012-SN-053 MBR102.15.317 01h44m38.46 -72°42′46″.6 245 5929 20.75 G OGLE-2012-SN-054 MBR120.19.1297 02h49m20.806 -75°24′09″.3 245 5938 19.94 G OGLE-2012-SN-055 MBR127.02.1343 03h09m49.04 -72°15′18″.9 245 5938 20.00 G
$\begin{array}{cccccccccccccccccccccccccccccccccccc$
OGLE-2011-SN-052 MBR121.31.984 02h46m42s15 -70°40′18″7 245 5910 20.39 G OGLE-2011-SN-053 MBR139.27.895 03h48m47s87 -73°48′08″8 245 5925 19.31 - OGLE-2012-SN-053 MBR102.15.317 01h44m38s46 -72°42′46″6 245 5929 20.75 G OGLE-2012-SN-054 MBR120.19.1297 02h49m20s06 -75°24′09″3 245 5938 19.94 G OGLE-2012-SN-055 MBR127.02.1343 03h09m49s04 -72°15′18″9 245 5938 20.00 G
OGLE-2011-SN-053 MBR139.27.895 03h48m47s87 -73°48′08″8 245 5925 19.31 - OGLE-2012-SN-053 MBR102.15.317 01h44m38s46 -72°42′46″6 245 5929 20.75 G OGLE-2012-SN-054 MBR120.19.1297 02h49m20s06 -75°24′09″3 245 5938 19.94 G OGLE-2012-SN-055 MBR127.02.1343 03h09m49s04 -72°15′18″9 245 5938 20.00 G
OGLE-2012-SN-053 MBR102.15.317 01 ^h 44 ^m 38 ^s .46 -72°42′46″.6 245 5929 20.75 G OGLE-2012-SN-054 MBR120.19.1297 02 ^h 49 ^m 20 ^s .06 -75°24′09″.3 245 5938 19.94 G OGLE-2012-SN-055 MBR127.02.1343 03 ^h 09 ^m 49 ^s .04 -72°15′18″.9 245 5938 20.00 G
OGLE-2012-SN-054 MBR120.19.1297 02 ^h 49 ^m 20 ^s .06 -75°24′09″.3 245 5938 19.94 G OGLE-2012-SN-055 MBR127.02.1343 03 ^h 09 ^m 49 ^s .04 -72°15′18″.9 245 5938 20.00 G
OGLE-2012-SN-055 MBR127.02.1343 03 ^h 09 ^m 49 ^s 04 -72°15′18″9 245 5938 20.00 G
OGLE-2012-SN-056 MBR129.02.121 $03^{h}17^{m}20^{s}34 - 74^{\circ}52'10''1$ 245.5942 19.25 G
OGLE-2012-SN-057 MBR140.30.903 03 ^h 47 ^m 15 ^s .56 -75°00′05″.4 245 5948 20.07 G
OGLE-2012-SN-058 MBR123.09.1095 03 ^h 03 ^m 01 ^s 93 -73°51′11″4 245 5964 19.87 -
OGLE-2012-SN-059 MBR102.06.2066 01 ^h 46 ^m 08 ^s .74 -72°55′43″.5 245 5982 20.12 G
OGLE-2012-SN-060 MBR145.30.487 04 ^h 03 ^m 51 ^s .59 -71°30′42″2 245 5983 20.04 -
Dwarf Nova MBR124.21.11N 02 ^h 59 ^m 28 ^s 56 -74°48′25″1 245 5414 16.15 -
Dwarf Nova MBR120.21.138N 02 ^h 44 ^m 25 ^s .24 -75°33′29″.9 245 5802 15.89 -
AGN MBR134.31.146 03 ^h 26 ^m 47 ^s .14 -74°37′51″.8 245 5459 19.08 G A
AGN MBR140.05.1125 03 ^h 48 ^m 38 ^s 86 -76°03′36″.1 245 5445 20.05 A

Notes. *The peak SNe magnitudes were corrected to show only SNe fluxes (the median baseline fluxes were removed). In the first column (ID) the supposedly missing SN numbers at the beginning of each year were already reported in other OGLE papers. In the second column (OGLE-IV Object No) objects ending with an "N" are discovered in the database of new objects. The remaining objects were found in the standard database. In the last column (Remarks) "G" means that the SN host galaxy is present on the template image (I < 21 mag) and "A" means that the WISE W1 - W2 color of the host galaxy is consistent with an AGN (see Section 4).

3. SN Numbers

In this section, we estimate the number of expected SNe as a function of magnitude (based on available SNe rates) and hence the OGLE-IV SN detection efficiency. A source of absolute magnitude M_I is observed at magnitude

$$m_I = M_I + 5\log d(z, \Omega_X) + 25 + A_{\text{Galaxy}} + A_{\text{Host}}(z) + K(z, A_{\text{Host}}(z))$$
 (2)

where $d(z,\Omega_X)$ is the luminosity distance in Mpc, a function of redshift z and cosmological model Ω_X , A_{Galaxy} and $A_{\text{Host}}(z)$ are the extinctions in our own Galaxy and in the SN host galaxy, respectively, and $K(z, A_{Host}(z))$ is the single filter Kcorrection (see Kim, Goobar and Perlmutter 1996 and Nugent, Kim and Perlmutter 2002). We used a standard Λ CDM cosmological model with $(\Omega_{\Lambda}, \Omega_{M}, \Omega_{k}) =$ (0.7, 0.3, 0.0) and $h = H_0/(100 \text{ km s}^{-1} \text{ Mpc}^{-1}) = 0.73$ to calculate distances. The Galactic extinction was set to $A_{\text{Galaxy}} = 0.11 \text{ mag}$ (Schlegel, Finkbeiner and Davis 1998) and, for simplicity, the median SNe Type Ia and ccSNe host extinctions were assumed to be $A_{\text{Host SNIa}} = 0.08$ mag and $A_{\text{Host ccSNe}} = 0.22$ mag at z = 0(e.g., Holwerda 2008 and Schmidt et al. 1994, respectively). The host extinctions at different redshifts in filter I were calculated using a standard extinction law with $R_V = 3.1$. To calculate K-corrections (Fig. 6), we used the SN spectral templates for the peak brightness from Peter Nugent's spectral templates website† and the formula for the single filter K-correction from Kim, Goobar and Perlmutter (1996; their Eq. 1). Because OGLE SNe light curves often contain both flux from SNe and their host galaxies, the peak magnitudes were corrected to show only SNe fluxes (median baseline fluxes were removed).

3.1. The Expected SN Numbers

There are two ways to obtain the SNe detection efficiency for a survey. The first one is to simulate SN light curves of various types with the OGLE-IV cadence and photometric properties, and check if they pass our "bump" test (Section 2). Such a simulation is difficult to perform due to many input unknowns and the interpretation may be ambiguous. While we are interested in SNe light curves only, they often include flux coming from host galaxies. It is unknown what fraction of light coming from a galaxy should be added to the SN light, since some SNe explode in the outskirts of galaxies some near centers, SNe span a wide range of brightness, and one has to include extinctions. This would require simulating images of galaxies with exploding SNe and then running through standard OGLE-IV photometric pipelines. The second problem is that it is necessary to assume some fractions of different types of SNe to a limiting magnitude (explained in details in the second simulation) to calculate a proper SNe detection efficiency of a survey. Therefore, we decided to perform a different simulation, where we compare our number of SNe (their peak magnitudes) with simulated number of SNe to a given limiting peak magnitude.

 $^{^\}dagger$ http://supernova.lbl.gov/ \sim nugent/nugent_templates.html

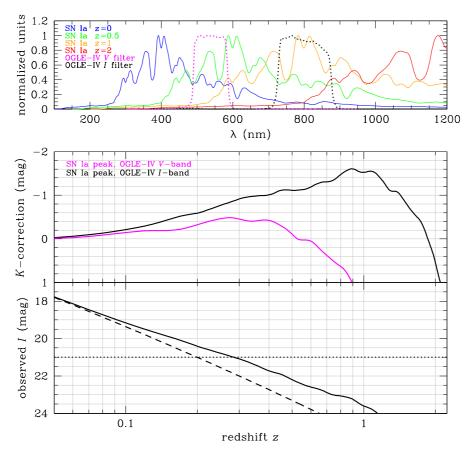


Fig. 6. Impact of redshift on the observed properties of SN Type Ia. *Top:* SN Type Ia peak spectrum (t=0 days) shown at four redshifts z=0, 0.5, 1, and 2 (blue, green, yellow, and red lines, respectively). We also show the OGLE-IV V- and I-band filter transmission fractions convolved with the quantum efficiency of the OGLE-IV CCDs (dotted magenta and black, respectively). Both the SN spectra and filter transmissions are normalized to 1. *Middle:* K-corrections for the SN Type Ia peak spectrum (t=0 days) as a function of redshift for the V- and I-band filters (solid magenta and black, respectively). The I-band absolute brightness of SN Type Ia increases with increasing redshift, with K-corrections peaking at $K\approx -1.6$ mag for $z\approx 0.9$, and then decreases when the spectrum peak leaves the I-band filter (z>1). *Bottom:* The observed I-band peak magnitudes as a function of redshift (solid line). The dashed line is for the observed I-band peak magnitudes with no K-corrections. The negative K-correction increases the limiting redshift from 0.20 to 0.28 given the OGLE-IV magnitude limit of $I\approx 21$ mag (horizontal dotted line), tripling the effective survey volume.

To calculate the expected number of SNe as a function of *I*-band limiting peak magnitude (Fig. 7), we used the volumetric SN rates from Li *et al.* (2011a). For the SN Type Ia, Ibc, and II, we used SN rates of $0.301 \times 10^{-4} \text{ SN yr}^{-1} \text{ Mpc}^{-3}$, $0.258 \times 10^{-4} \text{ SN yr}^{-1} \text{Mpc}^{-3}$, and $0.447 \times 10^{-4} \text{ SN yr}^{-1} \text{Mpc}^{-3}$, respectively, that evolve with redshift as $\approx (1+z)^{3.6}$. We also used the fractions of various SNe within core-collapse group from Li *et al.* (2011b), namely IIP (70%), IIL (10%), IIb (12%), and IIn (9%).

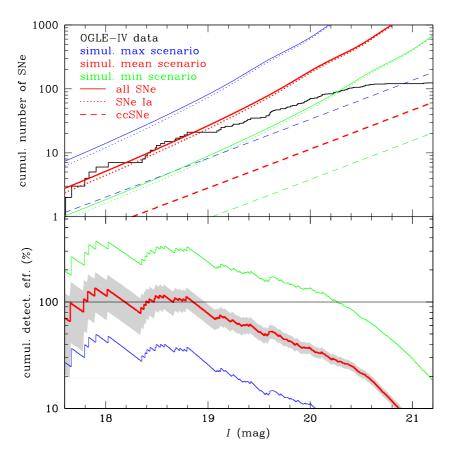


Fig. 7. *Top.* Cumulative number of SNe discovered by OGLE-IV as a function of the limiting peak *I*-band magnitude (black solid line). Solid color lines show the total number of predicted SNe, while the dotted line is for SNe Type Ia only and dashed line is for core-collapse SNe. Red color marks the prediction for typical absolute peak magnitudes and typical volumetric rates. Blue and green colors mark the optimistic (absolute magnitudes brighter and volumetric SNe rates higher than in a typical scenario) and pessimistic scenarios, respectively (see text for details). *Bottom.* Cumulative detection efficiency of SNe as a function of a limiting peak *I*-band magnitude. Line styles and color coding is identical as in the *top panel*. The gray area reflects the 1σ Poisson uncertainties for the typical scenario (red).

The peak *I*-band magnitude for SN Type Ia was taken from Riess, Press and Kirshner (1996) and was set to $M_I = -19.05$ mag. We simplified our calculations by combining SNe Type Ib, Ic, and Ibc into one group for which we set the peak magnitude to $M_I = -16.7$ mag, converting M_R from Li *et al.* (2011b). For SN Type II, we adopt $M_I = -17.6$ mag, -18.05 mag, and -17.4 mag for SN Type IIP, IIL, and IIb/IIn, respectively. The value for SN Type IIP is consistent with Otsuka *et al.* (2012) and the value for SN Type IIb consistent with Tsvetkov *et al.* (2012), SN Type IIn span a huge range of absolute magnitudes (-15 to -23) and our choice differs from the average of $M_I = -18.9$ mag adopted in Kiewe *et al.* (2012).

With the exception of SN Type Ia, the distribution of absolute magnitudes for each SN type is not precisely known. There is no evidence that they are Gaussian, so we estimated the maximum and minimum number of expected SNe (hereafter referred to as the optimistic and pessimistic scenarios), by taking into account the uncertainties in rates and peak magnitudes. For SN Type Ia, we adopted the range of *I*-band magnitudes of ± 0.5 mag, for Type Ibc ± 0.4 mag, for Types IIP ± 0.6 mag, IIL ± 0.3 mag and IIb/n ± 0.8 mag. For the optimistic (pessimistic) scenario, we simply made all SNe brighter (fainter) by the corresponding magnitude shift while simultaneously increased (decreased) the SN rates by their reported uncertainties.

We analyzed two OGLE-IV MBR seasons. The seasonal gaps account for 35% of time annually, so the "OGLE-IV SNe MBR season length" accounts for 65% of the year. Our simulated SNe numbers are then calculated for 1.3 year.

T a b 1 e 2 $\label{eq:cumulative}$ Cumulative estimated number of SNe per 100 deg 2 per year to the limiting peak magnitude I

Peak <i>I</i> [mag]	Total All SNe	l SN Num SNe Ia		Cumulative Detection Efficiency (%)	OGLE-	IV SN Nu SNe Ia	mber*
17.0	1	1	0	100	1	1	0
17.5	3	2	1	100	2	1	1
18.0	6	5	1	100	4	3	1
18.5	14	12	2	100	9	8	1
19.0	31	28	3	83	17	15	2
19.5	78	71	7	58	30	27	3
20.0	224	211	13	38	56	53	3
20.5	589	562	27	21	83	79	4

Notes. *The reported SNe numbers are corrected for the OGLE-IV SNe "season length" ($\approx 65\%$ of year).

We show the results of our simulations in Fig. 7 and Table 2. Our SNe search is $\approx 100\%$ complete for I < 18.8 mag and drops to 50% at $I \approx 19.7$ mag. In Table 2, we show the expected number of SNe per 100 deg² per year as a function of the limiting magnitude both for the OGLE-IV survey setup and absolute numbers.

4. Discriminating SNe from AGNs

AGNs are optically variable and increase our false-positive rate, especially since we detect many "transients" near the centers of galaxies. A key point is that bright and/or extended galaxies are usually split into many "point" sources by our pipeline, so that even for bright galaxies there may be no detection of an object at the galaxy's center in the standard database and a transient can appear as new object.

One of the key features of AGNs is their dust emission at mid-infrared (mid-IR) wavelengths. The mid-IR colors of quasars are well established from modern space missions (see Stern et al. 2005, Assef et al. 2010, Kozłowski et al. 2010a, Stern et al. 2012) such as Spitzer Space Telescope and Wide-field Infrared Survey Explorer (WISE, Wright et al. 2010). WISE observed the whole sky at 3.4 µm, 4.6 µm, 12 µm, and 22 µm, hereafter called W1, W2, W3, and W4 bands, respectively, and is an ideal source permitting removal of AGNs from our sample. Stern et al. (2012) proposed a simple cut based on W1 and W2 bands, namely $W1 - W2 \ge 0.8$ mag, that selects 78% AGNs with 95% reliability for $W2 \lesssim 15.0$ mag. The remaining two bands are not nearly as sensitive as the first two, and were not used. Assef et al. (2012), based on ≈ 1000 AGNs from the 9 deg² NOAO Bootes Field, proposed another relation that goes 2 mag deeper than that of Stern et al. (2012), W1-W2 > $0.53 \times \exp(0.18 \times (W2 - 13.76))$ mag for W2 < 17.11 mag that returns AGN with 75% reliability. Their second and more stringent relation (90% reliability) is not used here, since we are not interested in reliably identifying AGNs, but rather in discriminating plausible AGNs.

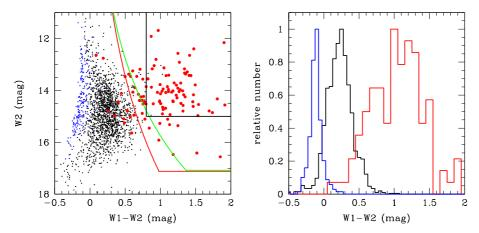


Fig. 8. *Left:* WISE color–magnitude diagram for a subset of the OGLE-IV GSEP stars (blue), galaxies (black), and OGLE-III LMC AGNs (red). The black lines mark the Stern *et al.* (2012) AGN selection region, the red (green) lines mark the Assef *et al.* (2012) AGN selection region for 75% (90%) reliability. Both selection methods identify the majority of the known AGNs. *Right:* Normalized histograms for OGLE-IV GSEP stars (blue), galaxies (black), and OGLE-III LMC AGNs (red). Median WISE *W*1 – *W*2 colors are –0.12 mag, 0.22 mag, and 1.07 mag, respectively.

We matched the OGLE-III LMC confirmed quasars (Kozłowski *et al.* 2012), galaxies detected in the OGLE-IV GAIA South Ecliptic Pole fields (GSEP, Soszyński *et al.* 2012), and a subset of GSEP stars to the WISE mid-IR database to verify these relations (Fig. 8).

Of the 169 LMC quasars, we matched 111 (66%) to WISE (3" matching radius), where 98 meet the second criterion ($W2 \lesssim 15.0$ mag) from Stern *et al.* (2012) and all of them are brighter than W2 = 17.11 mag (second criterion from Assef *et al.* 2012). Both samples span 0.09 < W1 - W2 < 1.92 mag, with the medians

W1 - W2 = 1.07 mag and W1 - W2 = 1.04 mag, respectively. The first criterion of Stern *et al.* (2012) selects 70 AGNs (71% of the sample) and the first criterion of Assef *et al.* (2012) selects 98 (88% of the sample). We therefore adopted the Assef *et al.* (2012) method to eliminate AGNs from our sample.

We used the AGN and Galaxy Ages Survey (AGES) deep data (Kochanek et al. 2012) to study the depth of WISE for AGNs in the OGLE-IV Magellanic Bridge data. We selected objects with AGES flags QSO = 1 and/or AGN = 1, spectrum redshift z > 0.6 to avoid galaxies, and Spitzer colors [3.6] - [4.5] > 0.5 mag to avoid stars and galaxies, as AGNs. The faintest objects reached I < 22.5 mag, i.e., ≈ 2.5 mag deeper than OGLE. The Spitzer [4.5] band is nearly identical to WISE W2 channel with only 3% magnitude differences for AGNs up to z = 4.5, so we explicitly assumed them here as equal. The Magellanic Bridge is located close to the South Ecliptic Pole, where WISE obtained the highest number of epochs. At the center (further edge) of the Magellanic Bridge, WISE obtained $> 30 \ (> 20)$ images and the signal-to-noise ratio of 3 is reached at W1 < 18.7 mag and W2 <17.2 mag (W1 < 18.4 mag and W2 < 17.0 mag). The average AGN I - W2 color is 4.7 mag, with the 1σ range of 3.8 < I - W2 < 5.5 mag. Taking into account both OGLE and WISE depths, we should be finding 94% of AGNs, as compared to fixing the AGES I-band magnitude to the OGLE limit and leaving the WISE limit unconstrained.

We matched 1924 galaxies from the OGLE-IV LMC GSEP catalog to the WISE catalog using a 5" search radius. There were 1658 matches with a median color W1-W2=0.22 mag. We also matched 300 stars with 15 < I < 17 mag from the OGLE-IV LMC GSEP catalog and 228 stars were matched within 3" radius. Their median color is W1-W2=-0.12 mag. In the right panel of Fig. 8, we show W1-W2 histograms for the three types of objects discussed here. It is clear that even with as simple cut as proposed by Stern *et al.* (2012), we can safely remove the majority of AGNs.

5. OGLE Transient Detection System

In October 2012, we implemented the OGLE-IV Transient Detection System (OTDS) running in a near-real-time at the Warsaw telescope in Las Campanas Observatory, Chile. Its full description will be presented in a forthcoming paper, so we only outline the procedure here.

Raw images are reduced on-the fly, but we run the OTDS pipeline to search for transients just after the last reduction of the night is done and the databases are updated. The lag between taking an image and updating the database can then take up to 24 hours. The OTDS works twofold. First, we inspect a list of new objects with at least two detections at the same location occurring in subsequent images daily. Currently, we only investigate *I*-band images as the bulk (\approx 90%) of observations are obtained with this filter. This includes checking the light curves and both template, original and subtracted (difference) images. We produce light curves for all

promising objects to check their behavior prior to the candidate transient. Second, we will search for SNe in the standard database (not implemented yet). Both approaches will return real SNe or Novae but also spurious detections, such as cosmic rays, photometric problems as well as sometimes variable stars, AGNs and asteroids. Cosmic rays (hitting twice at the same spot!) and subtraction artifacts are by far the most common sources of contamination and are removed automatically using a self-organizing map (SOM) technique (*e.g.*, Wyrzykowski and Belokurov 2008). We then concentrate on discriminating SNe from other real sources such as AGNs (Section 4).

During last three months of 2012, we discovered (or co-discovered) 52 SNe using OTDS. Several of them have been spectroscopically observed and subsequently confirmed by PESSTO collaboration. For example, OGLE-2012-SN-032 and OGLE-2012-SN-007 turned out to be of Type Ia (Anderson *et al.* 2012b), OGLE-2012-SN-005 is also SN Type Ia (Anderson *et al.* 2012a), and OGLE-2012-SN-032 is either SN Type Ia or Ic (Marchi *et al.* 2012). OGLE-2012-SN-014 (SN Ia) is also known as SN 2012fu (Maza *et al.* 2012) and OGLE-2012-SN-009 (SN Ia) that peaked at $I \approx 14.9$ mag is known as SN 2012dk (Bock, Parrent, and Howell 2012). OGLE-2012-SN-051 is a Type Ia SN (Taddia *et al.* 2013) so is OGLE-2012-SN-049, while OGLE-2012-SN-048 and OGLE-2012-SN-050 are both SN Type IIn (Sollerman *et al.* 2013).

6. Summary

In this paper, we presented the results of our search for transients in the OGLE-IV fields located between the Magellanic Clouds. We discovered 126 SNe, two dwarf novae, and two AGNs, while inspecting ≈ 70000 pre-selected two-yearlong light curves from $\approx 65~{\rm deg^2}$ of the OGLE-IV Magellanic Bridge data. Based on the known SNe rates, SNe absolute magnitudes, galactic and host extinctions, and calculated *K*-corrections, we simulated the expected numbers of SNe in our survey. We then compared our cumulative number of SNe as a function of *I*-band magnitude to the simulated one, finding that our SNe detection efficiency is very high for $I < 18.8~{\rm mag}$.

Since establishing OTDS in October 2012, we have discovered 52 new SNe. This number will increase quickly, as the number of observed fields increases to a total of $\approx 600~{\rm deg^2}$. All these discoveries are published on-line on the OGLE web page. In the future, for the brightest and spectroscopically confirmed SNe it will be possible to create high-cadence, well-calibrated light curve templates for various SNe types. All data presented in this paper are available to the astronomical community from the OGLE Internet archive accessible from the OGLE WWW Page or directly:

http://ogle.astrouw.edu.pl ftp://ftp.astrouw.edu.pl/ogle/ogle4/transients/SN/MBR

Please read the README file for the details on the data presented there as well as on all updates.

The OTDS transients are available from the following webpage:

http://ogle.astrouw.edu.pl/ogle4/transients/

Acknowledgements. We would like to thank Dr. Jose L. Prieto for many stimulating discussions, Prof. Christopher S. Kochanek and Prof. Krzysztof Z. Stanek for comments on the early draft.

The OGLE project has received funding from the European Research Council under the European Community's Seventh Framework Programme (FP7/2007-2013)/ERC grant agreement no. 246678 to AU.

The research in this paper was partially supported by the Polish Ministry of Science and Higher Education through the program "Ideas Plus" award No. IdP2012 000162 to I.S.

This publication makes use of data products from the Wide-field Infrared Survey Explorer (WISE), which is a joint project of the University of California, Los Angeles, and the Jet Propulsion Laboratory/California Institute of Technology, funded by the National Aeronautics and Space Administration.

REFERENCES

Anderson, J., et al. 2012a, ATel, 4594.

Anderson, J., et al. 2012b, ATel, 4602.

Assef, R.J., et al. 2010, ApJ, 713, 970.

Assef, R.J., et al. 2012, arXiv:1209.6055.

Astier, P., et al. 2006, A&A, 447, 31.

Bock, G., Parrent, J.T., and Howell, D.A. 2012, CBET, 3168.

Conley, A., et al. 2011, ApJS, 192, 1.

Cooke, J., Sullivan, M., Barton, E.J., Bullock, J.S., Carlberg, R.G., Gal-Yam, A., and Tollerud, E. 2009, *Nature*, 460, 237.

Cooke, J., et al. 2012, Nature, 491, 228.

Drake, A., et al. 2009, ApJ, 696, 870.

Grogin, N.A., et al. 2011, ApJS, 197, 35.

Hamuy, M., and Pinto, P.A. 2002, ApJ, 566, L63.

Holwerda, B.W. 2008, MNRAS, 386, 475.

Jennings, Z.G., Williams, B.F., Murphy, J.W., Dalcanton, J.J., Gilbert, K.M., Dolphin, A.E., Fouesneau, M., and Weisz, D.R. 2012, *ApJ*, **761**, 26.

Kiewe, M., et al. 2012, ApJ, 744, 10.

Kim, A., Goobar, A., and Perlmutter, S. 1996, PASP, 108, 190.

Kochanek, C.S., Beacom, J.F., Kistler, M.D., Prieto, J.L., Stanek, K.Z., Thompson, T.A., and Yüksel, H. 2008, *ApJ*, **684**, 1336.

Kochanek, C.S., et al. 2012, ApJS, 200, 8.

Kochanek, C.S., Szczygieł, D.M., and Stanek, K.Z. 2012, ApJ, 758, 142.

Koekemoer, A.M., et al. 2011, ApJS, 197, 36.

Kozłowski, S., et al. 2010a, ApJ, 716, 530.

Kozłowski, S., et al. 2010b, ApJ, 722, 1624.

Kozłowski, S., et al. 2012, ApJ, 746, 27.

Law, N.M., et al. 2009, PASP, 121, 1395.

Li, W., Chornock, R., Leaman, J., Filippenko, A.V., Poznanski, D., Wang, X., Ganeshalingam, and M., Mannucci, F. 2011a, MNRAS, 412, 1473.

Li, W., et al. 2011b, MNRAS, 412, 1441.

Marchi, S., et al. 2012, ATel, 4558.

Maza, J., et al. 2012, CBET, 3280.

Nugent, P., Kim, A., and Perlmutter, S. 2002, PASP, 114, 803.

Otsuka, M., et al. 2012, ApJ, 744, 26.

Pastorello, A., et al. 2007, Nature, 447, 829.

Perlmutter, S., et al. 1999, ApJ, 517, 565.

Phillips, M.M. 1993, ApJ, 413, L105.

Poznanski, D., Nugent, P.E., and Filippenko, A.V. 2010, ApJ, 721, 956.

Prieto, J.L., Stanek, K.Z., and Beacom, J.F. 2008, ApJ, 673, 999.

Riess, A.G., Press, W.H., and Kirshner, R.P. 1996, ApJ, 473, 88.

Riess, A.G., et al. 1998, AJ, 116, 1009.

Riess, A.G., et al. 2001, ApJ, 560, 49.

Schmidt, B.P., Kirshner, R.P., Eastman, R.G., Phillips, M.M., Suntzeff, N.B., Hamuy, M., Maza, J., and Aviles, R. 1994, *ApJ*, **432**, 42.

Schlegel, D.J., Finkbeiner, D.P., and Davis, M. 1998, ApJ, 500, 525.

Silk, J. 2005, MNRAS, 364, 1337.

Smartt, S.J. 2009, Ann. Rev. Astron. Astrophys., 47, 63.

Smartt, S.J., Eldridge, J.J., Crockett, R.M., and Maund, J.R. 2009, MNRAS, 395, 1409.

Smith, N., Li, W., Silverman, J.M., Ganeshalingam, M., and Filippenko, A.V. 2011, MNRAS, 415, 773.

Sollerman, J., et al. 2013, ATel, 4696.

Soszyński, I., et al. 2012, Acta Astron., 62, 219.

Stern, D., et al. 2005, ApJ, 631, 163.

Stern, D., et al. 2012, ApJ, 753, 30.

Stoll, R., Prieto, J.L., Stanek, K.Z., Pogge, R.W., Szczygieł, D.M., Pojmański, G., Antognini, J., and Yan, H. 2011, *ApJ*, **730**, 34.

Suzuki, N., et al. 2012, ApJ, 746, 85.

Taddia, F., et al. 2013, ATel, 4698.

Tsvetkov, D.Yu., Volkov, I.M., Sorokina, E.I., Blinnikov, S.I., Pavlyuk, N.N., and Borisov, G.V. 2012, arXiv:1207.2241.

Udalski, A., Szymański, M., Kaluzny, J., Kubiak, M., Krzemiński, W., Mateo, M., Preston, G.W., and Paczyński, B. 1993, *Acta Astron.*, 43, 289.

Udalski, A. 2003, Acta Astron., 53, 291.

Udalski, A. 2004a, IAUC, 8276.

Udalski, A. 2004b, IAUC, 8292.

Udalski, A., et al. 2008, Acta Astron., 58, 69.

Woosley, S.E., and Weaver, T.A. 1986, Annual Rev. Astron. Astrophys., 24, 205.

Woźniak, P.R. 2000, Acta Astron., 50, 421.

Wyrzykowski, Ł., and Belokurov, V. 2008, AIPC, 1082, 201.

Wyrzykowski, Ł., et al. 2009, MNRAS, 397, 1228.

Wyrzykowski, Ł., Udalski, A., and Kozłowski, S. 2012, ATel, 4495.

Wright, E. L., et al. 2010, AJ, 140, 1868.